




Form No. (7/72)	10-301a UNITED STATES DEPARTMENT OF THE INTERIOR NATIONAL PARK SERVICE	Rhode Island				
	NATIONAL REGISTER OF HISTORIC PLACES	Kent				
	PROPERTY PHOTOGRAPH FORM	FOR NPS USE ONLY				
S	(Type all entries - attach to or enclose with photograph)	ENTRY NUMBER DATE				
	(1) po an entres attach to or energice with photography	un 1 3 1974				
	NAME	CON				
0	COMMON: East Greenwich Historic District	x19118				
_	AND/OR HISTORIC:	161 A 10				
<b>⊢</b> 2.		NEOCUEU /				
U	STREET AND NUMBER:	APR 1 1 1974				
<b>-</b>	(see continuation sheet 1)					
œ	CITY OR TOWN:	NATIONAL				
	East Greenwich and Warwick	NATIGIER				
S	Rhode Island CODE COUNTY:	REGIO CODE 003				
z 3.	PHOTO REFERENCE					
	рното скеріт: Clifford M. Thatcher-Renshaw					
	DATE OF PHOTO: August, 1973					
ш _	NEGATIVE FILED AT: R.I. Historical Preservation Commission 52 Power St., Providence, R.I. 02906					
0.00000	4. IDENTIFICATION					
J, <u>L</u>	DESCRIBE VIEW, DIRECTION, ETC.					
	First Baptist Church (1884), 35 Peirce St;	view from the northeast,				



STATE UNITED STATES DEPARTMENT OF THE INTERIOR Rhode Island Form No. 10-301a NATIONAL PARK SERVICE (7/72)COUNTY NATIONAL REGISTER OF HISTORIC PLACES. Kent FOR NPS USE ONLY PROPERTY PHOTOGRAPH FORM DATE ENTRY NUMBER (Type all entries - attach to or enclose with photograph) S Z NAME COMMON: East Greenwich Historic District 0 AND/OR HISTORIC: 2. LOCATION STREET AND NUMBER: (see continuation sheet 1) CITY OR TOWN: and Warwick East Greenwich CODE COUNTY: CODE STATE: ren 003 44 Rhode Island PHOTO REFERENCE Z Clifford M. Thatcher-Renshaw PHOTO CREDIT: August, 1973 DATE OF PHOTO: NEGATIVE FILED AT: R.I. Historical Preservation Commission ш 52 Power St., Providence, R.I. ш IDENTIFICATION DESCRIBE VIEW, DIRECTION, ETC. View south along east side of Peirce St., showing numbers 140 through 154.


REISIBER JANOITAN 3HT 70 YTREGISTER

☆ U.S. GOVERNMENT PRINTING OFFICE: 1973-729-152/1446 III-1



STATE UNITED STATES DEPARTMENT OF THE INTERIOR Form No. 10-301a NATIONAL PARK SERVICE Rhode Island (7/72)COUNTY NATIONAL REGISTER OF HISTORIC PLACES Kent PROPERTY PHOTOGRAPH FORM FOR NPS USE ONLY ENTRY NUMBER DATE (Type all entries - attach to or enclose with photograph) S JUN 1 3 1974 Z I. NAME 0 COMMON: East Greenwich Historic District AND/OR HISTORIC: 2. LOCATION STREET AND NUMBER: (see continuation sheet 1) APR 1 1 1974 CITY OR TOWN: 2 East Greenwich and Warwick STATE: COUNTY: CODE CODE REGISTER Rhode Island 44 003 S 3. PHOTO REFERENCE Clifford M. Thatcher-Renshaw PHOTO CREDIT: August. 1973 DATE OF PHOTO: ш R.I. Historical Preservation Commission NEGATIVE FILED AT: 52 Power St., Providence, R.I. ш 4. IDENTIFICATION DESCRIBE VIEW, DIRECTION, ETC. Mrs. Remington House (c.1840), 149 Marlborough Street: view from the southeast.

☆ U.S. GOVERNMENT PRINTING OFFICE: 1973-729-152/1446 III-1



STATE UNITED STATES DEPARTMENT OF THE INTERIOR Form No. 10-301a Rhode Island NATIONAL PARK SERVICE (7/72)COUNTY NATIONAL REGISTER OF HISTORIC PLACES Kent PROPERTY PHOTOGRAPH FORM FOR NPS USE ONLY DATE ENTRY NUMBER (Type all entries - attach to or enclose with photograph) mn 1 3 1974 S Z I. NAME East Greenwich Historic District 0 COMMON: AND/OR HISTORIC: 2. LOCATION STREET AND NUMBER: (see continuation sheet 1) CITY OR TOWN: œ East Greenwich and Warwick COUNTY: CODE CODE STATE: Kent 003 44 Rhode Island 3. PHOTO REFERENCE Clifford M. Thatcher - Renshaw PHOTO CREDIT: DATE OF PHOTO: August. 1973 NEGATIVE FILED AT: R. I. Historical Preservation Commission ш 52 Power St. Providence R.I. ш 4. IDENTIFICATION DESCRIBE VIEW, DIRECTION, ETC. View west toward East Greenwich waterfront.

PROPERTY OF THE NATIONAL REGISTER

☆ U.S. GOVERNMENT PRINTING OFFICE: 1973-729-152/1446 III-1



STATE UNITED STATES DEPARTMENT OF THE INTERIOR Form No. 10-301a Rhode Island NATIONAL PARK SERVICE (7/72)COUNTY NATIONAL REGISTER OF HISTORIC PLACES Kent PROPERTY PHOTOGRAPH FORM FOR NPS USE ONLY ENTRY NUMBER DATE (Type all entries - attach to or enclose with photograph) MN 1 3 1974 S Z 1. NAME 0 East Greenwich Historic District COMMON: AND/OR HISTORIC: 2. LOCATION STREET AND NUMBER: (see continuation sheet 1) APR 1 1 1974 CITY OR TOWN: 2 East Greenwich and Warwick MATIONAL COUNTY: STATE: CODE CODE Rhode Island 003 44 3. PHOTO REFERENCE Clifford M. Thatcher-Renshaw PHOTO CREDIT: August, 1973 DATE OF PHOTO: NEGATIVE FILED AT: R.I. Historical Preservation Commission ш 52 Power St., Providence, R.I. 02906 4. IDENTIFICATION DESCRIBE VIEW, DIRECTION, ETC. View east along north side of King St. showing Nathaniel Cole House and Varnum Bailey House in foreground, and railroad bridge in background.

☆ U.S. GOVERNMENT PRINTING OFFICE: 1973-729-152/1446 TD-1



Form No. (7/72)	10-301a UNITED STATES DEPARTMENT OF THE INTERIOR NATIONAL PARK SERVICE	Rhode Island			
	NATIONAL REGISTER OF HISTORIC PLACES	COUNTY			
	PROPERTY PHOTOGRAPH FORM	FOR NPS USE ONLY			
S	(Type all entries - attach to or enclose with photograp	h) ENTRY NUMBER DATE			
Z	, NAME	JUN 1 3 1974			
0		(6) 11/1/5			
	AND/OR HISTORIC:	Ollian			
<b>⊢</b> 2		19 Received			
U E	STREET AND NUMBER:	THE THE U			
	(see continuation sheet 1)	APR 1 1 1974			
_	CITY OR TOWN:	AMTION 15			
8	East Greenwich and Warwick REGISTER				
-	STATE: CODE COUN				
v _	Rhode Island 44	Kent C 003			
z 3.	PHOTO REFERENCE	47116			
_	PHOTO CREDIT: James Gibbs				
	DATE OF PHOTO: November, 1973				
ш	NEGATIVE FILED AT: Rhode Island Historical Preservation Commission 52 Power St., Providence, R.I. 02906				
<u>_</u> _ 4	IDENTIFICATION				
V 40	DESCRIBE VIEW, DIRECTION, ETC.				
	Bay Mill (1840), King Street; view	from the northeast.			

U.S. GOVERNMENT PRINTING OFFICE: 1973-729-152/1446 ID -1




orm No. 10. /72)	301a UNITED STATES DEPARTMENT OF THE INTER NATIONAL PARK SERVICE	UNITED STATES DEPARTMENT OF THE INTERIOR NATIONAL PARK SERVICE  NATIONAL REGISTER OF HISTORIC PLACES PROPERTY PHOTOGRAPH FORM  (Type all entries - attach to or enclose with photograph)		Rhode Island  county  Kent  FOR NPS USE ONLY	
	NATIONAL REGISTER OF HISTORIC P				
	PROPERTY PHOTOGRAPH FORM				
0	(Tune all entries - attach to or enclose with n			DATE	
	(1) ye are entires - attach to or encrose with photograph)		1 3 1974		
1.7 N	AME .				
	COMMON: East Greenwich Historic District				
	AND/OR HISTORIC:		GILIZIN		
0.00000000	OCATION		A CO		
)	STREET AND NUMBER:		12 RECEIVED		
,	(see continuation sheet 1)		1	9\	
	CITY OR TOWN:		APR 1 1 1974	-	
_	East Greenwich and Warwick	<b>1</b>		0	
-	STATE: CODE	COUNTY:	NATIONAL A	CODE	
າ 🔲	Rhode Island 44		REGISTER	003	
z 3. P	HOTO REFERENCE		<u> </u>		
- [	PHOTO CREDIT: Clifford M. Thatcher-Renshar	W	111116		
AND THE RESERVE OF THE PARTY OF	DATE OF PHOTO: August, 1973				
1	NEGATIVE FILED AT: R.I. Historical Preserva				
1	52 Power St., Providence	R.I. 0	2906		
	DENTIFICATION				



Form No. (7/72)	10-301a	UNITED STATES DEPARTMENT OF THE INTERIOR NATIONAL PARK SERVICE NATIONAL REGISTER OF HISTORIC PLACES		Rhode Island COUNTY Kent	
	N				
	PROPERTY PHOTOGRAPH FORM			FOR NPS USE ONLY	
	om the standard matter with abotograph)		ENTRY NUMBER	DATE	
S	(1 <i>y</i>	pe all entries - attach to or enclose with photograph)		mm. 1 3 1974	
Z 1.	NAME			17/16	
0 -	соммон:	East Greenwich Historic Dis	trict	(6) A (1)	
_	AND/OR HIST			DEDENIEL	<u>9\</u>
<b>⊢</b> 2.	LOCATION			Victoria Militaria	1
ပ	STREET AND	NUMBER: (see continuation sheet 1)		APR 1 1 1974	0
CITY OR TOWN:  East Greenwich and Warwick  REGIS					
L S	STATE:	Rhode Island	CODE COUNTY:	Kent Elli	003
Z 3.	PHOTO REFE	RENCE			
	PHOTO CREC	James Gibbs			
	DATE OF PH	ото: November, 1973			
ш	NEGATIVE FILED AT: Rhode Island Historical Preservation Commission				
ш	ra Barra Glasch Dravidanca P. T. 02906				
	. IDENTIFICA				
	DESCRIBE	VIEW, DIRECTION, ETC.			
	View west up King Street from arch of Railroad Bridge, with Kent County Court House (1804) at head of street.				



n No. 10-301a	MATIONAL DADY SERVICE		Rhode Island  county  Kent  FOR NPS USE ONLY	
<b>Z</b> )				
		with whatadeach)	ENTRY NUMBER	DATE
	(Type all entries - attach to or enclose with photograph)		JUN 1 3 1974	
1. NAME				
СОММО	n: East Greenwich Historic Dist	rict		
AND/O	R HISTORIC:		Conf. T	
2. LOCAT	ION		6/22-3/	
STREE	T AND NUMBER:		RECEIVED (1)	
	(see continuation sheet 1)		HELLIVED S	
CITY	OR TOWN:		APR 1 1 1974	
	East Greenwich and Warwick	CODE COUNTY:	NATIONAL 7	CODE
STATE	: Rhode Island	CODE COUNTY: \	REGISTER S	003
b suote	REFERENCE	44	(E) REGISTED	1 003
	CREDIT: Clifford M. Thatcher -	Renchaw	(STITUTE)	
	OF PHOTO: August, 1973	rensitav		
	TIVE FILED AT: R.I. Historical Pres	ervation Commi	ission	
	52 Power St., Provide	ence, R.I. 02	2906	
4 IDENT	IFICATION			
DESC	Allen Fry House (1785), 40 D.	ivision St; vi	iew from the northeas	st.



orm No. 10-301a /72)	NATIONAL REGISTER OF HISTORIC PLACES PROPERTY PHOTOGRAPH FORM		Rhode Island  county  Kent  FOR NPS USE ONLY	
•	(Type all entries - attach to or encl	ase with photograph)	ENTRY NUMBER	DATE
	(Type all entries - attach to or enclose with photograph)		1 3 1974	
I. NAME			Corr	
соммои:	East Greenwich Historic	District	(6)11(1)	2
AND/OR H				1/
- 2. LOCATION			SZ MECETVEL	\0:`
STREET A	ND NUMBER:		APR 1 1 1974	1-1
	(see continuation sheet	1)	1 1 1974	Street Street
CITYOR	East Greenwich and Warwick REGISTER			
STATE:		CODE COUNTY:		CODE
	Rhode Island	44 K	Cent Comment	003
3. PHOTO RE			7000	
РНОТО СЕ	The Camer Canada			
DOT COME OF SECURITY AND INVESTMENT AND INCIDENT AND INCI	рното: November, 1973			
NEGATIVE	NEGATIVE FILED AT: Rhode Island Historical Preservation Commission 52 Power St., Providence, R.I. 02906			
4. IDENTIFI	CATION			
DESCRIB	E VIEW, DIRECTION, ETC.			
	View east toward King Bay Mill (1840) in backg	Street Railroad round.	Bridge (1837), with	

☆ U.S. GOVERNMENT PRINTING OFFICE: 1973-729-152/1446 III -1



EAST GREEN WICH, R.I.
1879.

Form No. 10-301a (7/72)

S S

0

œ

z

ш

ш

.7

#### UNITED STATES DEPARTMENT OF THE INTERIOR NATIONAL PARK SERVICE

### NATIONAL REGISTER OF HISTORIC PLACES PROPERTY PHOTOGRAPH FORM

Rhode Island	
COUNTY	
Kent	
FOR NPS USE ON	LY
ENTRY NUMBER	DATE
nm. 1 9 1074	

(Type all entries - attach to or enclose with photograph) I. NAME East Greenwich Historic District COMMON: AND/OR HISTORIC: 2. LOCATION STREET AND NUMBER: (see continuation sheet 1) CITY OR TOWN: East Greenwich and Warwick CODE CODE COUNTY: STATE: 003 Rhode Island 44 Kent PHOTO REFERENCE PHOTO CREDIT: Copy negative. 1973 DATE OF PHOTO: NEGATIVE FILED AT: Rhode Island Historical Preservation Office 52 Power St., Providence, R.I. 02906 4. IDENTIFICATION DESCRIBE VIEW, DIRECTION, ETC.

published by O.H. Bailey and J,C, Hazen (Boston).

☆ U.S. GOVERNMENT PRINTING OFFICE: 1973-729-152/1446 TU-1

# PROPERTY OF THE NATIONAL REGISTER

1879 bird's eye view of East Greenwich village, drawn and