### United States Department of the Interior **National Park Service**

## National Register of Historic Places Inventory—Nomination Form

See instructions in How to Complete National Register Forms Type all entries—complete applicable sections

## Name

Attitude Control Test Facility historic

Spacecraft Magnetic Test Facility and/or common

#### Location 2.

street & number Goddard Space Flight Center

city, town Greenbelt

Maryland state

### Classification 3.

Category district building(s) X structure site object	Ownership <u>X</u> public private both Public Acquisition in process	Status occupied unoccupied work in progress Accessible yes: restricted	Present Use agriculture commerciai educational entertainment _X government	museum park private residence religious _X_ scientific
	being considered	yes: unrestricted	industrial	transportation

vicinity of

#### **Owner of Property** 4,

National Aeronautics and Space Administration (NASA) name

code

24

### street & number

city, town Washington vicinity of state D.C. 20546 Location of Legal Description courthouse, registry of deeds, etc. National Aeronautics and Space Administration (NASA) Real Property Management Office Code NXG street & number Washington state D.C. city, town 20546 **Representation in Existing Surveys** 6. title has this property been determined eligible? \_ yes None date federal county state

1.

depository for survey records

city, town

state

For NPS use only

received

congressional district

county Prince Georges

date entered

\_ not for publication

code

033

Exploration

\_ no

local

# 7. Description

Condition	ł
-----------	---

ete
in
ne

Check one \_\_ deteriorated \_\_X\_ unaltered \_\_ ruins \_\_\_\_ altered \_\_ unexposed Check one \_\_X\_ original site \_\_\_\_ moved date .

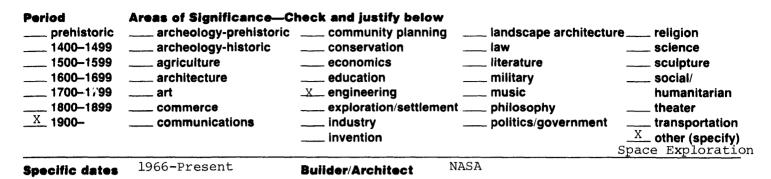
#### Describe the present and original (if known) physical appearance

The Spacecraft Magnetic Test Facility was built in 1966 and consists of a 60-foot square building constructed of nonmagnetic materials, which contains a 42-foot-diameter coil system. The coil, a 3-axis Braunbek system of 4 loops on each axis, provides cancellation of the earth's magnetic field over the central 6-foot-diameter spherical volume, uniform to 0.001% and stable to a half nanotesla. Geomagnetic fluctuations up to 16 Hz and + 750 nanoteslas are eliminated by automatic servo-control from 3 remotely-located rubidium magnetometers. The coil can generate a stable artificial field from zero to 60,000 nanoteslas in steps of 0.1 nanotesla. The artificial magnetic vector can be rotated about any axis at rates of zero to 100 rad/sec.

Accessories include nonmagnetic tracks and dollies to transport the test item in and out of the coil system, and an 8 foot-diameter powered turntable at the coil center for positioning the test item, 9 foot-5 inch Helmholtz coils to provide dc and ac field exposure up to  $50 \times 10^{-4}$  tesla for perm and deperm treatment, and a sensitive nonmagnetic torquemeter capable of measuring magnetic torques of  $10 \times 10^{-7}$  Nm on test items weighing up to 4000 kg.

The coil building is about 2 miles east of the Goddard Space Flight Center. Access is through a truck lock with doors 14 feet by 15 feet high. Material handling is accomplished with a 3-ton monorail hoist in the truck lock and 5000-pound-capacity fixed location hoists on the coil center line and outside the coil. The coil has a 10 foot-3 inch square opening and a clear interior work space 25 feet in diameter x 17 feet-6 inches high. The coil building is air-conditioned to maintain the dew point at 50°F or less. Cleanliness is maintained by passing all air introduced into the building through a bank of HEPA (high-efficiency particulate air) filters. A recirculating air system to maintain a higher degree of contamination control in the work space is available.<sup>1</sup>

# 8. Significance



#### Statement of Significance (in one paragraph)

The Spacecraft Magnetic Test facility is the only facility in NASA's inventory that makes it possible to determine and to minimize the magnetic movement of even the largest unmanned spacecraft and observatories and thereby reduce unwanted torques due to the interaction of magnetic movement with magnetic vector. The limited evaluation of magnetic control systems is also possible as is the final calibration of precision flight magnetometers in orbital configuration.<sup>2</sup>

Without the use of the Spacecraft Magnetic Test facility and information it provides in the testing of large statellites, the United States would be unable to successfully orbit and maintain the large variety of satellites that have provided information on weather, communications, earth resources and many other fields. The use and operation of this facility is essential to the continuing success of the American Manned and Unmanned Space program. The Spacecraft Magnetic Test facility is unique and is not replicated anywhere else in the United States.

# 9. Major Bibliographical References

See continuation sheets

# **10. Geographical Data**

Acreage of nominated property <u>Less than 1 acre</u>

Quadrangle name Laurel

**UMT References** 

A 1 8 Zone	3 41 91 41 0 Easting	4131891010 Northing		
c				
E				
G				

B Zone	Easting	Northing
▫∟∟		
F		
⊢∟		

Quadrangle scale 1:24,000


### Verbal boundary description and justification

The boundary of the Spacecraft Magnetic Test Facility is defined by the outside perimeter of building 310-20 at the Goddard Space Flight Center.

List all state	s and counties for pro	perties ove	orlapping state	or county bou	Indaries
state		code	county		code
state		code	county		code
11. Fo	orm Prepare	ed By			
name/title <sup>I</sup>	Harry A. Butowsky				
organization	National Park Serv	vice		date May	y 15, 1984
street & numbe	er Division of His	story		telephone	(202) 343-8168
city or town	Washington, D.C.	20240		state	
12. St	ate Histori	c Pres	servatio	n Offic	er Certification
The evaluated	significance of this prop	erty within th	e state is:		
	national	_ state	local		
665), I hereby r according to th		r inclusion ir s set forth by	n the National Reg	ister and certify	vation Act of 1966 (Public Law 89– y that it has been evaluated
title					date
For NPS us	e only				
	certify that this property	is included in	n th <mark>e National Re</mark> g	ister	
					date
Keeper of t	he National Register				
Attest:			and the second sec	<u>.</u>	date
Chief of Re	aistration				

### United States Department of the Interior National Park Service

## National Register of Historic Places Inventory—Nomination Form



Continuation sheet item number 7, 8

Footnotes

- 1. <u>Technical Facilities Catalog Vol. 1</u> (Washington, D.C.: National Aeronautics and Space Administration, October, 1974), p. 5-15.
- 2. <u>Technical Facilities Catalog Vol. 1</u> (Washington, D.C.: National Aeronautics and Space Administration, March, 1967), pp. 7-16, 7-17.

### **United States Department of the Interior** National Park Service

## National Register of Historic Places Inventory—Nomination Form

For NPS use only received date entered

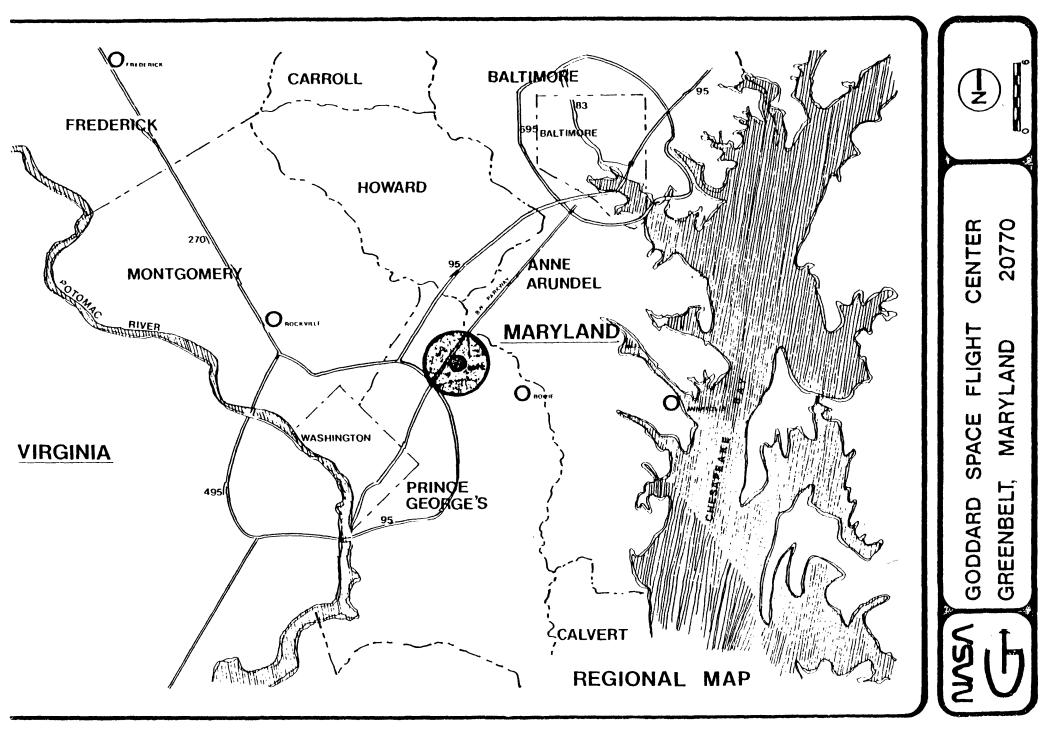
Continuation sheet	Item number	9	Page 1

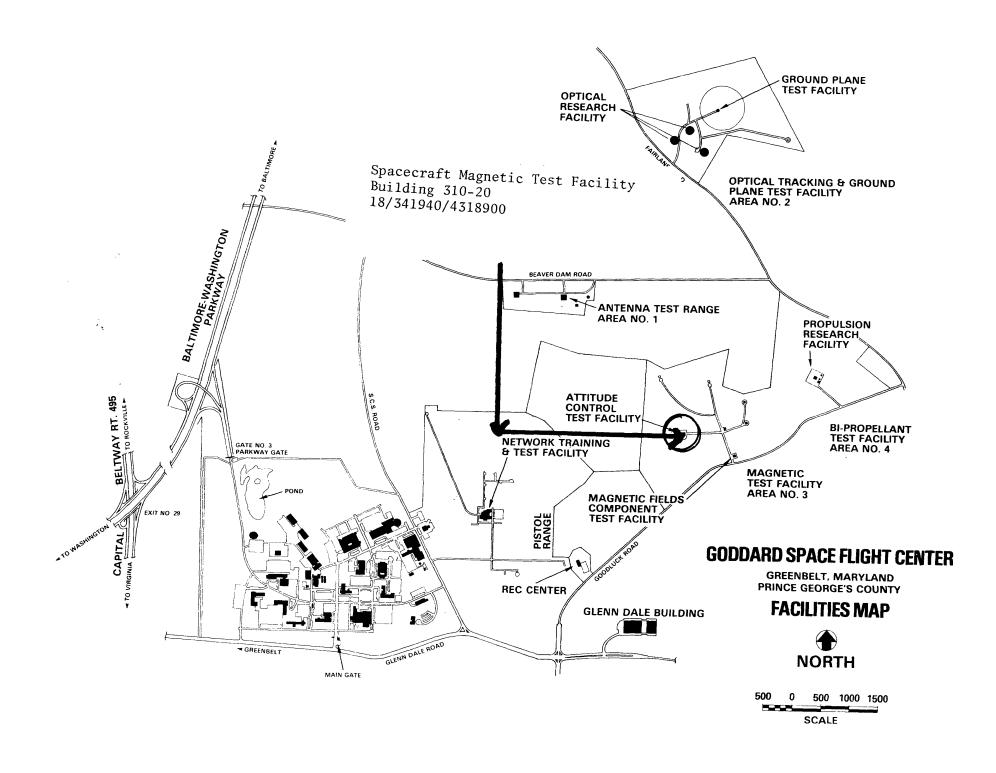
Bibliography

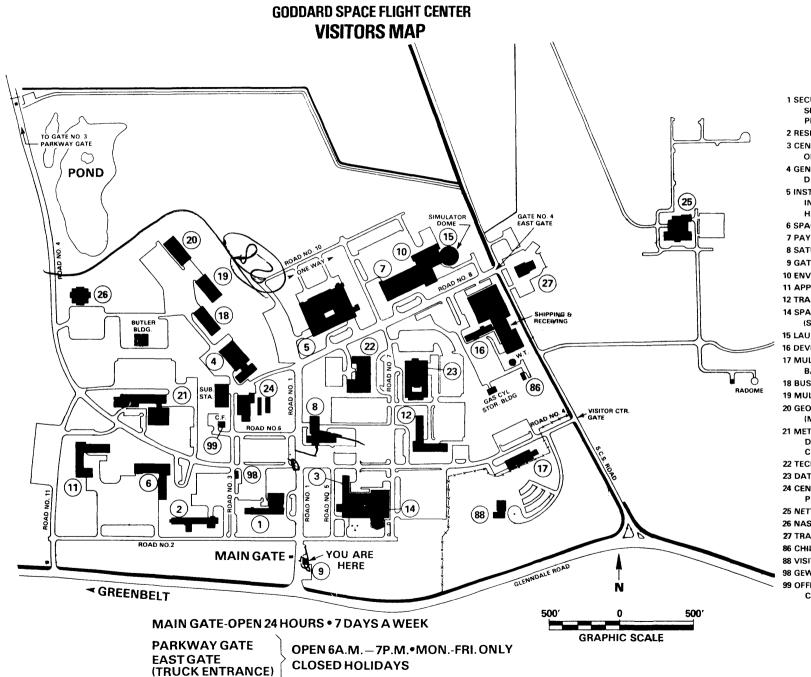
Boyle, J.C. Lunar Roving Vehicle Magnetic Test X-325-72. Greenbelt, Maryland: Goddard Space Flight Center, October 1971.

Technical Facilities Catalog Vol. 1. Washington, D.C.: National Aeronautics and Space Administration, March 1967.

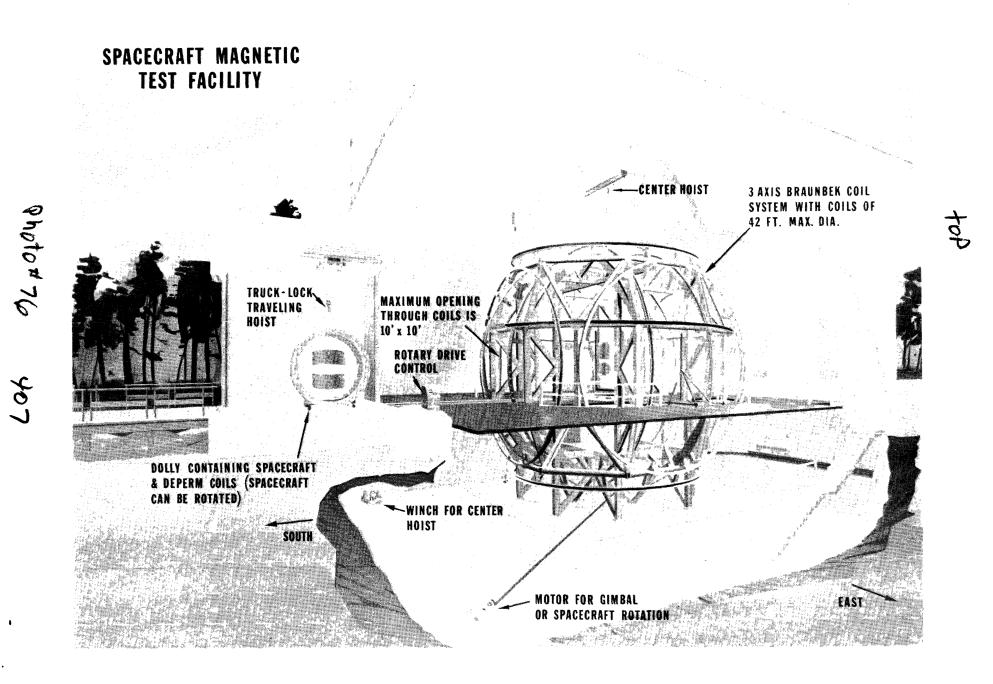
Technical Facilities Catalog Vol. 1. Washington, D.C.: National Aeronautics and Space Administration, October 1974.











- 1. Spacecraft Magnetic Test Facility
- 2. Greenbelt, Maryland
- 3. NASA
- 4. 1971
- 5. NASA, Goddard Space Flight Center Facilities Office
- 6. Cutaway View of Spacecraft Magnetic Test Facility
- 7.66