

COMMENT NO. SQUEE OF STREETS OF

#### FORT MORGAN-A ROMBARDMENT BRAVELY ANSWERED

The battered walls of Fort Morgan, in 1864, tell of a terrific smashing by the Federal navy. But the gallant Confederates returned the blues with amoring courage and skill, the rapidity and accuracy of their fire was rarely equalled in the war. In the terrible conflict

UNITED STATES DEPARTMENT OF THE INTERIOR
NATIONAL PARK SERVICE

## NATIONAL REGISTER OF HISTORIC PLACES PROPERTY PHOTOGRAPH FORM

FOR NPS USE C	NLY		
RECEIVED			
DATE ENTERED			

SEE INSTRUCTIONS IN HOW TO COMPLETE NATIONAL REGISTER FORMS

TYPE ALL ENTRIES -- ENCLOSE WITH PHOTOGRAPH

NAME
I WI LIVEL

HISTORIC

Fort Morgan

AND/OR COMMON

Fort Morgan

### 2 LOCATION

CITY, TOWN

\_\_\_\_VICINITY OF

COUNTY

STATE

Alabama

### **3 PHOTO REFERENCE**

Mobile Point

PHOTO CREDIT From Miller, The Photographic History of the Civil War

DATE OF PHOTO 1864

Baldwin

**NEGATIVE FILED AT** 

### 4 IDENTIFICATION

DESCRIBE VIEW, DIRECTION, ETC. IF DISTRICT, GIVE BUILDING NAME & STREET

PHOTO NO.

Results of the siege

The fold has a first gumboats 12 were killed and 20 wounded. The night after the battle the "Metawas to do in a large ship and the wounded of both sides were taken to Pensacola. The pilot of the captured

"The ship the each the terpedoes, and as she was leaving Pensacola on her return trip Midshipman

Cater of the ship the each the terpedoes, and as she was leaving Pensacola on her return trip Midshipman

Cater of the ship the each the terpedoes, and as she was leaving Pensacola on her return trip Midshipman

Cater of the ship the each the terpedoes, and as she was leaving Pensacola on her return trip Midshipman

Cater of the ship the each the terpedoes, and as she was leaving Pensacola on her return trip Midshipman

Cater of the ship the each the terpedoes, and as she was leaving Pensacola on her return trip Midshipman

Cater of the ship the each the terpedoes, and as she was leaving Pensacola on her return trip Midshipman

Cater of the ship the each the terpedoes, and as she was leaving Pensacola on her return trip Midshipman

Cater of the ship the each the terpedoes, and as she was leaving Pensacola on her return trip Midshipman

Cater of the ship the each the terpedoes, and as she was leaving Pensacola on her return trip Midshipman


Cater of the ship the each the terpedoes, and as she was leaving Pensacola on her return trip Midshipman

Cater of the ship the each the ship the each trip the ship t



UNITED STATES DEPARTMENT OF THE INTERIOR NATIONAL PARK SERVICE

# NATIONAL REGISTER OF HISTORIC PLACES PROPERTY PHOTOGRAPH FORM



SEE INSTRUCTIONS IN HOW TO COMPLETE NATIONAL REGISTER FORMS

TYPE ALL ENTRIES -- ENCLOSE WITH PHOTOGRAPH

1 NAME

HISTORIC

Fort Morgan

Mobile Point

AND/OR COMMON

Fort Morgan

2 LOCATION

CITY, TOWN

\_\_\_VICINITY OF

COUNTY

STATE

Alabama

3 PHOTO REFERENCE

рното сперіт from Miller, The Photographic History

DATE OF PHOTO 1864

Baldwin


of the Civil War

**NEGATIVE FILED AT** 

4 IDENTIFICATION

DESCRIBE VIEW, DIRECTION, ETC. IF DISTRICT, GIVE BUILDING NAME & STREET

Results of the siege, parapet walls, citadel at left.



UNITED STATES DEPARTMENT OF THE INTERIOR
NATIONAL PARK SERVICE

# NATIONAL REGISTER OF HISTORIC PLACES PROPERTY PHOTOGRAPH FORM

FOR NPS USE ONLY
RECEIVED

DATE ENTERED

SEE INSTRUCTIONS IN HOW TO COMPLETE NATIONAL REGISTER FORMS

TYPE ALL ENTRIES -- ENCLOSE WITH PHOTOGRAPH

1 NAME

HISTORIC

Fort Morgan

Mobile Point

AND/OR COMMON Fort Morgan

2 LOCATION

CITY, TOWN

\_\_\_VICINITY OF

COUNTY Baldwin

STATE

Alabama

3 PHOTO REFERENCE

PHOTO CREDIT unknown

DATE OF PHOTO August 1864

NEGATIVE FILED AT National Archives of the United States Washington, D.C.

4 IDENTIFICATION

DESCRIBE VIEW, DIRECTION, ETC. IF DISTRICT, GIVE BUILDING NAME & STREET

PHOTO NO.

Lighthouse and hot shot furnace, after battle of Mobile Bay (Historic photograph)



UNITED STATES DEPARTMENT OF THE INTERIOR
NATIONAL PARK SERVICE

# NATIONAL REGISTER OF HISTORIC PLACES PROPERTY PHOTOGRAPH FORM

FOR NPS USE ONLY

RECEIVED

DATE ENTERED

SEE INSTRUCTIONS IN HOW TO COMPLETE NATIONAL REGISTER FORMS

TYPE ALL ENTRIES -- LENCLOSE WITH PHOTOGRAPH

1 NAME

HISTORIC

Fort Morgan

Mobile Point

AND/OR COMMON

Fort Morgan

2 LOCATION

CITY, TOWN

\_\_VICINITY OF

COUNTY Baldwin STATE Alabama

**3 PHOTO REFERENCE** 

PHOTO CREDIT Unknown

Unknown

DATE OF PHOTO U

Unknown


NEGATIVE FILED AT Alabama Historical Commission

### 4 IDENTIFICATION

DESCRIBE VIEW, DIRECTION, ETC. IF DISTRICT, GIVE BUILDING NAME & STREET

PHOTO NO.

These houses were still on reservation in World War II. Only 3 in this photograph remain.



the state of the s

-

UNITED STATES DEPARTMENT OF THE INTERIOR NATIONAL PARK SERVICE

### NATIONAL REGISTER OF HISTORIC PLACES PROPERTY PHOTOGRAPH FORM

FOR NPS USE ONLY RECEIVED DATE ENTERED

SEE INSTRUCTIONS IN HOW TO COMPLETE NATIONAL REGISTER FORMS TYPE ALL ENTRIES -- IENCLOSE WITH PHOTOGRAPH

#### NAME

HISTORIC Fort Morgan

AND/OR COMMON Fort Morgan

#### **LOCATION**

CITY, TOWN Mobile Point VICINITY OF

COUNTY Baldwin

STATE Alabama

### **PHOTO REFERENCE**

Blanche Higgins Schroer, NPS PHOTO CREDIT

DATE OF PHOTO February 1975

**NEGATIVE FILED AT** 

Historic Sites Survey, NPS

#### IDENTIFICATION

DESCRIBE VIEW, DIRECTION, ETC. IF DISTRICT, GIVE BUILDING NAME & STREET

Washington, D.C.

PHOTO NO.

View down corridor of casement cells, lime deposits cover bricks.



UNITED STATES DEPARTMENT OF THE INTERIOR
NATIONAL PARK SERVICE

# NATIONAL REGISTER OF HISTORIC PLACES PROPERTY PHOTOGRAPH FORM

FOR NP	SUSEC	NLY		
RECEIV	FD			
DATEE	NTERED			

SEE INSTRUCTIONS IN HOW TO COMPLETE NATIONAL REGISTER FORMS

TYPE ALL ENTRIES -- ENCLOSE WITH PHOTOGRAPH

4 4 14	
N/ 081	TATA TO SET
	CALL TO TAKE L.
	IN A IVIE.
	NAME

HISTORIC

Fort Morgan

AND/OR COMMON

Fort Morgan

Mobile Point

### 2 LOCATION

CITY, TOWN

\_\_\_VICINITY OF

COUNTY

STATE

Baldwin

Alabama

#### 3 PHOTO REFERENCE

PHOTO CREDIT Blanche Higgins Schroer, NPS

DATE OF PHOTO February 1975

NEGATIVE FILED AT

Historic Sites Survey, NPS Washington, D.C.

### 4 IDENTIFICATION

DESCRIBE VIEW, DIRECTION, ETC. IF DISTRICT, GIVE BUILDING NAME & STREET Hot shot furnace, Coast Guard station in background.



UNITED STATES DEPARTMENT OF THE INTERIOR
NATIONAL PARK SERVICE

# NATIONAL REGISTER OF HISTORIC PLACES PROPERTY PHOTOGRAPH FORM

FOR NPS USE ONLY
RECEIVED

DATE ENTERED

SEE INSTRUCTIONS IN HOW TO COMPLETE NATIONAL REGISTER FORMS

TYPE ALL ENTRIES -- ENCLOSE WITH PHOTOGRAPH

1 NAME

HISTORIC

Fort Morgan

AND/OR COMMON

Fort Morgan

2 LOCATION

CITY, TOWN

Mobile Point

\_\_\_VICINITY OF

COUNTY Baldwin

DATE OF PHOTO

STATE Alabama

**3 PHOTO REFERENCE** 

PHOTO CREDIT

Blanche Higgins Schroer, NPS

NEGATIVE FILED AT Historic Sites Survey, MPS

Washington, D.C.


4 IDENTIFICATION

DESCRIBE VIEW, DIRECTION, ETC. IF DISTRICT, GIVE BUILDING NAME & STREET

Gun position bases on terreplein

PHOTO NO.

February 1975



Form No. 10-301a (Rev. 10-74) UNITED STATES DEPARTMENT OF THE INTERIOR NATIONAL PARK SERVICE

NATIONAL REGISTER OF HISTORIC PLACES PROPERTY PHOTOGRAPH FORM

FOR NPS USE ONLY RECEIVED DATE ENTERED

#### SEE INSTRUCTIONS IN HOW TO COMPLETE NATIONAL REGISTER FORMS TYPE ALL ENTRIES -- ENCLOSE WITH PHOTOGRAPH

### **NAME**

HISTORIC Fort Morgan

AND/OR COMMON Fort Morgan

### LOCATION

CITY, TOWN Mobile Point

VICINITY OF

COUNTY Baldwin STATE Alabama

### **PHOTO REFERENCE**

PHOTO CREDIT Blanche Higgins Schroer, NPS

Historic Sites Survey, NPS

DATE OF PHOTO February 1975

### **IDENTIFICATION**

DESCRIBE VIEW, DIRECTION, ETC. IF DISTRICT, GIVE BUILDING NAME & STREET


Washington D.C.

PHOTO NO.

in background


**NEGATIVE FILED AT** 

View from Battery Duportail (1898), north, across parapet wall, ca. 1900 housing



UNITED STATES DEPARTMENT OF THE INTERIOR NATIONAL PARK SERVICE

# NATIONAL REGISTER OF HISTORIC PLACES PROPERTY PHOTOGRAPH FORM



SEE INSTRUCTIONS IN HOW TO COMPLETE NATIONAL REGISTER FORMS

TYPE ALL ENTRIES -- ENCLOSE WITH PHOTOGRAPH

1 NAME

HISTORIC

Fort Morgan

AND/OR COMMON

Fort Morgan

2 LOCATION

CITY, TOWN

Mobile Point

\_\_\_VICINITY OF

COUNTY

Baldwin

STATE

Alabama

3 PHOTO REFERENCE

PHOTO CREDIT

Blanche Higgins Schroer, MPS

DATE OF PHOTO


February 1975

NEGATIVE FILED AT

Historic Sites Survey, NPS Washington, D.C.

4 IDENTIFICATION

DESCRIBE VIEW, DIRECTION, ETC. IF DISTRICT, GIVE BUILDING NAME & STREET Battery Duportail (right), original wall (left).



UNITED STATES DEPARTMENT OF THE INTERIOR NATIONAL PARK SERVICE

#### NATIONAL REGISTER OF HISTORIC PLACES PROPERTY PHOTOGRAPH FORM

FOR NPS USE ONLY RECEIVED DATE ENTERED

SEE INSTRUCTIONS IN HOW TO COMPLETE NATIONAL REGISTER FORMS TYPE ALL ENTRIES -- ENCLOSE WITH PHOTOGRAPH

### NAME

HISTORIC Fort Morgan

Fort Morgan

### **LOCATION**

AND/OR COMMON

CITY, TOWN

VICINITY OF

COUNTY Baldwin

DATE OF PHOTO

STATE Alabama

February 1975

### **PHOTO REFERENCE**

Mobile Point

PHOTO CREDIT Blanche Higgins Schroer, NPS

Historic Sites Survey, NPS

### **IDENTIFICATION**

**NEGATIVE FILED AT** 

DESCRIBE VIEW, DIRECTION, ETC. IF DISTRICT, GIVE BUILDING NAME & STREET Battery Duportail (left) and parade and terreplein

Washington, D.C.



UNITED STATES DEPARTMENT OF THE INTERIOR
NATIONAL PARK SERVICE

# NATIONAL REGISTER OF HISTORIC PLACES PROPERTY PHOTOGRAPH FORM

FOR NPS USE ONLY
RECEIVED

DATE ENTERED

SEE INSTRUCTIONS IN HOW TO COMPLETE NATIONAL REGISTER FORMS

TYPE ALL ENTRIES -- ENCLOSE WITH PHOTOGRAPH

1 NAME

HISTORIC

Fort Morgan

AND/OR COMMON

Fort Morgan

2 LOCATION

CITY. TOWN Mobile Point

\_\_\_VICINITY OF

COUNTY

STATE

Alabama

3 PHOTO REFERENCE

PHOTO CREDIT

Blanche Higgins Schroer, NPS

DATE OF PHOTO February 1975

Baldwin

**NEGATIVE FILED AT** 


Historic Sites Survey, NPS Washington, D.C.

**IDENTIFICATION** 

DESCRIBE VIEW, DIRECTION, ETC. IF DISTRICT, GIVE BUILDING NAME & STREET

PHOTO NO.

Battery Duportail (right)



UNITED STATES DEPARTMENT OF THE INTERIOR NATIONAL PARK SERVICE

# NATIONAL REGISTER OF HISTORIC PLACES PROPERTY PHOTOGRAPH FORM

FOR NPS USE ONLY
RECEIVED

DATE ENTERED

SEE INSTRUCTIONS IN HOW TO COMPLETE NATIONAL REGISTER FORMS

TYPE ALL ENTRIES -- ENCLOSE WITH PHOTOGRAPH

1 NAME

HISTORIC

Fort Morgan

AND/OR COMMON

Fort Morgan

2 LOCATION

CITY, TOWN

Mobile Point

\_\_\_VICINITY OF

COUNTY

Baldwin

STATE

Alaba ma

3 PHOTO REFERENCE

PHOTO CREDIT

Blanche Higgins Schroer, NPS

DATE OF PHOTO

February 1975

NEGATIVE FILED AT

Historic Sites Survey, NPS Washington, D.C.

4 IDENTIFICATION

DESCRIBE VIEW, DIRECTION, ETC. IF DISTRICT, GIVE BUILDING NAME & STREET

PHOTO NO.

View of scarp wall and moat



UNITED STATES DEPARTMENT OF THE INTERIOR
NATIONAL PARK SERVICE

# NATIONAL REGISTER OF HISTORIC PLACES PROPERTY PHOTOGRAPH FORM

FOR NPS USE ONLY
RECEIVED

DATE ENTERED

SEE INSTRUCTIONS IN HOW TO COMPLETE NATIONAL REGISTER FORMS

TYPE ALL ENTRIES -- ENCLOSE WITH PHOTOGRAPH

1 NAME

HISTORIC

Fort Morgan

Mobile Point

AND/OR COMMON

Fort Morgan

2 LOCATION

CITY, TOWN

\_\_\_VICINITY OF

COUNTY

Baldwin

STATE

Alabama

3 PHOTO REFERENCE

PHOTO CREDIT

Blanche Higgins Schroer, NPS

DATE OF PHOTO

February 1975

**NEGATIVE FILED AT** 


Historic Sites Survey, NPS Washington, D.C.

4 IDENTIFICATION

DESCRIBE VIEW, DIRECTION, ETC. IF DISTRICT, GIVE BUILDING NAME & STREET

PHOTO NO.

Scarp wall and moat.



UNITED STATES DEPARTMENT OF THE INTERIOR NATIONAL PARK SERVICE

# NATIONAL REGISTER OF HISTORIC PLACES PROPERTY PHOTOGRAPH FORM

FOR NPS USE ONLY
RECEIVED

DATE ENTERED

SEE INSTRUCTIONS IN HOW TO COMPLETE NATIONAL REGISTER FORMS

TYPE ALL ENTRIES -- ENCLOSE WITH PHOTOGRAPH

1 NAME

HISTORIC

Fort Higgins

AND/OR COMMON

Fort Higgins

Mobile Point

2 LOCATION

CITY, TOWN

\_\_\_VICINITY OF

COUNTY

STATE

Alabama

PHOTO REFERENCE

PHOTO CREDIT

Blanche Higgins Schroer, NPS

DATE OF PHOTO FE

Baldwin

February 1975

NEGATIVE FILED AT

Historic Sites Survey, MPS Washington, D.C.

4 IDENTIFICATION

DESCRIBE VIEW, DIRECTION, ETC. IF DISTRICT, GIVE BUILDING NAME & STREET North entrance to fort





Form No. 10-301a (Rev. 10-74) UNITED STATES DEPARTMENT OF THE INTERIOR FOR NPS USE ONLY NATIONAL PARK SERVICE RECEIVED NATIONAL REGISTER OF HISTORIC PLACES PROPERTY PHOTOGRAPH FORM

DATE ENTERED

#### SEE INSTRUCTIONS IN HOW TO COMPLETE NATIONAL REGISTER FORMS TYPE ALL ENTRIES -- ENCLOSE WITH PHOTOGRAPH

### NAME

HISTORIC

Fort Morgan AND/OR COMMON

Fort Morgan

### **LOCATION**

CITY, TOWN Mobile Point

VICINITY OF

COUNTY Baldwin

DATE OF PHOTO

April 1959

STATE

Alabama

## **PHOTO REFERENCE**

National Park Service PHOTO CREDIT

Historic Sites Survey, N.P.S.

### **IDENTIFICATION**

**NEGATIVE FILED AT** 

DESCRIBE VIEW, DIRECTION, ETC. IF DISTRICT, GIVE BUILDING NAME & STREET

PHOTO NO.

View of interior and parade ground.



UNITED STATES DEPARTMENT OF THE INTERIOR NATIONAL PARK SERVICE

# NATIONAL REGISTER OF HISTORIC PLACES PROPERTY PHOTOGRAPH FORM

FOR NPS USE ONLY
RECEIVED

DATE ENTERED

SEE INSTRUCTIONS IN HOW TO COMPLETE NATIONAL REGISTER FORMS

TYPE ALL ENTRIES -- ENCLOSE WITH PHOTOGRAPH

1 NAME

HISTORIC

Fort Morgan

AND/OR COMMON

Fort Morgan

2 LOCATION

CITY. TOWN Mobile Point

\_\_\_VICINITY OF

COUNTY

STATE Alabama

**3 PHOTO REFERENCE** 

PHOTO CREDIT

Unknown

DATE OF PHOTO

1974

NEGATIVE FILED AT

Received from Alabama Historic Commission

4 IDENTIFICATION

DESCRIBE VIEW, DIRECTION, ETC. IF DISTRICT, GIVE BUILDING NAME & STREET

Aerial view, east toward Navy Cove



#### PROPERTY PHOTOGRAPH FURM

DATE ENTERED

## SEE INSTRUCTIONS IN HOW TO COMPLETE NATIONAL REGISTER FORMS TYPE ALL ENTRIES ENCLOSE WITH PHOTOGRAPH

NAME

HISTORIC

Fort Morgan

AND/OR COMMON

Fort Morgan

#### LOCATION

CITY. TOWN

Mobile Point

\_\_\_VICINITY OF

COUNTY

STATE

Baldwin

Alabama\_

### PHOTO REFERENCE

PHOTO CREDIT National Park Service

DATE OF PHOTO April

1959

**NEGATIVE FILED AT** 

#### IDENTIFICATION

DESCRIBE VIEW DIRECTION ETC IF DISTRICT GIVE BUILDING NAME & STREET

(#55676)

last scarp wall



UNITED STATES DEPARTMENT OF THE INTERIOR
NATIONAL PARK SERVICE

# NATIONAL REGISTER OF HISTORIC PLACES PROPERTY PHOTOGRAPH FORM

FOR NPS USE ONLY
RECEIVED

DATE ENTERED

SEE INSTRUCTIONS IN HOW TO COMPLETE NATIONAL REGISTER FORMS

TYPE ALL ENTRIES -- ENCLOSE WITH PHOTOGRAPH

#### 1 NAME

HISTORIC Fort Morgan

AND/OR COMMON Fort Morgan

## 2 LOCATION

**NEGATIVE FILED AT** 

CITY, TOWN Mobile Point

\_\_\_VICINITY OF

COUNTY Baldwin

**DATE OF PHOTO** 

1974

STATE Alabama

#### 3 PHOTO REFERENCE

PHOTO CREDIT Unknown

Alabama Historical Commission

#### **IDENTIFICATION**

DESCRIBE VIEW, DIRECTION, ETC. IF DISTRICT, GIVE BUILDING NAME & STREET

PHOTO NO.

Officer's House #2, looking south.



Form No. 10-301a (Rev. 10-74) UNITED STATES DEPARTMENT OF THE INTERIOR FOR NPS USE ONLY NATIONAL PARK SERVICE RECEIVED NATIONAL REGISTER OF HISTORIC PLACES PROPERTY PHOTOGRAPH FORM DATE ENTERED SEE INSTRUCTIONS IN HOW TO COMPLETE NATIONAL REGISTER FORMS TYPE ALL ENTRIES -- ENCLOSE WITH PHOTOGRAPH NAME HISTORIC

Fort Morgan

Fort Morgan

#### LOCATION CITY, TOWN

AND/OR COMMON

**NEGATIVE FILED AT** 

Mobile Point

VICINITY OF

COUNTY Baldwin

1974

STATE

#### **PHOTO REFERENCE** PHOTO CREDIT

Unknown

Alabama Historical Commission

#### **IDENTIFICATION**

DESCRIBE VIEW, DIRECTION, ETC. IF DISTRICT, GIVE BUILDING NAME & STREET 39th CAC Barracks looking southeast.

DATE OF PHOTO

PHOTO NO.

Alabama



UNITED STATES DEPARTMENT OF THE INTERIOR
NATIONAL PARK SERVICE

NATIONAL REGISTER OF HISTORIC PLACES PROPERTY PHOTOGRAPH FORM

FOR NPS USE ONLY

RECEIVED

DATE ENTERED

SEE INSTRUCTIONS IN HOW TO COMPLETE NATIONAL REGISTER FORMS

TYPE ALL ENTRIES -- ENCLOSE WITH PHOTOGRAPH

## 1 NAME

HISTORIC

Fort Morgan

AND/OR COMMON Fort Morgan

## 2 LOCATION

Mobile Point

\_\_\_VICINITY OF

COUNTY

Baldwin

DATE OF PHOTO

1974

STATE Alabama

## 3 PHOTO REFERENCE

рното credit Unknown

**NEGATIVE FILED AT** 

Alabama Historical Commission

## 4 IDENTIFICATION

DESCRIBE VIEW, DIRECTION, ETC. IF DISTRICT, GIVE BUILDING NAME & STREET 75th CAC barracks, looking northeast

РНОТО NO.



> UNITED STATES DEPARTMENT OF THE INTERIOR NATIONAL PARK SERVICE

#### NATIONAL REGISTER OF HISTORIC PLACES PROPERTY PHOTOGRAPH FORM

FOR NPS USE ONLY RECEIVED DATE ENTERED

#### SEE INSTRUCTIONS IN HOW TO COMPLETE NATIONAL REGISTER FORMS TYPE ALL ENTRIES -- ENCLOSE WITH PHOTOGRAPH

## **NAME**

HISTORIC Fort Morgan

AND/OR COMMON

Fort Morgan

#### LOCATION

CITY, TOWN Mobile Point VICINITY OF

COUNTY Baldwin STATE Alabama.

PHOTO NO.

### **PHOTO REFERENCE**

Unknown PHOTO CREDIT

1974 DATE OF PHOTO

Alabama Historical Commission

## **IDENTIFICATION**

**NEGATIVE FILED AT** 

DESCRIBE VIEW, DIRECTION, ETC. IF DISTRICT, GIVE BUILDING NAME & STREET

Artesian well and natural gas well, drilled in 1890. Old pumphouse foundation in rear. Gas burns unless extinguished by wind and rain. Photo looks northwest.



UNITED STATES DEPARTMENT OF THE INTERIOR
NATIONAL PARK SERVICE

NATIONAL REGISTER OF HISTORIC PLACES PROPERTY PHOTOGRAPH FORM

FOR NPS USE ONLY

RECEIVED

DATE ENTERED

SEE INSTRUCTIONS IN HOW TO COMPLETE NATIONAL REGISTER FORMS

TYPE ALL ENTRIES -- LENCLOSE WITH PHOTOGRAPH

1 NAME

HISTORIC

Fort Morgan

AND/OR COMMON

Fort Morgan

2 LOCATION

Mobile Point

\_\_\_\_VICINITY OF

COUNTY Baldwin

DATE OF PHOTO

Alabama

3 PHOTO REFERENCE

PHOTO CREDIT Unknown

NEGATIVE FILED AT

Alabama Historical Commission

IDENTIFICATION

DESCRIBE VIEW, DIRECTION, ETC. IF DISTRICT, GIVE BUILDING NAME & STREET

PHOTO NO.

1974

Battery Bowyer, constructed 1895.



UNITED STATES DEPARTMENT OF THE INTERIOR
NATIONAL PARK SERVICE

# NATIONAL REGISTER OF HISTORIC PLACES PROPERTY PHOTOGRAPH FORM

FOR NPS USE ONLY

RECEIVED

DATE ENTERED

SEE INSTRUCTIONS IN HOW TO COMPLETE NATIONAL REGISTER FORMS

TYPE ALL ENTRIES -- ENCLOSE WITH PHOTOGRAPH

1 NAME

HISTORIC

Fort Morgan

AND/OR COMMON

Fort Morgan

2 LOCATION

CITY, TOWN

Mobile Point

\_\_\_VICINITY OF

COUNTY Baldwin

STATE Alabama

3 PHOTO REFERENCE

PHOTO CREDIT unknown

DATE OF PHOTO

1974

**NEGATIVE FILED AT** 

Alabama Historical Commission

## 4 IDENTIFICATION

DESCRIBE VIEW, DIRECTION, ETC. IF DISTRICT, GIVE BUILDING NAME & STREET

PHOTO NO.

Battery Dearborn, located near entrance to reservation, constructed 1900, view toward the southwest.



Form No. 10-301a (Rev 10-74) UNITED STATES DEPARTMENT OF THE INTERIOR NATIONAL PARK SERVICE

FOR NPS USE ONLY RECEIVED DATE ENTERED

## NATIONAL REGISTER OF HISTORIC PLACES PROPERTY PHOTOGRAPH FORM

#### SEE INSTRUCTIONS IN HOW TO COMPLETE NATIONAL REGISTER FORMS TYPE ALL ENTRIES -- ENCLOSE WITH PHOTOGRAPH

## **NAME**

HISTORIC Fort Morgan

AND/OR COMMON Fort Morgan

# **LOCATION**

CITY, TOWN Mobile Point

VICINITY OF

COUNTY

DATE OF PHOTO

Baldwin

1974

STATE

Alabama

# **PHOTO REFERENCE**

**PHOTO CREDIT** Unknown

**NEGATIVE FILED AT** 

**IDENTIFICATION** 

DESCRIBE VIEW, DIRECTION, ETC. IF DISTRICT, GIVE BUILDING NAME & STREET Peace Magazine, date unknown

Alabama Historical Commission

PHOTO NO.