NPS Form 10-900			•••* ••	13
United States Department of the Interior National Park Service				OMB No. 1024-0018 Expires 10-31-87
				RECEIVED
Invento See instruction	al Register o ry-Nomina s in How to Complete Na	tion Form		te entered NOV 0.2 1993 NATIONAL REGISTER
1. Nam	-complete applicable s			
historic	High Street 1	Historic Distric	t	
and/or common	Same			
2. Loca	ation			
street & number	IIIgir, Broad	Union Streets	N	A not for publication
city, town B	urlington City	vicinity of		
التطاريب بيدواني فالمتكالة بيبيه يبيها ويتشريهم ويترابه	Jersey code Sification	034 county	Burlington	code 005
Category _X_district building(s) structure site object	Ownership public private _X both Public Acquisition in process being considered NA	Status X_ occupied unoccupied work in progress Accessible yes: restricted X yes: unrestricted no	Present Use agriculture _Xcommercial educational entertainment _X_government industrial military	_X_ museum park _X_ private residence _X_ religious scientific transportation other:
<u>4. Own</u>	er of Proper	ty		
name Mul	tiple			
street & number				
city, town		vicinity of	state	
<u>5. Loca</u>	ation of Lega	al Descriptio	<u>on</u>	
courthouse, regi	stry of deeds, etc. Bur	lington County H	all of Records,	Clerk's Office
street & number	49	Rancocas Road		
city, town	ويكمه الغالب المتعالية المكارية المتعادية والمتناب المتراجع والمتعادية ومروع الم	Holly	state	New Jersey 08060
6. Rep	resentation	III EXISTING S	ourveys	
title NA		has this pro	perty been determined el	igible? <u>yes X</u> no
date			federal sta	te county local
depository for su	urvey records			· · · · · · · · · · · · · · · · · · ·
city, town		·	state	

.~

)

۰.

7. Description

Condition		Check one	Check of
X_ excellent	deteriorated	unaltered	_X_ origi
X good	ruins	X_ altered	move
X fair	unexposed		

Check one X__ original site

moved date

Describe the present and original (if known) physical appearance

The district lies in the north central part of the City of Burlington, and occupies parts of High Street, Union Street and Broad Street (see attached map). High Street, 90 feet wide, is both the historic and physical spine of the district. The land within the district boundaries is flat, due to its riverfront proximity. The two and three hundred blocks of High Street are now lined with trees, planted as part of a recent downtown improvement program; the district is otherwise not characterized by landscape elements, because of the tight urban siting of its buildings. They range in age from c. 1679 to 1972, but most were constructed in the nineteenth century.

Of the 105 buildings in the High Street District the largest is four stories and the smallest one story. Most of the buildings in the district are three stories. Building heights, scale, materials and roof shapes contribute to rather uniform streetscapes, with few breaks in setback or sideyards. The most significant exception is the Friends Meeting House lot. The building is set back 75 feet from the street but a brick wall at the sidewalk helps to tie the building to its surroundings. Alley/streets exist on the West side of High Street, whereas the buildings on the East side of the street are crowded together. Two former alleyways at 321 and 333 High Street were filled with buildings in the 19th century.

The most common building material by far is brick. One of the most unusual structures in the district is the Blue Anchor Inn. Its stone walls cover a brick and wood interior system. Few wood frame structures exist in the district. Many buildings have been sutcoold or covered with permastone, brick facing or more modern veneers very likely the result of damage caused by a high water table, periodic floods and years of poor drainage systems. The Fidelity Bank, at 322 High Street, is an impressive structure with a cast stone face, stone columns and a cast iron canopy over a central entrance. The building at 310 High Street has a tin facing on the second and third floors, unique in the district.

Architectural periods and styles vary considerably, but the architectural common denominator is a three-bay type, two or three stories, with side hall opposite the chimney, dating from the Federal period. The most prominant example is 339 High Street, with its richly ornamented dormer windows. The building at 19 East Broad Street is similar in style, although alterations have obliterated much of its original character.

Some modest two and three-story 18th century structures in the district were originally dwellings, but are now mixed-use buildings. Number 316 High Street has glazed brick headers and a plaster cove cornice that has been restored. Wheatley's Pharmacy, 301 High Street, is a colonial structure with a brick date in the gable end, characteristic of Delaware Valley building practices. Its original donners, sash and plaster cove cornice survive. Friends Meeting, built in 1784, is a long (6 bays), narrow building with little ornamentation, typical of Quaker Meeting houses in Scuthern New Jersey. United States Department of the Interior National Park Service National Register of Historic Places Inventory—Nomination Form High Street HD, Burlington City, Burlington County, NJ Continuation sheet Description Item number 7 Page 2

OMB No. 1024-0018

NPS Form 10-900-a

There are a variety of Victorian-era buildings in the district. Four have wooden cornices, arched window openings and elaborate sash. The best examples of this type are found at 234 High Street (1864), 325 High Street (c. 1885) and 16 East Broad Street (1879). Three buildings (249, 305, 347-349 High Street) are two and one-half stories with 2-over-2 sash and Mansard roofs. Windows in the Mansard roofs are decorated with brackets and other ornamentation. Some later Victorian buildings have pressed-tin decorative elements. The windows are also carefully crafted with a central pane of glass surrounded by many smaller panes (10-12, 23 East Broad Street).

There are three banks in the district built after 1900. Fidelity Bank, referred to above, First National State Bank, 354 High Street, built in 1926, and Farmers' and Mechanics' Bank, 352 High Street, built in 1957. The building materials range from cast stone, brick and granite to polished granite, glass and aluminum. The First National State Bank has a white granite Greek Revival entranceway.

Other interesting twentieth century buildings are located at 314 and 350 High Street The colors and texture of the bricks, the cornices and storefront treatments are distinct in their own right as well as distinct from earlier periods. The most individualistic twentieth-century building is the Jacob Rosenfeld Building (1941) located at 353 High Street. Although there are a number of Art Deco storefronts (317 High Street is the best preserved), the entire Rosenfeld Building is a streamlined Art Moderne commercial block, notable for its curved corner.

Although the High Street District exhibits architectural diversity typical of most New Jersey Main Streets, its few modern intrusions, its masonry structures and its core of 3-bay Federal-type side-hall buildings impart considerable cohesiveness.

Of the 105 buildings in the district 23 are key, 53 are contributing, 14 are contributing/conditional and 15 are non-contributing.

·····

8. Significance

Period	Areas of Significance—C	heck and justify below		
prehistoric 14001499 15001599 _X 16001699 _X 17001799 _X 18001899 _X 1900	 archeology-prehistoric archeology-historic agriculture architecture art commerce communications 		Iandscape architecture Iaw Iiterature military music philosophy X politics/government	e religion science sculpture social/ humanitatian theater transportation other (specify)

Specific dates c. 1682- c. 1941 Builder/Architect Multiple/Unknown

Statement of Significance (in one paragraph)

The High Street Historic District is the core of the original capital of West Jersey, its major street pattern virtually unaltered since 1677 when the City of Burlington was founded. Despite architectural change over a period of more than 300 years, the 18th - and 19th - century mercantile and residential significance of the district can be read clearly in its standing structures. Like Perth Amboy, its East Jersey counterpart, the district is a tangible link to one of New Jersey's earliest urban centers, and reflects the impact of English Quakers on the architecture, planning and governmental attitudes of West Jersey.

Shortly after acquiring the western half of New Jersey from Lord Berkeley, William Penn and other prominent Quakers began planning for the region's settlement. A frame of government commonly referred to as "The Concessions and Agreements...," was drawn up. Shares, or the rights to the land, were sold to investors and potential settlers. The prospect of establishing a new colony where their own principles would govern was particularly appealing to English Quakers, who sought to escape intolerance and persecution at home.

The first group of emigrants was recruited largely from the cities of Yorkshire and London. The initial plan called for the settlement of two tracts of land along the Delaware River. The Yorkshire Quakers were to settle the northern section, or tenth, while their counterparts from London were to take up the southern tenth. However, when they arrived in August 1677, the small contingent soon realized that their best interests lay in establishing a single town. Chygoes Island, or Burlington, was selected as the site of the new settlement.¹

If the opinion of John Cripps, a proprietor, was representative, the builders of the new city were enthusiastic about what they found. Writing to a friend in England, Cripps reported that people who could not live there could hardly live anywhere, and that the Delaware was "as good a river as most in the world" - much better than the Thames.²

Richard Noble, who had previously served as the surveyor for Fenwick's colony at Salem, was employed to lay out the town. He first surveyed High Street, which was described by Cripps as "a straight line drawn from the river side up the land, which is to be the main street, and a market place about the middle." A second street (Broad Street) parallel to the river and crossing the main street on a gentle rise was also laid out, with its width established at 100 feet.³ This intersection became the social, economic and governmental center of the new colony.

High Street was officially established as the dividing line between the Yorkshire and London tenths in 1680. The town lots on the east side of the street were taken up by the settlers from Yorkshire, while the London Quakers settled on the west side of the street.⁴ NPS Form 10-900-8

OMB No. 1024-0018 Exp. 10-31-84

United States Department of the Interior National Park Service

National Register of Historic Places Inventory—Nomination Form

High Street HD, Burlington City, Burlington County, NJ Continuation sheet Significance Item number 8 Page 2

At a town Meeting held on June 18, 1696, Daniel Leeds was directed to produce a map indicating the ownership of town lots.⁵ Leeds' map illustrates the extent to which development was focused along the High Street corridor from the river South to present day Federal Street, where many more smaller lots existed. This trend of development, once begun, was to continue well into the nineteenth century.

By 1700, Burlington was firmly established as a capital city. On the east side of High Street were the brick homes of Thomas Wetherill (331 High Street)⁶, and Joseph⁷ and Dr. Richard Smith⁸ (319, 315 High Street), two members of early Burlington's most influential family. On the west side of the street was the "new" house of Thomas Gardiner⁹ (228 High Street), Treasurer of West Jersey; a hexagonal Meeting House (on the site of the current Meeting House at 340 High Street)¹⁰, and the early home of Thomas Ollive (406 High Street)¹¹, a key figure in the settlement and administration of the colony. A large, brick Courthouse with an open market area at street level and a legislative chamber and jail above, stood in the intersection of Broad and High Streets.¹²

Scattered throughout the homes of the City's first families were the houses and workshops of the artisans, merchants and professional practitioners who served the region around Burlington. Among the early residents was a blacksmith, butcher, carpenter, cordwainer (shoemaker), hatter, saddler and "taylor" [sic].¹³ All the necessities of life could be found at the door steps of High Street.

Buildings constructed expressly for commercial purposes were generally limited to taverns or inns and blacksmith shops, or those businesses serving visitors to the city. Thomas Budd kept a tavern on High Street as early as 1693. On his property at the Southwest corner of High and Pearl Streets were a malt house and brew house, where the beer sold at his establishment was manufactured.¹⁴ The importance of the early inns is best illustrated in a notice appearing in the Pennsylvania Gazette in 1751. Fretwell Wright, proprietor of the Blue Anchor Tavern, advertised that a stage wagon ran from his tavern to New York City.¹⁵

Perhaps the greatest volume of buying and selling in the early city was conducted at the public marketplaces. Two open air markets stood in the center of High Street. The stalls of North Market, the longest of the two, ran from near the town wharf at the foot of High Street over two blocks south beyond the intersection of Pearl Street.¹⁶

In 1698, Gabriel Thomas described South Market as "a delicate great Market House, where they keep their Market. It hath a noble and spacious Hall over-head, where their <u>Sessions</u>, is kept..."¹⁷ From beneath the Courthouse, the market spread north a short distance. The only map on which these market houses appear is one drawn c. 1835, and included in Barber and Howe's <u>The Historical</u> Collection of the State of New Jersey.¹⁸

United States Department of the Interior National Park Service

National Register of Historic Places Inventory—Nomination Form

date entered

OMB No. 1024-0018

Exp. 10-31-84

High Street HD, Burlington City, Burlington County, NJ Continuation sheet Significance Item number 8 Page 3

By the middle of the eighteenth century, the prosperity of the city was noted even by foreign visitors. An English account of 1745 mentions about 250 families, mostly living in well-build brick houses.¹⁹ Throughout the century, Burlington was known for its beauty as well as its mercantile energy. Sarah Eve visited from Philadelphia in 1772, and called the place "an epitome of Town and Country," where large gardens and numerous trees along the streets created a tranquil atmosphere. "It is really excessively pleasant," she concluded, "and pleased me much."²⁰ The veracity of Miss Eve's account is attested to by the waterfront view published with William Birch's map of 1797.²¹ For the first time, building locations are indicated on a map of the City of Burlington. Birch's work confirms the dense development pattern on High and Broad Streets that remains today (see Map #2).

During this century some of New Jersey's most important citizens lived and worked on High Street. Isaac Pearson, New Jersey's first silversmith;²² international merchant Daniel Smith, Jr.²³ (216 High Street); Charles Read,²⁴ ironmaster and Speaker of the New Jersey Assembly; Richard Smith, Jr.,²⁵ international merchant and statesman, and his son, Richard Smith, Esq.,²⁶ a member of the first Continental Congress (406 High Street); and John Lawrence²⁷ (459 High Street), a distinguished attorney and Tory sympathizer, all lived along the main thoroughfare.

By 1800, the Courthouse and South Market had disappeared. A new City Hall and market had been erected at the intersection of High Street and the newly created East Union Street six years earlier.²⁸ The mercantile traditions of High Street continued well into the nineteenth century, as did the penchant of the wealthy and well-known to locate there.

Nathaniel Coleman²⁹ (320 High Street), Silversmith; James Sterling,³⁰ a merchant and Mayor of the City; Joshua M. Wallace,³¹ a member of the New Jersey convention that ratified the U.S. Constitution in 1787; Joseph Bloomfield³² (451 High Street), Governor of the State from 1800 until 1812 and renowned Quaker missionary Stephen Grellet³³ resided on High Street.


The tracks of the Camden and Amboy Railroad were laid down the center of Broad Street in 1833, ushering in a period of significant change in City life. The attention of local activists and reformers turned inward toward the town's various social, political and economic institutions. Even the railroad became a target. Henry C. Carey,³⁴ (406 High Street) a noted economist and muckraker of the era, attacked the rail company for its unethical practices.³⁵

Changes were attempted in other areas as well. Not only was the Blue Anchor Tavern renamed the City Hotel; reformist agitation also caused the buildings' owner to establish a temperance hotel.³⁶ And while this experiment was short-lived, the strength of the reformers was undeniable.

A growing concern for the cultural life of the City led to the construction of Lyceum Hall in 1839. The purpose of the building's sponsors was to provide an auditorium for orators, singers, theatrical productions and political speeches and rallies.³⁷

United States Department of the Interior National Park Service

National Register of Historic Places Inventory—Nomination Form



High Street HD, Burlington City, Burlington County, NJ Continuation sheet Significance Rem number 8 Page 4

The City's Democratic Party also benefitted from the upheavals of the period. The local party had been attracting new members in the two decades following the arrival of U.S. Senator Garret Wall (210 High Street) in 1829.³⁸ A new City Charter was enacted in 1851. Mr. Wall's son, James, was elected Mayor under the new system.³⁹ To celebrate the changes in City government, Lyceum Hall was given to the town for use as a City Hall (432 High Street).⁴⁰

It was during this period that earlier mercantile practices began to change too. Various views of High Street, drawn by John Collins and published in 1847, show a number of storefronts among the houses that lined the main street. In that same year, Edmund Morris, editor of The Burlington Gazette, wrote of the need for more commercial structures on High Street. He expressed his concern that retail trade was being pushed off High Street due to the heavy concentration of residential structures and the resulting lack of buildable lots. After lamenting the demolition of the Pearson/Sterling Mansion, Morris went on to praise the efforts of a local developer and the construction of 302 High Street.⁴¹ He firmly believed that High Street should remain the City's principal commercial district.

Morris' hopes for a thoroughly commercial High Street were eventually realized. From this point forward, many of the homes that lined High Street were either demolished to make way for commercial buildings, or their first floors were converted to stores. The Hooten/Smith Homestead was demolished in 1848 to accomodate the construction of a large store on the site (218 High Street).⁴² A similar fate befell the former home of Proprietary Governor Samuel Jennings in 1882 (204-206 High Street).⁴³ First floor conversions took place in the buildings at 301 High Street (1731; converted c. 1845),⁴⁴ 224 High Street (c. 1797; converted c. 1869)⁴⁵ and the former mansion of Nathaniel Coleman (c. 1792; converted 1864).⁴⁶

Accompanying the new emphasis on business activity along High Street was the organization and construction of financial institutions. Mechanics Bank, organized in 1839, opened its new bank at 11 West Broad Street two years later.⁴⁷ Burlington Savings Institution began operations in 1857 and opened the doors of an impressive new structure in 1881 (since demolished).⁴⁸ In time, two other banking companies located in the business area. The evolving downtown took on the look and feel of a district devoted almost entirely to the delivery of goods and services.

Moreover, the advent of the railroad, with its attendant smoke and ash, and the commercialization of High Street that followed coincided with the mid-nineteenth century taste for villas on romantically landscaped plots; no longer was it fashionable to live conveniently near one's business at the center of town. The 1874 "Bird's-Eye" view map of Burlington reflects this trend.⁴⁹ As time went on, fewer town houses were built in the commercial district. Perhaps the last of these was the Cutter Mansion (449 High Street), erected in 1914.⁵⁰

United States Department of the Interior National Park Service

National Register of Historic Places Inventory—Nomination Form

date antered

Page

OMB No. 1024-0018

5

Exp. 10-31-84

High Street HD, Burlington City, Burlington County, NJ Continuation sheet Significance Item number 8

By 1900, very few residential structures remained on High Street, Among the many storefronts that lined the street one could find a handful of offices, banks and churches. The demolition of older structures and the construction of new buildings, or the conversion of homes for commercial purposes continued unabated into the twentieth century. Even the storefronts changed from one generation to the next.

Architectural Significance

Like most Main Street historic districts, the High Street District includes buildings that reflect the most popular architectural styles in New Jersey during a transitional 18th - 19th century period. That typical architectural diversity is reviewed in the "Physical Description" section of this nomination.

The most important architectural component of the High Street District, however, is its predominant building type, the masonry, 3-bay side-hall dwelling. This building type is found throughout New Jersey during the 18th and 19th centuries in many stylistic guises, but its presence as a standard type here in the district helps us understand its origins and genesis in America.

The Great Fire of London in 1666 marked the beginning of a transformation that would result ultimately in the modern metropolis. Under the influence of Sir Christopher Wren and others, rational planning and classically derived architecture began to replace the largely Medieval urban fabric. Masonry construction for residential architecture became the ideal, and symmetrical facades became the norm for dwellings.

Since the settlement of Burlington began only eleven years after the Great Fire, and since a large percentage of its founders were Londoners, it should come as no surprise that the masonry neoclassical ideal of Restoration London is reflected in the architecture of the High Street District.

An abundance of local clay for bricks," combined with the suitability of the small urban townhouse for Burlington's symbolic and practical aspirations resulted in the adoption of the 3-bay side-hall masonry house as the standard dwelling type. Houses of this description can be found throughout the district, surviving from the early 18th century and continuing into the first third of the 19th century (survey #'s 1,6,8,54). Such a long period of popularity enabled builders to apply differing neoclassical motifs, but here in the district the customary distinctions between Georgian and Federal are more often subsumed into a vernacularized generic type.

Characteristic features include a three bay facade side-hall entry and gable roof of moderate pitch (gammel roofs are rare in the district; see survey #69); single or paired chimneys on the gable end opposite the hass (#40); brick walls (a few decorated in Flemish checker pattern, such as survey #22); gable dormers (#27); simple molded or NPS Form 10-900-8 (1.82)

Continuation sheet

OM8 No. 1024-0018 Exp. 10-31-84

United States Department of the Interior National Park Service

National Register of Historic Places Inventory-Nomination Form

66 Y 11 Y High Street HD, Burlington City, Burlington County, NJ Item number 8 Page 6

coved cornices (#55,69); and pent roofs (#55).

Significance

All of these features, plus general scale and internal plans were most likely adapted from English builder's guides that would have been readily available to the founders of Burlington. William Halfpenny's The Modern Builder's Assistant and several manuals written by Batty Langley are likely sources. Joseph Maxson's Mechanik Exercises includes an illustration in a Renaissance-derived row house that, broken into separate units, could have served as a prototype for the typical High Street house.

Today, High Street's architecture reflects the many changes wrought in the three centuries the City has served as the central core of a large region. From a street of stately homes and dwelling workshops to a modern, twentieth century downtown, the district continued to serve the social and economic needs of each succeeding generation. And through the process of preservation and restoration the physican images of past decades and centuries remain a part of the High Street Historic District.

United States Department of the Interior National Park Service

National Register of Historic Places Inventory—Nomination Form

بادلد منتقاف		Ψ,		
		1710	10967	201
dale er	tered			72
14.20 ⁰ 7	\$2.5.S	1		

Page 7

Esp. 10-31-84

OMB NO. 1024-0018

High Street HD, Burlington City, Burlington County, N Continuation sheet Significance Item number 8

Footnotes

- 1 John E. Pomfret. The Province of West New Jersey 1609-1702 (Princeton University Press, Princeton, 1956) pg. 104.
- ² Samuel Smith. <u>History of Nova Caesarea...</u> (William S. Sharp, Trenton, 1877) pg. 104.
- ³ Pomfret., pg. 106.
- ⁴ George De Cou. Burlington: A Provincial Capital (Harris and Partridge, Inc., Philadelphia, 1945) pg. 26.
- ⁵ Nenry Bisbee, ed. The Island of Burlington (Tom Cook, Publisher, Burlington, 1977) pg. 5.
- Francis Davenport to Thomas Wetherill, 19 September 1700, West Jersey Deeds Vol. B, pg. 706, New Jersey State Archives, Trenton, New Jersey. See also Thomas Wetherill, 1748, New Jersey Wills, pg. 6511-6516, Burlington County, New Jersey State Archives, Trenton, New Jersey. See also an original deed in the possession of John Conroy, Esq., 331 High Street, Burlington, New Jersey.
- Nathaniel Douglass to Joseph Smith, 8 November 1697, West Jersey Deeds Vol. BBB, pg. 179, New Jersey State Archives, Trenton, New Jersey. See also Richard Smith, 1750, New Jersey Wills, pg. 4867-4870, Burlington County, New Jersey State Archives, Trenton, New Jersey.
- B Joseph Scattergood to Richard Smith, 10 May 1700, West Jersey Deeds Vol. A-C, pg. 454, New Jersey State Archives, Trenton, New Jersey.
- 9 Thomas Gardner, 1696, Unrecorded Wills Vol. 2, pg. 163-170, New Jersey State Archives, Trenton, New Jersey.
- ¹⁰ De Cou., pg. 56-58.
- 11 Thomas Olive to Oliver Hooten, 27 September 1682, West Jersey Deeds Vol. B, pg. 13, New Jersey State Archives, Trenton, New Jersey.
- 12 De Cou., pg. 56-57. See also William Schemerhorn. History of Burlington (Enterprise Publishing Co., Burlington, 1927) pg. 38.
- 13 various West Jersey Deeds in the New Jersey State Archives, Trenton, New Jersey.
- 14 Thomas Budd to Samuel Jennings, 14 November 1693, West Jersey Deeds Vol. GG. pg. 184, New Jersey State Archives, Trenton, New Jersey.

United States Department of the Interior National Park Service

National Register of Historic Places Inventory—Nomination Form

rdeNISS (iae only Based (in the only received dates intered

Significance Item number Page 8 Continuation sheet 8 15 Charles S. Boyer. Old Inns and Taverns in West Jersey. (Camden County Historical Society, Camden, 1962) pg. 36. See also De Cou, pq. 97. 16 Schemerhorn., pg. 36. 17 Ibid., pg. 38. 18 John W. Barber and Henry Howe. Historical Collections of the State of New Jersey (S. Tuttle, New York, 1844) pg. 95. 19 Oral S. Coad. New Jersey in Travelers Accounts: 1524-1971 (Scarecrow Press Inc., Metuchen, N.J., 1972) pg. 15. 20 Ibid., pg. 27. 21 Bisbee., pg. 7. 22 Estate of John Wills to Isaac Pearson, 11 November 1715, West Jersey Deeds Vol. BBB, pg. 316, New Jersey State Archives, Trenton, New Jersey. See also West Jersey Deeds Vol. D, pg. 255, Vol. M, pg. 456, Vol. 0, pg. 493 and Vol. 0, pg. 495. 23 Daniel Smith 1742, New Jersey Wills, pg. 3507-3510, Burlington County, New Jersey State Archives, Trenton, New Jersey. See also R. Morris Smith. The Burlington Smiths: A Family History (E. Stanley Hart, Philadelphia, 1877) pg. 99-100. 24 Samuel Noble to Charles Read, 3 November 1755, West Jersey Deeds Vol. M, pg. 456, New Jersey State Archives, Trenton, New Jersey. See also Carl Raymond Woodward. Ploughs and Politics: Charles Read 1715-1774 (Rutgers University Press, New Brunswick, New Jersey, 1941) pg. 42. 25 John Allen to Richard Smith, Jr., 10 October 1739, West Jersey Deeds Vol. Q, pg. 249, New Jersey State Archives, Trenton, New Jersey. See also Richard Smith, Jr., 1750, New Jersey Wills, pg. 4875-4877, Burlington County, New Jersey State Archives, Trenton, New Jersey.

> 26 Samuel Smith to Richard Smith, Esq., 27 April 1761, West Jersey Deeds Vol. Q, pg. 255, New Jersey State Archives, Trenton, New Jersey. See also Lloyd E. Griscom. "This Smith Became Member of Continental Congress," <u>Burlington County Times</u>, 2 January 1975, pg. 13.

High Street HD, Burlington City, Burlington County, NJ

OMB No, 1024-0018 Exp. 10-31-84

United States Department of the Interior National Park Service

National Register of Historic Places Inventory—Nomination Form

Far NPS lise only Book 12 201 received date antereda

OMB No. 1024-0018

Exe. 10-31-84

High Street HD, Burlington City, Burlington County, NJ Continuation sheet Significance Item number 8 Page 9

> 27 George De Cou. James Fenimore Cooper's Birth and Early Life in Burlington (Burlington County Historical Society, Mt. Holly, 1943) pg. 7. See also "Captain James Lawrence,". Docent Update (unpublished manuscript of the Burlington County Historical Society, Burlington, New Jersey, July, 1983).

28 Schemerhorn., pg. 42.

- Ann Jones to Nathaniel Coleman, 3 October 1793, West Jersey Deeds Vol. A-S, pg. 3, New Jersey State Archives, Trenton, New Jersey. See also Carl M. Williams. Silversmiths of New Jersey 1700-1825 (Geo. S. McManus Co., Philadelphia, 1949) pg. 25-31.
- ³⁰ Langston Carlile to James Sterling, 5 November 1770, West Jersey Deeds Vol. A-B, pg. 493. See also Henry Bisbee, ed. "Mr. Stirling's Wonderful Store," The Burlington Story, Vol. 11, No. 2, 1981, pg. 1,4.
- 31 Joseph Smith to Joshua M. Wallace, 8 April 1784, West Jersey Deeds Vol. A-N, pg. 153. New Jersey State Archives, Trenton, New Jersey. See also "Joshua M. Wallace," <u>Biographical</u> <u>Encyclopedia of New Jersey of the 19th Century</u> (Galaxy, Philadelphia, 1877) pg. 431.
- John Collins "Views of the City of Burlington, New Jersey" (commonly referred to as the Collins Prints) Copyright P. H. Bisbee, Esq., Burlington, New Jersey, 1979 in the collection of the Burlington County Historical Society, Burlington, New Jersey. See also Henry Bisbee, ed. "Disastrous Fire Hits Burlington City," <u>The Burlington</u> Story, Vol. 7, No. 4, pg. 5.
- 33 De Cou., Burlington: A Provincial Capital, pg. 108.
- 34 Joseph Drinker to Henry C. Carey, 1 December 1833, Burlington County Deeds Vol I-3, pg. 77, Burlington County Hall of Records, Mt. Holly, New Jersey.
- ³⁵ Diane Ludin. "Since 1770, Carey-Wright House Served Burlington," Burlington County Times, 13 January 1984, pg. 11.

and the second second

- ³⁶ Schemerhorn., pg. 95-96.
- ³⁷ Ibid., pg. 112.

United States Department of the Interior National Park Service

National Register of Historic Places Inventory—Nomination Form

For NPSiuse only received date entered.

OMB No. 1024-0018

Exp. 10-31-84

High Street HD, Burlington City, Burlington County, No

- Continuation sheet Item number Page 10 Significance 38 Charles Richie to Ann M. Tyler, 11 May 1827, Burlington County Deeds Vol. U-2, pg. 188, Burlington County Hall of Records Mt. Holly, New Jersey and Ann M. Tyler to Elihu Chauncey, 20 August 1828, Burlington County Deeds Vol. X-2, pg. 324, Burlington County Hall of Records, Mt. Holly, New Jersey. See also Henry S. Haines. Site where Franklin Printed Paper Money," The Burlington Enterprise, 14 April 1921, pg. unk. in the collection of the Burlington County Historical Society, Burlington, New Jersey. 39 Henry Bisbee, ed. "Mayor James W. Wall," The Burlington Story, Vol. 13, No. 3, 1983, pg. 2. See also Schemerhorn., pg. 131. 40 Schemerhorn., pg. 112. 41 Bisbee, ed., The Burlington Story, Vol. 11, No. 2, 1981, pg. 1. 42 Executors of Mary S. Morris to Thomas and William Hopkins, 2 October 1848. Burlington County Deeds Vol. S4, pg. 706, Burlington County Hall of Records, Mt. Holly, New Jersey. See also Executors of Mary S. Morris to William Jenks Morris 15 December 1858, Burlington County Deeds Vol. H6, pg. 104, Burlington County Hall of Records, Mt. Holly, New Jersey. 43 Henry Bisbee, ed. "It's Time We Recreate a Few Buildings," The Burlington Story Vol. 13, No. 1, 1983, pg. 3. 44 Collins, "Views of the City of Burlington, ... " (The Collins Prints). See also John Collins, ed. Reminiscenses of Isaac and Rachel (Budd) Collins... (J. B. Lippincott Co., Philadelphia, 1893) pg. 7 and De Cou. pg. 104. 45 Haines., "Site Where Franklin Printed Paper Money," pg. unk. See also Joseph Butcher to Benjamin Gauntt, 23 March 1869, Burlington County Deeds Vol. Y-2, pg. 292, Burlington County Hall of Records, Mt. Holly, New Jersey.
 - 46 Inscription on board in the possession of James Waitz, Sr., 320 High Street. See also Haines, pg. unk., and De Cou, pg. 104.
 - 47 . One Hundred Years of Faithful Service (Burlington City Printing Co., Burlington, 1939) pg. 16. (commemorative booklet).
 - 48 . Fifty Years: The Burlington Savings Institution (The Biddle Press, Philadelphia, 1907) pg. 2. (commemorative booklet).
 - ⁴⁹ Bisbee, ed. The Island of Burlington, pg. 15.
 - 50 Interview with Joseph Hogan, Owner, 449 High Street, September 1986. See also Ella D. Abdill and William M. to Jennie L. Cutter, 1 July 1910, Burlington County Deeds Vol. 460, pg. 443,

9. Major Bibliographical References

See continuation sheets.

10. Ge	ographical Da	nta	
Acreage of nomi Quadrangle nam UT M References	nated property <u>±26</u> ne <u>Bristol, NJ</u> Quad		Quadrangle scale 1:24,000
1 8 5 1 Zone Easti	120120 41436512 ng Northing	B 1 8 Zone	5 1 2 1 4 0 4 4 3 6 2 4 0 Easting Northing
1 8 5 1	2220 443594	$[0] D [1]^8]$	5 1 2 0 6 0 4 4 3 5 9 0 0
1,8 51	2000 443622	0 F 1 8	5 1 1 8 6 0 4 4 3 6 1 4 0
1,8 51	1 8 4 0 4 4 3 6 1 8	10 н [1,8]	5 1 1 9 4 0 4 4 3 6 2 2 0
	ry description and justification sheets 10	J I 8	511840 4436420 511900 4436480 p#1.
st all states	and counties for propertie	s overlapping state or c	ounty boundaries NA
ate	code	county	code
ate	code	county	code
1. For	m Prepared E	By	
me/title	Robert Guter/ Rob	ert Thompson	
ganization	Acroterion / City	of Burlington d	late August, 1986
eet & number	161 W, 73rd St./	523 High Street _t	elephone (609) 386-5072
y or town	New York, NY 1002	3 / Burlington, _s	NJ 08016
2. Sta	te Historic P	reservation	Officer Certification
e evaluated sig	gnificance of this property with		
i5), I hereby not cording to the	minate this property for inclus criteria and procedures set for	ion in the National Register	oric Preservation Act of 1966 (Public Law 89- r and certify that it has been evaluated prvice.
ate Historic Pro	eservation Officer signature	fame	
e Assista	ant Commissioner fo	r Natural & Hist	oric date /0/25/13
	rtify that this property is includ	Resources/ ded in the National Register	r lunden
	R.W. Andun		date 12/15/93
and the second			
and the second	National Register		date

United States Department of the Interior National Park Service

National Register of Historic Places Inventory—Nomination Form

High Street HD, Burlington City, Burlington County, No Bibliography Item number 9 Continuation sheet

Principal Sources Consulted

- Barber, John W. and Howe, Henry. Historical Collection of the State of New Jersey New York: S. Tuttle, 1844.
- Bisbee, Henry, ed. The Island of Burlington. Burlington: Tom Cook, Publisher, 1977. (a valuable collection of maps).
- Bisbee, Henry, ed. The Burlington Story Vol. 1, No. 1, 1971 Vol. 13, No. 2, 1983.
- Boyer, Charles. Old Inns and Taverns in West Jersey. Camden: Camden County Historical Society, 1962.
- Coad, Oral S. New Jersey in Travelers Accounts: 1524-1971. Metuchen, N.J.: Scarecrow Press, Inc., 1972.
- Collins, John, ed. Reminiscenses of Isaac and Rachel (Budd) Collins. Philadelphia: J. B. Lipponcott Co., 1893.
- De Cou, George. Burlington: A Provincial Capital. Philadelphia: Harris and Partridge, Inc., 1945.
- Pomfret, John E. The Province of West New Jersey 1609-1702. Princeton: Princeton University Press, 1956.
- Schemerhorn, William. History of Burlington. Burlington: Enterprise Publishing Co., 1927.
- Smith, R. Morris. The Burlington Smiths: A Family History. Philadelphia: E. Stanley Hart, 1877.
- Smith, Samuel. History of Nova Caesarea... Trenton: William S. Sharp, 1877.
- Williams, Carl M. Silversmiths of New Jersey 1700-1825. Philadelphia: Geo. S. McManus Co., 1949.
- Woodward, Carl Raymond. Ploughs and Politics: Charles Read 1715-1774. New Brunswick: Rutgers University Press, 1941.

Pamphlets

.....

- De Cou, George. "James Fenimore Cooper's Birth and Early Life in Burlington." Burlington County Historical Society, 1943.
- "One Hundred Years of Faithful Service." a promotional brochure of the Mechanics National Bank of Burlington, 1939.

OMB No. 1024-0018

1

Exp. 10-31-84



Page

United States Department of the Interior National Park Service

National Register of Historic Places Inventory-Nomination Form

High Street HD, Burlington City, Burlington County, NJ Continuation sheet Bibliography Item number 9

Pamphlets (cont'd)

"Fifty Years: The Burlington Savings Institution." a promotional brochure of the Burlington Savings Institution, 1907.

Newspapers

- Griscom, Lloyd E. "This Smith Became Member of Continental Congress." Burlington County Times January 2, 1975, pg. 13.
- Haines, Henry S. "Site Where Franklin Printed Paper Money." The Burlington Enterprise April 14, 1921, pg. unk.
- Ludin, Diane. "Since 1770, Carey-Wright House Served Burlington." Burlington County Times January 13, 1984, pg. 11.

Lithographs

Collins, John. "Views of the City of Burlington, New Jersey: 1847." copyright by P. H. Bisbee, 1979. an excellent collection of streetscape drawings.

Deeds (by date)

- Thomas Olive to Oliver Hooten, 27 September 1682, West Jersey Deeds, Vol. B, pg. 13. Office of the Secretary of State, Archives Division, Trenton, New Jersey.
- Nathaniel Douglass to Joseph Smith, 8 November 1697, West Jersey Deeds, Vol. BBB, pg. 179. Office of the Secretary of State, Archives Division, Trenton, New Jersey.
- Thomas Budd to Samuel Jennings, 14 November 1693, West Jersey Deeds, Vol. GG, pg. 184. Office of the Secretary of State, Archives Division, Trenton, New Jersey.
- Joseph Scattergood to Richard Smith, 10 May 1700, West Jersey Deeds, Vol. A-C, pg. 454. Office of the Secretary of State, Archives Division, Trenton, New Jersey.
- Francis Davenport to Thomas Wetherill, 19 September 1700, West Jersey Deeds, Vol. B, pg. 706. Office of the Secretary of State, Archives Division, Trenton, New Jersey.
- Estate of John Wills to Isaac Pearson, 11 November 1715, West Jersey Deeds, Vol. BBB, pg. 316. Office of the Secretary of State, Archives Division, Trenton, New Jersey.

OMB No. 1024-0018 Exp. 10-31-84

Far NRS use only received dale entered

Page 2

United States Department of the Interior National Park Service

National Register of Historic Places Inventory—Nomination Form

For NPS use only received date entered

OMB No. 1024-0018

Exp. 10-31-84

High Street HD, Burlington City, Burlington County, NJ Continuation sheet Bibliography Item number 9

Page 3

Deeds (by date - continued)

John Allen to Richard Smith, Jr., 10 October 1739, West Jersey Deeds, Vol. Q, pg. 249. Office of the Secretary of State, Archives Division, Trenton, New Jersey.

- Samuel Noble to Charles Read, 3 November 1755, West Jersey Deeds, Vol. M, pg. 456. Office of the Secretary of State, Archives Division, Trenton, New Jersey.
- Samuel Smith to Richard Smith, Esq., 27 April 1761, West Jersey Deeds, Vol. Q, pg. 255. Office of the Secretary of State, Archives Division, Trenton, New Jersey.
- Langston Carlile to James Sterling, 5 November 1770, West Jersey Deeds, Vol. A-B, pg. 493. Office of the Secretary of State, Archives Division, Trenton, New Jersey.
- Joseph Smith to Joshua M. Wallace, 8 April 1784, West Jersey Deeds, Vol. A-N, pg. 153. Office of the Secretary of State, Archives Division, Trenton, New Jersey.
- Ann Jones to Nathaniel Coleman, 3 October 1793, West Jersey Deeds, Vol. A-S, pg. 3. Office of the Secretary of State, Archives Division, Trenton, New Jersey.
- Charles Richie to Ann M. Tyler, 11 May 1827, Burlington County Deeds, Vol. U-2, pg. 188. Office of the Burlington County Clerk, Burlington County Hall of Records, Mt. Holly, New Jersey.
- Ann M. Tyler to Elihu Chauncey, 20 August 1828, Burlington County Deeds, Vol. X-2, pg. 324. Office of the Burlington County Clerk, Burlington County Hall of Records, Mt. Holly, New Jersey.
- Joseph Drinker to Henry C. Carey, 1 December 1833, Burlington County Deeds, Vol. I-3, pg. 77. Office of the Burlington County Clerk, Burlington County Hall of Records, Mt. Holly, New Jersey.
- Executors of Mary S. Morris to Thomas and William Hopkins, 2 October 1848, Burlington County Deeds, Vol. S-4, pg. 706. Office of the Burlington County Clerk, Burlington County Hall of Records, Mt. Holly, New Jersey.
- Executors of Mary S. Morris to William Jenks Morris, 15 December 1858, Burlington County Deeds, Vol. H-6, pg. 104. Office of the Burlington County Clerk, Burlington County Hall of Records, Mt. Holly, New Jersey.
- Joseph Butcher to Benjamin Gauntt, 23 March 1869, Burlington County Deeds, Vol. Y-2, pg. 292. Office of the Burlington County Clerk, Burlington County Hall of Records, Mt. Holly, New Jersey.
- Ella D. Abdill and William M. to Jennie L. Cutter, 1 July 1910, Burlington County Deeds, Vol. 460, pg. 443. Office of the Burlington County Clerk, Burlington County Hall of Records, Mt. Holly, New Jersey.

United States Department of the Interior National Park Service

National Register of Historic Places Inventory—Nomination Form

High Street HD, Burlington City, Burlington County, NJ Continuation sheet <u>Bibliography</u> Item number 9

Wills (by date)

Thomas Gardner, 1696, Unrecorded Wills Vol. 2, pg. 163-170. Office of the Secretary of State, Archives Division, Trenton, New Jersey.

Daniel Smith, 1742, New Jersey Wills, pg. 3507-3510, Burlington County.

Thomas Wetherill, 1748, New Jersey Wills, pg. 6511-6516, Burlington County.

Richard Smith, 1750, New Jersey Wills, pg. 4867-4870, Burlington County.

Richard Smith, Jr., 1750, New Jersey Wills, pg. 4875-4877, Burlington County.

Note: Only those sources referenced in the Statement of Significance are listed above. In particular, the many deeds and wills consulted for this survey are too numerous to list here. The most complete compilation of these invaluable primary source documents may be found in the Burlington Central Business District Survey, Vol. 1-5 at City Hall Annex, City of Burlington, New Jersey.



Page

date entered

OMB No. 1024-0018 Exp. 10-31-84

OMB No. 1024-0018 Exp. 10-31-84

United States Department of	the	Interior	
National Park Service			

National Register of Historic Places Inventory—Nomination Form

For NPS:use only received. date entered. NJ

High Street HD, Burlington City, Burlington County, NJ Continuation sheet Geographical Date Item number 10 Page 1

GEORGRAPHICAL DATE

City of Burlington, Burlington County, New Jersey, scale 1'' = 400'. This map is a composite assembled from sheets 6, 7, 13, 32A, 35 and 36 of the tax map. "City of Burlington, Burlington County, N.J." drawn in May 1923 and last updated in February 1986.

The boundries of the High Street Historic District were delineated to include to the greatest extent possible the downtown commercial area of the City as it developed historically and ith the fewest intrusions possible. Some noncommercial structures are included and not identified as intrusions by virtue of their importance to the development of the downtown.

The northern boundry of the district begins at the Southwest corner of High and Pearl Streets and runs west along Pearl Street 100 feet to the corner of a residential property facing Pearl Street. It then turns South and runs about 100 feet to a property line of Temple B'nai Isreal. On the eastern side of the line near Pearl Street is a late seventeenth century industrial/archeological site.

The line then turns west and runs generally along the northern border of the Temple B'Nai Isreal ground (upon which the building at 210 High Street is located). This line runs to the middle of the block where it forms its western boundry and meets the eastern boundry of the Burlington Historic District, a largely residential district entered in the National Register in March 1975.

The western boundry continues southerly to the rear property lines of West Union Street, a residential area. The boundry turns east at this point and runs to the rear property lines of 228, 230 High Street and 1, 3, 5 West Union Street upon which structures whose primary uses are commercial now stand. The line then turns south along these rear property lines and crosses West Union Street where it touches a point on the South side of the street about seventy five feet West of High Street. The boundry then follows the rear property lines of various High Street lots. On the west side of this line are the residential structures that line West Union Street and on the east are a commercial/archeological site and High Street buildings.

The boundry then turns west along Ellis Alley and runs to the middle of the block and meets the eastern boundry of the Burlington Historic District. The line then runs along the middle of the block to the northern property line of Friends Meeting. It then turns west along the brick wall surrounding the Meeting House and goes to Wood Street where it follows the wall south to the southern boundry of the property. It then runs easterly along the wall to a point about 150 feet west of High Street. On the northern side of the line is Friends Meeting Burial Ground and on the South West Broad Street properties with a variety of building types and uses.

.... 1

Exp. 10-31-84 0-12 **United States Department of the Interior** National Park Service Far NPS use anly **National Register of Historic Places** received **Inventory**—Nomination Form date entered High Street HD, Burlington City, Burlington County, NJ Geographical Data Item number 10 Page 2 Continuation sheet

OMB No. 1024-0018

NPS Form 10-900-

The boundry turns south and runs generally along the western property line of 17 West Broad Street and runs across West Broad Street to the western end of the Blue Anchor Inn building. The line continues southerly about 120 feet to the southern property line of 406 High Street. On the west side of this boundry is a parking lot and modern bank facility.

The boundry then turns west along the northern property line of 412 High Street to a narrow right-of-way between High Street buildings and residential properties on Locust Avenue. The line follows the right-of-way south through a parking lot at the north and rear of City Hall to Iris Lane. The line then follows Iris Lane south to the southern property line of 454 High Street.

The southern boundry of the district then turns east along the building at 454 High Street. On the south side of the line is a macadam parking lot with Federal Street beyond.

At High Street the lines turns southeasterly and runs to theoproperty line between 467 High Street and residential structures on East Federal Street. The line runs from High Street about 200 feet east to the eastern boundry of the district.

The boundry then runs north in a straight line to Library Street. On the west side of the line are High Street buildings and on the east are a cemetary and residential properties facing Lawrence Street. The line then runs along the northsouth portion of Library Street to East Broad Street. At this point there is a modern apartment complex and a civic/commercial archeological site on the west side of the boundry and on the east side of the line a church and church related buildings.

From here the line crosses East Broad Street in a northeasterly direction to the west side of Stacy Street. The boundry then runs along Stacy Street north to the entrance to the 300 block parking lot. The line turns west along the rear property lines of East Broad Street buildings and a sidewalk and terminates at the rear property line of 347-349 High Street. At this point the line turns north and runs along the rear property lines of High Street and a sidewalk. The line crosses East Union Street turning northwest to the rear property line of the Exchange Building (High and East Union Streets) and then follows the rear property lines of High Street to Pearl Street. The eastern boundry of the district touches upon streets and sidewalks exclusively. On the western side of the line are building and archealogical sites, the most important of which is located at the northwestern corner of the district.

The northern boundry of the district then turns west along Pearl Street and the archealogical site and runs west across High Street to the point of beginning. One the northern side of this boundry is vacant divider strip between east and west bound Pearl Street, the street and a large, vacant tract of waterfront development property. And while the vacant waterfront property has a great amount of underground historic archeological resources most of the structures that occupied this site were residential.

United States Department of the Interior National Park Service

National Register of Historic Places Inventory—Nomination Form

High Street HD, Burlington City, Burlington County, No Continuation sheet Geographical Date Item number 10 Page

MAP #1

High Street Historic District Boundry Map

MAP #2

William Birch, Island of Burlington, 1797

MAP #3

M. Dripps, Plan of the City of Burlington, 1849

MAP #4

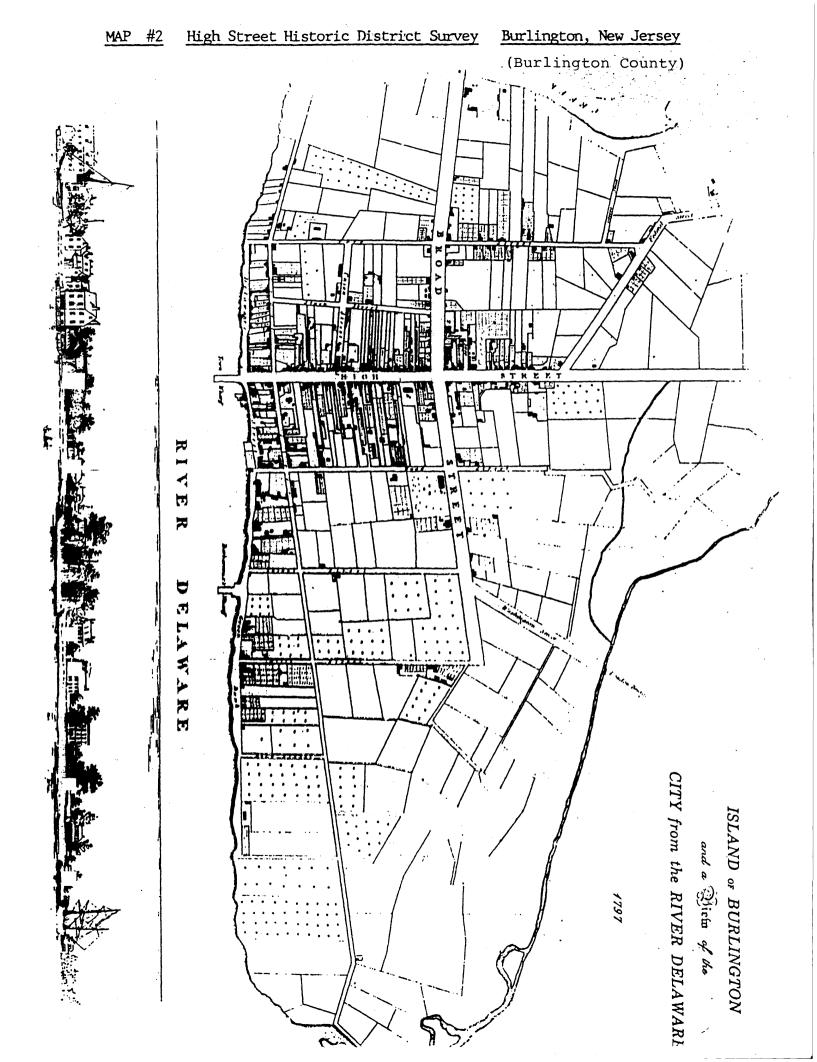
Fawler and Bailey, Burlington, N.J., 1874

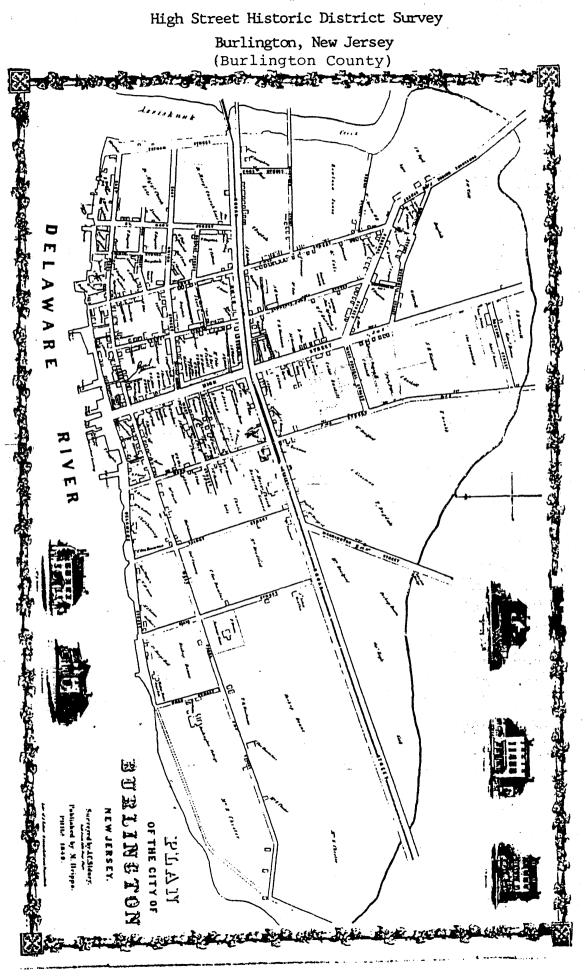
MAPS 2-4 from Henry Bisbee, ed. The Island of Burlington (Tom Cook, Publisher, Burlington, 1977) pg. 7,12,15.




OMB No. 1024-0018 Exp. 10-31-84

Page 3-6





MAP # 3



MAP # 4

°F-054 32	NEW JERSEY DEPARTMENT OF ENVIRONMENTAL PROTEC THE OFFICE OF NEW JERSEY HERITAGE INDIVIDUAL STRUCTURE SURVEY FORM	TION HISTORIC SITES INVENTORY NO. 0305-1					
	HISTORIC NAME: Hoskins House LOCATION: 202 High Street	COMMON NAME: BLOCK/LOT 12/2					
	MUNICIPALITY: City of Burlington USGS QUAD: Bristol OWNER/ADDRESS: City of Burlington 432 High St., Burlington, NJ	COUNTY: Burlington UTM REFERENCES: Zone/Easting/Northing					
(AUE	DESCRIPTION						
алы туан	Construction Date: 1796-97 (restored 1983)	Source of Date: Book E, pg. 448 Burlington County Deeds					
	Architect: Restoration by John Milner	Builder: John Hoskins, Jr. & Joshua Raper Smith					
JEKSEY 023	Style: Federal	Form/Plan Type: 3 bay side-hall block					
NEW 192 - 2	Number of Stories: 2 1/2						
90) 2	Foundation: cut fieldstone watertable						
	Exterior Wall Fabric: Flemish bond brick						
0FFI 08625	Fenestration: $6/6 \& 9/6$ sash with molded architraves, sills and 3-panel shutters						
TECTION, W JERSEY	Roof/Chimneys: wood shingled gable with wooder round-arched window Additional Architectural Description:	n cove cornice and gabled dormer with					
LAVING AND PROFECTION, CN 404, TRENTON, NEW JERSEY	The focal point of the facade is with paneled pilasters, round an	s a broken pediment entry frontispiece rched fanlight and 6-panel door.					
o S S							
I NICH		Net Browning					
NEW JERSEY DEPARTMEN		Map (Indicate North)					

TING, BOUNDARY DESCRIPTION, AND RELATED STRUCTURES:
URROUNDING ENVIRONMENT: Urban 🖾 Suburban 🗔 Scattered Buildings 🗔 pen Space 🗇 Woodland 🗔 Residential 🗔 Agricultural 💭 Village 🗔 ndustrial 🗔 Downtown Commerical 🖾 Highway Commercial 🗔 Other 🗔
IGNIFICANCE: John Hoskins, Jr. was one of post-Revolutionary Burlington's
ost prolific builders. The Hoskins House is believed to have been built ith brick salvaged from the original Burlington County Courthouse. Hoskins as the organizer of Endeavor Fire Company, the City's oldest fire company.
Suggestive of what a typical High Street Federal building must have ooked like at the end of the 18th century, this building today is significant s an example of the late-20th-century restorationist's art.
residen-
RIGINAL USE: residential: later commercial/tial present USE: museum HYSICAL CONDITION: Excellent I Good I Fair I Poor I EGISTER ELIGIBILITY: Yes Possible No Part of District I HREATS TO SITE: Roads Development I Zoning Deterioration I No Threat I Other I
OMMENTS:
XEY X CONTRIBUTING CONTRIBUTING/CONDITIONAL NON-CONTRIBUTING
EFERENCES:
ECORDED BY: DATE: March-July 1986
obert P. Guter, ACROIERION, Morristown, NJ
ity of Burling

2054	THE OFFICE OF NEW JERSEY HERITAGE INDIVIDUAL STRUCTURE SURVEY FORM	HISTORIC SITES INVENTORY NO. 0305–2,3				
	HISTORIC NAME: LOCATION: 204–206 High Street	COMMON NAME: BLOCK/LOT 12/3,3A				
	MUNICIPALITY: City of Burlington USGS QUAD: Bristol OWNER/ADDRESS: C/O Syble Denbo 438 High St., Burlington, NJ	COUNTY: Burlington UTM REFERENCES: Zone/Easting/Northing				
ł	DESCRIPTION					
	Construction Date: 1881	Source of Date: Burlington Gazette, Oct. 22, 1881				
	Architect:	Builder: Severns Mill				
22	Style: vernacular Italianate	Form/Plan Type: 7-bay facade with rear wing				
(609) 292 - 2023	Number of Stories: 3 over high basement					
09) 2	Foundation: unclear	• M				
1	Exterior Wall Fabric: Pressed brick laid up with l	mife edge joints				
Fenestration: 2/2 sash with segmental brick arches and stone sills						
KSEY	Roof/Chimneys: flat, with paneled, bracketed and molded cornice					
	Additional Architectural Description:					
'RENTON, NEW JERSEY	Right hand portion of ground floor hat horizontally laid board and batten siding chamfered posts, brackets, and exposed rat	, brickface. Side entry porch with				
404, TR						
S						
		Map (Indicate North)				
		SEE CONTINUATION SHEET				
	The second se					

REAL

700

F-2

NEW JERSEY DEPARTMENT UP ENVIRONMENTAL PROTECTION, UPETCE UP NEW JEASET REALTIONS PN 202 TOFATTAN NEW IFRSEY DRASS (KAO) 202 2023

SURROUNDING ENVIRONMENT: Urban 🖾 Suburban 🗆 Scattered Buildings 🗆 Open Space 🗆 Woodland 🗆 Residential 🗀 Agricultural 🗔 Village 🗖 Industrial 🗔 Downtown Commerical 🖾 Highway Commercial 🗔 Other 🗔
SIGNIFICANCE: This building occupies the site of the frame dwelling of Samuel Jennings, Proprietary (overnor of the colony of West Jersey (1680 1685). Adjoining this structure to the south was a small brick building commonly known as the Isaac Collins Print Shop, in which Collins printed early editions of Continental money. The first history of the State, Samuel Smith's landmark, 'History of Nova Cesarea'', was also published in this building in 1765.
This example of vernacular Italianate commercial architecture represents the increased building size that had begun to alter the appearance of the district late in the 19th century.
ORIGINAL USE: commercial/residential PRESENT USE: residential PHYSICAL CONDITION: Excellent Good Fair Poor REGISTER ELIGIBILITY: Yes Possible No Part of District File THREATS TO SITE: Roads Development Zoning Deterioration No Threat Other Content File No Threat Content Present Pres
COMMENTS:
Building remains close to original condition, except for unfortunate right-hand ground-floor treatment. Restoration of storefront or sensitive residential rehabilitation will solve this problem.
KEY CONTRIBUTING X CONTRIBUTING/CONDITIONAL NON-CONTRIBUTING
REFERENCES:
Burlington CBD Survey William Pomfret. The Province of West New Jersey 1609-1702.
·
RECORDED BY: Robert P. Guter, ACROTERION, DATE: March-July 1986

Robert Thomspon, City of Burlington

United States Department of the Interior National Park Service

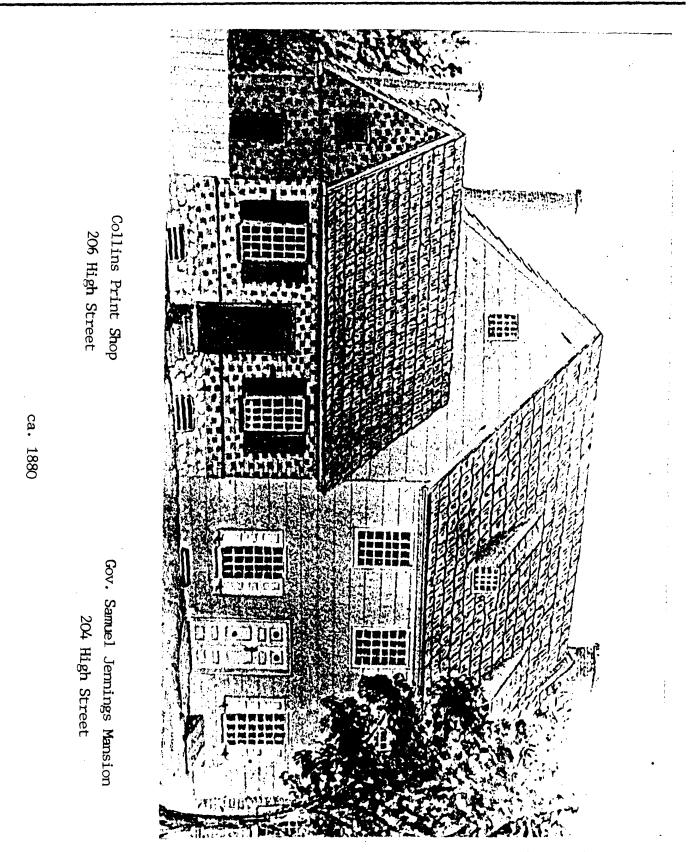
National Register of Historic Places Inventory—Nomination Form

Continuation sheet Surv

Individual Structure Survey Form

Item number 0305-2,3

Page



OMB No. 1024-0018 Exp. 10-31-84

:-054 ?	NEW JERSEY DEPARTMENT OF ENVIRONMENTAL PROTEC THE OFFICE OF NEW JERSEY HERITAGE INDIVIDUAL STRUCTURE SURVEY FORM	TION HISTORIC SITES INVENTORY NO. 0305-4		
	HISTORIC NAME: Lydia Richie House LOCATION: 210 High Street	COMMON NAME: Temple B'Nai Israel BLOCK/LOT 12/3A		
	MUNICIPALITY: City of Burlington USGS QUAD: Bristol OWNER/ADDRESS: C/O Syble Denbo 438 High St., Burlington, NJ	COUNTY: Bur UTM REFERENCE		
	DESCRIPTION Construction Date: ca. 1801: converted for religious use 1915 1916 Architect:	Source of Date: Builder:	Book O, pg. 402 Burlington County Deeds Burlington Gazette, Apr. 14, 1921	
2023	Style: Colonial Revival	Form/Plan Type:	5-bay center hall	
09) 292 · 2	Number of Stories: 3 with attic Foundation: obscured			

brickface on facade: brick laid up in common bond elsewhere Exterior Wall Fabric:

Fenestration: stained glass, 1/1 third floor

Roof/Chimneys: center-gabled tar roof, two end brick chimneys

Additional Architectural Description: A colonial Revival facade was added to this Federal-era building. Only the time-worn limestone pilaster on the door surround appears to be original. Later details include a central Palladian window, finely crafted cornice and exaggerated, beaded keystones.



Map (Indicate North)

SURROUNDING ENVIRONMENT: Urban 🖾 Suburban 🗖 Scattered Buildings Open Space 🗆 Woodland 🗆 Residential 🗆 Agricultural 🗔 Village 🗔 Downtown Commerical 🖾 Other 🗖 Industrial 🗖 Highway Commercial 🗔 SIGNIFICANCE: This building was the home of U.S. Senator Garret Wall, a Democrat and respected orator from the Jacksonian period. His son, James Wall, occupied the house after his father's death. James was the first Mayor of the City under the new city charter of 1851 and also served one term in the U.S. Senate. The building subsequently became the home of the McNeal family, the founders of U.S. Pipe and Foundry Company. Even indits handsomely altered state, this building suggest the impressive domestic scale of High Street in the days when it was a mixed residential and business quarter. ORIGINAL USE: residential PRESENT USE: religious PHYSICAL CONDITION: Excellent Good Fair 🗖 Poor 🗖 Possible 🔲 No 🗖 Part of District Yes 🗖 REGISTER ELIGIBILITY: THREATS TO SITE: Roads Development Zoning \Box Deterioration \Box No Threat [🛛 Other 🗔 COMMENTS: Remove the brickface; even as a merely Colonial Revival specimen this could be splendid. CONTRIBUTING CONTRIBUTING NON-CONTRIBUTING KEY X **REFERENCES:** The Burlington Story, Vol. 13, No. 3, 1983

°F-054 **NEW JERSEY DEPARTMENT OF ENVIRONMENTAL PROTECTION** 82 THE OFFICE OF NEW JERSEY HERITAGE 0305-5 HISTORIC SITES INVENTORY NO. INDIVIDUAL STRUCTURE SURVEY FORM HISTORIC NAME: Dr. John Howard Pugh House COMMON NAME: 12/3ALOCATION: 214 High Street BLOCK/LOT City of Burlington MUNICIPALITY: COUNTY: Burlington USGS QUAD: Bristol **UTM REFERENCES:** OWNER/ADDRESS: Henry Bisbee Zone/Easting/Northing same DESCRIPTION Burlington CBD Survey Construction Date: ca. 1709 & ca. 1716, con-Source of Date: verted to one house after 1768, alterations ca. 1860 Architect: **Builder**: Style: vernacular Form/Plan Type: 4-bay (609) 292 - 2023 Number of Stories: 3 Foundation: stone Exterior Wall Fabric: Brick: old English bond brick on side; newer pressed brick in running bond on front Fenestration: 2/2 & 6/6 sash with louvered and paneled shutters Roof/Chimneys: Dentate cove cornice Additional Architectural Description: Retains marble stoop Map (Indicate North)

OFFICE OF NEW JERSEY HERITAGE 08625 NEW JERSEY DEPARTMENT OF ENVIRONMENTAL PROTECTION, CN 404, TRENTON, NEW JERSEY

SITPUG, BOUNDARY DESCRIPTION, AND RELATED STRUCTURES:
SITING, BOUNDARY DESCRIPTION, AND REPATED STRUCTORES:
SURROUNDING ENVIRONMENT: Urban 🖾 Suburban 🗔 Scattered Buildings 🗔 Open Space 🔲 Woodland 🗔 Residential 🗔 Agricultural 🗔 Village 🗔
Industrial Downtown Commerical Highway Commercial Other
SIGNIFICANCE:
The home of Samuel Allinson (1767 1776), the author of Allinson's Edition,
a compilation of the laws of the State from 1702, when East and West Jersey were united, to 1776. Allinson was also a leading figure in the Burlington
County Quaker emancipation movement. Most papers of manumission held by
former slaves were drawn up and signed by Allinson.
This buidling was later the home of Dr. John Howard Pugh (1857 1906).
Pugh was an important local banker and a member of the U.S. House of Representatives.
Although its original appearance has been altered, the Pugh House merits 'Key'
status because of its associative significance. Its scale, materials and fenestration pattern reflect the Georgian/Federal architecture typical of High
Street.
ORIGINAL USE: residential PRESENT USE: residential
PHYSICAL CONDITION: Excellent 🖾 Good 🗆 Fair 🗖 Poor 🗆
REGISTER ELIGIBILITY: Yes Possible No Part of District 🖾
THREATS TO SITE: Roads Development Zoning Deterioration No Threat S Other D
COMMENTS:
KEY X CONTRIBUTING CONTRIBUTING/CONDITIONAL NON-CONTRIBUTING
REFERENCES:
Burlington DPD Surrow
Burlington DBD Survey
RECORDED BY: DATE: March-July 1986 . Robert P. Guter, ACROTERION, Morriston, NJ
Robert Thompson, City of Burlington

	NEW JERSEY DEPARTMENT OF ENVIRONMENTAL PROTECT THE OFFICE OF NEW JERSEY HERITAGE INDIVIDUAL STRUCTURE SURVEY FORM	HISTORIC SITES INVENTORY NO. 0305-6	
	HISTORIC NAME: Daniel Smith, Jr. House LOCATION: 216 High Street	COMMON NAME: BLOCK/LOT 12/4	
	MUNICIPALITY: City of Burlington USGS QUAD: Bristol OWNER/ADDRESS: Henry Bisbee same	COUNTY: Burlington UTM REFERENCES: Zone/Easting/Northing	
	DESCRIPTION		
	Construction Date: probably ca. 1720, extant by 1742	Source of Date: New Jersey Wills pg. 3507-3510 New Jersey State Archives, Trenton	
	Architect:		
770	Style: vernacular	Form/Plan Type: 2-bay, side hall	
7 - 76	Number of Stories: 3 with attic		
CZUZ - 262 (200)	Foundation:		
	Exterior Wall Fabric: facade is now faced with pressed brick laid up in running bond		
C7000	Fenestration: $6/6$ sash with louvered shutter; $6/1$ sash with 4-paneled shutters		
	Roof/Chimneys: side gabled with central front dormer		
	Additional Architectural Description:		
01 404 1 VENTON, NEW JENGEL	Faced with same pressed brick	as #5. Retains limestone op and basement window openings in	
		Map (Indicate North)	

-

1 1

.

1. Sec. 1.

ng una

SITING, BOUNDARY DESCRIPTION, AND RELATED STRUCTURES: SURROUNDING ENVIRONMENT: Urban 🖾 Suburban 🗖 Scattered Buildings Open Space 🗌 Woodland 🗌 Residential 🗌 Agricultural 🗌 Village 🗌 Downtown Commerical 🖾 🛛 Highway Commercial 🗖 Other 🔲 Industrial SIGNIFICANCE: The home of Daniel Smith, Jr. international trader and merchant (c. 1721 - 1769). Smith served in the State Assembly and was later Surveyor General of West Jersey. He was an organizer and founder of the Society to Help the Indians and the Burlington Library Company. Daniel Smith's house was definitely extant by 1742. Its facade was remodeled sometime after 1850. Many original interior features survive, especially in the third floor and attic. PRESENT USE: office/residential ORIGINAL USE: residential Fair 🗖 Poor 🗖 Excellent \Box Good \boxtimes PHYSICAL CONDITION: REGISTER ELIGIBILITY: Yes Possible 🔲 No 🗖 Part of District 🖾 THREATS TO SITE: Roads Development Zoning \Box Deterioration \Box No Threat $\boxed{\mathbf{X}}$ Other \Box COMMENTS: KEY X CONTRIBUTING CONTRIBUTING/CONDITIONAL NON-CONTRIBUTING **REFERENCES:** Burlington CBD Survey Robert P. Guter, ACROIERION, ACROIERION, Morristown, NJ DATE: March-July 1986 **RECORDED BY:** *,* • Robert Thompson, City of Beington

)PF-054 1/82	NEW JERSEY DEPARTMENT OF ENVIRONMENTAL PROTECT THE OFFICE OF NEW JERSEY HERITAGE		
	INDIVIDUAL STRUCTURE SURVEY FORM	HISTORIC SITES INVENTORY NO. 0305-7	
	HISTORIC NAME: Thomas Daniels' Store LOCATION: 218 High Street	COMMON NAME: BLOCK/LOT 12/7	
	MUNICIPALITY: City of Burlington USGS QUAD: Bristol OWNER/ADDRESS: Richard Gober 520 Stokes Road	COUNTY: Burlington UTM REFERENCES: Zone/Easting/Northing	
ЭE	Medford, NJ 08055		
HERITAGE	DESCRIPTION Construction Date: c. 1848	Source of Date: Book H6, pg. 104 Burlington CBD Survey	
Н ХЗ	Architect:	Burlington CBD Survey Builder: Thomas and William Hopkins	
EW JERSEY -2023	Style: Late Federal	Form/Plan Type: 4-bay	
NEW 92 - 3	Number of Stories: 3		
0F 9) 2	Foundation: stone		
FIC	Exterior Wall Fabric: Pressed brick (facade only) with knife-edge joints		
l, OFFICE Y 08625 (6(Fenestration: 6/6 sash louvered shutters; 4/6 sash paneled shutters		
RSE	Roof/Chimneys: flat (low pitch front and rear) with molded wooden cornice		
V JE	Additional Architectural Description:		
ENTAL PROTECTION, ENTON, NEW JERSEY			
LON			
REN			
NEW JERSEY DEPARTMENT OF ENVIRONME CN 404, T RI	,		
" " "			
r of			
ALEN'			
ARTA		Map (Indicate North)	
DEP			
εY			
JERS			
IEW.		SEE CONTINUATION SHEET	
z			

SURROUNDING ENVIRONMENT: Urban Suburban Scattered Buildings Open Space Woodland Residential Agricultural Village Industrial Downtown Commerical Highway Commercial Other Scattered Buildings		
SIGNIFICANCE:		
This building occupies the site of the Thomas Hooten homestead (c. 1679). Hooten was one of the City's original proprietors and owner of town lot #2. Remnants of Hooten's dwelling were used in the construction of the current structure.		
ORIGINAL USE: Commercial/Residential PRESENT USE: vacant		
PHYSICAL CONDITION: Excellent 🗆 Good 🗆 Fair 🗔 Poor 🖾		
REGISTER ELIGIBILITY: Yes Possible No Part of District THREATS TO SITE: Roads Development Zoning Deterioration		
No Threat 🖾 Other 🗆		
COMMENTS:		
Execrable ground floor awaiting renovation. Original iron balcony, one of earliest in Burlington, stored in basement.		
KEY CONTRIBUTING X CONTRIBUTING/CONDITIONAL NON-CONTRIBUTING		
REFERENCES:		
Burlington (BD Surrou		
Burlington CBD Survey		
RECORDED BY: Robert P. Guter, ACROTERION, DATE: March-July 1986		

Robert Thompson, City of Burlington

United States Department of the Interior National Park Service

National Register of Historic Places Inventory—Nomination Form




OMB No. 1074-0018 Exp. 10-31-84

Continuation sheet

Individual Structure Survey Form

Item number 0305-7

Page



/PF-054 /82	NEW JERSEY DEPARTMENT OF ENVIRONMENTAL PROTECT THE OFFICE OF NEW JERSEY HERITAGE INDIVIDUAL STRUCTURE SURVEY FORM	TION HISTORIC SITES INVENTORY NO. Q305–8	
IEW JERSEY HERITAGE 12-2023	HISTORIC NAME: Caleb R. Smith House LOCATION: 220 High Street	COMMON NAME: Philip's Furniture BLOCK/LOT 12/8	
	MUNICIPALITY: City of Burlington USGS QUAD: Bristol OWNER/ADDRESS: Richard Gober 520 Stokes Road Medford, NJ 08055	COUNTY: Burlington UTM REFERENCES: Zone/Easting/Northing	
	DESCRIPTION		
	Construction Date: ca. 1832	Source of Date: Book P4, pg. 440 Burlington County Deeds	
	Architect:	Builder:	
	Style: vernacular federal	Form/Plan Type: 3-bay	
	Number of Stories: 3		
CE OF NEW (609) 292 - 7	Foundation:		
FICE 25 (Exterior Wall Fabric: brick, laid up in Flemish bond		
10N, 0FFICE RSEY 08625 (6	Fenestration: 6/6 sash		
	Roof/Chimneys: standing seam metal gable with 2 interior brick end chimneys		
TECT W JEI	Additional Architectural Description: cemented, plate-glass, and permastone shopfront.		
VTAL PROT NTON, NEV	•		
TRE			
1R0 404,			
CS EN			
MENT OF 1			
NEW JERSEY DEPARTMENT OF ENVIRONMENTAL PROTECTION, CN 404, TRENTON, NEW JERSEY		Map (Indicate North)	
NE			

٩

4

1.17 41

SITING, BOUNDARY DESCRIPTION, AND RELATED STRUCTURES:
SURROUNDING ENVIRONMENT: Urban 🖾 Suburban 🗆 Scattered Buildings 🗖 Open Space 🗇 Woodland 🗇 Residential 💭 Agricultural 💭 Village 🗔 Industrial 💭 Downtown Commerical 🖾 Highway Commercial 🗔 Other 🗔
·
SIGNIFICANCE:
A representative Burlington 3-bay brick house, this illustrates the local tenacity of the conservative Federal building tradition. The size of this early 19th century home indicates the local status of the Smith family.
· _
ORIGINAL USE: residential PRESENT USE: commercial PHYSICAL CONDITION: Excellent Good Fair Poor I REGISTER ELIGIBILITY: Yes Possible No Part of District I THREATS TO SITE: Roads Development Zoning Deterioration No Threat Image: Commercial Image: Commercial
COMMENTS: Building appears to be undergoing renovation; will it remove insensititve shopfront.? Many original features on second and third floor interior worthy of restoration.
KEY CONTRIBUTING _X CONTRIBUTING/CONDITIONAL NON-CONTRIBUTING_
REFERENCES:
Burlington CBD Survey
RECORDED BY: Robert P. Guter, ACROIFRION, DATE: March-July 1986 Morristown, NJ Robert Thompson City of Burlington

t Thomason, City of Burlington

l

		•
=-054 2	NEW JERSEY DEPARTMENT OF ENVIRONMENTAL PROTEC THE OFFICE OF NEW JERSEY HERITAGE INDIVIDUAL STRUCTURE SURVEY FORM	TION HISTORIC SITES INVENTORY NO. 0305–9
	HISTORIC NAME: LOCATION: 222 High Street	COMMON NAME: BLOCK/LOT 12/9
	MUNICIPALITY: City of Burlington USGS QUAD: Bristol OWNER/ADDRESS: Frank McDonnell 41 Pinewald La. Burlington, NJ 08016	COUNTY: Burlington UTM REFERENCES: Zone/Easting/Northing
	DESCRIPTION	
- 2023	Construction Date: ca. 1880	Source of Date: Burlington Gazette, April 14, 1921
	Architect:	Builder:
	Style: vernacular	Form/Plan Type: 3-bay
92 - 2	Number of Stories: 3	
(609) 292 - 2	Foundation:	
ON, NEW JERSEY 08625 (6	Exterior Wall Fabric: common bond pressed brick	
	Fenestration: $1/1$ sash, aluminum	
	Roof/Chimneys: flat with corbeled cornice	
	Additional Architectural Description:	
ron, ne	Decorative wrought metal balcony proj shopfront with paneled bulkheads is f pair of late 20th century 'Lumbervard	ound at left. To its right are a



2

RECORDED BY: DATE:		
REFERENCES:		
KEY CONTRIBUTING X CONTRIBUTING/CONDITIONAL NON-CONTRIBUTING	;	
Changing the doors would significantly improve this building		
No Threat 🖾 Other 🗖 COMMENTS:		
REGISTER ELIGIBILITY: Yes Possible No Part of District THREATS TO SITE: Roads Development Zoning Deterioration		
ORIGINAL USE: residential PRESENT USE: office/resident PHYSICAL CONDITION: Excellent 🗆 Good 🖾 Fair 🗆 Poor 🗔	ial	
construction probably earlier.		
The corbeled cornice makes this building typical of the 1880's but its size, scale and three-bay facade are little different from Federal buildings in the district. Original		
SIGNIFICANCE.		
SIGNIFICANCE:		
SURROUNDING ENVIRONMENT: Urban 🖾 Suburban 🗆 Scattered Buildings 🗆 Open Space 🗔 Woodland 🗔 Residential 🗔 Agricultural 🗔 Village 🗔 Industrial 🗔 Downtown Commercial 🗵 Highway Commercial 🗔 Other 🗔		

-054 	NEW JERSEY DEPARTMENT OF ENVIRONMENTAL PROTEC THE OFFICE OF NEW JERSEY HERITAGE	TION
	INDIVIDUAL STRUCTURE SURVEY FORM	HISTORIC SITES INVENTORY NO. 0305-10
	HISTORIC NAME: LOCATION: 224 High Street	COMMON NAME: BLOCK/LOT 12/10
	MUNICIPALITY: City of Burlington USGS QUAD: OWNER/ADDRESS: James Williams 155 Church St. Edgewater Park, NJ 08010	COUNTY: Burlington UTM REFERENCES: Zone/Easting/Northing
	DESCRIPTION	
	Construction Date: 179'7	Source of Date: Burlington CBD Survey
	Architect:	Builder: Uriah Costill
2023	Style: Federal	Form/Plan Type: 3-bay
	Number of Stories: 3 1/2	
(609) 292	Foundation:	· · · · · · · · · · · · · · · · · · ·
1	Exterior Wall Fabric: Exterior, laid up in Flemis floors	sh bond; limestone beltcourses between
Y 08625	Fenestration: 1/1 sash replacement	

Roof/Chimneys: standing-seam metal gable with coved wooden cornice, 1 interior brick chimney and 2 gabled dormers with returns and round-arched windows Additional Architectural Description:

A wrought iron balcony projects over theground floor, which has a late-nineteenth century display window with a paneled bulkhead. A flush door leads to residential areas. An alley door survives from earlier renovation. Display window glass a good example of financial expediency.



SITING, BOUNDARY DESCRIPTION, AND RELATED STRUCTURES:
•
SURROUNDING ENVIRONMENT: Urban 🖄 Suburban 🗆 Scattered Buildings 🗆 Open Space 🗆 Woodland 🗆 Residential 🗔 Agricultural 🗔 Village 🗔 Industrial 🗔 Downtown Commerical 🏝 Highway Commercial 🗔 Other 🗔
SIGNIFICANCE:
Despite an altered fenestration pattern and ground floor, surviving features make this a representative example of High Streets' three-bay Federal house type.
•
· ·
ORIGINAL USE: residential PRESENT USE: commercial/residential PHYSICAL CONDITION: Excellent Good Fair Poor REGISTER ELIGIBILITY: Yes Possible No Part of District A THREATS TO SITE: Roads Development Zoning Deterioration A No Threat Other A
COMMENTS: Windows, particularly dormer windows, and door to residential areas cry
for a more sensitive treatment.
KEY CONTRIBUTING X CONTRIBUTING/CONDITIONAL NON-CONTRIBUTING
REFERENCES:
RECORDED BY: Robert P. Guter, ACROTERION, Morristown, NJ Robert Thomson, City of Burington

F-054 2	NEW JERSEY DEPARTMENT OF ENVIRONMENTAL PROTECT THE OFFICE OF NEW JERSEY HERITAGE INDIVIDUAL STRUCTURE SURVEY FORM	TION HISTORIC SITES INVENTORY NO. 0305-11	
	HISTORIC NAME: LOCATION: 226 High Street	COMMON NAME: BLOCK/LOT 12/11	
	MUNICIPALITY: City of Burlington USGS QUAD: Bristol OWNER/ADDRESS: Ms. Anna C. Freedman same	COUNTY: Burlington UTM REFERENCES: Zone/Easting/Northing	
	DESCRIPTION		
	Construction Date: ca. 1796	Source of Date:	
	Architect:	Builder:	
(609) 292 - 2023	Style: vernacular	Form/Plan Type: 3-bay	
	Number of Stories: 3		
(60) 2	Foundation:		
08625 (6	Exterior Wall Fabric: brick, laid up in Flemish bond, painted		
0862	Fenestration: 1/1 aluminum sash replacements		
RSEY	Roof/Chimneys: standing-seam metal gable with 1 interior brick chimney and boxed cornice		
	Additional Architectural Description:		
TRENTON, NEW JERSEY	Display windows are plate glass, with alum. coveredulkheads and recessed entry with single-pane-over-panel door		
404			
S		•	



SITING, BOUNDARY DESCRIPTION, AND REA	· · · · · · · · · · · · · · · · · · ·
SURROUNDING ENVIRONMENT: Urban Open Space I Woodland I Re Industrial Downtown Commerical	sidential 🔲 Agricultural 🗔 Village 🗔
SIGNIFICANCE:	
Part of a row of similarly sc component despite its lack of dist	aled buildings, this is an integral streetscape inguishing features.
	• •
· ·	
· · ·	
THREATS TO SITE: Roads Devel	PRESENT USE: commercial/residentia Good I Fair Poor ossible No Part of District of opment Zoning Deterioration D
Replacement windows he Removal of metal and r	ere are highly insensitive. restoration of storefront bulkheads would
improve ground floor.	
KEY CONTRIBUTINGX	CONTRIBUTING/CONDITIONAL NON-CONTRIBUTING_
REFERENCES:	
	•
RECORDED BY: Robert P. Guter, ARCR Morristown NJ	ROTERION, DATE: March-July 1986 .

Robert Thompson, City of Burlington

F-054 2	NEW JERSEY DEPARTMENT OF ENVIRONMENTAL PROTEC THE OFFICE OF NEW JERSEY HERITAGE INDIVIDUAL STRUCTURE SURVEY FORM	CTION HISTORIC SITES INVENTORY NO. 0305–12	
	HISTORIC NAME: Thomas Gardiner House LOCATION: 228 High Street	COMMON NAME: Freedman's BLOCK/LOT 12/12	
	MUNICIPALITY: City of Burlington USGS QUAD: Bristol OWNER/ADDRESS: Soloman Chaiken same	COUNTY: Burlington UTM REFERENCES: Zone/Easting/Northing	
	DESCRIPTION		
(609) 292 - 2023	Construction Date: ca. 1696, with later alterations Architect:	Source of Date: Unrecorded Wills Vol. 2 pg. 163-170, New Jersey State Archives, Builder: Trenton, NJ	
	Style: vernacular	Form/Plan Type: 3-bay	
	Number of Stories: ³		
	Foundation:		
2	Exterior Wall Fabric: brick, laid up in Flemish bond, painted		
08625	Fenestration: $6/1$ and $1/1$ sash replacements		
RSEY	Roof/Chimneys: standing-seam metal gable with wooden cove cornice and 1 end brick chimney		
	Additional Architectural Description:		
CN 404, TRENTON, NEW JERSEY	modern brick bulkhead on projecting storef windows, recessed entry, ar		
		Map (Indicate North)	

•

SITING, BOUNDARY DESCRIPTION, AND RELATED STRUCTURES:
SURROUNDING ENVIRONMENT: Urban 🖾 Suburban 🗔 Scattered Buildings 🗔 Open Space 🗔 Woodland 🗔 Residential 🗔 Agricultural 🗔 Village 🗔 Industrial 🗔 Downtown Commerical 🖾 Highway Commercial 🗔 Other 🗔
SIGNIFICANCE:
The "new" home of Thomas Gardiner (c. 1696). Gardiner was clerk of the Burlington Court and Treasurer of the West Jersey colony.
Physical evidence indicates a renovation from a two-bay to a three-bay building, thus reinforcing the Federal era preference for this floor plan.
ORIGINAL USE: residential PRESENT USE: commercial/residential
PHYSICAL CONDITION: Excellent Good 🖾 Fair D Poor D
REGISTER ELIGIBILITY: Yes Possible No Part of District THREATS TO SITE: Roads Development Zoning Deterioration
No Threat 🖾 Other 🗔
because of its age and historical associations this building must be considered a key site in the district.
considered a key site in the district.
KEY X CONIRIBUTING CONTRIBUTING/CONDITIONAL NON-CONTRIBUTING
REFERENCES:
Burlington CBD Survey
RECORDED BY: Robert P. Guter, ACROTERION, DATE: March-July 1986 Morristown, NJ Robert Thompson City of Bur ington

.

7F-054 82	NEW JERSEY DEPARTMENT OF ENVIRONMENTAL PROTECT THE OFFICE OF NEW JERSEY HERITAGE INDIVIDUAL STRUCTURE SURVEY FORM	LION HISTORIC SITES INVENTORY NO. 0305–13
	HISTORIC NAME: Henry S. Haines Office LOCATION: 230 High Street	COMMON NAME: Haines and Haines Office BLOCK/LOT 12/13
	MUNICIPALITY: City of Burlington USGS QUAD: Bristol OWNER/ADDRESS: John and Robert Haines same	COUNTY: Burlington UTM REFERENCES: Zone/Easting/Northing
AUE	DESCRIPTION	
1 JORI LAU	Construction Date:	Source of Date:
	Architect:	Builder:
лыкан 023	Style: Colonial Revival	Form/Plan Type:
ИЕМ ЈЕР 292 - 2023	Number of Stories: 1	
0#ドエレビ UF 1 3625 (609) 29	Foundation:	
E LUE	Exterior Wall Fabric: brick and wood	
<u> </u>	Fenestration:	
IUN, ISEY	Roof/Chimneys:	
V JER	Additional Architectural Description:	
IKUNMENTAL PIKUTELTUN, 404, TRENTON, NEW JERSEY	This diminutive 1-story building 19th century wooden Colonial Reviv brick parapet. It does, however, hav	al facade under a topheavy paneled
1 40 1 40		
MENT UP EN		
NEW JEKSEY DEPARIMENT UP ENVIRUNM CN 404, TR		Map (Indicate North)
H.	And a second s	

.

.

SURROUNDING ENVIRONMENT: Urban 🖄 Suburban 🗔 Scattered Buildings 🗔 Open Space 🔲 Woodland 🗔 Residential 🗔 Agricultural 🗔 Village 🗔 Industrial 🗔 Downtown Commerical 🖾 Highway Commercial 🗔 Other 🗔
SIGNIFICANCE:
The Office of Henry S. Haines, Surveyor General of West Jersey (1888 — 1922), historian and a founder of the Burlington County Historical Society. His legacy survives in this building.
Although radically out of scale with its surroundings, this tiny building contributes variety and a touch of whimsy to the district.
ORIGINAL USE: office PRESENT USE: office PHYSICAL CONDITION: Excellent I Good Good Fair Poor REGISTER ELIGIBILITY: Yes Possible No Part of District I Fair Control Development Control Development Control Development Control Development Control Colonialization has hurt this fine little building.
KEY CONTRIBUTING X CONTRIBUTING/CONDITIONAL NON-CONTRIBUTING
REFERENCES:
RECORDED BY: DATE:

THE OFFICE OF NEW JERSEY HERITAGE INDIVIDUAL STRUCTURE SURVEY FORM	HISTORIC SITES INVENTORY NO. 0305–14					
HISTORIC NAME: LOCATION: 232 High Street	COMMON NAME: BLOCK/LOT 12/13					
MUNICIPALITY: City of Burlington USGS QUAD: Bristol OWNER/ADDRESS: John and Robert Haines same	COUNTY: Burlington UTM REFERENCES: Zone/Easting/Northing					
DESCRIPTION						
Construction Date:	Source of Date:					
Architect:	Builder:					
Style:	Form/Plan Type: 4-bay					
Number of Stories: 3						
Foundation:						
Exterior Wall Fabric: Pressed brick on facade,	laid in running bond.					
Fenestration:	•					
Roof/Chimneys: Front-to-back pitch with dent abstracted brackets.	ate and molded cornice framed by					
Additional Architectural Description:						
Ground floor has been altered with multipaned display window in wooden frame, and two paired windows. Tie rod clips are visible on facade.						
	Map (Indicate North)					
	SEE CONTINUATION SHEET					
	「精錬学術研測」					

-054

NEW JERSEY DEPARTMENT OF ENVIRONMENTAL PROTECTION

	SITING, BOUNDARY DESCRIPTION, AND RELATED STRUCTURES:
	SURROUNDING ENVIRONMENT: Urban 🖾 Suburban 🗆 Scattered Buildings 🗆 Open Space 🗆 Woodland 🗆 Residential 🗔 Agricultural 🗔 Village 🗔 Industrial 🗔 Downtown Commerical 🖾 Highway Commercial 🗔 Other 🗔
•	
	SIGNIFICANCE:
	This is a functional 'background quality' building.
	ORIGINAL USE: residential PHYSICAL CONDITION: Excellent Good Fair Poor REGISTER ELIGIBILITY: Yes Possible No Part of District File THREATS TO SITE: Roads Development Zoning Deterioration No Threat Other C COMMENTS:
	KEY CONTRIBUTING X CONTRIBUTING/CONDITONAL NON-CONTRIBUTING
	REFERENCES:
~	
	RECORDED BY: DATE: March-July 1986 Robert P. Guter, ACROTERION, Morristown, NJ Robert Thompson, City of Burlington
	, , -,

United States Department of the Interior **National Park Service National Register of Historic Places Inventory**—Nomination Form Individual Structure Continuation sheet Survey Form 0305-14 Item number Page and the second se m VITTE. No all

23 High Street

NPS Form 10-900-8

(3 82)

232 High Street

230 High Street

OMR No. 1024-0018 Exp. 10-31-84

ca. 1920

°F-054 82	NEW JERSEY DEPARTMENT OF ENVIRONMENTAL PROTECT THE OFFICE OF NEW JERSEY HERITAGE INDIVIDUAL STRUCTURE SURVEY FORM	TION HISTORIC SITES INVENTORY NO. 0305–15					
-							
	HISTORIC NAME: Burlington Bank Bldg. LOCATION: 234 High Street, corner W. Union	COMMON NAME: BLOCK/LOT 12/14					
	MUNICIPALITY: City of Burlington USGS QUAD: Bristol OWNER/ADDRESS: Vernon Enterprises, Inc. P.O. Box 104 Florence, NJ 08518	COUNTY: Burlington UTM REFERENCES: Zone/Easting/Northing					
AUE -	DESCRIPTION	· · · · · · · · · · · · · · · · · · ·					
ENL	Construction Date: 1864	Source of Date: Burlington Gazette,					
	Architect:	Builder:					
JENSEI NENLIAVE (023	Style: 'Romanesque Italianate''	Form/Plan Type: 1-bay gable-end front,					
лем 92 - 2	Number of Stories: 2	J-Day Side crevacion					
(609) 292 - 2023	Foundation:						
20 (9	Exterior Wall Fabric: stucco						
08625	Fenestration: 1/1 sash and 'Florentine'' round-arched						
	Roof/Chimneys: shallow gable						
CN 404, TRENTON, NEW JERSEY	Style: 'Romanesque Itali anate'' Form/Plan Type: 1-bay gable-end front, 3-bay side elevation Number of Stories: 2 Foundation: Exterior Wall Fabric: stucco Enestration: 1/1 sash and 'Florentine'' round-arched Roof/Chimneys: shallow gable Additional Architectural Description: Elevations are boldly articulated with rusticated pilasters terminating in coved caps, a dentate cornice with notched blocks below and a compound-molded colossal round arch in the facade set with 3 round-arched withways. Entrance is in diagonally-cut corner. Plate glass shop windows have paneled bulkheads and leaded transoms with a deep, plain entablature Image: Comparison of the set o						
		Map (Indicate North) SEE CONFINUATION SHEET					

SITING, BOUNDARY DESCRIPTION, AND RELATED STRUCTURES: Urban 🖾 Scattered Buildings Suburban SURROUNDING ENVIRONMENT: Residential 🔲 Agricultural 🗆 Village 🗖 Open Space Woodland Other 🗖 Highway Commercial Industrial 🖾 Downtown Commerical 🖾 SIGNIFICANCE: This short-lived bank later served as the City Post Office from 1865 until 1881. Although the early twentieth century storefront was not designed with a view toward the existing architecture, its quality of design and materials creates a peaceful coexistence. Associative evidence of a circumstantial nature suggests that the bank may have been designed by Samuel Sloan. The decorative motifs and bold handling of details bear out this supposition. ORIGINAL USE: commercial PRESENT USE: commercial/residential PHYSICAL CONDITION: Excellent Good 🗔 Fair Poor 🗔 No 🗖 Part of District X Yes 🗖 Possible **REGISTER ELIGIBILITY:** THREATS TO SITE: Roads Development Zoning 🗔 Deterioration No Threat \square Other 🗖 COMMENTS: The Sloan attribution merits research. CONTRIBUTING CONTRIBUTING/CONDITIONAL NON-CONTRIBUTING KEY X **REFERENCES:** William Schemerhorn, History of Burlington **RECORDED BY:** DATE: March-July 1986 Robert P. Guter, ACROTERION, Morristown, NJ Robert Thompson; City of Burlington

NPS Form 10.900-s (3-82)

OMB No. 1024-0018 Exp. 10-31-84

United States Department of the Interior National Park Service

National Register of Historic Places Inventory—Nomination Form

Far NPS use only received date entered

Continuation sheet

Survey Form

Individual Structure

Item number 0305-15

Page



'F-054 82	NEW JERSEY DEPARTMENT OF ENVIRONMENTAL PROTEC THE OFFICE OF NEW JERSEY HERITAGE INDIVIDUAL STRUCTURE SURVEY FORM	TION HISTORIC SITES INVENTORY NO. 0305–16					
NEW JERSEY DEPARTMENT OF ENVIRONMENTAL PROTECTION, OFFICE OF NEW JERSEY HERITAGE CN 404, TRENTON, NEW JERSEY 08625 (609) 292 · 2023	HISTORIC NAME: Tryon Building LOCATION: 1-5 W. Union St.	COMMON NAME: UMMM'S BLOCK/LOT 12/14					
	MUNICIPALITY: City of Burlington USGS QUAD: Bristol OWNER/ADDRESS: Vernon Enterprises, Inc. P.O. Box 104 Florence, NJ 08518	COUNTY: Burlington UTM REFERENCES: Zone/Easting/Northing					
	DESCRIPTION	·					
ERLI	Construction Date: ca. 1880s (with remains of 17th century structure)	Source of Date: Stylistic					
	Architect:	Builder:					
LKSI 23	Style: vernacular commercial	Form/Plan Type: 5-bay					
102 - 20	Number of Stories: ²						
ENTAL PROTECTION, OFFICE OF NEW JERSEY HERITAGE ENTON, NEW JERSEY 08625 (609) 292 · 2023	Foundation:						
	Exterior Wall Fabric: Pressed brick in running bond on facade, common brick elsewhere						
0	Fenestration: Tall 4/4 sash with brownstone sills and lintels						
ENTAL PROTECTION, OFFICE OF NEW JERSEY ENTON, NEW JERSEY 08625 (609) 292 · 2023	Roof/Chimneys: Flat, with deeply corbeled cornice						
	Additional Architectural Description:						
	Four entrances with single-pane transoms; two shopfront windows: one recent infill, one original with opaque transom.						
NEW JENGET DEFANIM		Map (Indicate North)					

NEW JERSEY DEPARTMENT OF ENVIRONMENTAL PROTECTION, OFFICE OF NEW JERSEY HERITAGE

, **1** .

1

ÆR

*** *** *****

10

Ţ

SITING, BOUNDARY DESCRIPTION, AND RELATED STRUCTURES: SURROUNDING ENVIRONMENT: Urban S Suburban Scattered Buildings Open Space Woodland Residential Agricultural Village Industrial Downtown Commercial Highway Commercial Other SIGNFICANCE: SIGNFFICANCE: SIGNEFICANCE: Sign of the American Bible Society. Wallace was a member of the New Jersey Convention that ratified the new U.S. Constitution in 1787. The building was one of the oldest City structures, c. 1685. Associative history and remains of 17th century structure give th building 'Key' status. Its potentially handsome late-19th-century appearance could be restored by rehabilitation of ground-floor fenestration. ORIGINAL USE: Commercial/residential PRESENT USE: Connercial/r PHYSICAL CONDITION: Excellent Good Print Port Port REGISTER ELIGIBUITY: Ye Possible No Part of District TREATER STORE: No Threat B Other Towning Deterioration No Threat B Other No Part of District Prints and the formally recognized with an appropriate plaque. KEY X CONTRIBUTION: CONTRIBUTING/CONDITIONAL NON-CONTRI REFERENCES: Burlington CBD Survey DATE: March-July 1986	at the second
Open Space 🖾 Woodland 🖾 Residential 🖾 Agricultur	al 🔲 Village 🗔
SIGNIEICANCE	
	a loader and an
organizer of the American Bible Society. Wallace was a	member of the New
•	
building 'Key' status. Its potentially handsome late-19	th-century appearance
PHYSICAL CONDITION: Excellent 🗆 Good 🖾 Fair 🗔 REGISTER ELIGIBILITY: Yes 🗔 Possible 🗔 No 🗔 P	Poor 🗔 art of District 🖾
This site should be formally recognized with an appropria	ite plaque.
KEY X CONTRIBUTING CONTRIBUTING/CONDITIO	NAL NON-CONTRIBUTING
REFERENCES:	
Burlington CBD Survey	
•	
RECORDED BY: DATE: Mar Rupert P. Guter, ACROTERION Momister W	ch-July 1986 •

F-054 2	NEW JERSEY DEPARTMENT OF ENVIRONMENTAL PROTECT THE OFFICE OF NEW JERSEY HERITAGE					
	INDIVIDUAL STRUCTURE SURVEY FORM	HISTORIC SITES INVENTORY NO. 0305–17				
	HISTORIC NAME: Stockton Building LOCATION: 302-306 High Street	COMMON NAME: BLOCK/LOT 13/20-22				
	MUNICIPALITY: City of Burlington USGS QUAD: Bristol OWNER/ADDRESS: James Pritz, Jr. 304-306 High St.	COUNTY: Burlington UTM REFERENCES: Zone/Easting/Northing				
. –	Burlington, NJ_08016					
	DESCRIPTION	The Burlington Story,				
	Construction Date: 1847	Source of Date: Vol. 11, No. 2, 1981				
	Architect:	Builder: Thomas Dugdale				
2023	Style:	Form/Plan Type: 6-bay				
5	Number of Stories: 3					
(609) 292 - 2023	Foundation:					
	Exterior Wall Fabric: brickface, stuccoed on side					
08625	Fenestration:					
RSE	Roof/Chimneys: standing-seam metal gable with boxed cornice and 3 dormers					
	Additional Architectural Description:					
. NEV	Ground-floor has been turned into a stripped-down Colonial fake with multipaned windows and brick bulkheads.					
XENTON, NEW JERSEY	with multipaned windows and brick bu					
404, T						
CN						
		Man (Indiana North)				
		Map (Indicate North)				
24 H.						
	BRIDAL SHO					
N						

`

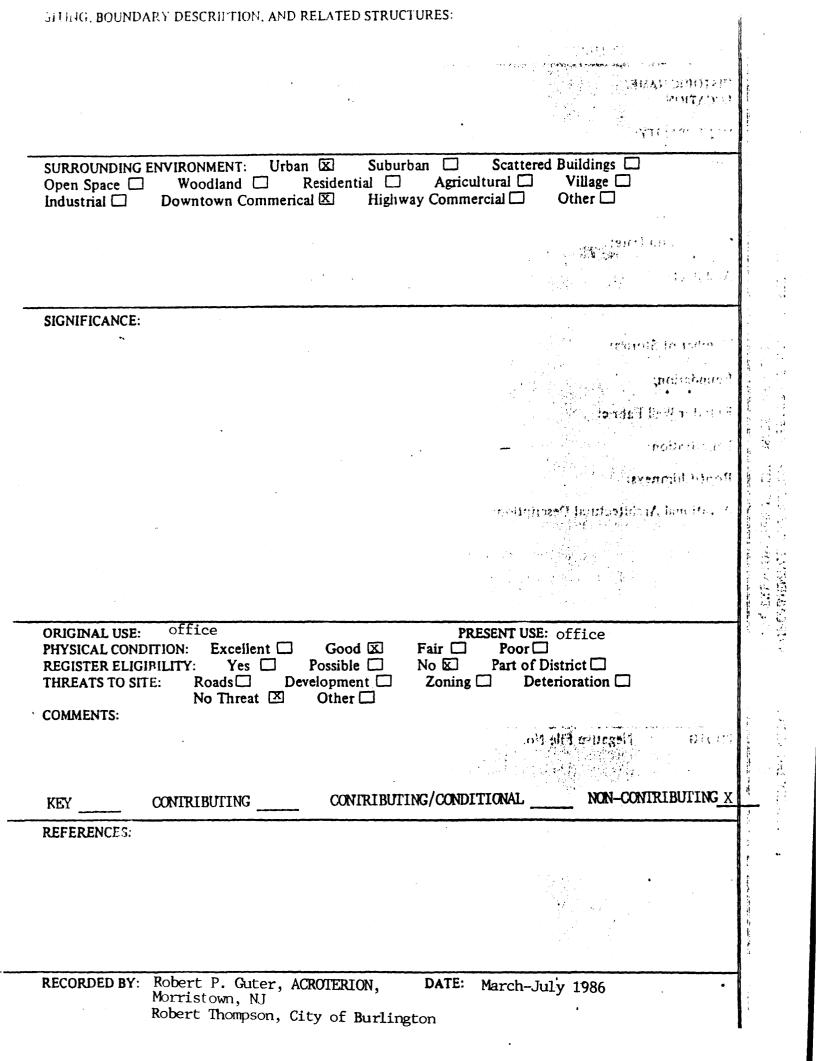
410000 1 ; 101 UE E NEW JEASET DEFARIMENT OF ENVIRONMENTAL TRAJECTION,

STIING, BOUNDARY DESCRIPTION, AND RELATED STRUCTOR LOG
•
SURROUNDING ENVIRONMENT: Urban 🖾 Suburban 🗆 Scattered Buildings 🗔 Open Space 🗔 Woodland 🗔 Residential 🗔 Agricultural 🗔 Village 🗔 Industrial 🗔 Downtown Commerical 🖾 Highway Commercial 🗔 Other 🗔
SIGNIFICANCE:
This building occupies the site of Isaac Pearson's house (1715 - 1749). Pearson is recognized as New Jersey's first silversmith. He was also an accomplished clockmaker and served in the State Assembly. The house was later occupied by James Sterling (1771 - 1818) merchant and former mayor of the City.
This fine mid-19th-century building prefigures the size and scale of the district's Late Victorian commercial buildings.
•
ORIGINAL USE: commercial/residential PRESENT USE: commercial/residential PHYSICAL CONDITION: Excellent Good Image: Source of the second
an important site.
KEY CONTRIBUTING X CONTRIBUTING/CONDITIONAL NON-CONTRIBUTING
REFERENCES:
BCBD, file includes photo showing Victorian storefront detail. Burlington CBD Survey
RECORDED BY: Robert P. Guter, ACROIERION, DATE: March-July 1986 Morristown, NJ Robert Thompson, City of Burlington

54	NEW JERSEY DEPARTMENT OF ENVIRONMENTAL PROTECT THE OFFICE OF NEW JERSEY HERITAGE INDIVIDUAL STRUCTURE SURVEY FORM	TION HISTORIC SITES INVENTORY NO. 0305–18			
	HISTORIC NAME: LOCATION: 308 High Street	COMMON NAME: BLOCK/LOT 13,	/18		
	MUNICIPALITY: City of Burlington USGS QUAD: Bristol OWNER/ADDRESS: Richard Pringle same	COUNTY: Bur UTM REFERENCE			
ſ	DESCRIPTION				
	Construction Date: 1967	Source of Date:	Interview with owner October 18, 1986		
	Architect:	Builder:	· · · · · · · · · · · · · · · · · · ·		
	Style:	Form/Plan Type	:		
	Number of Stories: 1				
	Foundation:				
	Exterior Wall Fabric:				
	Fenestration:				
	Roof/Chimneys:				
	Additional Architectural Description:				
	This 3-bay, 1-story building has a facade.	brick-veneer	mock Colonial		
		,			
		B	Map (Indicate North)		

.

-054



054	 ⁰⁵⁴ NEW JERSEY DEPARTMENT OF ENVIRONMENTAL PROTECTION THE OFFICE OF NEW JERSEY HERITAGE INDIVIDUAL STRUCTURE SURVEY FORM HISTORIC SITES INVENTORY NO. 0305–19 							
ŀ	HISTORIC NAME: LOCATION: 310 High Street	COMMON NAME: BLOCK/LOT 13/24						
	MUNICIPALITY: City of Burlington USGS QUAD: Bristol OWNER/ADDRESS: M & A Investments P.O. Box 566 (1816 Mt. Holl; Burlington, NJ 08016	COUNTY: Burlington UTM REFERENCES: Zone/Easting/Northing y Road)						
ľ	DESCRIPTION	, , , , , , , , , , , , , , , , , , ,						
	Construction Date: ca. 1800 with ca. 1900 3rd floor and facade	Source of Date:						
	Architect:	Builder:						
92 - 2023	Style: commercial vernacular with neo- classical applique Number of Stories: 3	Form/Plan Type: 2-bay party wall						
(609) 292	Foundation:							
	Exterior Wall Fabric: pressed metal decoration over painted brick, common bond							
08625	Fenestration: $1/1$ sash (2nd floor windows have bracketed heads)							
RSEY	Roof/Chimneys: Front-to-rear slope with wide pressed metal cornice							
TRENTON, NEW JERSEY	Additional Architectural Description: Simple ca 1900 with central tripartite plate glass wind left is original, the right an aluminum decoration includes a garlanded frieze, string course between second and third f elements.	low flanked by two doors. The replacement. Pressed metal foliate/urn panels and a broad						
CN 404,		Map (Indicate North)						

.

141 5

.

1

NAMES OF TAXABLE PARTY.

۶

THE REAL PROPERTY AND IN THE PROPERTY AND INTERPOPERTY AND INTE

E AL

Ľ,

3

)

a T

ľ

1

SITUES, BOUNDARY DESCRIPTION, AND RELATED STRUCTURES: e stal a line street in start in S. . . A. . . Y**i**zar 1 Scattered Buildings Urban 🖾 Suburban 🗖 SURROUNDING ENVIRONMENT: Village 🗖 Residential 🗖 Agricultural 🔲 Woodland Open Space 🗖 Other 🗖 Highway Commercial 🗔 Downtown Commerical 🖾 Industrial 🗖 1.1.1 instrogenes and は方向した SIGNIFICANCE: . . instruction and Scientises Pressed-metal facade ornament of this kind is unusual anywhere, and • unique in the district. Barriss Tast Revenues ennifertren 1 的现在分词相同的 and the grand transform that a characteria of residential PRESENT USE: commercial/residential ORIGINAL USE: Good 🖾 Fair 🗖 Excellent Poor 🗆 PHYSICAL CONDITION: **REGISTER ELIGIBILITY:** Yes 🗖 Possible No 🗖 Part of District Development 🗆 Zoning Deterioration Roads 🗆 THREATS TO SITE: Other No Threat 🖾 COMMENTS: Gable of original two-story structure appears on north wall CONIRIBUTING/CONDITIONAL NON-CONIRIBUTING CONTRIBUTING X KEY **REFERENCES:** DATE: March-July 1986 **RECORDED BY:** Robert P. Guter, ACROTERION, Morristown, NJ Robert Thompson, City of Burlington

F-054 2	NEW JERSEY DEPARTMENT OF ENVIRONMENTAL PROTEC THE OFFICE OF NEW JERSEY HERITAGE INDIVIDUAL STRUCTURE SURVEY FORM	CTION HISTORIC SITES INVENTORY NO. 0305–20			
	HISTORIC NAME: Cameron's Drug Store LOCATION: 314 High Street	COMMON NAME: BLOCK/LOT 13/25			
	MUNICIPALITY: City of Burlington USGS QUAD: Bristol OWNER/ADDRESS: Frank McDonnell 41 Pinewald La. Burlington Twp., NJ	COUNTY: Burlington UTM REFERENCES: Zone/Easting/Northing			
	DESCRIPTION				
	Construction Date: ca. 1915	Source of Date: Stylistic			
	Architect:	Builder:			
2023	Style: commercial vernacular with simplified neoclassical influence Number of Stories: 3	Form/Plan Type: 2-bay			
09) 2 [°]	Foundation:				
08625 (609) 292 -	Exterior Wall Fabric: Pressed brick				
9	Fenestration: paired 1/1 sash, plate glass displ	lay windows			
JERSEY	Roof/Chimneys: front-to-rear slope; deeply pro brackets	jecting cornice with paired and single			

Additional Architectural Description:

Sunk panels, paneled pilasters and large window-to-wall ratio impart a solid and dignified impression, compromised by the cheaplooking stone veneer applied to the shopfront bulkheads. The storefront is otherwise mostly intact, with the exception of a replacement door in the recessed entry. A tile floor with the name "Cameron" adorns the entryway.



IC. BOULDA	PY DESCRIPTION, AND R	ELAILD SIRUC	UKES:				
						n an	
						V. B. C.	
ROUNDING I In Space ustrial	ENVIRONMENT: Urban Woodland D F Downtown Commerica	Residential 🗖	oan 🔲 Agricultu ay Commerci		ildings 🗆 illage 🗔 her 🗔		1
					÷	• .	
NIFICANCE:							
Jerse Ameri (1 74	Site of the James r the City home of C ey's most powerful p ican Revolution. Rev 7 1771) and was o ings with the Indian	harles Read (olitical figu ad was a long ften chosen t	1756 ca. 17 res in the -time memb	71), one of years pric er of the A	E New or to the Assembly		
						paranga (Nagar) A	
				a attain attai	terre atta	nd termitalson	
•							ji -
		tial Good 🖾 Possible 🗖 velopment 🗖 Other 🗖	Fair 🗆 No 🗔 👘	ENT USE: cc Poor Part of Distri Deterior	ct	l/residentia	 .1
	stored bulkheads would	ld significan	tly improve	e storefron	nt.		
EY	CONTRIBUTING X	CONTRIBUTI	NG/CONDITI	ONAL	NON-CO	NIRIBUTING	
FERENCES:							
	Burlington CBD Sur	vey					
CORDED BY:	Robert P. Guter, Ad Morristown, NJ Robert Thompson C	-		irch-July 1	.986	•	
	Robert Thompson, C	LLY OF BURLIN	glon				U

32 F-054	NEW JERSEY DEPARTMENT OF ENVIRONMENTAL PROTEC THE OFFICE OF NEW JERSEY HERITAGE INDIVIDUAL STRUCTURE SURVEY FORM	TION HISTORIC SITES INVENTORY NO. 0305–21			
	HISTORIC NAME: LOCATION: 316 High Street	COMMON NAME: BLOCK/LOT			
	MUNICIPALITY: City of Burlington USGS QUAD: Bristol OWNER/ADDRESS: Joel Asnen 1112 Crane Dr. Cherry Hill, NJ 08084	COUNTY: UTM REFERENCES: Zone/Easting/Northing			
	DESCRIPTION				
	Construction Date: c. 1847	Source of Date: Collins' Prints			
	Architect:	Builder:			
)23	Style:	Form/Plan Type: 2-bay			
(609) 292 - 2023	Number of Stories: 2				
09) 2	Foundation:				
	Exterior Wall Fabric: brick with stucco finish				
08625	Fenestration: 2/2 sash and modern display windo	W			
RSEY	Roof/Chimneys: standing-seam metal gable, molded wooden cornice.				
CN 404, TRENTON, NEW JERSEY	Additional Architectural Description:				
		Map (Indicate North)			

•

5

SURROUNDING ENVIRONMENT: Urban 🖾 Suburban 🗆 Scattered Buildin Open Space 🗆 Woodland 🗔 Residential 🗔 Agricultural 🗔 Village Industrial 🗔 Downtown Commerical 🏝 Highway Commercial 🗔 Other [
SIGNIFICANCE:	
This building shares a wall with its older neighbor 318. An early shows this building with a display window. It may have been construct for primary use as an office.	print ed
•	
ORIGINAL USE: office/residential PRESENT USE: commen PHYSICAL CONDITION: Excellent Good Fair Poor REGISTER ELIGIBILITY: Yes Possible No Part of District THREATS TO SITE: Roads Development Zoning Deterioration No Threat Office/residential PRESENT USE: Comment No Threat Present USE: Present	
KEY CONTRIBUTING X CONTRIBUTING/CONDITIONAL NON	I-CONTRIBUTING
REFERENCES:	
RECORDED BY: DATE: ORGANIZATION:	

)PF-054 7/ 82	NEW JERSEY DEPARTMENT OF ENVIRONMENTAL PROTECTION THE OFFICE OF NEW JERSEY HERITAGE				
	INDIVIDUAL STRUCTURE SURVEY FORM	HISTORIC SITES INVENTORY NO. 0305-22			
	HISTORIC NAME: Richard Smith, Jr. House LOCATION: 318 High Street	COMMON NAME: BLOCK/LOT 13/26 & 53			
	MUNICIPALITY: City of Burlington USGS QUAD: Bristol OWNER/ADDRESS: Joel Asnen 1112 Crane Dr. Cherry Hill, NJ 08084	COUNTY: Burlington UTM REFERENCES: Zone/Easting/Northing			
CAGE	DESCRIPTION				
ERIJ	Construction Date: ca. 1720	Source of Date: Stylistic			
ЕҮ Н	Architect:	Builder:			
JERSEY HERITACE 2023	Style:	Form/Plan Type: 2-bay			
3 1	Number of Stories: 2				
40 (60	Foundation: stone				
OFFICE 08625 (6	Exterior Wall Fabric: Flemish bond brick				
	Fenestration: 12/12 wood sash				
TTON,	Roof/Chimneys: standing-seam metal gable: plaster cove cornice; one gabled dormer.				
otec ew je	Additional Architectural Description:				
TMENT OF ENVIRONMENTAL PROTECTION, CN 404, TRENTON, NEW JERSEY	Number 318 has a great amount of original architectural fabric surviving on the 2nd floor. Its Flemish bond brick, coved cornice and 12/12 sash have been recently (and beautifully) restored. The shopfront, however, remains sadly inappropriate.				
TMEN					



SITING, BOUNDARY DESCRIPTION, AND RELATED STRUCTURES:

JRROUNDING ENVIRONMENT: Urban 🐼 Su pen Space 🗆 Woodland 🗔 Residential dustrial 🖾 Downtown Commerical 🖾 H	-
GNIFICANCE:	
was an international trader and mu fleet of ships. He served in the	nith, Jr. (c. 1720 — 1739). Smith merchant and the owner of his own e New Jersey Assembly (1730 — 1750) t the State in its dealings with the
	• •
RIGINAL USE: residential HYSICAL CONDITION: Excellent 🗆 Good 🖸	PRESENT USE: commercial/residential
EGISTER ELIGIBILITY: Yes Possible HREATS TO SITE: Roads Development No Threat MOTher Other OMMENTS:	Image: Second strict in the second st
EGISTER ELIGIBILITY: Yes Possible HREATS TO SITE: Roads Development No Threat S Other OMMENTS:	Image: Second state Image: Secon
EGISTER ELIGIBILITY: Yes Possible HREATS TO SITE: Roads Development No Threat S Other OMMENTS:	Image: Second system Part Poor Image: Second system Part of District Image: Second system Image: Second system Image: Second system Image: Second system Image: Second system
EGISTER ELIGIBILITY: Yes Possible HREATS TO SITE: Roads Development No Threat S Other OMMENTS:	Image: Second system Part Poor Image: Second system Part of District Image: Second system Image: Second system Image: Second system Image: Second system Image: Second system
EGISTER ELIGIBILITY: Yes Possible C HREATS TO SITE: Roads Development No Threat S Other O OMMENTS: CEY CONTRIBUTING X CONTRI EFERENCES: R. Morris Smith - <u>The Burlin</u>	Image: Second system
EGISTER ELIGIBILITY: Yes Possible HREATS TO SITE: Roads Development No Threat Other OMMENTS: EFERENCES:	Image: Second system
EGISTER ELIGIBILITY: Yes Possible HREATS TO SITE: Roads Development No Threat A Other OMMENTS: CEY CONTRIBUTING X CONTRI EFERENCES: R. Morris Smith - <u>The Burlin</u> <u>History</u>	Image: Second system
EGISTER ELIGIBILITY: Yes Possible C HREATS TO SITE: Roads Development No Threat S Other O OMMENTS: CEY CONTRIBUTING X CONTRI EFERENCES: R. Morris Smith - <u>The Burlin</u>	Image: Second system

THE OFFICE OF NEW JERSEY HERITAGE INDIVIDUAL STRUCTURE SURVEY FORM	HISTORIC SITES INVENTORY NO. 0305-23			
HISTORIC NAME: Nathaniel Coleman House LOCATION: 320 High Street	COMMON NAME: Waitz Jewelers BLOCK/LOT 13/35			
MUNICIPALITY: City of Burlington USGS QUAD: Bristol OWNER/ADDRESS: James Waitz same	COUNTY: Burlington UTM REFERENCES: Zone/Easting/Northing			
DESCRIPTION Construction Date: 1792, renovations 1865	Book A-S, pg. 3 West Jersey Deeds, Trenton, N Source of Date: documentation in possession of			
Architect:	owner Builder: 1865 renovations by Myers and Ingrins			
Style: Vernacular federal	Form/Plan Type: 3-bay single pile			
Number of Stories: 3 1/2				
Foundation:				
Exterior Wall Fabric: Synthetic siding and brickface				
Fenestration: double-hung sash with fake 6/6 muntins and fake shutters				
Roof/Chimneys: steep asphalt-shingle gable with boxed cornice				
Additional Architectural Description:				
Ground-floor has been totally rec ersatz neo-Colonial Revival manner. (simple but considerable dignity an today.				
	Map (Indicate North) SEE CONTINUATION SHEET			

1.0

ł

۱

	•					
SURROUNDING EN Open Space Industrial E	VIRONMENT: Urb Woodland 🖾 Downtown Commer	Residential 🔲	ban 🔲 Agricul vay Commer	tural 🗖	Buildings Village Other Other	
SIGNIFICANCE						
	of Nathaniel Col 1842).	eman, renowned	l American	silversm	ith	
Popular belief is that this is Richard Smith, Jr. House. The is also an end date "1720" above gable of house to north. He primary source data and early graphic documentation showing original suggest otherwise. Substantial renovation took pla- in 1865 by Myers and Ingrins for John A. Vandegrift, a drugg On the basis of photo documentation, this appears to have be one of the district's most significant early 19th century bu						
PHYSICAL CONDITI REGISTER ELIGIBII		Possible	Fair D No D	Poor □ Part of Di	commercial/ strict 🖾 rioration 🗔	residentia
COMMENTS:						
CONTRIB	UTING (CONTRIBUTING/CO	NDITIONAL	<u> </u>	NON-CONTRIBU	JTING
		n an		the gas		
REFERENCES:						
I	Burlington CBD S	urvey			Maria de las de	
		-				
	obert P. Guter,					
R	prristown, NJ obert Thompson, ity of Burlingto		DATE: 1	March-July	y 1986	

.....

NFS Form 10-900 # (3-82) OMB No. 1024-0018 Exp. 10-31-84

United States Department of the Interior National Park Service

National Register of Historic Places Inventory—Nomination Form




Continuation sheet Survey Form

Individual Structure Survey Form

Item number 0305-23

Page



≏ F-054 7/32	NEW JERSEY DEPARTMENT OF ENVIRONMENTAL PROTEC THE OFFICE OF NEW JERSEY HERITAGE INDIVIDUAL STRUCTURE SURVEY FORM	TION HISTORIC SITES INVENTORY NO. 0305–24	
	HISTORIC NAME: Burlington Loan and Trust Co. LOCATION: 322 High Street	COMMON NAME: Fidelity Bank and Trust Co. BLOCK/LOT 13/36	
	MUNICIPALITY: City of Burlington USGS QUAD: Bristol OWNER/ADDRESS: Fidelity Bank & Trust 4900 Rt. 70 Pennsauken, NJ 08110	COUNTY: Burlington UTM REFERENCES: Zone/Easting/Northing	
abut.	DESCRIPTION		
111	Construction Date: 1928	Source of Date: Bank records	
ייאעידאישוי בקפ	Architect: Tilghman and Moyer Bethlehem, PA	Builder:	
JЕКSЕл 023	Style: neoclassical	Form/Plan Type: 3-bay block	
е оғ ием лен (609) 292 - 2023	Number of Stories: 2 with high attic		
09)2	Foundation: obscured		
NEW JERSEY DEPARTMENT OF ENVIRONMENTAL PROTECTION, OFFICE OF CN 404, TRENTON, NEW JERSEY 08625 (609	Exterior Wall Fabric: cast stone blocks with granite base on facade; buff bricks side		
	Fenestration: 6/6 and 12/12 wood sash		
	Roof/Chimneys: flat		
	Additional Architectural Description: typical early 20th century neoclassical bank building, here articulated with dentate cornice, high attic with paneled, stepped parapet, and inset central panel with three-quarter columns topped by abstracted acanthus capitals.		
NEW JERSEY DEPART		Map (Indicate North)	



RROUNDING ENVIRONMENT: Urban 🖾 Suburban 🗆 Scattered Buildings 🗆 en Space 🗆 Woodland 🗆 Residential 🗀 Agricultural 🗀 Village 🗖 iustrial 🖾 Downtown Commerical 🖾 Highway Commercial 🗔 Other 🗔
GNIFICANCE:
This is the third building to occupy this site. The cycle of demolition and new construction indicates dynamic changes in a thriving downtown.
Typical of the conservative banking image favored in the first third of the 20th century, this neoclassical bank resembles hundreds of others found on New Jersey's Main Streets.
RIGINAL USE: bank RIGINAL USE: bank IYSICAL CONDITION: Excellent I I Good I Fair I Poor I EGISTER ELIGIBILITY: Yes I Possible I No I Part of District I HREATS TO SITE: Roads Development I Zoning I Deterioration I No Threat I I Other I Other I
OMMENTS:
UEY CONTRIBUTING X CONTRIBUTING/CONDITIONAL NON-CONTRIBUTING
EFERENCES:
Burlington CBD Survey
ECORDED BY: Robert P. Guter, ACROTERION, DATE: March-July 1986
Morristown, NJ Robert Thompson, City of Burlington

.

ing a state of the second

0 54 52	NEW JERSEY DEPARTMENT OF ENVIRONMENTAL PROTEC THE OFFICE OF NEW JERSEY HERITAGE INDIVIDUAL STRUCTURE SURVEY FORM	HISTORIC SITES INVENTORY NO. 0305-25
	HISTORIC NAME: Robert Thomas House LOCATION: 326 High Street	COMMON NAME: BLOCK/LOT
	MUNICIPALITY: City of Burlington USGS QUAD: Bristol OWNER/ADDRESS: Conway Shores Assoc. 350 High St. Burlington, NJ	COUNTY: Burlington UTM REFERENCES: Zone/Easting/Northing
1	DESCRIPTION	· · · · · · · · · · · · · · · · · · ·
	Construction Date: 1854, alterations 1881, ca. 1920, 1985	Source of Date: Fifty years 1857–1907: the Burlington Savings Institution (commerative
	Architect:	Builder: booklet) and photo documentation
2023	Style:	Form/Plan Type: 3-bay
92 - 3	Number of Stories: 3	
(609) 292 - 2023	Foundation:	
	Exterior Wall Fabric: pressed brick laid up in a	running bond on facade
08625	Fenestration: 6/6 sash	
ERSEY	Roof/Chimneys: standing-seam metal hip with p	paneled wooden parapet and boxed cornice
M JE	Additional Architectural Description:	
404, TRENTON, NEW JERSEY	Recent storefront rehabilitation include flanked by two fanlighted and paneled do ground floor cornice is molded, with a p	pors framed with pilasters. The
104, 1		
7 N.		



Map (Indicate North)

IRROUNDING ENVIRONMENT: Urban Suburban Scattered Buildings Den Space Woodland Residential Agricultural Village dustrial Downtown Commerical Highway Commercial Other
GNIFICANCE:
The home of Robert Thomas (1854 1879), a merchant and founder of the Burlington Savings Institution. Thomas served as Treasurer of the bank from the time of its founding in 1857 until his death in 1879. The building later became the headquarters of the Burlington Elks Club, for many years the preeminent social/ political society in the City.
The many changes to the storefront of this building mirror the stylistic tastes of succeeding generations.
PRIGINAL USE: residential PRESENT USE: commercial HYSICAL CONDITION: Excellent IX Good I Fair I Poor I
2EGISTER ELIGIBILITY: Yes Possible No Part of District Image: Second se
KEY CONTRIBUTING X CONTRIBUTING/CONDITIONAL NON-CONTRIBUTING
EFERENCES: Burlington CBD Survey
RECORDED BY: Robert P. Guter, ACROTERION, DATE: March-July 1986 . Morristown, NJ Robert Thompson, City of Burlington

Ň

_ 54 :	NEW JERSEY DEPARTMENT OF ENVIRONMENTAL PROTECT THE OFFICE OF NEW JERSEY HERITAGE INDIVIDUAL STRUCTURE SURVEY FORM	HISTORIC SITES INVENTORY NO. 0305-26
	HISTORIC NAME: LOCATION: 328 High Street	COMMON NAME: BLOCK/LOT 13/51
	MUNICIPALITY: City of Burlington USGS QUAD: Bristol OWNER/ADDRESS: Conway Shores Assoc. 350 High Street Burlington, NJ	COUNTY: Burlington UTM REFERENCES: Zone/Easting/Northing
Ī	DESCRIPTION	
	Construction Date:	Source of Date:
	Architect:	Builder:
۲ آ د د	Style: vernacular	Form/Plan Type: 4-bay party wall
1	Number of Stories: 2 with attic	
- 1	Foundation: obscured	
,	Exterior Wall Fabric: painted Flemish bond brick	
	Fenestration: 2/2 wood sash; 6/1 wood sash on	dormer
1-11-1	Roof/Chimneys: Metal standing seam gable roof	with central shed dormer
	Additional Architectural Description: Building has h corrugated metal-and-plate glass s	peen remodeled with typically 1950's shopfront.
ו ולבוא ו טוא, ואבויי		
ואביא		
1		



Map (Indicate North)

SEE CONTINUATION SHEET

-	and and a second se
SURROUNE Open Spac Industrial	
SIGNIFICA	
	Typical of the strong Federal building tradition in the district, this building represents the dominant strain of vernacular architecture downtown.
	· -
· · ·	
	CONDITION: Excellent Good Sair Poor Poor ELIGIBILITY: Yes Possible No Part of District Sair TO SITE: Roads Development Zoning Deterioration Deterioration No Threat Sair Other Deterioration Deterioration
KEY	CONTRIBUTING X CONTRIBUTING/CONDITIONAL NON-CONTRIBUTING
REFERENC	
RECORDED	DBY: Robert P. Guter, ACROIERION, DATE: March-July 1986

United States Department of the Interior National Park Service

National Register of Historic Places Inventory—Nomination Form



OMB No. 1024-0018 Exp. 10-31-84

Continuation sheet Survey Form

Individual Structure Survey Form

Item number 0305-26

Page



328 High Street ca. 1930 326 High Street

	INDIVIDUAL STRUCTURE SURVEY FORM	HISTORIC SITES INVENTORY NO. 0305–27			
	HISTORIC NAME: LOCATION: 332-334 High Street	COMMON NAME: BLOCK/LOT 13/38			
	MUNICIPALITY: City of Burlington USGS QUAD: Bristol OWNER/ADDRESS: Burlington Savings Bank same	COUNTY: Burlington UTM REFERENCES: Zone/Easting/Northing			
Γ	DESCRIPTION	· · ·			
	Construction Date:	Source of Date:			
	Architect:	Builder:			
	Style: vernacular Federal	Form/Plan Type: 3-bay semi-detached			
	Number of Stories: 2 with attic				
	Foundation: obscured	n an			
	Exterior Wall Fabric: Flemish bond brick; new	er infill brick on shopfront			
	Fenestration: 6/6 wood sash with four-panele	ed shutters			
	Roof/Chimneys: asphalt side gabled roof; two gabled dormers with returns				
1	•				
	Additional Architectural Description: simple, han 'Colonialized' with multipaned wi may be earlier.	dsome, Federal has had shopfront ndows and infill brick. Pent roof			
	'Colonialized' with multipaned wi	ndsome, Federal has had shopfront Indows and infill brick. Pent roof			
	'Colonialized' with multipaned wi	ndsome, Federal has had shopfront indows and infill brick. Pent roof			
	'Colonialized' with multipaned wi	dsome, Federal has had shopfront ndows and infill brick. Pent roof			
	'Colonialized' with multipaned wi	ndows and infill brick. Pent roof			
	'Colonialized' with multipaned wi	ndows and infill brick. Pent roof			
	'Colonialized' with multipaned wi	ndows and infill brick. Pent roof			
	'Colonialized' with multipaned wi	ndows and infill brick. Pent roof			
	'Colonialized' with multipaned wi	ndows and infill brick. Pent roof			

Industrial Downtown Commerical Highway Comm SIGNIFICANCE: A typical Federal building, its scale and to the visual unity of the district.	
Open Space Woodland Residential Agric Industrial Downtown Commerical & Highway Commercial & SIGNIFICANCE: A typical Federal building, its scale and to the visual unity of the district. ORIGINAL USE: residential P - - - ORIGINAL USE: residential P PHYSICAL CONDITION: Excellent [2] Good Fair REGISTER ELIGIBILITY: Yes Possible No No THREATS TO SITE: Roads Development Zoning No Threat Other COMMENTS:	Scattered Buildings Itural Village orcial Other haterials contribute
Open Space Woodland Residential Agric Industrial Downtown Commerical & Highway Commercial & SIGNIFICANCE: A typical Federal building, its scale and to the visual unity of the district. ORIGINAL USE: residential P - - - ORIGINAL USE: residential P PHYSICAL CONDITION: Excellent [2] Good Fair REGISTER ELIGIBILITY: Yes Possible No No Threat S Other Zoning No Threat S Other CONTRIBUTING X EY CONTRIBUTING X CONTRIBUTING/CONDITION	Scattered Buildings Itural Village orcial Other haterials contribute
Open Space Woodland Residential Agric Industrial Downtown Commerical & Highway Commercial & SIGNIFICANCE: A typical Federal building, its scale and to the visual unity of the district. ORIGINAL USE: residential P PHYSICAL CONDITION: Excellent [2] Good Fair REGISTER ELIGIBILITY: Yes Possible No No Threat Other Zoning No Threat Other CONTRIBUTING X	Scattered Buildings Itural Village rcial Other haterials contribute
Open Space Woodland Residential Agric Industrial Downtown Commerical & Highway Commercial & SIGNIFICANCE: A typical Federal building, its scale and to the visual unity of the district. ORIGINAL USE: residential P PHYSICAL CONDITION: Excellent & Good Fair REGISTER ELIGIBILITY: Yes Possible No THREATS TO SITE: Roads Development Zoning No Threat Other COMMENTS: EY CONTRIBUTING X CONTRIBUTING_X CONTRIBUTING_CONDITION	Itural C Village C Other C Oth
A typical Federal building, its scale and to the visual unity of the district.	and a second s and a second s and a second s
A typical Federal building, its scale and to the visual unity of the district.	et tradition and the second seco
A typical Federal building, its scale and to the visual unity of the district.	et tradition and the second seco
A typical Federal building, its scale and to the visual unity of the district.	
ORIGINAL USE: residential PHYSICAL CONDITION: Excellent 🖾 Good □ Fair □ REGISTER ELIGIBILITY: Yes □ Possible □ No □ THREATS TO SITE: Roads□ No Threat ☑ Other □ COMMENTS: EY CONTRIBUTING X CONTRIBUTING/CONDITION	
ORIGINAL USE: residential P PHYSICAL CONDITION: Excellent 🖾 Good 🗌 Fair 🗍 REGISTER ELIGIBILITY: Yes 🗌 Possible 🗌 No 🗍 THREATS TO SITE: Roads 🗌 Development 🔲 Zonin No Threat 🖾 Other 🗌 COMMENTS: EY CONTRIBUTING _X CONTRIBUTING/CONDITIC	n an
ORIGINAL USE: residential P PHYSICAL CONDITION: Excellent 🖾 Good 🗌 Fair 🗔 REGISTER ELIGIBILITY: Yes 🗋 Possible 🔲 No 🗔 THREATS TO SITE: Roads 🔲 Development 🗆 Zoning No Threat 🖾 Other 🗔 COMMENTS: M CONTRIBUTING X CONTRIBUTING/CONDITIC	andaria 1995 – State State State State (1995) 1995 – State State (1995) 1995 – State State (1995)
ORIGINAL USE: residential P PHYSICAL CONDITION: Excellent 🖾 Good 🗌 Fair 🗔 REGISTER ELIGIBILITY: Yes 🗋 Possible 🗐 No 🗔 THREATS TO SITE: Roads 🗍 Development 🗔 Zoning No Threat 🖾 Other 🗔 COMMENTS: X CONTRIBUTING X CONTRIBUTING/CONDITIC	
PHYSICAL CONDITION: Excellent 🖾 Good 🗌 Fair 🗍 REGISTER ELIGIBILITY: Yes 🗌 Possible 🔲 No 🗍 THREATS TO SITE: Roads 🗌 Development 🔲 Zoning No Threat 🖾 Other 🗍 COMMENTS: Y CONTRIBUTING X CONTRIBUTING/CONDITIC	<pre>constant is fracting after a second and a second action of the sec</pre>
PHYSICAL CONDITION: Excellent 🖾 Good 🗌 Fair 🗍 REGISTER ELIGIBILITY: Yes 🗌 Possible 🔲 No 🗍 THREATS TO SITE: Roads 🗌 Development 🔲 Zoning No Threat 🖾 Other 🗍 COMMENTS: Y CONTRIBUTING X CONTRIBUTING/CONDITIC	n terrer († 1990) i er i er i er i generaliset. Status en fri frankrigen er i er
PHYSICAL CONDITION: Excellent 🖾 Good 🗌 Fair 🗍 REGISTER ELIGIBILITY: Yes 🗋 Possible 🗐 No 🗍 THREATS TO SITE: Roads Development 🔲 Zoning No Threat 🖾 Other 🗍 COMMENTS: EY CONTRIBUTING X CONTRIBUTING/CONDITIC	
PHYSICAL CONDITION: Excellent 🖾 Good 🗌 Fair 🗍 REGISTER ELIGIBILITY: Yes 🗋 Possible 🗐 No 🗍 THREATS TO SITE: Roads Development 🔲 Zoning No Threat 🖾 Other 🗍 COMMENTS: EY CONTRIBUTING X CONTRIBUTING/CONDITIC	
PHYSICAL CONDITION: Excellent 🖾 Good 🗌 Fair 🗍 REGISTER ELIGIBILITY: Yes 🗋 Possible 🗐 No 🗍 THREATS TO SITE: Roads Development 🔲 Zoning No Threat 🖾 Other 🗍 COMMENTS: EY CONTRIBUTING X CONTRIBUTING/CONDITIC	
PHYSICAL CONDITION: Excellent 🖾 Good 🗌 Fair 🗍 REGISTER ELIGIBILITY: Yes 🗋 Possible 🗐 No 🗍 THREATS TO SITE: Roads Development 🔲 Zoning No Threat 🖾 Other 🗍 COMMENTS: EY CONTRIBUTING X CONTRIBUTING/CONDITIC	non mun hank
EY CONTRIBUTING X CONTRIBUTING/CONDITIC	
	and a second second An example of the second se An example of the second s and a second seco
	ALNON-CONIRIBUTING
REFERENCES:	
•	
RECORDED BY: Robert P. Guter, ACROTERION,. DATE: Morristown, NJ Robert Thompson, v of Burlington	

י ≓-ŋ54 י2	NEW JERSEY DEPARTMENT OF ENVIRONMENTAL PROTECT THE OFFICE OF NEW JERSEY HERITAGE INDIVIDUAL STRUCTURE SURVEY FORM		IVENTORY NO. 0305-28			
-	HISTORIC NAME: Friends' Meeting House LOCATION: 338-340 High Street	COMMON NAME: BLOCK/LOT 13,	/40			
	MUNICIPALITY: City of Burlington USGS QUAD: Bristol OWNER/ADDRESS: Trustees Friends Meet. House c/o Henry Bisbee, 230 High St., Burlington	COUNTY: Burlin UTM REFERENCES				
345	DESCRIPTION					
ם הגיו ואסנו	Construction Date: 1784	Source of Date:	De Cou. Burlington: A Provincial Capital, pg. 61			
	Architect:	Builder:				
1 JEKJEI 2023	Style: Delaware Valley Federal	Form/Plan Type:	1			
15 M	Number of Stories: 2 1/2	n An ann an	al antimper Annaly in and			
UEFICE UE NEW 08625 (609) 292 -	Foundation:	t Streifigh Strift of the strift of the	Et sprak geda interferenden interferen interfe			
S LC	Exterior Wall Fabric: Flemish bond brick					
	Fenestration: 8/8 2nd floor sash: 12/12 1st floor	or sash	*			
UP ENVIRUMENTAL TRUTELTUN, CN 404, TRENTON, NEW JERSEY	Roof/Chimneys: Gable with relatively steep pittwo small interior end chimney. Additional Architectural Description:	s. The covered c	with slate, and has ornice continues around nds or a pent.			
EN LAL LIK	Building is wrapped on two sides by and chamfered posts. The three-paneled An asphalt-faced, shed-roofed addition	double doors ha	ive shutters.			
MN	and the second	· · · · ·	• • • •			
CN 404		. The trapel and the former of the second				
	WALL I MANUELLE					
DEFAKIMEN			Map (Indicate North)			
racyar war			SEE CONTINUATION SHEET			

DEW JERGEL DEPARIMENT OF ENVIRONMENTAL FROTECTION, OFFICE OF NEW JERGET BEATTAGE

SITING, BOUNDARY DESCRIPTION, AND PELATED STRUCTURES:
The burial ground behind the Meeting House was established shortly after the settlement of the City. Brick wall around burial ground built 1807. A very large Sycamore tree grows in the burial ground.
SURROUNDING ENVIRONMENT: Urban 🖾 Suburban 🗆 Scattered Buildings 🗆 Open Space 🗆 Woodland 🗔 Residential 🗔 Agricultural 💭 Village 🗔
Industrial 🗔 🛛 Downtown Commerical 🖾 Highway Commercial 🗔 Other 🗔
SIGNIFICANCE:
The original Meeting House was a hexagonal structure built by Francis Collins between 1683 and 1687. Collins also built the Courthouse in the intersection of Broad and High Streets. A brick extension was added in 1696.
ORIGINAL USE: religious PRESENT USE: religious PHYSICAL CONDITION: Excellent Good S Fair Poor REGISTER ELIGIBILITY: Yes Possible No Part of District S THREATS TO SITE: Roads Development Zoning Deterioration Mo Threat Other C No Threat Other C
Sycamore tree needs and deserves attention.
KEY X CONTRIBUTING CONTRIBUTING/CONDITIONAL NON-CONTRIBUTING
REFERENCES:
De Cou. Burlington: A Provincial Capital.
Robert P. Guter, ACROIFRION
RECORDED BY: Morristown, NJ DATE: March-July 1986 Robert Thompson, City of Burlington

City of Burlington

NPS Form 10-900-a (3-82)

United States Department of the Interior National Park Service

National Register of Historic Places Inventory—Nomination Form

Continuation sheet Survey Form


Item number 03




OMB No. 1024-0018 Exp. 10-01-84

0305-28

Page






	NEW JERSEY DEPARTMENT OF ENVIRONMENTAL PROTE THE OFFICE OF NEW JERSEY HERITAGE INDIVIDUAL STRUCTURE SURVEY FORM	HISTORIC SITES INVENTORY NO. 0305–29			
	HISTORIC NAME: LOCATION: 348 High Street	COMMON NAME: BLOCK/LOT 13/41			
	MUNICIPALITY: City of Burlington USGS QUAD: Bristol OWNER/ADDRESS: Siegfried Boyson, Jr. same	COUNTY: Burlington UTM REFERENCES: Zone/Easting/Northing			
AGE	DESCRIPTION				
HERIT	Construction Date: ca. 1808	Source of Date: Burlington CBD Survey			
ξ	Architect:	Builder: Joseph Pierce			
JERS 2023	Style: Vernacular Italianate influence	Form/Plan Type:			
F NEW	Number of Stories: 3	and the state of a state of the			
ю 6099	Foundation:				
FFIC	Exterior Wall Fabric: stucco, common bond brick	on sides			
•	Fenestration: 2/2 sash				
• •	Roof/Chimneys: shallow-pitched gable roof with panel and single brackets				
	Additional Architectural Description:				
TAL PRC ITON, NE	Ground-floor has been remodeled with h window and pent roof. Some of the original, s however.				
KEN					
VIRON 404 T					
N N		n ministration and a second and a state of the			
IENT OI					
KSEY DEPAKIM		Map (Indicate North)			
ar Man					

l

URROUNDING ENV Open Space Industrial D		esidential 🗔 🛛 Agricultu			
			• • •		
	• .		· · · ·	· · · ·	
GNIFICANCE:					
••					
A thir	m floor was added	sometime after 1847.			
				• •	
				т. т	
					1184 (L)
			1월 12 - 19 - 19 4 19 - 19 - 19 4 19 - 19 - 19 - 19 - 19 - 19 - 19 - 19	isti i i i i i i i i i i i i i i i i i i	
		: All and a second s		n an sin A separati sa nag	
		Good 🖾 Fair 🗆 Possible 🗆 No 🗆 E elopment 🗆 Zoning 🗖	ENT USE: comme Poor Part of District Deterioration	l	ntial
EGISTER ELIGIBIL HREATS TO SITE:	No Threat 🖾	Other 🗖			
EGISTER ELIGIBIL HREATS TO SITE: OMMENTS:		Other	ONAL X NO	n-contributt	NC
EGISTER ELIGIBIL HREATS TO SITE: OMMENTS: KEY CO	No Threat 🗵		ONAL X NO	N-CONIKIBUII	NC
EGISTER ELIGIBIL HREATS TO SITE: OMMENTS: KEY CO	No Threat 🗵		ONAL X NO	N-CONIRIBULI	NC
EGISTER ELIGIBIL HREATS TO SITE: OMMENTS:	No Threat 🖾		DNAL X NC	N-CONIRIBUTI	NC

F-054 782	NEW JERSEY DEPARTMENT OF ENVIRONMENTAL PROTECTION THE OFFICE OF NEW JERSEY HERITAGE				
ļ	INDIVIDUAL STRUCTURE SURVEY FORM	HISTORIC SITES INVENTORY NO. 0305-30			
	HISTORIC NAME: LOCATION: 350 High Street	COMMON NAME: BLOCK/LOT 13/42			
	MUNICIPALITY: City of Burlington USGS QUAD: Bristol OWNER/ADDRESS: Koenig, Harvey H. Etux 1 Old Gate Lane Moorestown, NJ 08057	COUNTY: Burlington UTM REFERENCES: Zone/Easting/Northing			
nottan 14	DESCRIPTION	·			
	Construction Date:	Source of Date:			
	Architect:	Builder:			
JERS 023	Style: Commercial Classical Revival	Form/Plan Type:			
NEW 92 - 2	Number of Stories: 3				
09) 2	Foundation:				
UEFICE UF NEW JERSEI 8625 (609)292-2023	Exterior Wall Fabric: Variegated brick laid up in running bond				
0	Fenestration: 6/6 & 8/8 sash				
RSEY	Roof/Chimneys: flat, with brick parapet rising above wooden modillion cornice				
ROTECTION, NEW JERSEY	Additional Architectural Description:				
2 H	A moder tripertite redimented have an insta even the entrumes				

A wooden tripartite pedimented bay projects over the entrance like a small temple front. The original shopfront survives, consisting of angled display windows framing a deeply recessed entry. The shopfront composition is framed by 2 wooden doors with transoms, the entire ground floor united by a wooden entablature The tile work on the entryway floor and storefront bulkheads is excellent.



Map (Indicate North)

					and the
		•			
DING ENVIRONMENT: Urbs e D Woodland D Downtown Commeri	an 🖾 Suburba Residential 🗔 cal 🖾 Highway	n 🔲 Scatte Agricultural 🗆 Commercial 🗆	ered Building] Village Other [
e su construction				•	
NCE:					
•					
A pleasantly idiosy responds appropriat	ncratic commerci ely to the scale	al building, of the stree	no. 350 t.	•	
				·	an a
			÷		di Akija 🖌
				To Berry Con	
USE: commercial/residen CONDITION: Excellent ELIGIBILITY: Yes TO SITE: Roads D No Threat S:	Good 🗵 🛛 F Possible 🗔 N	Fair 🖾 🛛 Poor No 🗔 Part o			e/residential
			en e	na na sa	
CONTRIBUTING	CONIREBUTIN	G/CONDITIONAL	NOT	1-CONIRIBU	LINC
CES:				****	
			- • • •	_	
				·	

₽F-054 1⁄82	NEW JERSEY DEPARTMENT OF ENVIRONMENTAL PROTEC THE OFFICE OF NEW JERSEY HERITAGE INDIVIDUAL STRUCTURE SURVEY FORM	TION HISTORIC SITES INVENTORY NO. 0305–31
	HISTORIC NAME: Farmers' & Mechanics Savings LOCATION: and Loan 352 High Street	COMMON NAME: Farmers' & Mechanics' Savings BLOCK/LOT 13/43 and Loan
	MUNICIPALITY: City of Burlington USGS QUAD: Bristol OWNER/ADDRESS: same	COUNTY: Burlington UTM REFERENCES: Zone/Easting/Northing
AGE	DESCRIPTION	
HERITAGE	Construction Date: 1957*	Source of Date: Bank plaque in lobby
ЕУ Н	Architect: Arthur E. Ramhurst	Builder: Gordon Brothers
W JERSEY	Style: vernacular International	Form/Plan Type: box
NEW 92.2	Number of Stories: 2	
(4 8	Foundation:	
U I	Exterior Wall Fabric: imitation pink marble, pla	ate glass
õ	Fenestration: plate glass	n in the second s
TION, RSEY	Roof/Chimneys: flat	
DF ENVIRONMENTAL PROTECTION, CN 404, TRENTON, NEW JERSEY	Additional Architectural Description: Vernacular m wall, dominated by an aluminum sign made of false stone, looks amazingly	
NEW JERSEY DEPARTMENT OF ENVIRON CN 404, 1		Map (Indicate North)

SHING, BOUNDARY DESCRIPTION, AND PLATED STRUCTURES:	
	Antonio Consta
SURROUNDING ENVIRONMENT: Urban Suburban Scattered Buildings Den Space Woodland Residential Agricultural Village Industrial Downtown Commercial Highway Commercial Other D	
SIGNIFICANCE:	
This is the third building to occupy this site. Perhaps the best of the three was Riggs' Take-A-Boost, an Art Deco creation of particular merit.	
DRIGINAL USE: bank PRESENT USE: bank PHYSICAL CONDITION: Excellent I Good Fair Poor Image: Start of Control of Contro of Contro of Contro of Control of Control of Contro of Control o	
COMMENTS: Reflects period ideas on 'responding' to context of High St. Urban Renewal is needed.	
KEY CONTRIBUTING CONTRIBUTING/CONDITIONAL NON-CONTR	AIBULING X
REFERENCES:	
Burlington CBD Survey	
Robert P. Guter, ACROTERION	
RECORDED BY: Morristown, NJ DATE: March-July 1986 Robert Thomspon,	
City of Burlington	

2054	NEW JERSEY DEPARTMENT OF ENVIRONMENTAL PROTECT THE OFFICE OF NEW JERSEY HERITAGE INDIVIDUAL STRUCTURE SURVEY FORM	ION HISTORIC SITES INVENTORY NO. 0305–32				
	HISTORIC NAME: Mechanics National Bank LOCATION: 354 High Street	COMMON NAME: First Fidelity Bank BLOCK/LOT 13/44				
	MUNICIPALITY: City of Burlington USGS QUAD: Bristol OWNER/ADDRESS: Fidelity Bank of South Jersey same	COUNTY: UTM REFERENCES: Zone/Easting/Northing				
T	DESCRIPTION					
	Construction Date: 1926-27	Source of Date: plaque in Bank lobby				
[Architect: Henry Armitt Brown	Builder: Hugh B. Miller				
2023	Style: Georgian-Federal Revival	Form/Plan Type: 2 bay X 6 bay block with cut-off corner				
22.	Number of Stories: ²					
(609) 292 - 2023	Foundation: granite watertable					
	Exterior Wall Fabric: Flemish bond brick with some blue headers					
08625	Fenestration: 8/1 sash on 2nd floor; paired, fanlighted 9/6 on first floor					
	Roof/Chimneys: flat, behind balustraded parape	t				
≓ ×	Additional Architectural Description:					
404, TRENTON, NE	Typical of neoclassical vein of Colonial Revival, with round arched windows with keystones, a modillioned cornice, a balustraded parapet, and a pedimented, three-quarter columned corner entrance.					
3						
χ.						
CN 404, TRENTON, NEW JERSEY		Map (Indicate North) SEE CONTINUATION SHEET				

EXMAND.

Ś.

1.

NEW JERSEY DEPARTMENT OF ENVIRONMENTAL PROTECTION

)P 7/1

URROUNDING ENVIRONMENT: Urban 🖄 Suburban 🗆 Scattered Buildings 🗆 Open Space 🗆 Woodland 🗆 Residential 🗆 Agricultural 💭 Village 🗔 Industrial 💭 Downtown Commerical 🖄 Highway Commercial 🗔 Other 🗔
IGNIFICANCE:
The high-quality design, materials and workmanship of this building marked the end of an era on High Street, and the beginning of a half century when architectural quality was not deemed a worthwhile investment. This building occupies the site of the Daniel and Mary Smith House of 1733. The original house was one of the few initialed and dated gable end houses in the City. It was eventually converted to commercial use before its demolition to make way for the current structure.
RIGINAL USE: bank HYSICAL CONDITION: Excellent I Good Fair Poor EGISTER ELIGIBILITY: Yes Possible No Part of District I HREATS TO SITE: Roads Development I Zoning Deterioration I No Threat I Other I OMMENTS:
XEY X CONTRIBUTING CONTRIBUTING/CONDITIONAL NON-CONTRIBUTING
EFERENCES:
Burlington CBD Survey
ECORDED BY: Robert P. Guter, ACROTERION, DATE: March-July 1986 . Morristown, NJ
Robert Thompson, City of Burlington

.

-.-...

NPS Form 10-900-s (3-82) OMB No. 1024-0018 Exp. 10-31-84

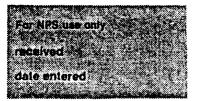
United States Department of the Interior National Park Service

National Register of Historic Places Inventory—Nomination Form

Continuation sheet

Individual Structure Survey Form

Item number 0305-32



Page



	L STRUCTU	JERSEY HERITAGE IRE SURVEY FORM	HISTORIC SITES INVENTORY NO. 0305–33			
HISTORIC N LOCATION	NAME: Med 11 W. 1	chanics Bank Broad Street	COMMON NAME: BLOCK/LOT 13/45			
MUNICIPAL USGS QUAI OWNER/AD): Bristol	y of Burlington L First Fidelity Bank of South 354 High Street Burlington, NJ	COUNTY: Burlington UTM REFERENCES: D Jersey Zone/Easting/Northing			
DESCRIPTI	ON					
Constructio	on Date:	1842	Source of Date: Burlington and its Bar (Commemorative booklet) 1939			
Architect:			Builder: Jacob Laumaster			
Style: Gr	eek Reviv	val	Form/Plan Type:			
Number of	Stories:	1				
Foundation	n:					
Exterior W	all Fabric:	stucco				
Fenestratio	Fenestration: $1/1$ sash and insensitive replacements					
Roof/Chim	Roof/Chimneys: low-pitched pedimented gable-end to street; 1 interior brick chimney					
Additional Architectural Description:						
		-				
an	Cubica oto shows d no wind	l center block is original b entry porch with Ionic colu	mns where Doric now stands, e above the corner pilasters). Porch			
an	Cubica oto shows d no wind	l center block is original b entry porch with Ionic colu lows breaking the stringcours	mns where Doric now stands, e above the corner pilasters). Porch			
an	Cubica oto shows d no wind	l center block is original b entry porch with Ionic colu lows breaking the stringcours	mns where Doric now stands, e above the corner pilasters). Porch			
an	Cubica oto shows d no wind	l center block is original b entry porch with Ionic colu lows breaking the stringcours	mns where Doric now stands, e above the corner pilasters). Porch			
an	Cubica oto shows d no wind	l center block is original b entry porch with Ionic colu lows breaking the stringcours	mns where Doric now stands, e above the corner pilasters). Porch			
an	Cubica oto shows d no wind	l center block is original b entry porch with Ionic colu lows breaking the stringcours	mns where Doric now stands, e above the corner pilasters). Porch d siding.			

CI12 DUCTC NEW IFRSEY DEPARTMENT OF ENVIRONMENTAL

) F 1/1


SITING, BOUNDARY DESCRIPTION, AND RELATED STRUCTURES:
· · · · · · · · · · · · · · · · · · ·
 SURROUNDING ENVIRONMENT: Urban 🖾 Suburban 🗆 Scattered Buildings 🗖 Open Space 🗆 Woodland 🗆 Residential 🗀 Agricultural 🗔 Village 🗔 Industrial 🗔 Downtown Commerical 🖾 Highway Commercial 🗔 Other 🗔
 SIGNIFICANCE:

The first bank building in the City of Burlington.

This simple building is important to understanding the evolution of Greek Revival Architecture in New Jersey, and is a significant part of the districts' commercial and banking history.

ORIGINAL USE: PHYSICAL CONI REGISTER ELIG THREATS TO SI COMMENTS:	DITION: Excellent 🗖 SIBILITY: Yes 🗍 Po TE: Roads Develo	PR Good C Fair ssible No opment Zoning Other	Poor Part of Distr	office ict II pration II
KEY <u>X</u>	CONTRIBUTING	CONTREBUTING/CONDI		NON-CONTRIBUTING
REFERENCES:	Burlington CBD Surve	у		

RECORDED BY: Robert P. Guter, ACROTERION, DATE: March-July 1986 Morristown, NJ Robert Thompson, City of Burlington



Mechanics Bank

11 West Broad Street

ca. 1900

)PF-054 1/82	NEW JERSEY DEPARTMENT OF ENVIRONMENTAL PROTECT THE OFFICE OF NEW JERSEY HERITAGE INDIVIDUAL STRUCTURE SURVEY FORM	HISTORIC SITES INVENTORY NO. 0305–34			
	HISTORIC NAME: LOCATION: 17 W. Broad Street	COMMON NAME: BLOCK/LOT 13/46			
	MUNICIPALITY: City of Burlington USGS QUAD: Bristol OWNER/ADDRESS: Baker Etux, Leonard same	COUNTY: Burlington UTM REFERENCES: Zone/Easting/Northing			
AGE	DESCRIPTION				
JERSEY HERITAGE 2023	Construction Date:	Source of Date:			
1 73	Architect:	Builder:			
JERSI 2023	Style: Victorian commercial vernacular	Form/Plan Type: 2-bay free-standing block			
NEW 192 - 7	Number of Stories: 2				
OFFICE OF NEW JEF 8625 (609)292-2023	Foundation: obscured				
9	Exterior Wall Fabric: common brick on sides; pressed orange and buff bricks on facade				
õ	Fenestration: 6/6 wood sash replacements; stone lintels and sills				
TION RSE	Roof/Chimneys: slight backward slope; bracketed-and-bullseyed cornice				
W JE	Additional Architectural Description:				
NMENTAL PROTECTION, 4, TRENTON, NEW JERSEY	Front facade is articulated as inset panel, with newer pent roof dividing first and second stories. Three tie rod clips sit at the center of the facade. Windows and doors have been replaced.				
T OF ENVIRON CN 404					
NEW JERSEY DEPARTMENT OF ENVIRONM		Map (Indicate North)			

URROUNDING ENVIRONMENT: Urban 🖾 Suburba)pen Space 🗆 Woodland 🗔 Residential 🗔 ndustrial 🗔 Downtown Commerical 🖄 Highway	n Scattered Buildings Agricultural Village Commercial Other Commercial Other Commercial Context Statements of the Statement St
SIGNIFICANCE:	•
	. .
	 A second sec second second sec
REGISTER ELIGIBILITY: Yes D Possible N	PRESENT USE: office Fair Poor No Part of District Zoning Deterioration
	an a
KEY CONTRIBUTING X CONTRIBUTING	G/CONDITIONAL NON-CONTRIBUTING
REFERENCES:	
RECORDED BY: Robert P. Guter, ACROIERION, Morristown, NJ Robert Thompson, City of Burlington	DATE: March-July 1986

. . . .

F-054 32	NEW JERSEY DEPARTMENT OF ENVIRONMENTAL PROTECT THE OFFICE OF NEW JERSEY HERITAGE INDIVIDUAL STRUCTURE SURVEY FORM	ION HISTORIC SITES INVENTORY NO. 0305-3 5
	HISTORIC NAME: Belden House, Metropolitan Inn LOCATION:	COMMON NAME: Blue Anchor Inn BLOCK/LOT 32/3
	MUNICIPALITY: City of Burlington USGS QUAD: Bristol OWNER/ADDRESS: George Mesthos, Etux 1307 Mt. Holly Rd. Burlington Twp., NJ	COUNTY: Burlington UTM REFERENCES: Zone/Easting/Northing
	DESCRIPTION	
	Construction Date: c. 1857	Source of Date: Schemerhorn. <u>History of</u> <u>Burlington</u> , pg. 96.
	Architect:	Builder:
2023	Style: vernacular	Form/Plan Type: 8 bay X 5 bay side gabled block
(609) 292 - 2023	Number of Stories: 3 1/2 Foundation: cemented	2 1/2 story 8 - bay wing along Broad St.
609	Foundation: cemented	
08625	Exterior Wall Fabric: stucco	
, 80 	Fenestration: $6/6$ and 6 – paned	
ON, NEW JERSEY	Roof/Chimneys: shallow-pitched	
Ň	Additional Architectural Description:	
404, TRENTON, N	A mammoth block of a building, with end and a central third-story wrought in received pent-roof, quasi-"Colonial"t	on balcony. Ground floor has
40 4		
Ð		
		Map (Indicate North)
		SEE CONTINUATION SHEET

NEW JERSEY DEPARTMENT OF ENVIRONMENTAL PROTECTION, OFFICE OF NEW JERSEY HERITAGE

)PF-054 1/82

SURROUNDING ENVIRONMENT: Urban 🖾 Suburban 🗆 Scattered Buildings 🗆			
Open Space 🔲 Woodland 🖾 Residential 🖾 Agricultural 🖾 Village 🗔			
Industrial 🔲 Downtown Commerical 🖾 Highway Commercial 🗔 Other 🗔			
SIGNIFICANCE:			
The present structure replaced an earlier frame building			
built c. 1750 and commonly known as the Blue Anchor Tavern. This building gained fame during the Revolutionary War when it			
sheltered officers from both camps. The current building is			
equally famous as a hostelry. Virtually all of the luminaries from the political and entertainment fields that visited the			
City stayed at this hotel.			
Although its long physical evolution has resulted in a some-			
what clumsy appearance, the Blue Anchor is an important			
vernacular architectural expression of a building type that did not assume its meders form until late in the 19th contury			
did not assume its modern form until late in the 19th century.			
ORIGINAL USE: hotel PRESENT USE: hotel			
ORIGINAL USE: hotel PHYSICAL CONDITION: Excellent Good Fair POOR			
PHYSICAL CONDITION: Excellent Good Fair Poor REGISTER ELIGIBILITY: Yes Possible No Part of District			
PHYSICAL CONDITION: Excellent Good S Fair Poor			
PHYSICAL CONDITION: Excellent Good Fair Poor REGISTER ELIGIBILITY: Yes Possible No Part of District THREATS TO SITE: Roads Development Zoning Deterioration			
PHYSICAL CONDITION: Excellent Good S Fair Poor REGISTER ELIGIBILITY: Yes Possible No Part of District S THREATS TO SITE: Roads Development Zoning Deterioration No Threat Other C			
PHYSICAL CONDITION: Excellent Good Fair Poor REGISTER ELIGIBILITY: Yes Possible No Part of District THREATS TO SITE: Roads Development Zoning Deterioration No Threat Other Image: Control of Co			
PHYSICAL CONDITION: Excellent Good S Fair Poor REGISTER ELIGIBILITY: Yes Possible No Part of District S THREATS TO SITE: Roads Development Zoning Deterioration No Threat Other C			
PHYSICAL CONDITION: Excellent Good Fair Poor REGISTER ELIGIBILITY: Yes Possible No Part of District Threat THREATS TO SITE: Roads Development Zoning Deterioration To Threat No Threat Other Threat Threat To Threat To Threat			
PHYSICAL CONDITION: Excellent Good Image: Fair image: Poor image: Fair im			
PHYSICAL CONDITION: Excellent Good X Fair Poor REGISTER ELIGIBILITY: Yes Possible No Part of District X THREATS TO SITE: Roads Development Zoning Deterioration No Threat Other Zoning Deterioration No Threat Other COMMENTS:			
PHYSICAL CONDITION: Excellent Good X Fair Poor REGISTER ELIGIBILITY: Yes Possible No Part of District X THREATS TO SITE: Roads Development Zoning Deterioration No Threat Other Zoning Deterioration No Threat Other COMMENTS:			
PHYSICAL CONDITION: Excellent Good X Fair Poor REGISTER ELIGIBILITY: Yes Possible No Part of District X THREATS TO SITE: Roads Development Zoning Deterioration No Threat Other Zoning Deterioration No Threat Other COMMENTS:			
PHYSICAL CONDITION: Excellent Good X Fair Poor REGISTER ELIGIBILITY: Yes Possible No Part of District X THREATS TO SITE: Roads Development Zoning Deterioration No Threat Other Zoning Deterioration No Threat Other COMMENTS:			
PHYSICAL CONDITION: Excellent Good S Fair Poor REGISTER ELIGIBILITY: Yes Possible No Part of District S THREATS TO SITE: Roads Development Zoning Deterioration No Threat Other Zoning Deterioration COMMENTS: Vo CONIRIBUTING NON-CONIRIBUTING KEY X CONIRIBUTING CONIRIBUTING/CONDITIONAL NON-CONIRIBUTING REFERENCES: Historic American Buildings Survey Burlington CBD Survey Revention CBD Survey DATE: March-July 1986			
PHYSICAL CONDITION: Excellent Good S Fair Poor REGISTER ELIGIBILITY: Yes Possible No Part of District S THREATS TO SITE: Roads Development Zoning Deterioration No Threat Other Comments: KEY X CONIRIBUTING CONIRIBUTING/CONDITIONAL NON-CONIRIBUTING REFERENCES: Historic American Buildings Survey Burlington CBD Survey			


United States Department of the Interior National Park Service

National Register of Historic Places Inventory—Nomination Form

Continuation sheet

Individual Structure Survey Form

Item number 0305-35



Page



054	NEW JERSEY DEPARTMENT OF ENVIRONMENTAL PROTECTION THE OFFICE OF NEW JERSEY HERITAGE			
-	INDIVIDUAL STRUCTURE SURVEY FORM	HISTORIC SITES INVENTORY NO. 0305-36		
	HISTORIC NAME: Alcazar LOCATION: 406–408 High Street	COMMON NAME: Gorman's BLOCK/LOT 32/35		
	MUNICIPALITY: City of Burlington USGS QUAD: Bristol OWNER/ADDRESS: Hulse and Germano 406 High Street Burlington, NI 08016	COUNTY: Burlington UTM REFERENCES: Zone/Easting/Northing		
	DESCRIPTION			
	Construction Date: 1682,1697, ca. 1890	Source of Date: Burlington CBD Survey		
	Architect:	Builder:		
2023	Style: vernacular	Form/Plan Type: 5-bay semi-detached		
• 1	Number of Stories: 3			
(609) 292	Foundation: cemented stone			
Į.	Exterior Wall Fabric: painted Flemish bond brick; brickface on ground floor			
08625	Fenestration: 6/6 wood sash, 3/6 wood sash third floor			
RSEY	Roof/Chimneys: low pitch asphalt side-gable			
NEW JERSEY	Additional Architectural Description:			
Ξ	Brick stringcourse between second and third stories: bracketed shonfront			

IC cornice with central pediment. Transom-lighted shop windows. Replacement doors are inappropriately 'quaint'. Building has undergone several transformations.



Map (Indicate North)

SEE CONTINUATION SHEET

SITING POUNDARY DESCRIPTION, AND RELATED STRUCTURES:			
SURROUNDING ENVIRONMENT: Urban 🖾 Suburban 🖾 Scattered Buildings 🗆 Open Space 🗆 Woodland 🖾 Residential 🖾 Agricultural 🗔 Village 🗔			
Industrial 🗆 Downtown Commerical 🖾 Highway Commercial 🗔 Other 🗔			
SIGNIFICANCE:			
Point and the in Characterian bistory this is the most			
Based strictly as the criteria of Associative history, this is the most historic building in the City of Burlington. It may be the last			
surviving proprietary dwelling and the oldest extant construction in the City (c. 1682). The building was at various times the home of Thomas			
Olive, the original builder and a prominant figure in the Proprietary			
colony, John Allen (1710 1739), a judge and acquantance of Benjamin Franklin, Richard Smith, Jr. (1739 1750), Richard Smith, Esq.,			
1761 1803), a member of the first Continental Congress and Treasurer			
of the State of New Jersey, and Henry C. Carey (1833 1855) a famous American political economist, author and muckraker.			
ORIGINAL USE: residential PRESENT USE: office/residential			
PHYSICAL CONDITION: Excellent 🖾 Good 🗆 Fair 🗆 Poor 🗔 REGISTER ELIGIBILITY: Yes 🖾 Possible 🗔 No 🗔 Part of District 🖾			
THREATS TO SITE: Roads Development Zoning Deterioration No Threat S Other			
COMMENTS:			
KEY X CONTRIBUTING CONTRIBUTING/CONDITIONAL NON-CONTRIBUTING			
REFERENCES:			
HABS Burlington CBD Survey			
•			
RECORDED BY Robert P. Guter, ACROTERION, • DATE: March-July 1986 Morristown, NJ			
Robert Thompson			
City of Burling and			

NFS Form 10-900-s (3-82) OMB No. 1024-0018 Exp. 10-31-84

United States Department of the Interior National Park Service

National Register of Historic Places Inventory—Nomination Form



Continuation sheet

Individual Structure Survey Form

Ilem number 0305-36

Page



Alcazar 406 High Street

ca. 1890

.54	NEW JERSEY DEPARTMENT OF ENVIRONMENTAL PROTECT THE OFFICE OF NEW JERSEY HERITAGE INDIVIDUAL STRUCTURE SURVEY FORM	AL PROTECTION HISTORIC SITES INVENTORY NO. 0305-037				
	HISTORIC NAME: Peter's Garage LOCATION: 412 High Street	COMMON NAME: BLOCK/LOT 32/				
	MUNICIPALITY: City of Burlington USGS QUAD: Bristol OWNER/ADDRESS: Town Foods Inc. same	COUNTY: Burli UTM REFERENCES				
Ī	DESCRIPTION	,, <u>, , , , , , , , , , , , , , , , </u>				
	Construction Date: c. 1934	Source of Date:	Burlington County Releases, Vol. 30, pg. 19.			
	Architect:	Builder:	14			
C707	Style:	Form/Plan Type:				
	Number of Stories: 1					
17 ((nn)	Foundation: none					
	Exterior Wall Fabric: block					
r7000	Fenestration:		_			
וחטוחו	Roof/Chimneys: flat roof behind parapet					
	Additional Architectural Description: one story brick and mock half-timbered flat-roofed "taxpayer".					
Non tot, Inch ION, New						
			lap (Indicate North)			

SITING, BOUNDARY DESCRIPTION, AND RELATED STRUCTURES:
SURROUNDING ENVIRONMENT: Urban 🖾 Suburban 🗆 Scattered Buildings 🗔 Open Space 🗆 Woodland 🗔 Residential 🗔 Agricultural 🗔 Village 🗔 Industrial 🗔 Downtown Commerical 🖾 Highway Commercial 🗔 Other 🗔
SIGNIFICANCE:
SIGNI RANCE.
One of the City's earliest car dealerships.
•
ORIGINAL USE: COmmercial PRESENT USE: Commercial
ORIGINAL USE: commercial PRESENT USE: commercial PHYSICAL CONDITION: Excellent Good Fair Poor REGISTER ELIGIBILITY: Yes Possible No Part of District F THREATS TO SITE: Roads Development Zoning Deterioration No Threat Other C No Threat Other C
Post-Depression construction to accomodate sale of automobiles.
Y CONTRIBUTING CONTRIBUTING/CONDITIONAL NON-CONTRIBUTING X
REFERENCES:
Robert P. Guter, ACROTERION RECORDED BY: Morristown, NJ DATE: March-July 1986 Robert Thompson
City of Burlington

HISTORIC NAME: LOCATION: 418 High	Stroot	COMMON NAM BLOCK/LOT	E: 32/36	i ya na mana na mana na mana ana 2012 i
MUNICIPALITY: City USGS QUAD: Bristol	of Burlington	COUNTY: BAUTM REFEREN	rlington	
OWNER/ADDRESS: Bun		Inc.	Zone/Easting/N	orthing
DESCRIPTION				
Construction Date: ca	. 1800	Source of Dat	e: Stylistic	
Architect:		Builder:		
Style: vernacular c		Form/Plan Ty	pe: 2-bay	an an an Arainn An Arainn An Arainn
Number of Stories: 3		•. •.	ي د روسيده المراجع ا	
Foundation:				
Exterior Wall Fabric:	brickface			•
Fenestration: 6/6	sash			
				•
Roof/Chimneys: sha	llow gable w/ molde	d cornice		
		d cornice		
Additional Architectural	Description:		roo rootoomilar ti	aneome
Additional Architectural	Description:	d cornice argely intact, w/ la ted end-brackets w/	rge rectangular tr star-motif decorat	ransoms, tion
Additional Architectural	Description:	argely intact, w/ la	rge rectangular tı star-motif decorat	ransoms, ion
Additional Architectural	Description:	argely intact, w/ la	rge rectangular tı star-motif decorat	ransoms, tion
Additional Architectural	Description:	argely intact, w/ la	rge rectangular tr star-motif decorat	ansoms, ton
Additional Architectural	Description:	argely intact, w/ la	rge rectangular tr star-motif decorat	cansoms, ion
Additional Architectural	Description:	argely intact, w/ la	rge rectangular tr star-motif decorat	ion
Additional Architectural	Description:	argely intact, w/ la	star-motif decorat	ion
Additional Architectural	Description:	argely intact, w/ la	star-motif decorat	ion
Additional Architectural	Description:	argely intact, w/ la	star-motif decorat	ion

SITING, BOUNDARY DESCRIPTION, AND RELATED STRUCTURES: atta sagta ta 1.194 第二人主义的 网络马斯伊马马利马 SURROUNDING ENVIRONMENT: Urban 🖾 Suburban 🗖 Scattered Buildings Woodland
Residential
Agricultural
Village Open Space 🗖 Highway Commercial 🗌 🛛 Other 🗔 Downtown Commerical 🖾 Industrial SIGNIFICANCE: Original building was two stories with steep pitch to roof. Third story added in late 19th century. in in the second se ORIGINAL USE: residential PRESENT USE: commercial/residential PHYSICAL CONDITION: Excellent Good REGISTER ELIGIBILITY: Yes Possible Fair Poor No 🗖 Part of District Roads Development Zoning Deterioration THREATS TO SITE: No Threat 🖾 Other 🗖 n jaar COMMENTS: A second sec second sec Although its appearance is unprepossessing, this building needs only upper-floor wall cladding restored for a substantial improvement. an di in Bio distri KEY CONTRIBUTING X CONTRIBUTING/CONDITIONAL NON-CONTRIBUTING na de menie de m Statut **REFERENCES:** s. . . . Robert P. Guter, ACROTERION RECORDED BY: Morristown, NJ DATE: March-July 1986 Robert Thompson City of Burlington

=_154 ?2	NEW JERSEY DEPARTMENT OF ENVIRONMENTAL PROTECT THE OFFICE OF NEW JERSEY HERITAGE INDIVIDUAL STRUCTURE SURVEY FORM	HISTORIC SITES INVENTORY NO. 0305-039
	HISTORIC NAME: Anderson's LOCATION: 420 High Street	COMMON NAME: BLOCK/LOT 32/37
	MUNICIPALITY: City of Burlington USGS QUAD: Bristol OWNER/ADDRESS: Burlco Development Co. Inc. P.O. Box 1322 Burlington, NJ 08016	COUNTY: Burlington UTM REFERENCES: Zone/Easting/Northing
	DESCRIPTION	· ·
ידעיזו	Construction Date: mid-19th c.	Source of Date: Stylistic
1	Architect:	Builder:
лакиац 023	Style: Vernacular	Form/Plan Type: 3-bay
4EW 92 - 2	Number of Stories: 3	
Окетсь Ок мем ∪ей 08625 (609) 292 · 2023	Foundation:	
2 (6 5	Exterior Wall Fabric: brickface	
UE1 0862:	Fenestration: 6/6	
IUN,	Roof/Chimneys: shallow pitch roof	•
I'RUTELTON	Additional Architectural Description:	
MENTON, NE	Shopfront is part of 418 High Street. extends beyond main building.	. One-story shop wing
		and a second and a s A second and a second A second a second a second a second and a second a second A second a s
ור		n na strenden en strenden var €en strenden i generalen en strenden en strenden en strenden en strenden en stren En strenden en s
CN 404, T		Ap (Indicate North)

STURN, BOUNDARY DESCRIFTION, AND FELATED 5 COLICIES en andere ander en andere en a Andere en a Andere en a 1 1.1 Urban 🔀 Suburban 🗖 Scattered Buildings SURROUNDING ENVIRONMENT: Agricultural 🔲 Village 🗌 Woodland 🗖 Residential 🔲 Open Space 🗖 Downtown Commerical 🔀 Highway Commercial 🗖 Other 🔲 Industrial 🗖 and menunch Petrice. SIGNIFICANCE: Carl Bridd and Arts Press والمريد الشاجية التحار بحارة n an an tha a Tha an i katala La u von john na statististen in hervenstetisten u von john i sentetistetisten in hervenstetistetis mentitisten i temposotistern in hervelister and the set in the set of the set t to the second PRESENT USE: commercial/residential ORIGINAL USE: commercial/residential PHYSICAL CONDITION: Excellent \Box Good Fair 🖾 Poor 🗆 **REGISTER ELIGIBILITY:** Yes 🗆 Possible 🔲 No 🗖 Part of District Roads 🗔 Development 🗆 THREATS TO SITE: Zoning 🗆 Deterioration No Threat Other 🗖 COMMENTS: CONTRIBUTING/CONDITIONAL CONTRIBUTING X NON-CONTRIBUTING ser Açı sar 1 **REFERENCES:** Robert P. Guter, ACROTERION Morristown, NJ **RECORDED BY:** DATE: March-July 1986 Robert Thomspon City of Burlington

THE OFF		TURE SURVEY FORM		HISTORIC SITES INVE	NTORY NO.	0305-040
HISTORI LOCATIO		ligh Street		COMMON NAME: BLOCK/LOT 32/38	ана — астор }	
USGS QU	ALITY: Ci JAD: Bris ADDRESS:	ty of Burlington tol Burlco Developme P.O. Box 1322 Burlington, NJ		COUNTY: Burlin UTM REFERENCES: 2	gton Zone/Easting	/Northing
DESCRIP	TION					
Construc	ction Date:	ca. 1800		Source of Date:		
Architec	: t:			Builder:		
Style:	Federal			Form/Plan Type: 3	-bay side	wall
Number	of Stories:	2 1/2			\	
Foundat	ion: brick	r		• • • • • • • • • • • • • • • • • • •		
					£¶r (n. 1992) Norigitation αφρη	* •
Exterior	Wall Fabric	c: Flemish wall b	rick			
Fenestra	ition:	1/2 and $2/2$ sash			<i>.</i>	
X				cornice and paired a	and bridge	1
Additior	Simple e	end chimneys w/ 1 tural Description:	lunette by wrought	iron stair rails and		.
Additior	Simple e	end chimneys w/ : stural Description: entry is enhanced	lunette by wrought	iron stair rails and		
Addition	Simple e	end chimneys w/ : stural Description: entry is enhanced	lunette by wrought	iron stair rails and r.		

	Robert P. Guter, ACROTER ECORDED BY: Morristown, NJ		DATE:	March	-July 1	986		
				•				
		- 						:
RJ	EFERENCES:			•				
	an bar 1970 - Santa 1970 - Santa	19 (n. 19				k		
}	CONTRIBUTING CONTRIBUTING	NG/COND	ITIONA	L	NON-C	ONIRIE	UTING _	
U		••• 2			ne interestingen ne interestingen			
	No Threat 🖄 Other l			-				
R	EGISTER ELIGIBILITY: Yes Development HREATS TO SITE: Roads Development		No 🗖	Part o g 🗖	of Distric			
	RIGINAL USE: residential HYSICAL CONDITION: Excellent 🗆 Good		P Fair 🗖	RESENT U Poo		fice/1	resident	ial
						it in ini		
					•			
			,	e de la composition a constante	ouborija Storegija		ajade (Y	i de la composición d
	of the three-bay side-hall type	e tound	in Bur	rington	•	• • •		
	One of the best high-styl district, this house illustrate	es one o	of seve	ral-var	iations	et († 11	1. 11.25	
				• •	r	1, 11, 1		
SI	GNIFICANCE:						ģ	
							· · · · - ‡.	2.25
				:			15 <u>11</u> 225	
	pen Space 🔲 Woodland 🗔 Residenti Idustrial 🗆 Downtown Commerical 🖄			nercial				1 .
	JRROUNDING ENVIRONMENT: Urban 🗷 pen Space 🗆 Woodland 🗔 Residenti	Suburb		Scatt sultural [ered Build	dings []]	
					a ^{af} ri an san g		• • •	••• • • • •
				·	l transformation			

	THE OFFICE OF NEW JERSEY HERITAGE INDIVIDUAL STRUCTURE SURVEY FORM	ECTION HISTORIC SITES INVENTORY NO. 0305-041
	HISTORIC NAME: Lyceum Hall LOCATION: 432 High Street	COMMON NAME: Burlington City Hall BLOCK/LOT 32/40
	MUNICIPALITY: City of Burlington USGS QUAD: Bristol OWNER/ADDRESS: City of Burlington same	COUNTY: Burlington UTM REFERENCES: Zone/Easting/Northing
HERITAGE	DESCRIPTION Construction Date: 1839, renovated 1910	Schemerhorn. The History of Source of Date: Burlington, pg. 112; renovations, plaque in lobby
	Architect: Henry Armitt Brown (1910)	Builder: J.E. Kolster (renovations)
JERSEY 2023	Style: neoclassical Revival	Form/Plan Type: 3-bay rectangular block
~ 1	Number of Stories: 2	
0F N 39) 29	Foundation:	
OFFICE OF NEW 8625 (609) 292 ·	Exterior Wall Fabric: stuccoed	
08625	Fenestration: multipaned round-arched and trab	peated sash
ION, KSEY	Roof/Chimneys: flat	
V JER	Additional Architectural Description:	
ENVIRONMENTA	Tetrastyle Ionic portico with fu straight from facade, framed by corne entry is contained in dentate archit	er pilasters. Double-leaf
1.01-1		
IMENT OF I		
PARTMENT OF 1		Map (Indicate North)
ERSEY DEPARTMENT OF L		Map (Indicate North)
NEW JERSEY DEPARTMENT OF ENVIRONMENTAL PROTECTION, CN 404, TRENTON, NEW JERSEY		Map (Indicate North) SEE CONTINUATION SHEET

•

SURROUNDING ENVIRONMENT: Urban 🖾 Suburban 🗆 Scattered Buildings 🗆 Open Space 🗆 Woodland 🖾 Residential 🗆 Agricultural 💭 Village 🗔 Industrial 🗔 Downtown Commerical 🖾 Highway Commercial 🗔 Other 🗔
SIGNIFICANCE:
Lyceum Hall was constructed for use by the public as a lecture hall, theatre and for other cultural purposes. It was turned over to the City for use as a City Hall in 1851 when a new city charter was adopted.
The classical-vocabulary is employed here to create a weighty and substantial building that underlines the dignity of its governmental purpose and makes a strong statement in the streetscape.
ORIGINAL USE: public auditorium PRESENT USE: governmental PHYSICAL CONDITION: Excellent I Good Fair Poor REGISTER ELIGIBILITY: Yes Possible No Part of District I Good THREATS TO SITE: Roads Development Zoning Deterioration No Threat Other Image: Commental
EY X CONTRIBUTING CONTRIBUTING/CONDITIONAL NON-CONTRIBUTING
REFERENCES:
Robert P. Guter, ACROTERION
RECORDED BY: Morristown, NJ DATE: March-July 1986 Robert Thompson, City of Burlington

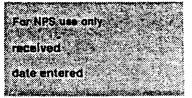
NPS Form 10-900-+ (3-82)

Continuation sheet

OMB No. 1024-0018 Exp. 10-31-84

United States Department of the Interior National Park Service


National Register of Historic Places Inventory—Nomination Form



Individual Structure Survey Form

Item number 0305-41

Page



City Hall (Lyceum Hall) ca. 1910

NEW JERSEY DEPARTMENT OF ENVIRONMENTAL PROTECT THE OFFICE OF NEW JERSEY HERITAGE INDIVIDUAL STRUCTURE SURVEY FORM	HISTORIC SITES INVENTORY NO. 0305-042
HISTORIC NAME: LOCATION: 436 High Street	COMMON NAME: BLOCK/LOT 32/41
MUNICIPALITY: City of Burlington USGS QUAD: Bristol OWNER/ADDRESS: Denbo Etux, Alexander same	COUNTY: Burlington UTM REFERENCES: Zone/Easting/Northing
DESCRIPTION	
Construction Date: ca. 1910	Source of Date: Stylistic
Architect:	Builder:
Style: vernacular with neoclassical influence	Form/Plan Type: 3 X 8-bay rectangle
Number of Stories: 1	
Foundation: brick	
Exterior Wall Fabric: brick	
Fenestration: 1/1 sash	
Roof/Chimneys: pedimented-front gable	•
Additional Architectural Description:	
The facade is treated as a naive tem Doric columns and pedimented gable end j multipaned entry is craftsman-like.	
	Map (Indicate North)
	THE OFFICE OF NEW JERSEY HERITAGE INDIVIDUAL STRUCTURE SURVEY FORM HISTORIC NAME: LOCATION: 436 High Street MUNICIPALITY: City of Burlington USGS QUAD: Bristol OWNER/ADDRESS: Denbo Etux, Alexander same DESCRIPTION Construction Date: ca. 1910 Architect: Style: vernacular with neoclassical influence Number of Stories: 1 Foundation: brick Exterior Wall Fabric: brick Fenestration: 1/1 sash Roof/Chimneys: pedimented-front gable Additional Architectural Description: The facade is treated as a naive tem Doric columns and pedimented gable end j

pen Space 🗆 Woodland 🗆 Residential	Suburban Scattered Buildings Agricultural Village lighway Commercial Other
IGNIFICANCE:	
,	
	an a
ORIGINAL 'JSE: office 'HYSICAL CONDITION: Excellent I Good [REGISTER ELIGIBILITY: Yes Possible ['HREATS TO SITE: Roads [Development No Threat I GOMMENTS: Other [No Part of District Zoning Deterioration
KEY CONTRIBUTING X CONTRIB	BUTING/CONDITIONAL NON-CONTRIBUTING
REFERENCES:	
Robert P. Guter, ACROIERION	x

F-054 32	NEW JERSEY DEPARTMENT OF ENVIRONMENTAL PROTECT THE OFFICE OF NEW JERSEY HERITAGE INDIVIDUAL STRUCTURE SURVEY FORM	TION HISTORIC SITES INVENTORY NO. 0305–043
	HISTORIC NAME: LOCATION: 438 High Street	COMMON NAME: BLOCK/LOT 32/42
	MUNICIPALITY: City of Burlington USGS QUAD: Bristol OWNER/ADDRESS:	COUNTY: Burlington UTM REFERENCES: Zone/Easting/Northing
707	DESCRIPTION	*****
ן נפעד זיאמי	Construction Date: possibly late 18th c.	Source of Date: see "Signifance"
	Architect:	Builder:
JEKSEI 023	Style:	Form/Plan Type: 3-bay side hall
(609) 292 · 2023	Number of Stories: 3	
)9) 29	Foundation: brick	
	Exterior Wall Fabric: brick	
08625 (6	Fenestration: multipaned sash	
n I	Roof/Chimneys: shallow gable	
JER	Additional Architectural Description:	
CN 404, TRENTON, NEW JERSEY	The clumsy addition of a third a decorative details leaves only a arrangement as clues to the orig	the basic slope and fenestration
		Map (Indicate North)

SITING, BOUNDARY DESCRIPTION, AND RELATED STRUCTURES:	
SURROUNDING ENVIRONMENT: Urban Suburban S Open Space Woodland Residential Agricultur Industrial Downtown Commerical Highway Commercia	
SIGNIFICANCE:	
The relationship of this house to its neighbor common cornice line and facade pattern sugges have been nearly identical, evidence of what t alter the districts 3-bay standard Federal ty	t they may once rransformations can
	 An And And And And And And And And And And
PHYSICAL CONDITION: Excellent Good Fair REGISTER ELIGIBILITY: Yes Possible No P	NT USE: commercial/residenti Poor Part of District Deterioration
Restoration appears to be technically feasible, but removing usable third floor space may be unlikely. a better color scheme would help.	
CONTRIBUTING CONTRIBUTING/CONDITIONAL X	NON-CONTRIBUTING
REFERENCES:	
Robert P. Guter, ACROTERION,	· · · · · · · · · · · · · · · · · · ·
RECORDED BY: Morristown, NJ DATE: Mar Robert Thompson, City of Burlington	ch-July 1986

)PF-054 1/82	NEW JERSEY DEPARTMENT OF ENVIRONMENTAL PROTECT THE OFFICE OF NEW JERSEY HERITAGE INDIVIDUAL STRUCTURE SURVEY FORM	TION HISTORIC SITES INVENTORY NO. 0305-044
	HISTORIC NAME: LOCATION: 440 High Street	COMMON NAME: BLOCK/LOT 32/43
	MUNICIPALITY: City of Burlington USGS QUAD: Bristol OWNER/ADDRESS: Morris, Leo R. 317 Cliff Ave. Edgewater Park, Beverly, NJ (COUNTY: Burlington UTM REFERENCES: Zone/Easting/Northing 08010
AGE	DESCRIPTION	
HERITAGE	Construction Date: ca. 1800	Source of Date: Stylistic
11	Architect:	Builder:
JERS 2023	Style: Federal	Form/Plan Type: 3-bay side hall
NEW 92 -	Number of Stories: 2 1/2	
E OF NEW JERSEY (609) 292 - 2023	Foundation: Flemish bond brick	
0	Exterior Wall Fabric: Flemish bond brick	
0	Fenestration: 6/6 sash with paneled and lou	vered shutters
CTION	chimney	ornice, centered dormer and gable end
OTE EW J	Additional Architectural Description:	
TAL PR ITON, N	Five-step stoop with wrought i entry with recessed fanlight a	
KEN		
toni 04, T		
H177		
C E		
ENT O		
NEW JERSEY DEPARTMENT OF ENVIRONMENTAL PROTECTION, CN 404, TRENTON, NEW JERSEY		Map (Indicate North)
NEW JERSI		

SHING, BOUNDARY DESCRIPTION, A' RELATED STRUCTURES:	
	•
SURROUNDING ENVIRONMENT: Urban Suburban Scattered Buildings Open Space Woodland Residential Agricultural Village Industrial Downtown Commerical Highway Commercial Other	
••	
SIGNIFICANCE	
Houses like this can serve as restoration models for the district's standard 3-bay side-hall Federal type.	
ORIGINAL USE: residential PRESENT USE: office/residential	
PHYSICAL CONDITION: Excellent Good 🖾 Fair Poor REGISTER ELIGIBILITY: Yes Possible No Part of District 🍱	
THREATS TO SITE: Roads Development Zoning Deterioration No Threat Other D	
COMMENTS:	
X CONTRIBUTING CONTRIBUTING/CONDITIONAL NON-CONTRIBUTING	
REFERENCES:	
Robert P. Giter ACROITRION North Liter 1006	
RECORDED BY: Robert P. Guter, ACROIERION, DATE: March-July 1986 Morristown, NJ Robert Thompson, City of Burlington	
Burlington	

F-054 2	NEW JERSEY DEPARTMENT OF ENVIRONMENTAL I THE OFFICE OF NEW JERSEY HERITAGE INDIVIDUAL STRUCTURE SURVEY FORM	PROTECTION HISTORIC SITES INVENTORY NO. 0305-045
	HISTORIC NAME: LOCATION: 442 High Street	COMMON NAME: BLOCK/LOT 32/43A
	MUNICIPALITY: City of Burlington USGS QUAD: Bristol OWNER/ADDRESS:	COUNTY: Burlington UTM REFERENCES: Zone/Easting/Northing
	DESCRIPTION	
	Construction Date: ca. 1960	Source of Date: Stylistic
12	Architect:	Builder:
023	Style:	Form/Plan Type:
92 - 2(Number of Stories:	
(609) 292 - 2023	Foundation:	
2	Exterior Wall Fabric:	
08625	Fenestration:	
4	Roof/Chimneys:	
v JER	Additional Architectural Description:	
404, TRENTON, NEW JERSEY	One-story flat-roofed brick-	faced "taxpayer".
CN 40		
CN 404, T	EE	Map (Indicate North)

	FTION, AND RUI ATED S	· · · · · · · · · · · · · · · · · · ·			-
* .					r teleri
, · · ·	and 🔲 🛛 Residential	Suburban 🔲 🔲 Agricul Iighway Commer	tural 🗖	Buildings 🔲 Village 🗔 Other 🗔	
					1
SIGNIFICANCE:					
				•	
					j − tepr
				en Altantino de la composición de la compo Altantino de la composición de la compo	
		·.	•		
	xcellent 🗖 👘 Good 🖡	E Fair No S C Zoning [ESENT USE: Poor Part of Dis Deter	commercial trict trict	
Good sign	nage				
CONTRIBUTING	CONIRIBUTI	ING/CONDITIONA	L 1	NON-CONIRIBU	TING <u>X</u>
REFERENCES:					
				•	
Robert P RECORDED BY: Morristo Robert Th Citv of	. Guter, ACROITERION wn, NJ	DATE: N	March-July	1986	

	HISTORIC SITES INVENTORY NO. 0305–46
HISTORIC NAME: LOCATION: 446 High Street	COMMON NAME: Bell Telephone Building BLOCK/LOT 32/44
MUNICIPALITY: City of Burlington USGS QUAD: Bristol OWNER/ADDRESS: NJ Bell Telephone Co. Gen. 540 Broad St., Rm. 1005 Newark, NJ 07101	1005
DESCRIPTION	·
Construction Date:	Source of Date:
Architect:	Builder:
Style:	Form/Plan Type: large 5-bay
Number of Stories: 3	
Foundation: brick	
Exterior Wall Fabric: brick	
Fenestration: 6/9 metal sash	
Roof/Chimneys: flat with metal bal	ustrade over parapet
Additional Architectural Description:	
	Map (Indicate North)

Ļ

7

WEW JEAST FUST AN UMBALLAF ENVIRONMENTALE NO FEED AND

STAING, BOUNDARY DESCRIPTION, AND RELATED STRUCT	JRES:
· · · · · · · · · · · · · · · · · · ·	
SURROUNDING ENVIRONMENT: Urban 🖾 Suburba	
Open Space 🗆 Woodland 🗆 Residential 🗔 Industrial 🗆 Downtown Commerical 🖾 Highwa	Agricultural 🔲 Village 🗆 y Commercial 🗆 Other 🗔
SIGNIFICANCE:	
Site of the Thomas Rodman House,	the first home of
the Burlington Library Company.	
	· · · ·
ORIGINAL USE: office/equipment	PRESENT USE: office/equipment
PHYSICAL CONDITION: Excellent Good 🖾	Fair 🖸 Poor 🗆
	No Part of District Soning Deterioration
No Threat 🖾 Other 🗔	
COMMENTS:	
This building is noticeably out of s	cale with other downtown
structures.	
CONTRIBUTING CONTRIBUTING/COND	ITIONAL NON-CONTRIBUTING X
REFERENCES:	
•	
Robert P. Guter, ACROTERION RECORDED BY: Morristown, NJ	DATE: March-July 1986
Robert Thompson,	DATE: March-July 1986
City of Burlington	

- 054 2	NEW JERSEY DEPARTMENT OF ENVIRONMENTAL PROTEC THE OFFICE OF NEW JERSEY HERITAGE INDIVIDUAL STRUCTURE SURVEY FORM	CTION HISTORIC SITES INVENTORY NO. 0305-47
	HISTORIC NAME: LOCATION: 450 High Street	COMMON NAME: BLOCK/LOT 32/45
	MUNICIPALITY: City of Burlington USGS QUAD: Bristol OWNER/ADDRESS: Leiter, Richard M. 1 Maplewick Lane Willingboro, NJ 08046	COUNTY: Burlington UTM REFERENCES: Zone/Easting/Northing
:	DESCRIPTION	
	Construction Date:	Source of Date:
	Architect:	Builder:
023	Style: Federal	Form/Plan Type: 3-bay side hall
92 - 2	Number of Stories: 2 1/2	
(609) 292 · 2023	Foundation: brick	
5 (6	Exterior Wall Fabric: synthetic siding	Take Grand and Alas
08625	Fenestration: 1/1 metal replacement sash firs	
RSEY	Roof/Chimneys: gabled roof with two interior	brick chimneys and gabled dormer with 1/1 sash.
EW JE	Additional Architectural Description:	
, TRENTON, NEW JERSEY	three light transom over	supporting entablature above door. Narrow porch with stablature and pediment above.
CN 404		and general states and the second states and the se
		Map (Indicate North)

Open Space 🗆 Woodland 🗆 Residential 🗆	ban Scattered Buildings Agricultural Village ay Commercial Other Other
SIGNIFICANCE:	
	•
	$\mathbf{r}_{\mathbf{r}} = \mathbf{r}_{\mathbf{r}} + $
ORIGINAL USE: residential PHYSICAL CONDITION: Excellent Good REGISTER ELIGIBILITY: Yes Possible THREATS TO SITE: Roads Development No Threat Other COMMENTS:	PRESENT USE: office Fair Poor No Part of District A Zoning Deterioration C
with a modest investment this building to the streetscape.	g could be a strong contributor
CONTRIBUTING CONTRIBUTING/CONT	DITIONAL X NON-CONTRIBUTING
REFERENCES:	
	••
RECORDED BY: Morristown, NJ Robert Thompson, City of Burlin	DATE: March-July 1986 Ngton

teres (

THE-OFFICE OF NEW JERSEY HERITAGE INDIVIDUAL STRUCTURE SURVEY FORM	HISTORIC SITES INVENTORY NO. 0305-48
HISTORIC NAME: LOCATION: 452 High Street	COMMON NAME: BLOCK/LOT 32/46
MUNICIPALITY: City of Burlington USGS QUAD: Bristol OWNER/ADDRESS: Lakimfra, Inc. 35 Pineview Rd. W. Nyack, NY 10994	COUNTY: Burlington UTM REFERENCES: Zone/Easting/Northing
DESCRIPTION	
Construction Date:	Source of Date:
Architect:	Builder:
Style: Federal	Form/Plan Type: 3-bay side hall
Number of Stories: 2 1/2	
Foundation: brick covered with stucco	
Exterior Wall Fabric: synthetic siding	
Fenestration: 6/6 wood sash	
large shed dormer with p	brick chimney, molded wood cornice and aired 6/1 sash.
Additional Architectural Description: Projecting porch addition into three sections with o	aired 6/1 sash. with textured brick bulkhead divided ne over one sash and small twelve window. Recessed door with three
Additional Architectural Description: Projecting porch addition into three sections with o light transoms above each	with textured brick bulkhead divided ne over one sash and small twelve
Additional Architectural Description: Projecting porch addition into three sections with o light transoms above each	with textured brick bulkhead divided ne over one sash and small twelve

4.7 me

Open Space 🗆 🛛 Woodland 🗔 Residential 🗔 Ag	Scattered Buildings pricultural Village mmercial Other
Open Space 🗆 Woodland 🗆 Residential 🗖 Ag	☐ Scattered Buildings □ gricultural □ Village □
Open Space 🗆 Woodland 🗆 Residential 🗖 Ag	ricultural 🔲 Village 🗔
Open Space 🗆 Woodland 🗆 Residential 🗖 Ag	ricultural 🔲 Village 🗔
	• · · · · · · · · · · · · · · · · · · ·
SIGNIFICANCE:	en de la composition de la composition La composition de la c
	the second state of the second state of a
	en einen im en einen er eine en einen en einen en einen en einen einen einen einen e
	e en el com é Processiones estatserado
	antel e sub francisco apendido en
	(i) A set of a set
	a the same and an against the second
· · · ·	en al construction de la
REGISTER ELIGIBILITY: Yes Possible No THREATS TO SITE: Roads Development Zon No Threat Other Interval	PRESENT USE: residential Poor Part of District hing Deterioration
COMMENTS:	
CONTRIBUTING CONTRIBUTING/CONDITION	NAL X NON-CONTRIBUTING
REFERENCES:	
	a Antonio de Carlos de C
Robert P. Guter, ACROIERION	TE: March-July 1986

THE OFFICE OF NEW JERSEY HERITAGE INDIVIDUAL STRUCTURE SURVEY FORM	HISTORIC SITES INVENTORY NO. 0305-049
HISTORIC NAME: LOCATION: 454 High Street	COMMON NAME: BLOCK/LOT 32/47
MUNICIPALITY: City of Burlington USGS QUAD: Bristol OWNER/ADDRESS:	COUNTY: Burlington UTM REFERENCES: Zone/Easting/Northing
DESCRIPTION	
Construction Date: late 19th century	Source of Date:
Architect:	Builder:
Style: Italianate	Form/Plan Type: 4-bay
Number of Stories: 2	▼ ▲
Foundation: stone (obscured)	
Exterior Wall Fabric: stucco, ashlar block	pattern
Fenestration: reduced 1/1; stone sills wi	the unequeted lists above evicinal exercise
Molded wood. Roof/Chimneys: gable with slight pitch	
Molded wood.	
Molded wood. Roof/Chimneys: gable with slight pitch Additional Architectural Description: Recessed entryway infilled a Sandstone porch in deteriora	
Molded wood. Roof/Chimneys: gable with slight pitch Additional Architectural Description: Recessed entryway infilled a Sandstone porch in deteriora decorative iron covers. Car	and modillioned eaves at second floor. Oculi window in gable end. ated condition. Basement windows have
Molded wood. Roof/Chimneys: gable with slight pitch Additional Architectural Description: Recessed entryway infilled a Sandstone porch in deteriora decorative iron covers. Car	and modillioned eaves at second floor. Oculi window in gable end. ated condition. Basement windows have
Molded wood. Roof/Chimneys: gable with slight pitch Additional Architectural Description: Recessed entryway infilled a Sandstone porch in deteriora decorative iron covers. Car	and modillioned eaves at second floor. Oculi window in gable end. ated condition. Basement windows have
Molded wood. Roof/Chimneys: gable with slight pitch Additional Architectural Description: Recessed entryway infilled a Sandstone porch in deteriora decorative iron covers. Car fancy iron work.	and modillioned eaves at second floor. Oculi window in gable end. ated condition. Basement windows have nopies over first floor side windows have
Molded wood. Roof/Chimneys: gable with slight pitch Additional Architectural Description: Recessed entryway infilled a Sandstone porch in deteriora decorative iron covers. Car	and modillioned eaves at second floor. Oculi window in gable end. ated condition. Basement windows have
Molded wood. Roof/Chimneys: gable with slight pitch Additional Architectural Description: Recessed entryway infilled a Sandstone porch in deteriora decorative iron covers. Car fancy iron work.	and modillioned eaves at second floor. Oculi window in gable end. ated condition. Basement windows have nopies over first floor side windows have

.

STITES, BUCHDART DESCRIPTION, AND RECORD STREET UN	E3.
	-
SURROUNDING ENVIRONMENT: Urban 🖾 Suburban	Scattered Buildings
Open Space 🛛 Woodland 🗆 Residential 🗔	Agricultural 🔲 Village 🗆
Industrial Downtown Commerical 🖾 Highway (Commercial Other
SIGNIFICANCE:	
This structure has been sadly	mistreated. Its
neighbor at 500 High Street f	Eurnishes a good example
of what this building can be.	
-	
ORIGINAL USE: residential	PRESENT USE: office/residential
PHYSICAL CONDITION: Excellent 🗆 Good 🗆 Fa	air 🖾 Poor 🗖
	o Part of District Coning Deterioration
No Threat 🖾 Other 🗔	
COMMENTS: This building's location at the threshold	l of the district is
an unfortunate circumstance	
CONTRIBUTING CONTRIBUTING/CON	DITIONAL X NON-CONTRIBUTING
REFERENCES:	
Robert P. Cutor ACONTEDION	
Robert P. Guter, ACROTERION RECORDED BY: Morristown, NJ	DATE: March-July 1986
Robert Thompson City of Burlington	
or of but ington	

≂-054 32	NEW JERSEY DEPARTMENT OF ENVIRONMENTAL PROTECT THE OFFICE OF NEW JERSEY HERITAGE INDIVIDUAL STRUCTURE SURVEY FORM	HISTORIC SITES INVENTORY NO. 0305-050	
NEW JERSEY HERITAGE 92.2023	HISTORIC NAME: LOCATION: 467 High Street	COMMON NAME: BLOCK/LOT 137/50	
	MUNICIPALITY: City of Burlington USGS QUAD: Bristol OWNER/ADDRESS: Taraschi, Arlene I. 615 Chester Ave. Moorestown, NJ 08057	COUNTY: Burlington UTM REFERENCES: Zone/Easting/Northing	
	DESCRIPTION		
	Construction Date: ca. 1915	Source of Date: Stylistic	
	Architect:	Builder:	
	Style: American Foursquare	Form/Plan Type: semi-cubical	
	Number of Stories: 2 1/2		
0F 09) 2	Foundation: brick		
OFFIC 08625	Exterior Wall Fabric: brick		
	Fenestration: paired sash with multipanes over single lights		
	Roof/Chimneys: hip with modillion cornice and hip dormers; 1 interior brick chimney		
DTECT EW JER	Additional Architectural Description:		
IMENTAL PROTECTION, FRENTON, NEW JERSEY	Porch with dentate cornice and Do enclosed. Brick corbeling create corners.	oric columns has been es quasi-quoins at the	
11RUN 404,			
ENVI CN 4			
ENT OF ENVIRON CN 404, 1			
		Map (Indicate North)	

-``

7

÷

t

Sľ	TING, BOUNDARY DESCRIPTION, AND RELATED STRUCTURES:
· · · · · ·	
	JRROUNDING ENVIRONMENT: Urban 🖾 Suburban 🗔 Scattered Buildings 🗔
Oj	pen Space Woodland Residential Agricultural Village dustrial Downtown Commerical II Highway Commercial Other
SI	GNIFICANCE:
	The handsome hybridized Colonial Revival details
	of this house make it a better than average example of the Foursquare type.
	chample of the roursquare type.
	RIGINAL USE: residential PRESENT USE: office/residential
PF	IYSICAL CONDITION: Excellent 🗆 Good 🖄 Fair 🗆 Poor 🗖
	EGISTER ELIGIBILITY: Yes Possible No Part of District 🖾 HREATS TO SITE: Roads Development Zoning Deterioration D
C	No Threat 🖾 Other 🗔
ζ	
	CONTRIBUTING X CONTRIBUTING/CONDITIONAL NON-CONTRIBUTING
R	EFERENCES:
10	
	ECORDED BY, RObert P. Giter ACROTERION DATE March Tale 1000
ĸ	ECORDED BY: Robert P. Guter, ACROTERION, DATE: March-July 1986 Morristown, NJ Robert Thompson,
	City of Burlington

)PF-054 7/82	NEW JERSEY DEPARTMENT OF ENVIRONMENTAL PROTECTION THE OFFICE OF NEW JERSEY HERITAGE			
HERITAGE	INDIVIDUAL STRUCTURE SURVEY FORM	HISTORIC SITES INVENTORY NO. 0305–051		
	HISTORIC NAME: LOCATION: 465 High Street	COMMON NAME: BLOCK/LOT 137/51		
	MUNICIPALITY: City of Burlington USGS QUAD: Bristol OWNER/ADDRESS: Woody, Etux William R. same	COUNTY: Burlington UTM REFERENCES: Zone/Easting/Northing		
	DESCRIPTION Construction Date: ca. 1915	Source of Date: Stylistic		
HER		Builder:		
JERSEY 023	Architect:			
	Style: American Foursquare	Form/Plan Type: semi-cubical		
NEW 92 - 7	Number of Stories: 2			
CE OF NEW (609) 292 -	Foundation: stucco			
	Exterior Wall Fabric: stucco			
0FFI 08625	Fenestration: 4/4 sash			
	Roof/Chimneys: deeply projecting hip with hip dormers and 1 interior stuccoed chimney			
STECT SW JER	Additional Architectural Description:			
TMENT OF ENVIRONMENTAL PROTECTION, CN 404, TRENTON, NEW JERSEY	Porch with elliptically arched openin modern double doors have been added.	gs has been enclosed and		
		Map (Indicate North)		
JERSEY DEPAR		Map (Indicate (vortin)		

SURROUNDING ENVIRONMENT: Urban 🔀 Suburban 🗆 Scattered Buildings 🗔 Open Space 🗔 Woodland 🗔 Residential 🗔 Agricultural 🗔 Village 🗔
Industrial Downtown Commerical 🖪 Highway Commercial D Other D
SIGNIFICANCE:
Typical of the period and the style, this house lacks the careful detailing of its neighbor.
ORIGINAL USE: residential PRESENT USE: commercial PHYSICAL CONDITION: Excellent Good Fair Poor REGISTER ELIGIBILITY: Yes Possible No Part of District THREATS TO SITE: Roads Development Zoning Deterioration No Threat Of Other C
COMMENTS: comparision with its Foursquare neighbor shows the damage caused by insensitive alterations.
Y CONTRIBUTING X CONTRIBUTING/CONDITIONAL NON-CONTRIBUTING
REFERENCES:
RECORDED BY: Robert P. Guter, ACROTERION DATE: March-July 1986 Morristown, NJ Robert Thompson City of Burlington

`F-054 '82	NEW JERSEY DEPARTMENT OF ENVIRONMENTAL PROTEC THE OFFICE OF NEW JERSEY HERITAGE INDIVIDUAL STRUCTURE SURVEY FORM	TION HISTORIC SITES INVENTORY NO. 0305-052			
=	HISTORIC NAME: LOCATION: 463 High Street	COMMON NAME: BLOCK/LOT 137/52			
_	MUNICIPALITY: City of Burlington USGS QUAD: Bristol OWNER/ADDRESS: Horwitz Etux, Jack same	COUNTY: Burlington UTM REFERENCES: Zone/Easting/Northing			
LAUE	DESCRIPTION				
HERL'	Construction Date: last quarter 19th c.	Source of Date: Stylistic			
EY P	Architect:	Builder:			
JERS 023	Style: vernacular	Form/Plan Type: Probably once a three-bay side-hall type			
NEW 92 - 2	Number of Stories: 2 1/2	Side-tail type			
UF 09)2	Foundation: cement				
UFFICE UF NEW JERSEY HERITAGE 8625 (609)292-2023	Exterior Wall Fabric: synthetic siding				
UFF1 08625	Fenestration: multipane-over-one sash				
'ION, RSEY	Roof/Chimneys: cross gable with 1 interior brick chimney				
TECT W JEI	Additional Architectural Description:				
4T OF ENVIRONMENTAL PROTECTION, CN 404, TRENTON, NEW JERSEY	Porch enclosed and stock Colonial Revival entry added.				
		Map (Indicate North)			

<u></u>				····	Canada and Duild	:
	SURROUNDING E Open Space 🗔	Woodland	ban 🗷 Subur Residential 🗔	rban 🛄 Agricultu	Scattered Build	age
		Downtown Comme		vay Commerc		
,	SIGNIFICANCE					
			·			
	ORIGINAL USE:	residential			ENT USE: off	ice
	PHYSICAL CONDI REGISTER ELIGIE		Good 🖾 Possible 🖄	Fair 🗖 No 🗖	Poor Part of District	
	THREATS TO SITE		Development 🗆	Zoning [
		No Threat	Other 🖾			
	COMMENTS:					
ΞY	CONTR	IBUTING	CONTRIBUTING/C		Y NON-	CONTREPENC
· · · · · ·						
	REFERENCES:					
	RECORDED BY:	Robert P. Guter Morristown, NJ		DAIT	March Teller	1096
	RECORDED BI:	Robert Thompson	•	DATE	March-July 1	LYOD
		T-on	2			

SITING, BOUNDARY DESCRIPTION, AND RELATED STRUCTURES:

City of Burlington

054 ^2	NEW JERSEY DEPARTMENT OF ENVIRONMENTAL PROTECT THE OFFICE OF NEW JERSEY HERITAGE INDIVIDUAL STRUCTURE SURVEY FORM	HISTORIC SITES INVENTORY NO. 0305-053	
	HISTORIC NAME: Captain James Lawrence House LOCATION: 459 High Street	BLOCK/LOT 137/53	
	MUNICIPALITY: Burlington USGS QUAD: Bristol OWNER/ADDRESS: Department of Environmental Pr John Fitch Plaza Trenton, NJ 08625	COUNTY: Burlington UTM REFERENCES: rotection Zone/Easting/Northing	
	DESCRIPTION		
ort type	Construction Date: mid 18th c. and ca. 1844	Historical Society records	
	Architect:	Builder:	
ОЕЕТЦЕ ОЕ ЛЕМ ЈЕЛОЦТ 08625 (609) 292 · 2023	Style: Federal	Form/Plan Type: 4-bay side hall, double pile	
292	Number of Stories: 2		
. (609)	Foundation: stucco over stone		
: E TL	Exterior Wall Fabric: Stucco		
	Fenestration: 6/6 sash		
ERSEY	Roof/Chinneys: wood shingle gable w/ 1 interior brick chimney and molded wooden cornice		
	Additional Architectural Description:		
AENT OF ENVIRONMENTAL PROTECTION, CN 404, TRENTON, NEW JERSEY	National Register of Hi	storic Places	
4VIKUNM N 404, TF			
₹₩		Map (Indicate North)	
		Map (Indicate North)	
and the second s			
المعدر المالك			

SITING, BOUNDARY DESCRIPTION, AND RELATED STRUCTURES:

SURROUNDING ENVIRONMENT: Urban 🖾 Suburban 🗆 Scattered Buildings 🗆
Open Space 🔲 Woodland 🗌 Residential 🖾 Agricultural 🗌 Village 🗌
Industrial 🗔 🛛 Downtown Commerical 🖾 Highway Commercial 🗔 👘 Other 🗔
SIGNIFICANCE:
The home of John Lawrence, a distinguished Burlingtonian.
Lawrence was Mayor of the City in 1769 after having served in
the State Assembly. He was also a member of the Provincial Council from 1771-1775. His reputation and career were severly damaged
during the Revolution because of his suspected Tory loyalty.
Captain James Lawrence of Naval fame ('Don't Give Up the Ship'') was born in this house on October 1, 1781.
Ship / was torn in this house on occober 1, 1701.
ORIGINAL USE: residential PRESENT USE: museum
PHYSICAL CONDITION: Excellent 🖾 Good 🗆 Fair 🗔 Poor 🗔
REGISTER ELIGIBILITY: Yes Possible No Part of District
THREATS TO SITE: Roads Development Zoning Deterioration No Threat Other C
COMMENTS:
One of the City's Premier Associative sites.
KEY X CONTRIBUTING CONTRIBUTING/CONDITIONAL NON-CONTRIBUTING
REFERENCES:
RECORDED BY: Robert P. Guter, ACPOTERION DATE: March-July 1980 Morristown, NJ
Robert Thompson, City of Burlington

. PF-054 782	NEW JERSEY DEPARTMENT OF ENVIRONMENTAL PROTECT THE OFFICE OF NEW JERSEY HERITAGE INDIVIDUAL STRUCTURE SURVEY FORM	TION HISTORIC SITES INVENTORY NO. 0305 -054		
	HISTORIC NAME: James Fenimore Cooper House LOCATION: 457 High Street	COMMON NAME: BLOCK/LOT 137/54		
	MUNICIPALITY: City of Burlington USGS QUAD: Bristol OWNER/ADDRESS: Burlington County Historical S High Street Burlington, NI 08016	COUNTY: Burlington UTM REFERENCES: Society Zone/Easting/Northing		
AGE	DESCRIPTION			
HERITAGE	Construction Date: ca. 1780	Source of Date: Burlington County Historical Society records		
H	Architect:	Builder:		
W JERSEY • 2023	Style: Georgian	Form/Plan Type: 3-bay side hall		
NEW 92 - 2	Number of Stories: 2			
0F 09) 2	Foundation: stucco			
0 1	Exterior Wall Fabric: stucco			
0	Fenestration: 9/9 sash with paneled and louvered shutters			
ION, SEY	Roof/Chimneys: wood shingle gable with boxed gutter, heavily molded modillion			
TECT W JEI	cornice and one interior brick end chimney Additional Architectural Description:			
AENT OF ENVIRONMENTAL PROTECTION, CN 404, TRENTON, NEW JERSEY	Four-step stoop leads to entry with molded and pilastered architrave and rectangular transom above paneled door. Holded watertable and belt course articulate the facade. National Register of Historic Places			
MEN		Map (Indicate North)		

en la compañía

SURROUNDING ENVIRONMENT: Urban 🛛 Suburban 🗆 Scattered Buildings 🗆 Open Space 🗆 Woodland 🗔 Residential 🗔 Agricultural 🗔 Village 🗔 Industrial 🗔 Downtown Commerical 🖾 Highway Commercial 🗔 Other 🗔
SIGNIFICANCE:
Famous American author James Fenimore Cooper born here on September 15, 1789.
Together with its two neighbors, this house is one of the finest of the districts mid-18th century houses.
ORIGINAL USE: residential PRESENT USE: museum PHYSICAL CONDITION: Excellent I Good Fair Poor REGISTER ELIGIBILITY: Yes Possible No Part of District I THREATS TO SITE: Roads Development Zoning Deterioration I No Threat Other I COMMENTS:
One of the City's Premier Associative sites, it also exhibits quality architectural style. Interior restoration 1982.
Y X CONTRIBUTING CONTRIBUTING/CONDITIONAL NON-CONTRIBUTING
REFERENCES:
Robert P. Guter, ACROIERION
RECORDED BY: Morristown, NJ DATE: March-July 1986 Robert Thompson
City of Burlington

54	NEW JERSEY DEPARTMENT OF ENVIRONMENTAL PROTECT THE OFFICE OF NEW JERSEY HERITAGE INDIVIDUAL STRUCTURE SURVEY FORM	HISTORIC SITES INVENTORY NO. 0305-055		
	HISTORIC NAME: How House LOCATION: 453 High Street	COMMON NAME: BLOCK/LOT 137/55		
	MUNICIPALITY: City of Burlington USGS QUAD: Bristol OWNER/ADDRESS: Burlington County Historical High Street Burlington, NJ 08016	COUNTY: Burlington UTM REFERENCES: Society Zone/Easting/Northing		
t	DESCRIPTION			
	Construction Date: ca. 1705, addition ca. 1725 restored 1969 by Architect: Edwin Brumbaugh	Source of Date: Burlington County Historical Society records Builder:		
~	Style: Georgian	Form/Plan Type: 4-bay double-pile		
r7n7 -	•	Tominian Type. 4 day adabte pric		
- 767 (600)	Number of Stories: 2 1/2			
(600	Foundation: Rubblestone			
1	Exterior Wall Fabric: Flemish checker brick			
C700N	Fenestration: 9/9 sash, some with paneled shutt	ters		
130	Roof/Chimneys: wood shingle gable with coved cornice, gabled dormers and interior			
1.3 r M 3	brick chimneys Additional Architectural Description:			
	Pertroof unities the irregular pattern of the facade.	3-bay / 1-bay fenestration		
404, 1NE	National Register of Historic H	Places.		
5				
		Map (Indicate North)		

CN 404, TRENTON, NEW JERSEY U8625 (609) 292 - 2023

- |

.

SITING, BOUNDARY DESCRIPTION, AND RELATED STRUCTURES:
SURROUNDING ENVIRONMENT: Urban 🖾 Suburban 🗆 Scattered Buildings 🗔
Open Space 🗆 Woodland 🗆 Residential 🗆 Agricultural 🗖 Village 🗖
Industrial 🗇 🛛 Downtown Commerical 🖾 🛛 Highway Commercial 🗔 🦳 Other 🗔
SIGNIFICANCE:
Occupied by Samuel How, Jr. (1782 – 1796), Judge of the Court of Common Pleas of Burlington County.
The pent-roof Delaware Valley vernacular is beautifully illustrated in this house, which is part of the evolution
from the Georgian to Federal masonry dwelling type in the
district.
ORIGINAL USE: residential PRESENT USE: museum
PHYSICAL CONDITION: Excellent 🖾 Good 🗆 Fair 🗖 Poor 🗖
REGISTER ELIGIBILITY: Yes Possible No Part of District 🖾 THREATS TO SITE: Roads Development Zoning Deterioration 🗆
No Threat \square Other \square
COMMENTS:
KEY X CONTRIBUTING CONTRIBUTING/CONDITIONAL NON-CONTRIBUTING
, ,
REFERENCES:
Pobort P. Cutor ACDOURDION
Robert P. Guter, ACROTERION RECOPDED BY: Morristown, NJ DATE: March-July 1986
Robert Thompson, City of Burlington

52 52	NEW JERSEY DEPARTMENT OF ENVIRONMENTAL PROTECT THE OFFICE OF NEW JERSEY HERITAGE INDIVIDUAL STRUCTURE SURVEY FORM	TION HISTORIC SITES INVENTORY NO. 0305–056
-	HISTORIC NAME: LOCATION: 451 High Street	COMMON NAME: M.A.P. Building BLOCK/LOT 137/56
	MUNICIPALITY: City of Burlington USGS QUAD: Bristol OWNER/ADDRESS:	COUNTY: Burlington UTM REFERENCES: Zone/Easting/Northing
	DESCRIPTION	
	Construction Date:	Source of Date:
	Architect:	Builder:
023	Style:	Form/Plan Type: 3-bay side-hall, double pile
08625 (609) 292 - 2023	Number of Stories: 3	
09) 2	Foundation: stucco	
5 (6	Exterior Wall Fabric: brick and stucco	
0862	Fenestration: 2'2 sash: 2/1 sash first floor	
tsey	Roof/Chimneys: shallow pitch gable with modill	ion cornice
M JEI	Additional Architectural Description:	
CN 404, TRENTON, NEW JERSEY	Dentate pent roof projects b	eyond end of facade.
		Map (Indicate North)

SITING, BOUNDARY DESCRIPTION, AND RELATED STRUCTURES:	
SURROUNDING ENVIRONMENT: Urban 🖾 Suburban 🗔 Scatt	ered Buildings 🗖
Open Space Woodland Residential Agricultural Industrial Downtown Commerical M Highway Commercial	🗋 Village 🗖
SIGNIFICANCE:	· · ·
•	
	USE: office
PHYSICAL CONDITION: Excellent Good Fair Poor REGISTER ELIGIBILITY: Yes Possible No Part	
THREATS TO SITE: Roads Development Zoning	
No Threat 🖄 Other 🗆 COMMENTS: restoration feasible with modest investment	
CONTRIBUTING X CONTRIBUTING/CONDITIONAL	NON-CONIRIBUTING
REFERENCES:	
RECORDED BY: Robert P. Guter, ACROTERION DATE: March-	July 1986
Robert Thompson, City of Burlington	•
·	

r

•.

=-054 :2	NEW JERSEY DEPARTMENT OF ENVIRONMENTAL PROTECT THE OFFICE OF NEW JERSEY HERITAGE INDIVIDUAL STRUCTURE SURVEY FORM	TION HISTORIC SITES INVENTORY NO. 0305-57	
	HISTORIC NAME: Cutter Mansion LOCATION: 449 High Street •	COMMON NAME: Hogan's BLOCK/LOT 137/57	
	MUNICIPALITY: City of Burlington USGS QUAD: Bristol OWNER/ADDRESS: Joseph Hogan same	COUNTY: Burlington UTM REFERENCES: Zone/Easting/Northing	
	DESCRIPTION		
OUT THEIR	Construction Date: 1914	Source of Date: Interview: Joseph Hogan, September, 1986	
	Architect: Henry Armitt Brown	Builder:	
лекина 1023	Style: Eclectic, Craftsman influenced	Form/Plan Type: 3-bay side hall	
е ог идм JE1 (609) 292 - 2023	Number of Stories: 2 1/2		
09) 29	Foundation: stucco		
5 (6	Exterior Wall Fabric: stucco		
UEFIUE 08625 (6	Fenestration: 1/1 sash		
W JERSEY	Roof/Chimneys: Pan tile gable with off-center front gable and one interior stucco chimney		
	Additional Architectural Description:		
TRENTON, NEW JERSEY	Porch carried on heavy posts with bri Glazed tiles decorate second story fa	ck inserts and latticed roof ends. acade.	
NT UP ENVIRU			
INTIM			
		Map (Indicate North)	

JINULIUKES: يه هوه الدي ي and all end of the •• . . ••.. SURROUNDING ENVIRONMENT: Urban Suburban 🗖 Scattered Buildings Woodland 🗆 Residential 🗆 Agricultural 🗔 Village 🗖 Open Space 🗖 Downtown Commerical 🖾 Other 🗔 Industrial 🗖 Highway Commercial 🗔 SIGNIFICANCE: This is a late example of the High Street tradition of residential construction to accomodate the well-to-do. Frank Cutter was a wealthy City businessman in the years prior to Prohibition. PRESENT USE: office/residential residential ORIGINAL USE: Fair 🗖 Excellent 🖾 Good Poor 🗖 PHYSICAL CONDITION: Part of District Yes 🔲 Possible \Box No 🗖 **REGISTER ELIGIBILITY:** Roads Development Zoning \Box Deterioration \Box THREATS TO SITE: No Threat 🖾 Other 🗔 COMMENTS: anta the second second second CONTRIBUTING X CONTRIBUTING/CONDITIONAL NON-CONTRIBUTING KEY **REFERENCES:** Robert P. Guter, ACROTERION, Morristown, NJ **RECORDED BY:** DATE: March-July 1986 Robert Thompson City of Burlington

;54 	NEW JERSEY DEPARTMENT OF ENVIRONMENTAL PROTECT THE OFFICE OF NEW JERSEY HERITAGE INDIVIDUAL STRUCTURE SURVEY FORM	TION HISTORIC SITES INVENTORY NO. 0305–58		
	HISTORIC NAME: Grellet House/PSE&G Building LOCATION: 437 High Street	COMMON NAME: BLOCK/LOT 137/59		
	MUNICIPALITY: City of Burlington USGS QUAD: Bristol OWNER/ADDRESS: Tetrad II same	COUNTY: Burlington UTM REFERENCES: Zone/Easting/Northing		
	DESCRIPTION			
	Construction Date: ca. 1937 with remnants of late 19th century structure	Source of Date: Architects plans in BCBD Survey		
		Builder: George H. Evans and Co.		
5723	Style:	Form/Plan Type:		
· 8	Number of Stories: 2			
767 (600)	Foundation:			
Į.	Exterior Wall Fabric: brick			
C2000	Fenestration:			
I KENTON, NEW JEKSET	Roof/Chimneys:			
ar va	Additional Architectural Description:			
IN, INI	Two-story flat-roofed brick office building.			
EN LU				
4 404,				
CF				
		Map (Indicate North)		
-		map (malcate Norm)		
		······································		
		The second s		
2				

SITING, BOUNDARY DESCRIPTION, AND RELATED STRUC	CTURES:
	•
	rban Scattered Buildings
ertererterer en	Agricultural 🗆 Village 🗆 way Commercial 🗆 Other 🗆
· · · ·	1997 - 1997 - 1997 - 1997 - 1997 - 1997 - 1997 - 1997 - 1997 - 1997 - 1997 - 1997 - 1997 - 1997 - 1997 - 1997 -
SIGNIFICANCE:	•
	ta an waite
The north wall of this building is	the only surviving
exterior feature of the Stephen Gre from the late 18th century.	errer mouse and dates is a the is a contraction of
from the fact four century.	
	•
.	the state of the s
	esse engen (ζη egententen sol, μ), an an estadoù g
ORIGINAL USE: residential	PRESENT USE: Office
PHYSICAL CONDITION: Excellent 🗆 Good 🖬	Fair 🗖 🛛 Poor 🗖
REGISTER ELIGIBILITY: Yes Development Threats to site: Roads Development	No Part of District Coning Deterioration
No Threat 🖾 Other 🗆	
COMMENTS:	
CONTRIBUTING X CONTRIBUTING/CO	ONDITIONAL NON-CONTRIBUTING
REFERENCES:	
Burlington CBD Survey	
Debert D. Cuter ACDATEDIAN	
Robert P. Guter, ACROTERION, RECORDED BY: Morristown, NJ	DATE: March-July 1986
Robert Thompson.	DATE:
City of Boult	-
City of Burlington	

921256 - 2		
2 PF-054 782	NEW JERSEY DEPARTMENT OF ENVIRONMENTAL PROTEC THE OFFICE OF NEW JERSEY HERITAGE INDIVIDUAL STRUCTURE SURVEY FORM	TION HISTORIC SITES INVENTORY NO. 0305–59
	HISTORIC NAME: Post Office LOCATION: 435 High Street	COMMON NAME: BLOCK/LOT 137/60A
	MUNICIPALITY: Burlington USGS QUAD: Bristol OWNER/ADDRESS: General Services Administrat same	COUNTY: Burlington UTM REFERENCES: ion Zone/Easting/Northing
AGE	DESCRIPTION	•
HERITAGE	Construction Date: ca. 1970	Source of Date: Stylistic
ХЕ	Architect:	Builder:
JERSE 023	Style:	Form/Plan Type:
ЕW 2 - 2	Number of Stories: 1	
E OF NEW JERSEY (609) 292 - 2023	Foundation:	
ICE (6	Exterior Wall Fabric: brick	
OFFICE OF 08625 (609) 2	Fenestration:	
ON, SEY	Roof/Chimneys:	
JER	Additional Architectural Description:	
IENT OF ENVIRONMENTAL PROTECTION, CN 404, TRENTON, NEW JERSEY	One-story flat-roofed neo post office.	D-International style
JEN		Man (Indicate North)
- L		Map (Indicate North) SEE CONTINUATION SHEET
	Indente	


SITING, BOUNDARY DESCRIPTION, AND RELATE: TRUC	TURES
A statue of Mercury in cast iron and side walk in front of the building (s	dated 1881, is in the see continuation sheet).
SURROUNDING ENVIRONMENT: Urban 🗷 Subur Open Space 🗆 Woodland 🗆 Residential 🗔 Industrial 🗔 Downtown Commerical 🖾 Highw	rban Scattered Buildings Agricultural Village vay Commercial Other Other
SIGNIFICANCE:	
·	
	-
ORIGINAL USE: post office PHYSICAL CONDITION: Excellent Good X REGISTER ELIGIBILITY: Yes Possible THREATS TO SITE: Roads Development No Threat X Other T	PRESENT USE: post office Fair Poor No Part of District Zoning Deterioration
COMMENTS:	
The Federal Government should be able to do b	etter than this.
CONTRIBUTING CONTRIBUTING/CON	DITIONAL NON-CONTRIBUTING
REFERENCES:	
Robert P. Guter, ACROTERION,	
RECORDED BY: Morristown, NJ Robert Thompson,	DATE: March-July 1986
City of Burlington	
_	

United States Department of the Interior National Park Service CONTRACTOR **National Register of Historic Places** necel vod **Inventory**—Nomination Form date entered Individual Structure Continuation sheet Survey Form Item number 0305-59 Page

NPS Form 10-900-a (3-82) OMB No. 1024-0018 Exp. 10-31-84

054 2	NEW JERSEY DEPARTMENT OF ENVIRONMENTAL PROTECT THE OFFICE OF NEW JERSEY HERITAGE INDIVIDUAL STRUCTURE SURVEY FORM	HISTORIC SITES INVENTORY NO. 0305-060
	HISTORIC NAME: Bloomfield/Birch Mansion LOCATION: 415 High Street	COMMON NAME: BLOCK/LOT 137/60
	MUNICIPALITY: City of Burlington USGS QUAD: Bristol OWNER/ADDRESS: Louis Smith 117 E. Maple Ave, Moorestown, NJ 08057	COUNTY: Burlington UTM REFERENCES: Zone/Easting/Northing
	DESCRIPTION	
* * 14 17 1	Construction Date: 3rd quarter 18th c. Second Empire alterations 1876	Source of Date: The Burlington Story Vol. 7 No. 4 pg 5
4	Architect:	Builder:
- 2023	Style: Second Empire	Form/Plan Type: 5-bay center hall
2 - 1	Number of Stories: 3	
ан ор ини (609) 292 -	Foundation:	
	Exterior Wall Fabric: stucco with ashlar pattern	
08625 (Fenestration: 1/1 sash	
SEY	Roof/Chimneys: Concave mansard with patterned	slates, iron creating and elaborated dormers
NEW JERSEY		
	Additional Architectural Description:	
N. Z	Such features as high basement, belt of balcony above entrance and panelled do	
ENTON,	simple facade.	
404, TR		
I UP ENVIRUNM		
CN		
·.		「「「精神」では、「自己」を発展していた。
MEN		
		Map (Indicate North)
		e de la companya de l
$1 \setminus$		
a l		SEE CONTINUATION SHEET
7		

SURROUNDING ENVIRONMENT: Urban IX Suburban I Scattered Buildings I Open Space Woodland I Residential Agricultural Village Industrial Downtown Commercial IX Highway Commercial Other SIGNIFICANCE: This building was the home of Joseph Bloomfield. He was a Captain in the American Revolution, Chief Justice of the New Jersey Vice Admiralty Court, and Mayor of the City from 1796 to 1800. From 1800 until 1812, he served as Governor of New Jersey and during the War of 1812 he was commissioned as a brigadier general. Second Empire features were added by James H. Birch after 1876 fire. (see continuation photo) Birch was an international merchant and local entertainment mogul. The Birch Opera House stood on the site of the current post office. This is the best example of the Second Empire style in the district. Although it lacks the plasticity and ornamental interest of more high-style examples, its well preserved roof, with cresting, curbing
This building was the home of Joseph Bloomfield. He was a Captain in the American Revolution, Chief Justice of the New Jersey Vice Admiralty Court, and Mayor of the City from 1796 to 1800. From 1800 until 1812, he served as Governor of New Jersey and during the War of 1812 he was commissioned as a brigadier general. Second Empire features were added by James H. Birch after 1876 fire. (see continuation photo) Birch was an international merchant and local entertainment mogul. The Birch Opera House stood on the site of the current post office. This is the best example of the Second Empire style in the district. Although it lacks the plasticity and ornamental interest of more high-
This building was the home of Joseph Bloomfield. He was a Captain in the American Revolution, Chief Justice of the New Jersey Vice Admiralty Court, and Mayor of the City from 1796 to 1800. From 1800 until 1812, he served as Governor of New Jersey and during the War of 1812 he was commissioned as a brigadier general. Second Empire features were added by James H. Birch after 1876 fire. (see continuation photo) Birch was an international merchant and local entertainment mogul. The Birch Opera House stood on the site of the current post office. This is the best example of the Second Empire style in the district. Although it lacks the plasticity and ornamental interest of more high-
This building was the home of Joseph Bloomfield. He was a Captain in the American Revolution, Chief Justice of the New Jersey Vice Admiraltv Court, and Mayor of the City from 1796 to 1800. From 1800 until 1812, he served as Governor of New Jersey and during the War of 1812 he was commissioned as a brigadier general. Second Empire features were added by James H. Birch after 1876 fire. (see continuation photo) Birch was an international merchant and local entertainment mogul. The Birch Opera House stood on the site of the current post office. This is the best example of the Second Empire style in the district. Although it lacks the plasticity and ornamental interest of more high-
fire. (see continuation photo) Birch was an international merchant and local entertainment mogul. The Birch Opera House stood on the site of the current post office. This is the best example of the Second Empire style in the district. Although it lacks the plasticity and ornamental interest of more high-
Although it lacks the plasticity and ornamental interest of more high-
and heavily molded cornice, makes it a focal point of the streetscape.
ORIGINAL USE: PHYSICAL CONDITION: Excellent Good Fair Poor REGISTER ELIGIBILITY: Yes Possible No Part of District THREATS TO SITE: Roads Development Zoning Deterioration No Threat Other COMMENTS: PRESENT USE: PRESENT USE: PRESENT USE: Poor Development Zoning Deterioration COMMENTS:
A premier historic site that combines good architecture.
XEY X CONTRIBUTING CONTRIBUTING/CONDITIONAL NON-CONTRIBUTING
REFERENCES:



RUINS OF BLOOMFIELD MANSION - 1876

Bloomfield-Birch Mansion

415 High Street

	NEW JERSEY HERITAGE JCTURE SURVEY FORM	HISTORIC SITES INVENTORY NO. 0305-61
HISTORIC NAME: LOCATION: 41	1 High Street	COMMON NAME: BLOCK/LOT 136/8
USCS OUAD B	City of Burlington Bristol 5: Marland Quick 2117 Rancocas Rd. Burlington, NJ 08016	COUNTY: Burlington UTM REFERENCES: Zone/Easting/Northing
DESCRIPTION		
Construction Da	te: ca. 1970	Source of Date: Stylistic
Architect:		Builder:
Style:		Form/Plan Type:
Number of Stori	les:	an ann an ann an Anna (1965–1 00 an 11). An an
Foundation:		an bart de la faith de la companya de la companya La companya de la comp La companya de la comp
Exterior Wall Fa	ibric:	
Fenestration:		
Roof/Chimneys	•	
Additional Arch	nitectural Description:	
· ·		~
	Prick anartment DU110110	2 stories, gable root
-	Brick apartment building	, 2 stories, gable roof
- -	Brick apartment building	, 2 stories, gable root
	Brick apartment building	, 2 stories, gable root
	Brick apartment building	, 2 stories, gable root
	Brick apartment building	
	Brick apartment building	, 2 stories, gable root Map (Indicate North)
	Brick apartment building	
	Brick apartment building	
	Brick apartment building	Map (Indicate North)
	Brick apartment building	Map (Indicate North)
	Brick apartment building	Map (Indicate North)

SITING, BOUNDARY DESCRIPTION, AND RELATED STRUCTURES: see "Significance" Scattered Buildings Suburban 🗖 SURROUNDING ENVIRONMENT: Urban Woodland
Residential
Agricultural
Village Open Space 🗖 Highway Commercial 🗔 👘 Other 🗔 Downtown Commerical Industrial 回じますな SIGNIFICANCE: This building occupies the original site of the Stephen Grellet House. It also covers the site of the first Episcopal Methodist Church Building and the first city jail. These are important historical sites; however, the archeological value of this area may have been compromised by the depth of the current basement. mise ORIGINAL USE: residential PRESENT USE: residential Fair 🗖 PHYSICAL CONDITION: Excellent 🔲 Good 🖾 Poor 🗆 Yes 🗖 Possible \Box No 🖾 Part of District **REGISTER ELIGIBILITY:** Roads 🗖 Development Zoning 🗖 Deterioration 🗖 THREATS TO SITE: No Threat 🗵 Other 🗀 COMMENTS: CONTRIBUTING CONTRIBUTING/CONDITIONAL KEY NON-CONTRIBUTING Х **REFERENCES:** Robert P. Guter, ACROTERION, Morristown, NJ March-July 1986 **RECORDED BY:** DATE: Robert Thompson, City of Burlington

JPF-054 1/82	NEW JERSEY DEPARTMENT OF ENVIRONMENTAL PROTECTINE OFFICE OF NEW JERSEY HERITAGE	TION HISTORIC SITES INVENTORY NO. 0305-62
	HISTORIC NAME: Capitol Furniture LOCATION: 401-407 High Street	COMMON NAME: Imhoff's BLOCK/LOT 136/6
	MUNICIPALITY: City of Burlington USGS QUAD: Bristol OWNER/ADDRESS: Francis J. Imhoff 255 Mill Road Burlington, NJ 08016	COUNTY: Burlington UTM REFERENCES: Zone/Easting/Northing
AGE	DESCRIPTION	
ERIJ	Construction Date:	Source of Date:
и н	Architect:	Builder:
JERSEY HERITAGE 023	Style:	Form/Plan Type: block with cut-off corner
NEW 92 - 2	Number of Stories: 2	
0F 09)2	Foundation:	
0	Exterior Wall Fabric: Permastone	
Ó	Fenestration: varied	
TON, KSEY	Roof/Chimneys: flat	
rect v jer	Additional Architectural Description:	
NT OF ENVIRONMENTAL PROTECTION, CN 404, TRENTON, NEW JERSEY	Characterless vernacular commercial	block, sheathed in Permastone.
		Map (Indicate North)
-	THE TRANSPORT OF THE PROPERTY OF THE PROPERTY OF THE OWNER O	
		SEE CONTINUATION SHEET
	e e e e concerna competition e transmissione e e concernante e en Universitation de Martine de Martine de Card	NUMBER OF LEAST CONTRACT

ROUNDING E	ENVIRONMENT: Urba Woodland D Downtown Commeric	Residential 🛛		ed Buildings Village Other	
GNIFICANCE:					
•					
RIGINAL USE: IYSICAL COND EGISTER ELIGI IREATS TO SIT	BILITY: Yes	Good 🖄 Possible 🗆 evelopment 🗆 Other 🗖			
Even perma	astone, though unive	ersally disli	ked, had its day		
EY	CONTRIBUTING	CONTREBUT	TING/CONDITIONAL	NON-CON	IRIBUTING x
EFERENCES:					
	Robert P. Guter, A	CROTERION,			
SCORDED PY:	Morristown, NJ Robert Thompson,		DATE: March-J	uly 1986	•

United States Department of the Interior National Park Service

National Register of Historic Places Inventory—Nomination Form

Continuation sheet Survey

Individual Structure Survey Form

Item number 0305-62

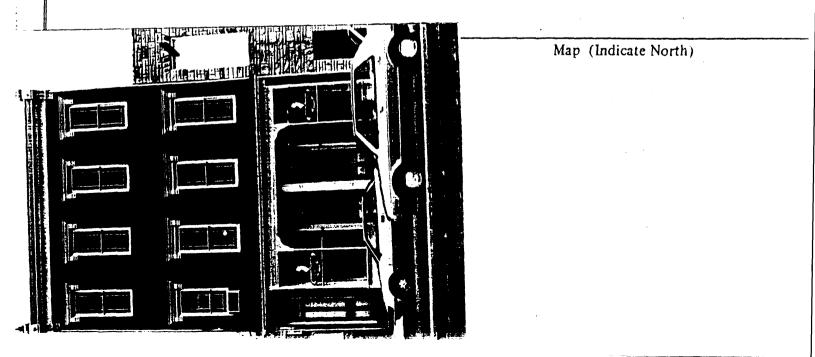
OMB No. 1024-0018 Exp. 10-31-84

For NPS use only the second se

Page



•••	•	a set a construction of the set o			
∙ ₽-054 *2	NEW JERSEY DEPARTMENT OF ENVIRONMENTAL PROTECT THE OFFICE OF NEW JERSEY HERITAGE INDIVIDUAL STRUCTURE SURVEY FORM	HISTORIC SITES INVENTORY NO. 0305-63			
	HISTORIC NAME: LOCATION: 10-12 E. Broad Street	COMMON NAME: BLOCK/LOT 136/5			
	MUNICIPALITY: City of Burlington USGS QUAD: Bristol OWNER/ADDRESS: 12 E. Broad St., Limited Partne 403 Cottage Ave., Edgewater Park, NJ 08010	COUNTY: Burlington UTM REFERENCES: rship Zone/Easting/Northing			
I	DESCRIPTION				
Î	Construction Date: ca 1890-1900	Source of Date: Stylistic			
	Architect:	Builder:			
123	Style: vernacular Italianate	Form/Plan Type: 4-bay			
(609) 292 · 2023	Number of Stories: 3				
09) 29	Foundation:				
1	Exterior Wall Fabric: Running bond pressed brick, common brick on side				
08625	Fenestration: 1/1 sash with pressed metal console-bracketed and molded window heads				
JERSEY	Roof/Chimneys: shallow-pitch gable with pressed metal cove cornice framed with abstracted brackets				
EW	Additional Architectural Description:				
RENTON, NEW JERSEY	Building has fine original shopfront with cornice, paneled bulkheads, recessed doorways, turned mullions, and projecting sign fixture. The windows have Queen Anne-type stained-glass side panes. Vestigial advertisement on west side for "Gold Medal Flour" could be restored.				



CN 404, TRENTON, NEW JERSEY 08625 (609) 292 - 2023

Open Space 🗆 Woodland 🗆 Residential 🗆	ban Scattered Buildings Agricultural Village vay Commercial Other Other
SIGNIFICANCE:	
ORIGINAL USE: commercial/residential PHYSICAL CONDITION: Excellent Good S REGISTER ELIGIBILITY: Yes Possible THREATS TO SITE: Roads Development No Threat S Other G	PRESENT USE: commercial/residentia Fair Poor No Part of District S Zoning Deterioration
COMMENTS: Appropriate period colors would improve a	appearance
CONTRIBUTING X CONTRIBUTING/CO	ONDITIONAL NON-CONTRIBUTING
REFERENCES: BCBD file includes interior photos ca. 1940 (?)	showing barbershop
Robert P. Guter, ACROTERION, RECORDED BY: Morristown, NJ Robert Thompson, City of Burlington	DATE: March-July 1986

AND A MARKED AND A MERICAN AND AND A CARDON AND A CARDON

2PF-054 7/82	NEW JERSEY DEPARTMENT OF ENVIRONMENTAL PROTECT THE OFFICE OF NEW JERSEY HERITAGE INDIVIDUAL STRUCTURE SURVEY FORM	TION HISTORIC SITES INVENTORY NO. 0305-64				
	HISTORIC NAME: LOCATION: 18 E. Broad Street	COMMON NAME: BLOCK/LOT 136/3 & 4				
	MUNICIPALITY: City of Burlington USGS QUAD: Bristol OWNER/ADDRESS: Ernest Ferri, Esq. same	COUNTY: Burlington UTM REFERENCES: Zone/Easting/Northing				
HERITAGE	DESCRIPTION					
ERIJ	Construction Date: 1879	Source of Date: parapet				
	Architect:	Builder:				
E OF NEW JERSEY (609) 292 - 2023	Style: vernacular Italianate	Form/Plan Type: 3-bay semi-detached				
NEW 92 - 3	Number of Stories:					
0F (09)2	Foundation:					
0FFICE 08625 (6(Exterior Wall Fabric: pressed brick in running bond					
0F 0862	Fenestration: round-arched 2/2 'Florentine' windows					
rection, v jersey	Roof/Chimneys: backward-sloping roof, bracketed wooden cornice with central lunette bearing date Additional Architectural Description:					
ENT OF ENVIRONMENTAL PROTECTION, CN 404, TRENTON, NEW JERSEY	A pleasant vernacular Italianate composition centered on second story triple-arched Palladian window. Tragic brickface-and-bay-window ground floor treatment.					
VIRON 404						
F EN						
NTO						
E						
-		Map (Indicate North)				
ţ,						

				· - 2	
SURROUNDING Open Space [] Industrial []	ENVIRONMENT: Urban Woodland R Downtown Commerica	esidential 🗆 🛛 Agr		uildings 🗆 Village 🗖 Ither	
				• .	
SIGNIFICANCE:			<u></u>		
••					
				•	▲ 11 ⁺
			-	· · · · · · · · · · · · · · · · · · ·	
					•
PHYSICAL CON REGISTER ELIC	commercial/resident DITION: Excellent IBILITY: Yes TE: Roads Dev No Threat 🖄	Good 🗌 Fair 🕻 Possible 🗆 No 🗖 elopment 🗆 Zoni	Part of Dist	rict 🖾	sidenti
	Textbook case of bru Victorian-era struct	utal 'Colonial' gro cure.	ound floor on		
KEY	CONTRIBUTING X	CONTRIBUTING/CON	VDITIONAL	NON-CONIRII	ULINC
REFERENCES:					
	Robert P. Guter, ACH	ROTERION			
	Morristown, NJ	DATI	E: March-July		

INDIVIDUAL STRUCTURE SURVEY FORM	HISTORIC SITES INVENTORY NO. 0305-65
HISTORIC NAME: LOCATION: 20-22 E. Broad Street	COMMON NAME: BLOCK/LOT 136/2
MUNICIPALITY: City of Burlington USGS QUAD: Bristol OWNER/ADDRESS: Anderson, Etux James 44 Country Club Road	COUNTY: Burlington UTM REFERENCES: Zone/Easting/Northing
Turnersville, NJ 08012 DESCRIPTION	
Construction Date:	Source of Date:
Architect:	Builder:
Style:	Form/Plan Type:
Number of Stories:	
Foundation:	
Exterior Wall Fabric:	
Fenestration:	
Roof/Chimneys:	
Additional Architectural Description:	
Two-story block of no architectura from Italianate neighbors.	l distinction. Detracts
Two-story block of no architectura	l distinction. Detracts
Two-story block of no architectura	l distinction. Detracts
Two-story block of no architectura	۹
Two-story block of no architectura from Italianate neighbors.	Map (Indicate North)
Two-story block of no architectura	Map (Indicate North)
Two-story block of no architectura from Italianate neighbors.	Map (Indicate North)
Two-story block of no architectura from Italianate neighbors.	Map (Indicate North)
Two-story block of no architectura from Italianate neighbors.	Map (Indicate North)
Two-story block of no architectura from Italianate neighbors.	Map (Indicate North)
Two-story block of no architectura from Italianate neighbors.	Map (Indicate North)

	·
SURROUNDING ENVIRONMENT: Urban 🖾 Suburban 🗔 Scattered I	Buildings 🗆
Open Space 🔲 Woodland 🗆 Residential 🖾 Agricultural 🗖	Village Other
SIGNIFICANCE:	
	commercial/residentia
PHYSICAL CONDITION:ExcellentGoodFairPoorREGISTER ELIGIBILITY:YesPossibleNoNoPart of Dis	
THREATS TO SITE: Roads Development Zoning Deter No Threat 🖾 Other D	ioration \Box
COMMENTS:	
KEY CONTRIBUTING CONTRIBUTING/CONDITIONAL	NON-CONTRIBUTING X
REFERENCES:	
Robert P. Guter, ACROTERION,	
RECORDED BY: Morristown, NJ DATE: March-July Robert Thompson.	y 1986 ·
City of Burlington	

1 1	NEW JERSEY DEPARTMENT OF ENVIRONMENTAL PROTECT THE OFFICE OF NEW JERSEY HERITAGE INDIVIDUAL STRUCTURE SURVEY FORM	HISTORIC SITES INVENTORY NO. 0305-66				
H L	HISTORIC NAME: LOCATION: 37 E. Broad St.	COMMON NAME: BLOCK/LOT 135/32				
1	MUNICIPALITY: City of Burlington JSGS QUAD: Bristol DWNER/ADDRESS: Ms. Santina Cristoforo same	COUNTY: Burlington UTM REFERENCES: Zone/Easting/Northing				
	DESCRIPTION	· · · · ·				
	Construction Date:	Source of Date:				
4	Architect:	Builder:				
S	Style: commercial vernacular	Form/Plan Type: 4-bay				
F	Number of Stories: 2					
F	Foundation:					
F	Exterior Wall Fabric: brickface					
	Fenestration: 1/1 sash, plate glass display windows					
F	Roof/Chimneys:					
	Additional Architectural Description:					
F	The projecting display windows have t pent roof. Pent roof covered with pr terra cotta tile.					
ł						
		Map (Indicate North)				
•						

建築計量量

12

1

11.1

SURROUNDING ENVIRONMENT: Urban 🖾 Suburban 🗔 Scattered Buildings 🗔 Open Space 🗔 Woodland 🗔 Residential 🗔 Agricultural 🗔 Village 🗔 Industrial 🗔 Downtown Commerical 🖾 Highway Commercial 🗔 Other 🗔
SIGNIFICANCE:
The storefront was a popular period treatment in Burlington and is the best surviving example.
ORIGINAL USE: commercial/residential PRESENT USE: commercial/residential PHYSICAL CONDITION: Excellent Good Image: Soor Image: Soo
KEY CONTRIBUTING X CONTRIBUTING/CONDITIONAL NON-CONTRIBUTING
REFERENCES:
Robert P. Guter, ACROTERION,
RECORDED BY: Morristown, NJ Robert Thompson, City of Burlington
City of Burlington

NEW JERSEY DEPARTMENT OF ENVIRONMENTAL PROTEC THE OFFICE OF NEW JERSEY HERITAGE INDIVIDUAL STRUCTURE SURVEY FORM	HISTORIC SITES INVENTORY NO. 0305- 67			
HISTORIC NAME: American Store LOCATION: 35 E. Broad St.	COMMON NAME: Edmar, Inc. BLOCK/LOT 135/30			
MUNICIPALITY: City of Burlington USGS QUAD: Bristol OWNER/ADDRESS: Edmar, Inc. same	COUNTY: Burlington UTM REFERENCES: Zone/Easting/Northing			
DESCRIPTION				
Construction Date:	Source of Date:			
Architect:	Builder:			
Style:	Form/Plan Type:			
Number of Stories:				
Foundation:				
Exterior Wall Fabric:				
Fenestration:				
Roof/Chimneys:				
Additional Architectural Description:				
This one-story, flat-roofed "taxp a long window-wall, the facade fa panels.	ayer" is essentially ced with enameled metal			
	H			
	Map (Indicate North)			
	THE OFFICE OF NEW JERSEY HERITAGE INDIVIDUAL STRUCTURE SURVEY FORM HISTORIC NAME: American Store LOCATION: 35 E. Broad St. MUNICIPALITY: City of Burlington USCS QUAD: Bristol OWNER/ADDRESS: Edmar, Inc. same DESCRIPTION Construction Date: Architect: Style: Number of Stories: Foundation: Exterior Wall Fabric: Fenestration: Roof/Chinneys: Additional Architectural Description: This one-story, flat-roofed "taxp a long window-wall, the facade fa panels.			

RROUNDING ENVIRONMENT: Urban 🖾 Suburban 🗆 Scattered Buildings 🗔 en Space 🗆 Woodland 🗔 Residential 🔲 Agricultural 💭 Village 🗔 Justrial 🔲 Downtown Commerical 🖾 Highway Commercial 🗔 Other 🗔	
IGNIFICANCE:	
ORIGINAL USE: commercial PRESENT USE: commercial PHYSICAL CONDITION: Excellent 🖾 Good 🗌 Fair 🗌 Poor 🗔 REGISTER ELIGIBILITY: Yes 🔲 Possible 🔲 No 🐼 Part of District 🗔 THREATS TO SITE: Roads 🔄 Development 🗔 Zoning 🗔 Deterioration 🗔 No Threat 🖄 Other 🗔 Contract Contraction Contr	
COMMENTS: a good example of how a thoughtful exterior treatment can contribute to a streetscape even though the building does not contribute to the historic or architectural significance	
of the downtown. KEY CONTRIBUTING CONTRIBUTING/CONDITIONAL NON-CONTRIBUTING X	-
REFERENCES:	
Robert P. Guter, ACROTERION	
RECORDED BY: Morristown, NJ DATE: March-July 1986 . Robert Thompson, City of Burlington	
·	1

JPF-054 7/82	NEW JERSEY DEPARTMENT OF ENVIRONMENTAL PROTECT THE OFFICE OF NEW JERSEY HERITAGE INDIVIDUAL STRUCTURE SURVEY FORM	TION HISTORIC SITES INVENTORY NO. 0305-68			
	HISTORIC NAME: LOCATION: 27 E. Broad St.	COMMON NAME: BLOCK/LOT 135/29			
	MUNICIPALITY: City of Burlington USGS QUAD: Bristol OWNER/ADDRESS: Ms. Carolyn Vanarsdall 21 Twisting La. Levittown, PA 19000	COUNTY: Burlington UTM REFERENCES: Zone/Easting/Northing			
TAGE	DESCRIPTION				
IERI	Construction Date:	Source of Date:			
EY F	Architect:	Builder:			
JERS 023	Style: vernacular	Form/Plan Type:			
NEW 92 - 21	Number of Stories: 2				
E OF NEW JEF (609) 292 - 2023	Foundation:				
	Exterior Wall Fabric: clapboard and glazed metal panels				
°	Fenestration: 1/1 sash and large-pane display windows				
DTECTION, EW JERSEY	Roof/Chimneys: shallow pitched gable with flush eaves and molded cornice framed with small console brackets Additional Architectural Description:				
AT OF ENVIRONMENTAL PROTECTION, CN 404, TRENTON, NEW JERSEY	This eccentric small building has a rectangular "oriel" projecting over a modern storefront, faced with glazed panels. The door lead- ing to the 2nd floor is a modern stock Colonial Revival replacement.				
		Map (Indicate North)			

	ENVIRONMENT: Urban		Scatter	ed Buildings 🗔 Village 🗔	
Open Space 🗖 ndustrial 🗖	Woodland D F Downtown Commerica		ommercial	Other	
IGNIFICANCE:					
•.					
Alt bu:	though of scant archi ilding reflects the d	tectural signifi listricts' ecleti	cance <u>per se</u> c history.	, this small	
	×				
		•			
				1	
HYSICAL CON		Good 🖾 🛛 Fai	r 🗆 🛛 Poor 🛛		
PHYSICAL CONI REGISTER ELIC	DITION: Excellent IBILITY: Yes	Good 🖾 Fai Possible 🗆 No	r 🔲 Poor l 🔲 Part of	District 😡	
HYSICAL CON REGISTER ELIC THREATS TO SI	DITION: Excellent IBILITY: Yes	Good 🖾 Fai Possible 🗆 No velopment 🗆 Zo	r 🔲 Poor l 🔲 Part of	District 😡	
HYSICAL CON REGISTER ELIC THREATS TO SI	DITION: Excellent IBILITY: Yes TE: Roads Dev	Good 🖾 Fai Possible 🗆 No velopment 🗆 Zo	r 🔲 Poor l 🔲 Part of	District 😡	
HYSICAL CON REGISTER ELIC THREATS TO SI	DITION: Excellent IBILITY: Yes TE: Roads Dev	Good 🖾 Fai Possible 🗆 No velopment 🗆 Zo	r 🔲 Poor l 🔲 Part of	District 😡	
YHYSICAL CONI REGISTER ELIG THREATS TO SI COMMENTS:	DITION: Excellent IBILITY: Yes TE: Roads Dev	Good 🖾 Fai Possible 🗆 No velopment 🗇 Zo Other 🗔	r 🔲 Poor (Part of oning 🗌 D	District 😡 eterioration 🗔	RIBUTING
HYSICAL CONI REGISTER ELIG THREATS TO SI COMMENTS:	DITION: Excellent IBILITY: Yes TE: Roads Dev No Threat X	Good 🖾 Fai Possible 🗆 No velopment 🗇 Zo Other 🗔	r 🔲 Poor (Part of oning 🗌 D	District 😡 eterioration 🗔	LIBUTING
YHYSICAL CONI REGISTER ELIG IHREATS TO SI COMMENTS:	DITION: Excellent IBILITY: Yes TE: Roads Dev No Threat X	Good 🖾 Fai Possible 🗆 No velopment 🗇 Zo Other 🗔	r 🔲 Poor (Part of oning 🗌 D	District 😡 eterioration 🗔	RIBULING
PHYSICAL CONI REGISTER ELIG FHREATS TO SI COMMENTS:	DITION: Excellent IBILITY: Yes TE: Roads Dev No Threat X	Good 🖾 Fai Possible 🗆 No velopment 🗇 Zo Other 🗔	r 🔲 Poor (Part of oning 🗌 D	District 😡 eterioration 🗔	RIBUI'ING
YHYSICAL CONI REGISTER ELIG IHREATS TO SI COMMENTS:	DITION: Excellent IBILITY: Yes TE: Roads Dev No Threat X	Good 🖾 Fai Possible 🗆 No velopment 🗇 Zo Other 🗔	r 🔲 Poor (Part of oning 🗌 D	District 😡 eterioration 🗔	1BUJ 1NG
HYSICAL CONI REGISTER ELIG THREATS TO SI COMMENTS:	DITION: Excellent IBILITY: Yes TE: Roads Dev No Threat X CONIRIBUTING X	Good 🖾 Fai Possible 🗆 No relopment 🗇 Zo Other 🗍	r 🔲 Poor (Part of oning 🗌 D	District 😡 eterioration 🗔	RIBUTING
PHYSICAL CONI REGISTER ELIG FHREATS TO SI COMMENTS: KEY REFERENCES:	DITION: Excellent IBILITY: Yes TE: Roads Dev No Threat X	Good 🖾 Fai Possible 🗆 No velopment 🗇 Zo Other 🗍 CONTREBUTING/	r 🔲 Poor (Part of oning 🗌 D	District 😡 eterioration 🗔	RIBUITING


JERSEY HERITAGE 023	NEW JERSEY DEPARTMENT OF ENVIRONMENTAL PROTEC THE OFFICE OF NEW JERSEY HERITAGE INDIVIDUAL STRUCTURE SURVEY FORM	TION HISTORIC SITES INVENTORY NO. 0305-69		
	HISTORIC NAME: LOCATION: 25 E. Broad St.	COMMON NAME: BLOCK/LOT 135/28		
	MUNICIPALITY: City of Burlington USGS QUAD: Bristol OWNER/ADDRESS: Attilio Rizza, Etux 765 Bay Ridge Parkway Brooklyn, NY 11209	COUNTY: Burlington UTM REFERENCES: Zone/Easting/Northing		
	DESCRIPTION	· · · · · · · · · · · · · · · · · · ·		
	Construction Date: ca. 1880s	Source of Date: Stylistic		
	Architect:	Builder:		
	Style:	Form/Plan Type: 3-bay party wall		
NEW JEF 292-2023	Number of Stories: 3			
40 (e	Foundation:			
OFFICE 08625 (6(Exterior Wall Fabric: common bond pressed brick with knife-edge joints			
	Fenestration: 2/2 sash, trabeated and pointed heads			
	Roof/Chimneys: flat, with slope to rear; two	interior brick chimneys		
N IC	Additional Architectural Description:			
ENTAL PRC ENTON, NE	Facade is articulated with corbeled cornice, brownstone sills and lintels and soldier-course brick banding. Beneath a molded wooden entablature, the shopfront has been radically altered.			
ENVIRONMI CN 404, TR				
MENT OF 1				
NEW JERSEY DEPARTMENT OF ENVIRONMENTAL PROTECTION, CN 404, TRENTON, NEW JERSEY		Map (Indicate North)		

SURROUNDING ENVIRONMENT: Urban 🖾 Suburban 🖾 Scattered Buildings 🗔 Open Space 🗔 Woodland 🗔 Residential 🗔 Agricultural 🗔 Village 🗔 Industrial 🔲 Downtown Commerical 🖾 Highway Commercial 🗔 Other 🗔
SIGNIFICANCE:
ORIGINAL USE: commercial/residential PRESENT USE: commercial/residential PHYSICAL CONDITION: Excellent Good Fair Poor I PEGISTER ELIGIBILITY: Yes Possible No Part of District I IHREATS TO SITE: Roads Development Zoning Deterioration I No Threat Other I
Much surviving fabric to work with
KEY CONTRIBUTING X CONTRIBUTING/CONDITIONAL NON-CONTRIBUTING
EFERENCES:
Robert P. Guter, ACROTERION, ECORDED BY: Morristown, NJ DATE: March-July 1986 .
Robert Thompson, City of Burlington

)PF-054 1/82	NEW JERSEY DEPARTMENT OF ENVIRONMENTAL PROTECTION THE OFFICE OF NEW JERSEY HERITAGE			
	INDIVIDUAL STRUCTURE SURVEY FORM	HISTORIC SITES INVENTORY NO. 0305-70		
	HISTORIC NAME: Isaac Buck Building LOCATION: 23 E. Broad St.	COMMON NAME: Lippincott's Hardware BLOCK/LOT 135/27		
	MUNICIPALITY: City of Burlington USGS QUAD: Bristol OWNER/ADDRESS: Jon Harpool Etux, same	COUNTY: UTM REFERENCES: Zone/Easting/Northing		
AGE	DESCRIPTION			
HERITAGE	Construction Date: 1886-87	Source of Date: see 'References'		
2	Architect:	Builder:		
JERS 023	Style: Queen Anne	Form/Plan Type: 3-bay party wall		
NEW 92 - 2	Number of Stories: ³			
0F 09)2	Foundation:			
OFFICE OF NEW JERSEY 08625 (609) 292 · 2023	Exterior Wall Fabric: Running bond brick			
	Fenestration: paired and single 1/1 sash with framing perimeter-panes in upper sash			
SEV,	Roof/Chimneys: shallow-pitched gable with one interior chimney			

Additional Architectural Description:

Pressed metal cornice and molded and pedimented window heads are decorated with rosette motifs. Storefront, the result of recent restoration, features a double-leaf shop entry, paneled bulkheads, and rectangular transom lights with molded frames. Ashlar piers frame the wooden shopfront.



Map (Indicate North)


URROUNDING ENVIRONMENT: Urban 🖾 Suburban 🗆 Scattered Buildings 🗔 Dpen Space 🔲 Woodland 🗔 Residential 🔲 Agricultural 💭 Village 🗔 ndustrial 🔲 Downtown Commerical 🖾 Highway Commercial 💭 Other 🗔
SIGNIFICANCE:
The altered scale of 'Main Street' in the late 19th century is nowhere better expressed in the District then by this superb example of a vernacular Queen Anne commercial building. Unlike extravagant domestic Architecture in the same mode, the facade of the Buck Building is quite restrained, and reminds us that the Queen Anne depended on the deployment of so-called "free classical" motifs.
ORIGINAL USE: commercial PRESENT USE: commercial/residential PHYSICAL CONDITION: Excellent Good 🐼 Fair Poor REGISTER ELIGIBILITY: Yes Possible No Part of District Image: Commercial/residential THREATS TO SITE: Roads Development Zoning Deterioration Image: Commercial/residential COMMENTS: Image: Commercial/residential Image: Commercial/residential Image: Commercial/residential
one of the finest downtown restoration projects
KEY X CONTRIBUTING CONTRIBUTING/CONDITIONAL NON-CONTRIBUTING
REFERENCES:
Deed Book I-11, pg 407, Burlington County Deeds, Mt. Holly, NJ '' I-11, pg. 532, '' '' '' '' '' '' '' ''
Burlington CBD Survey
Robert P. Guter, ACROTERION, Recorded BY: Morristown, NJ DATE: March-July 1986 Robert Thompson, City of Burlington

.

.

)PF-054 1/82	NEW JERSEY DEPARTMENT OF ENVIRONMENTAL PROTEC THE OFFICE OF NEW JERSEY HERITAGE INDIVIDUAL STRUCTURE SURVEY FORM	TION HISTORIC SITES INVENTORY NO. 0305-71		
	HISTORIC NAME: Young America Fire Co. LOCATION: 21 E. Broad St.	COMMON NAME: BLOCK/LOT 135/26		
	MUNICIPALITY: City of Burlington USGS QUAD: Bristol OWNER/ADDRESS: Young America Fire Company same	COUNTY: Burlington UTM REFERENCES: Zone/Easting/Northing		
AGE	DESCRIPTION			
RIT	Construction Date: 1870	Source of Date: $\frac{\text{The Evening Reporter}}{10/28/1886}$		
ан үз	Architect:	Builder:		
OFFICE OF NEW JERSEY HERITAGE 08625 (609)292.2023	Style: Italianate	Form/Plan Type: 3-bay		
NEW .	Number of Stories: 2			
0F 1 09) 29	Foundation:			
FICE 5 (6	Exterior Wall Fabric: Common bond brick			
	Fenestration: three alternated, round-arched windows $(2/2)$ are framed with brick			
	architraves Roof/Chimneys: Flat, surmounted by open wooder	n belvidere		
TECT I TECT	Additional Architectural Description:			
IENT OF ENVIRONMENTAL PROTECTION, CN 404, TRENTON, NEW JERSEY	Molded cornice with exaggerated denti brackets, between which "Young America" is sp projecting wooden entablature platform over t by a wrought iron balustrade. The belvidere balustrade and a metal tent roof with a prono is surmounted by cresting and the numeral"3".	belled out on the frieze. The the modern vehicle bay is protected is square in section with a wooden bunced concave profile. The roof		
IENT		6		
		Map (Indicate North)		
• 4		SEE CONTINUATION SHEET		

Oldest continuously used fire house in the City. Firehouse architecture was a favorite expression of community pride in the late 19th century. Few examples survive in this eclectic Italianate mode, and even fewer in such an excellent state of preservation. RRIGINAL USE: firehouse PRESENT USE: firehouse HYSICAL CONDITION: Excellent ED LEGISTER ELLOBULITY: Yes Possible Nc Part of DistrictED HREATS TO SITE: Roads Development Zoning OMMENTS: No Threat ED n impressive interior restoration is underway KEY X CONIRIBUTING CONIRIBUTING/CONDITIONAL, LEFERENCES: Photos in BCBD file dopr were added. Robert P. Guter, ACROTERION Robert P. Guter, ACROTERION	
RIGINAL USE: Firehouse architecture was a favorite expression of community pride in the late 19th century. Few examples survive in this eclectic Italianate mode, and even fewer in such an excellent state of preservation. RIGINAL USE: firehouse PRESENT USE: firehouse HYSICAL CONDITION: Excellent © Good Fair Poor HYSICAL CONDITION: Excellent © Good Fair Poor EGISTER ELIGIBILITY: Yes Yes Possible No Threat Other No Threat Other No Threat CONIRIBUTING/CONDITIONAL,	ven Space 🔲 Woodland 🖾 Residential 🖾 Agricultural 🖾 Village 🗆
RIGINAL USE: Firehouse architecture was a favorite expression of community pride in the late 19th century. Few examples survive in this eclectic Italianate mode, and even fewer in such an excellent state of preservation. RIGINAL USE: firehouse PRESENT USE: firehouse HYSICAL CONDITION: Excellent © Good Fair Poor HYSICAL CONDITION: Excellent © Good Fair Poor EGISTER ELIGIBILITY: Yes Yes Possible No Threat Other No Threat Other No Threat CONIRIBUTING/CONDITIONAL,	
Firehouse architecture was a favorite expression of community pride in the late 19th century. Few examples survive in this eclectic Italianate mode, and even fewer in such an excellent state of preservation. RIGINAL USE: firehouse PRESENT USE: firehouse HYSICAL CONDITION: Excellent ED Good Fair Poor LEGISTER ELIGIBILITY: Yes Possible No Part of District ED HREATS TO SITE: Roads Development Zoning Deterioration OMMENTS: n interior restoration is underway REF X CONIRIBUTING CONIRIBUTING/CONDITIONAL NON-CONIRIBUTING LEFERENCES: Photos in BCBD file depict firehouse before belvidere and modern vehicle duor were added. Robert P. Guter, ACROTERION Robert P. Guter, ACROTERION RECUMPED BY: Morristown, NJ DATE: March-July 1986	IGNIFICANCE:
community pride in the late 19th century. Few examples survive in this eclectic Italianate mode, and even fewer in such an excellent state of preservation. REGINAL USE: firehouse PRESENT USE: firehouse HYSICAL CONDITION: Excellent ED Good Fair Poor EGISTER ELIGIBILITY: Yes Possible No Part of District ED HREATS TO SITE: Roads Development Zoning Deterioration No Threat ED Other OMMENTS: No Threat ED n impressive interior restoration is underway KEY X CONIRIBUTING CEFERENCES: Photos in BCBD file depict firehouse before belvidere and modern vehicle door were added. Robert P. Guter, ACROTERION Robert P. Guter, ACROTERION ECOPDED BY: Morristown, NJ Robert Thompson, DATE: Murch-July 1986	Oldest continuously used fire house in the City.
HYSICAL CONDITION: Excellent & Good Fair Poor HEGISTER ELIGIBILITY: Yes Possible No Part of District & HREATS TO SITE: Roads Development Zoning Deterioration Deterioration No Threat & Other OMMENTS: n impressive interior restoration is underway KEY X CONIRIBUTING CONIRIBUTING/CONDITIONAL NON-CONIRIBUTINC_ VEFERENCES: Photos in BCBD file depict firehouse before belvidere and modern vehicle door were added. Robert P. Guter, ACROTERION EECOPDED BY: Morristown, NJ ROBERT Thompson, DATE: March-July 1986	community pride in the late 19th century. Few examples survive in this eclectic Italianate mode, and even fewer
HYSICAL CONDITION: Excellent & Good Fair Poor HEGISTER ELIGIBILITY: Yes Possible No Part of District & HREATS TO SITE: Roads Development Zoning Deterioration Deterioration No Threat & Other OMMENTS: n impressive interior restoration is underway KEY X CONIRIBUTING CONIRIBUTING/CONDITIONAL NON-CONIRIBUTINC_ VEFERENCES: Photos in BCBD file depict firehouse before belvidere and modern vehicle door were added. Robert P. Guter, ACROTERION EECOPDED BY: Morristown, NJ ROBERT Thompson, DATE: March-July 1986	and the second se
HYSICAL CONDITION: Excellent & Good Fair Poor HEGISTER ELIGIBILITY: Yes Possible No Part of District & HREATS TO SITE: Roads Development Zoning Deterioration Deterioration No Threat & Other OMMENTS: n impressive interior restoration is underway KEY X CONIRIBUTING CONIRIBUTING/CONDITIONAL NON-CONIRIBUTINC_ VEFERENCES: Photos in BCBD file depict firehouse before belvidere and modern vehicle door were added. Robert P. Guter, ACROTERION EECOPDED BY: Morristown, NJ ROBERT Thompson, DATE: March-July 1986	
HYSICAL CONDITION: Excellent & Good Fair Poor HEGISTER ELIGIBILITY: Yes Possible No Part of District & HREATS TO SITE: Roads Development Zoning Deterioration Deterioration No Threat & Other OMMENTS: No Threat & Other n impressive interior restoration is underway KEY X CONIRIBUTING CONIRIBUTING/CONDITIONAL, NON-CONIRIBUTINC_ VEFERENCES: Photos in BCBD file depict firehouse before belvidere and modern vehicle door were added. Robert P. Guter, ACROTERION ECONDED BY: Morristown, NJ Robert Thompson,	
HYSICAL CONDITION: Excellent & Good Fair Poor HEGISTER ELIGIBILITY: Yes Possible No Part of District & HREATS TO SITE: Roads Development Zoning Deterioration Deterioration No Threat & Other OMMENTS: n impressive interior restoration is underway KEY X CONIRIBUTING CONIRIBUTING/CONDITIONAL NON-CONIRIBUTINC_ VEFERENCES: Photos in BCBD file depict firehouse before belvidere and modern vehicle door were added. Robert P. Guter, ACROTERION EECONDED BY: Morristown, NJ ROBERT Thompson, DATE: March-July 1986	·
HYSICAL CONDITION: Excellent & Good Fair Poor HEGISTER ELIGIBILITY: Yes Possible No Part of District & HREATS TO SITE: Roads Development Zoning Deterioration Deterioration No Threat & Other OMMENTS: No Threat & Other n impressive interior restoration is underway KEY X CONIRIBUTING CONIRIBUTING/CONDITIONAL, NON-CONIRIBUTINC_ VEFERENCES: Photos in BCBD file depict firehouse before belvidere and modern vehicle door were added. Robert P. Guter, ACROTERION ECONDED BY: Morristown, NJ Robert Thompson,	
HYSICAL CONDITION: Excellent & Good Fair Poor HEGISTER ELIGIBILITY: Yes Possible No Part of District & HREATS TO SITE: Roads Development Zoning Deterioration Deterioration No Threat & Other OMMENTS: No Threat & Other n impressive interior restoration is underway KEY X CONIRIBUTING CONIRIBUTING/CONDITIONAL, NON-CONIRIBUTINC_ VEFERENCES: Photos in BCBD file depict firehouse before belvidere and modern vehicle door were added. Robert P. Guter, ACROTERION ECONDED BY: Morristown, NJ Robert Thompson,	
HYSICAL CONDITION: Excellent & Good Fair Poor HEGISTER ELIGIBILITY: Yes Possible No Part of District & HREATS TO SITE: Roads Development Zoning Deterioration Deterioration No Threat & Other OMMENTS: No Threat & Other Development Zoning Deterioration OMMENTS: n impressive interior restoration is underway KEY X CONIRIBUTING CONIRIBUTING/CONDITIONAL NON-CONIRIBUTINC_ LEFERENCES: Photos in BCBD file depict firehouse before belvidere and modern vehicle door were added. Note: March-July 1986 Robert P. Guter, ACROTERION DATE: March-July 1986 Action of the second seco	
OMMENTS: n impressive interior restoration is underway KEY X CONIRIBUTING CONTRIBUTING/CONDITIONAL NON-CONTRIBUTINC EFERENCES: Photos in BCBD file depict firehouse before belvidere and modern vehicle door were added. Robert P. Guter, ACROTERION EECONDED BY: Morristown, NJ Robert Thompson,	PHYSICAL CONDITION: Excellent I Good I Fair I Poor I REGISTER ELIGIBILITY: Yes I Possible I No I Part of District I THREATS TO SITE: Roads Development I Zoning I Deterioration I
KEY X CONTRIBUTING CONTRIBUTING/CONDITIONAL NON-CONTRIBUTING_ VEFERENCES: Photos in BCBD file depict firehouse before belvidere and modern vehicle door were added. Non-contribution Robert P. Guter, ACROTERION Robert P. Guter, ACROTERION DATE: March-July 1986 VECONDED BY: Morristown, NJ Robert Thompson, DATE: March-July 1986	COMMENTS:
KEY X CONTRIBUTING CONTRIBUTING/CONDITIONAL NON-CONTRIBUTING_ VEFERENCES: Photos in BCBD file depict firehouse before belvidere and modern vehicle door were added. Non-contribution Robert P. Guter, ACROTERION Robert P. Guter, ACROTERION DATE: March-July 1986 VECONDED BY: Morristown, NJ Robert Thompson, DATE: March-July 1986	
Robert P. Guter, ACROTERION Robert Thompson,	an impressive interior restoration is underway
Photos in BCBD file depict firehouse before belvidere and modern vehicle door were added. Robert P. Guter, ACROTERION RECONDED BY: Morristown, NJ DATE: March-July 1986	KEY X CONTRIBUTING CONTRIBUTING/CONDITIONAL, NON-CONTRIBUTING
Robert P. Guter, ACROTERION RECURDED BY: Morristown, NJ DATE: March-July 1986 Robert Thompson,	REFERENCES:
ECONDED BY: Morristown, NJ DATE: March-July 1986 . Robert Thompson,	Photos in BCBD file depict firehouse before belvidere and modern vehicle door were added.
ECONDED BY: Morristown, NJ DATE: March-July 1986 . Robert Thompson,	
ECONDED BY: Morristown, NJ DATE: March-July 1986 . Robert Thompson,	
ECONDED BY: Morristown, NJ DATE: March-July 1986 . Robert Thompson,	Robert P. Guter, ACROTERION
	RECURDED BY: Morristown, NJ DATE: March-July 1986
orey of builting con	
	orcy of burilington



YOUNG AMERICA

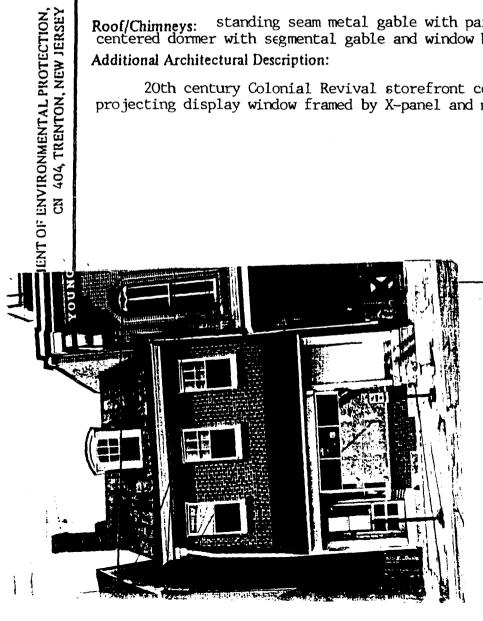
21 East Broad Street

ca. 1880

JPF-054 1/82	NEW JERSEY DEPARTMENT OF ENVIRONMENTAL PROTECT THE OFFICE OF NEW JERSEY HERITAGE INDIVIDUAL STRUCTURE SURVEY FORM	TION HISTORIC SITES INVENTORY NO. 0305-72
	HISTORIC NAME: LOCATION: 19 E. Broad Street	COMMON NAME: BLOCK/LOT 135/25
м	MUNICIPALITY: City of Burlington USGS QUAD: Bristol OWNER/ADDRESS: Sidney Bookbinder Estate C/O John Dimon, Esq., Hornberger and Delaware Aves., Roebling, NJ 08554	COUNTY: Burlington UTM REFERENCES: Zone/Easting/Northing
HERITAGE	DESCRIPTION	
RIT	Construction Date:	Source of Date:
4	Architect:	Builder:
JERSEY 023	Style: vernacular	Form/Plan Type: 3-bay double pile
NEW JER 292-2023	Number of Stories: 2 1/2	
E 0F (609)2	Foundation:	
8	Exterior Wall Fabric: Common bond brick	
0EF1 18625	Fenestration: 6/6 sash	

Roof/Chimneys: standing seam metal gable with paired brick end-chimneys and centered dormer with segmental gable and window head, pilasters and returns Additional Architectural Description:

20th century Colonial Revival storefront consists of pent roof over projecting display window framed by X-panel and multipanel doors.



URROUNDII pen Space idustrial	
GNIFICAN	~F.
	Three-bay Federal houses like this are the basic architectural "building blocks" of the districts' streetscapes. Despite the frequency of ground-floor alterations, they make a substantial contribution to the visual coherence of downtown Burlington.
RIGINALU	SE: residential PRESENT USE: commercial/residential
HYSICAL CO	UNDITION: Excellent Good Fair Poor
	LIGIBILITY: Yes Possible No Part of District A D SITE: Roads Development Zoning Deterioration D
	No Threat 🖾 Other 🗆
OMMENTS:	
SULVIVI	ng architectural details obscu red by modern storefront.
KEY	CONTRIBUTING X CONTRIBUTING/CONDITIONAL NON-CONTRIBUTING
	S: BCBD file documents 19th century appearance
· · · · · · · · · · · · · · · · · · ·	
· · · · · · · · · · · · · · · · · · ·	and a set concery appearance
 	
· · · · · · · · · · · · · · · · · · ·	
REFERENCE	
EFERENCE	Robert P. Guter, ACROTERION, BY: Morristown, NJ DATE: March-July 1986

9F 054 92	THE OFFICE OF NEW JERSEY HERITAGE	HISTORIC SITES INVENTORY NO. 0305-73			
	HISTORIC NAME: LOCATION: 17 E. Broad Street	COMMON NAME: BLOCK/LOT 135/24			
<u>.</u>	MUNICIPALITY: City of Burlington USGS QUAD: Bristol OWNER/ADDRESS: Sidney Bookbinder Estate C/O John Dimon, Esq. Hornberger & Delaware Aves., Roebling, NJ_08	COUNTY: UTM REFERENCES: Zone/Easting/Northing 8554			
HERITAGE	DESCRIPTION				
HERJ	Construction Date:	Source of Date:			
"	Architect:	Builder:			
JERSEY 2023	Style:	Form/Plan Type: 3-bay double pile			
ИЕИ 292 - 2	Number of Stories: 2 1/2				
2 OF 609)2	Foundation:				
2	Exterior Wall Fabric: brickface and stucco				
õ	Fenestration: 1/1 sash with cast stone sills	;			
rion, RSEY	Roof/Chimneys: gable with molded wooden corn:	ice and gabled dormer			
TEC SW JE	Additional Architectural Description:				
DNMENTAL PROTECTION, 4. TRENTON, NEW JERSEY	A near twin to #19 E. Broad St., this treatment, but with a centered entry. light remains visible.	building has a similar storefront Part of original opaque transom			
IENT OF ENVIRON CN 404, 1					
-18		Map (Indicate North)			

C

5

i i

hid

4

Ľ

SITING, BOUND/	ARY DESCRIPTION, AND	RELATED STRUC	TURES			
SURROUNDING Open Space 🗔 Industrial 🗔	ENVIRONMENT: Urba Woodland D Downtown Commeric	nn ੴ Subur Residential □ cal ☑ Highw	ban 🔲 Sc Agricultura way Commercial			-
SIGNIFICANCE:						
					· · · · · · · · · · · · · · · · · · ·	···
ORIGINAL USE: PHYSICAL CONF	residential	Good 🗔	PRESEN	IT USE: COMMERC	1al/resident	141
REGISTER ELIG	IBILITY: Yes 🗆	Possible 🗖	No 🗆 🛛 Pa	rt of District 🖄		
THREATS TO ST	TE: Roads D No Threat 🖾	Other		Deterioration		
COMMENTS:						
lack	s the integrity of	its neighbor ;	#19			
Y C	ONTRIBUTING X	CONTRIBUTING	NON-	-CONTRIBUTING		
REFERENCES:						
	Robert P. Guter, AC	BUTERION				
RECORDED BY:	Morristown, NJ	2.0112111011,	DATE: Marc	h-July 1986		
	Robert Thompson,					
	City of Burlington					

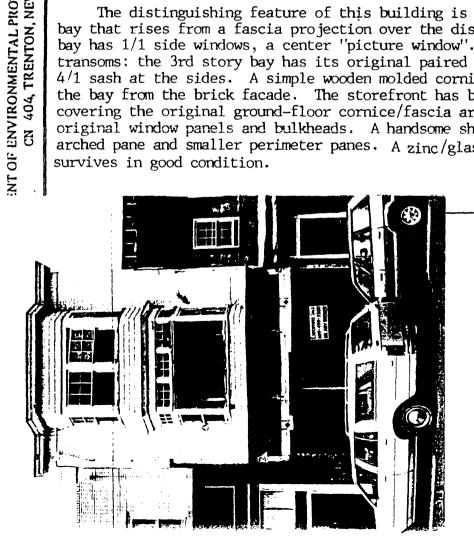
7/82		CTION	
	INDIVIDUAL STRUCTURE SURVEY FORM	HISTORIC SITES INVENTORY NO. 0305-74	
7/82 NEW JERSEY DEPARTMENT OF ENVIRONMENTAL PROTECTION THE OFFICE OF NEW JERSEY HERITAGE INDIVIDUAL STRUCTURE SURVEY FORM HISTORIC NAME: COMMON LOCATION: 15 E. Broad St. MUNICIPALITY: City of Burlington USGS QUAD: Bristol OWNER/ADDRESS: Sidney Bookbinder Estate, C/O John Dimon, Esq. Hornberger & Delaware Aves., Roebling, NJ 08554 DESCRIPTION Construction Date: Source o Architect: Builder:	COMMON NAME: BLOCK/LOT 135/23		
	USGS QUAD: Bristol OWNER/ADDRESS: Sidney Bookbinder Estate, C/O John Dimon, Esg.	COUNTY: Burlington UTM REFERENCES: Zone/Easting/Northing	3 ton Zone/Easting/Northing 3-bay party wall ains a nd transom lights. d double door.
AGE			
ERIT	Construction Date:	Source of Date:	
Н Х	Architect:	Builder:	
IERSH	Style: vernacular	Form/Plan Type: 3-bay party wall	
1EW J	Number of Stories: 2		
OF N 09) 29	Foundation:		
0	Exterior Wall Fabric: plywood, building paper		
0FF 0862	Fenestration: assorted replacement fenestration	n	
	Roof/Chimneys: flat backward-sloping roof		
TECT W JER	Additional Architectural Description:		
AENT OF ENVIRONMENTAL PRC - CN 404, TRENTON, NE	shopfront with recessed central doorways, p The highly eccentric second floor has a gla	baneled bulkheads and transom lights.	<pre>HE: 135/23 mrlington NCES: Zone/Easting/Northing e: pe: 3-bay party wall pe: 3-bay party wall it retains a eads and transom lights.</pre>
		Map (Indicate North)	

-

SITING, BOUNDARY DESCRIPTION, AND RELATED STRUCTURES.
SURROUNDING ENVIRONMENT: Urban 🔀 Suburban 🗆 Scattered Buildings 🗆 Open Space 🗆 Woodland 🗔 Residential 🖾 Agricultural 🖾 Village 🗔 Industrial 🖾 Downtown Commerical 🗷 Highway Commercial 🗔 Other 🗔
SIGNIFICANCE:
-
ORIGINAL USE: commercial PRESENT USE: commercial
FHYSICAL CONDITION: Excellent Good Fair Poor REGISTER ELIGIBILITY: Yes Possible No Part of District
THREATS TO SITE: Roads Development Zoning Deterioration
No Threat 🖄 Other 🗖
COMMENTS:
KEY CONIRIBUTING CONTRIBUTING/CONDITIONAL NON-CONTRIBUTING X
REFERENCES:
Robert P. Guter, ACROTERION
RECORDED BY: Morristown, NJ DATE: March-July 1986 . Robert Thompson,
City of Burlington

2PF-054	NEW JERSEY DEPARTMENT OF ENVIRONMENTAL PROTECT THE OFFICE OF NEW JERSEY HERITAGE	TION
	INDIVIDUAL STRUCTURE SURVEY FORM	HISTORIC SITES INVENTORY NO. 0305-75
	HISTORIC NAME: LOCATION: 13 E. Broad St.	COMMON NAME: BLOCK/LOT
	MUNICIPALITY: City of Burlington USGS QUAD: Bristol OWNER/ADDRESS: Sidney Bookbinder Estate c/o John Dimon, Esq. Hornberger & Delaware Aves., Roebling, NJ 08	COUNTY: Burlington UTM REFERENCES: Zone/Easting/Northing 554
AGE	DESCRIPTION	· ·
RIT	Construction Date:	Source of Date:
E OF NEW JERSEY HERITAGE (609) 292 - 2023	Architect:	Builder:
JERS 023	Style: commercial vernacular	Form/Plan Type: single-bay party wall
NEW	Number of Stories: 3	
0F (09) 2	Foundation:	
OFFICE 08625 (6(Exterior Wall Fabric: painted common bond brick	
, OF 1 086	Fenestration: plate glass display window surmo multipaned sash	unted by polygonal bays
rion RSE'	Roof/Chimneys: flat	
W JE	Additional Architectural Description:	
ENVIRONMENTAL PROTECTION, CN 404, TRENTON, NEW JERSEY	The distinguishing feature of this buildi bay that rises from a fascia projection over to bay has 1/1 side windows, a center "picture wi- transoms: the 3rd story bay has its original p 4/1 sash at the sides. A simple wooden molded the bay from the brick facade. The storefront covering the original ground-floor cornice/fas original window panels and bulkheads. A hands	the display window. The 2nd story ndow". (not original) and multipaned aired sash (6/1) at the front, and cornice breaks to continue around has been altered by removing or cia arrangement, and replacing the ome shop door survives, with round-

The distinguishing feature of this building is a two-story shingled polygonal bay that rises from a fascia projection over the display window. The 2nd story bay has 1/1 side windows, a center "picture window". (not original) and multipaned transoms: the 3rd story bay has its original paired sash (6/1) at the front, and 4/1 sash at the sides. A simple wooden molded cornice breaks to continue around the bay from the brick facade. The storefront has been altered by removing or covering the original ground-floor cornice/fascia arrangement, and replacing the original window panels and bulkheads. A handsome shop door survives, with roundarched pane and smaller perimeter panes. A zinc/glass transom above storefront survives in good condition.




SHING, BOUDAR +	OUSURIE HOIS, ADD 2012	ALL ALCONTING			
		dential 🗖	Scattered Agricultural C Commercial C	l Buildings 🔲 Village 🗔 Other 🗔	
SIGNIFICANCE:					
				•	
PHYSICAL CONDITIO REGISTER ELIGIBILI	mercial/residential N: Excellent () TY: Yes () Pos Roads () Develop No Threat (2) Of	Good 🗆 Fa sible 🗆 No pment 🗆 2	nir 🖾 Poor 🗔 D 🗔 Part of D	istrict	sidenti
KEY CON	IIRIBUI'ING X	CONTREBUTING	CONDITIONAL	N(N-CONTRI	BUTTING_
REFERENCES:					
				-	
RECORDED BY Morr	<u>rt P. Guter, ACROTE</u> istown, NJ	RION,	DATE: March-Ju	1v 1986	<u></u>
Robe	rt Thompson,	L	ALL INCLUTION	., .,	•
City	of Burlington				

)PF-054 7 /82	NEW JERSEY DEPARIMENT OF ENVIRONMENTAL PROTECT THE OFFICE OF NEW JERSEY HERITAGE INDIVIDUAL STRUCTURE SURVEY FORM	HISTORIC SITES INVENTORY NO. 0305-76
	HISTORIC NAME: Rosenfeld Building LOCATION: 353 High St.	COMMON NAME: BLOCK/LOT 135/2
	MUNICIPALITY: City of Burlington USGS QUAD: Bristol OWNER/ADDRESS: William Burris Moorestown-Mt. Laurel Rds. Mt. Laurel, NJ 08054	COUNTY: Burlington UTM REFERENCES: Zone/Easting/Northing
AGE	DESCRIPTION	·
HERITAGE	Construction Date: 1941	Source of Date: Architect's plans and date stone in facade
	Architect: Walter Thomas Williams, NYC	Builder:
JERSEY (023	Style: Art Moderne	Form/Plan Type:
OFFICE OF NEW JEF 8625 (609) 292 - 2023	Number of Stories: 2	
3 OF 609) 2	Foundation:	
FFICE	Exterior Wall Fabric:	
• I	Fenestration: 4/1 sash and plate glass display	windows
TION, ERSEY	Roof/Chimneys: flat	
IENT OF ENVIRONMENTAL PROTECTION, CN 404, TRENTON, NEW JERSEY	Additional Architectural Description: Seven bays (defined a seven bays) (defined a seven bays) (defined a seven below of the building rectangular glass-block insert turns the corner of 2 windows) terminates the facade on High Striglass veneer seen in early photos has disappear pent roof. These alterations, and blatantly in the 'streamline' design	ng; a curved bay with a second-floor r; and a larger bay (with 3 instead reet. Most of the black structural red, replaced by an implausible curved
r of		
IEN	• •	
		Map (Indicate North)


III Ħ 11 مرادا

SEE CONTINUATION SHEET

·
SURROUNDING ENVIRONMENT: Urban 🖾 Suburban 🗔 Scattered Buildings 🗔
Open Space 🗆 Woodland 🗆 Residential 🖾 Agricultural 💭 Village 🗆 Industrial 🗔 Downtown Commerical 🖾 Highway Commercial 🗔 Other 🗔
SIGNIFICANCE:
Jacob Rosenfeld was one of downtown Burlington's most enter- prising entrepreneur builders.
Although not a distinguished example of its kind in a lager
sphere, the Rosenfeld Building is 'Key'' in the district because
of the way it expresses 1940s optimism and energy in built
form, and functions as the only example of true modernism downtown. Architect's plans indicate that this was, to a large
degree, a standard company building of the Liggett Drug Store
Chain.
ORIGINAL USE: commercial/office PRESENT USE:commercial/office/
PHYSICAL CONDITION: Excellent 🛛 Good 🗆 Fair 🗆 Poor 🗆 residential
REGISTER ELIGIBILITY: Yes Possible No Part of District 🖾 THREATS TO SITE: Roads Development Zoning Deterioration
No Threat 🖾 Other 🗆
COMMENTS:
KEY X CONTRIBUTING CONTRIBUTING/CONDITIONAL NON-CONTRIBUTING
REFERENCES:
Burlington CBD Survey
Robert P. Guter, ACROTERION,
RECORDED BY: Morristown, NJ DATE: March-July 1986
Robert Thompson, City of Burlington
orey or burringcon







Rosenfeld Building 353 High Street

ca. 1950

F-054 32	NEW JERSEY DEPARTMENT OF ENVIRONMENTAL PROTEC THE OFFICE OF NEW JERSEY HERITAGE	
	INDIVIDUAL STRUCTURE SURVEY FORM	HISTORIC SITES INVENTORY NO. 0305-77
	HISTORIC NAME: McCrory's LOCATION: 351 High St.	COMMON NAME: BLOCK/LOT 135/20
	MUNICIPALITY: City of Burlington USGS QUAD: Bristol OWNER/ADDRESS: Nicholas Abate 1055 Windlass Dr. Manahawkin, NJ 08050	COUNTY: Burlington UTM REFERENCES: Zone/Easting/Northing
- AUC	DESCRIPTION	· ·
HERLIAUS	Construction Date: ca. 1925, renovations c. 1955	Source of Date: Stylistic and photo documentation
ΈY	Architect:	Builder: Robert Hunt, 1950's renovations
W JERSEY - 2023	Style: 4th rate International-Style-Main Street-Slick Number of Stories: 2	Form/Pian Type: flat-roofed block
NEW 292 - :	Number of Stoffes. 2	
E OF NE (609) 292	Foundation:	
0	Exterior Wall Fabric: Enameled panels	
0	Fenestration: Aluminum framed display windows	
ENTAL PROTECTION, ENTON, NEW JERSEY	Roof/Chimneys: flat	
DTEC	Additional Architectural Description:	
PRC I. NE	· · · · ·	
TAL		
MEN REN		
/IRONME 404, TRI		
ENVIH CN 41		· · ·
9 H C		
ENT OF ENVIRONM CN 404, TR		-
బ ∎		
1		Map (Indicate North)
		SEE CONTINUATION SHEET
M	CRORYS	· •
IV.		As a second s
mere -		
<u>.</u>		-
	The second se	

•

100

(1900-100 - S - S - S - S

Ţ

0

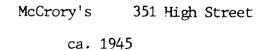
	ART DETERIPTION, AGD 10	24.3444.5 (14.25)			
1		an a	a a a a a a a a a a a a a a a a a a a	an a	n an Alfred States and Alfred
SURROUNDING Open Space	ENVIRONMENT: Urban Woodland C R Downtown Commerical	esidential 🔲	ban 🗆 Scatt Agricultural 🕻 vay Commercial 🗖]
SIGNIFICANCE					
	building is reflectiv s facade as a sign fas		50's penchant f	or using	
			e s		
REGISTER ELIC	DIFION: Excellent IBILITY: Yes TE: Roads Deve	Possible 🗖	Fair 🗖 🛛 Poo	of District 🗖	/residential
	CONTRIBUTING	CONTRIBUT	ING/CONDETIONAL	NON-CC	NIRIBUI'ING
REFERENCES :					
Burling	ton CBD Survey				
RECORDED BY	Robert P. Guter, AC Morristown, NJ Robert Thompson, City of Burlington	ROTERION,	DATE: March-	-July 1986	

United States Department of the Interior National Park Service **National Register of Historic Places Inventory**—Nomination Form Individual Structure Continuation sheet Survey Form llem number Page 0305-77 3-12-25 · M=CRORY'S · 5-10-25

OMB No. 1074-0018 Exp. 10-31-84

NPS Form 10:000.8

(1.82)



NEW JERSEY DEPARTMENT OF ENVIRONMENTAL PROTECT THE OFFICE OF NEW JERSEY HERITAGE INDIVIDUAL STRUCTURE SURVEY FORM	TION HISTORIC SITES INVENTORY NO. 0305- 78
HISTORIC NAME: LOCATION: 347-349 High Street	COMMON NAME: BLOCK/LOT 135/19
MUNICIPALITY: City of Burlington USGS QUAD: Bristol OWNER/ADDRESS: A.B.O.B. P.O. Box 251 Delanco, NJ 08075	COUNTY: Burlington UTM REFERENCES: Zone/Easting/Northing
DESCRIPTION	
Construction Date:	Source of Date:
Architect:	Builder:
Style: vernacular Second Empire	Form/Plan Type: 4-bay double-pile, party wall
Number of Stories: 2 1/2	
Foundation:	
Exterior Wall Fabric: painted brick laid up in co	mmon bond
Fenestration: 2/2 sash, set in segmental - arch	ed surrounds
DESCRIPTION Construction Date: Source of Date: Architect: Builder: Style: vernacular Second Empire Form/Plan Type: 4-bay doubl party wall Number of Stories: 2 1/2 Foundation: Exterior Wall Fabric: painted brick laid up in common bond Fenestration: 2/2 sash, set in segmental – arched surrounds Roof/Chimneys: Asphalt shingles mansard with curbing, 3 gabled dormers an chimneys Additional Architectural Description: Ground floor gutted and undergoing re storation	
Ground floor gutted and undergo	ing restoration
	Map (Indicate North)
	THE OFFICE OF NEW JERSEY HERITAGE INDIVIDUAL STRUCTURE SURVEY FORM HISTORIC NAME: LOCATION: 347-349 High Street MUNICIPALITY: City of Burlington USCS QUAD: Bristol OWNER/ADDRESS: A.B.O.B. Delanco, NJ 08075 DESCRIPTION Construction Date: Architect: Style: vernacular Second Empire Number of Stories: 2 1/2 Foundation: Exterior Wall Fabric: painted brick laid up in ccc Fenestration: 2/2 sash, set in segmental – arch Roof/Chimneys: Asphalt shingles mansard with c chimneys Additional Architectural Description: Ground floor gutted and undergo

SURROUNDING ENVIRONMENT: Urban 🖄 Suburban 🗔 Scattered Buildings 🗔
Open Space 🔲 Woodland 🖾 Residential 🖾 Agricultural 🖾 Village 🗖
Industrial 🔲 Downtown Commerical 🖾 Highway Commercial 🗔 Other 🗔
SIGNIFICANCE:
The district did not undergo a significant expansion during the
years when the Second Empire style enjoyed peak popularity, so its incidence here is not high. In vernacular examples like this, the
mansard roof is virtually the only high style identifier.
ORIGINALUSE: commercial/residential PRESENTUSE: commercial/residential
PHYSICAL CONDITION: Excellent Good Fair Poor Poor REGISTER ELIGIBILITY: Yes Possible No Part of District
THREATS TO SITE: Roads Development Zoning Deterioration No Threat S Other
COMMENTS:
"Contributing" status depends on results of current restoration This is a carefully planned tax act project.
"Contributing" status depends on results of current restoration This is a carefully planned tax act project.
"Contributing" status depends on results of current restoration
<pre>''Contributing' status depends on results of current restoration This is a carefully planned tax act project. KEY CONTRIBUTING CONTRIBUTING/CONDITIONAL _X NON-CONTRIBUTING</pre>
<pre>''Contributing' status depends on results of current restoration This is a carefully planned tax act project. KEY CONTRIBUTING CONTRIBUTING/CONDITIONAL _X NON-CONTRIBUTING</pre>
"Contributing" status depends on results of current restoration This is a carefully planned tax act project. KEY CONTRIBUTING CONTRIBUTING/CONDITIONAL _X NON-CONTRIBUTING
<pre>''Contributing'' status depends on results of current restoration This is a carefully planned tax act project. KEY CONIRIBUTING CONIRIBUTING/CONDITIONALX NON-CONIRIBUTINS REFERENCES: References: Robert F. Guter, ACROTERION,</pre>
<pre>''Contributing'' status depends on results of current restoration This is a carefully planned tax act project. KEY CONTRIBUTING CONTRIBUTING/CONDITIONALX NON-CONTRIBUTING_ REFERENCES:</pre>


)PF-054 1/82	NEW JERSEY DEPARTMENT OF ENVIRONMENTAL PROTE THE OFFICE OF NEW JERSEY HERITAGE INDIVIDUAL STRUCTURE SURVEY FORM	TION HISTORIC SITES INVENTORY NO. 0305-79	
	HISTORIC NAME: LOCATION: 345 High Street	COMMON NAME: ^{Burlington} House BLOCK/LOT 135/18	
	MUNICIPALITY: City of Burlington USGS QUAD: Bristol OWNER/ADDRESS: Francisco Burgos 12 W. Union St. Burlington, NJ	COUNTY: Burlington UTM REFERENCES: Zone/Easting/Northing	
AG1	DESCRIPTION	· ·	
HERITAGE	Construction Date:	Source of Date:	
	Architect:	Builder:	
JERSEY 023	Style: commercial vernacular	Form/Plan Type: 2-bay party wall	
CE OF NEW (609) 292 - 2	Number of Stories: 3		
	Foundation:		
	Exterior Wall Fabric:		
0FFI 08625	Fenestration: 2/2 sash; multipaned shop windo	W	
TION, RSEY	Roof/Chimneys: front-to-back slope, brackete	d cornice	
TEC W JE	Additional Architectural Description:		
/IRONMENTAL PROTECTION, 404, TRENTON, NEW JERSEY	The original vertical impres degraded by a ground-floor mask stone veneer.	sion of this building has been of pent-roof and uncoursed	
4T OF ENVIRONM CN 404, TF			



SHING, BOUND TRY DUSTRIPHOES, AND RELATED STEECTURES:
SURROUNDING ENVIRONMENT: Urban Suburban Scattered Buildings Open Space Woodland Residential Agricultural Village Industrial Downtown Commerical Ilighway Commercial Other D
SIGNIFICANCE:
ORIGINAL USE: commercial/residential PRESENT USE: commercial/residential PHYSICAL CONDITION: Excellent □ Good ⊠i Fair □ Poor □ REGISTER ELIGIBILITY: Yes □ Possible □ No □ Part of District ☑ THREATS TO SITE: Roads□ Development □ Zoning □ Deterioration □
No Threat 🖾 Other 🗆
KEY CONTREBUTING X CONTREBUTING/CONDITIONALNON-CONTREBUTING
REFERENCES:
Robert P. Guter, ACROTERION, RECORDED BY: Morristown, NJ DATE: March-July 1986
Robert Thompson,
City of Burlington

)PF-054 1/82	NEW JERSEY DEPARTMENT OF ENVIRONMENTAL PROTEC THE OFFICE OF NEW JERSEY HERITAGE INDIVIDUAL STRUCTURE SURVEY FORM	TION HISTORIC SITES INVENTORY NO. 0305–80
	HISTORIC NAME: LOCATION: 339 High Street MUNICIPALITY: City of Burlington USGS QUAD: Bristol OWNER/ADDRESS: Anthony Spinuzza same	COMMON NAME: BLOCK/LOT 135/16 COUNTY: Burlington UTM REFERENCES: Zone/Easting/Northing
HERITAGE	DESCRIPTION	Courses of Dotter
ERJ	Construction Date:	Source of Date:
1	Architect:	Builder:
I JERSEY 2023	Style: Federal	Form/Plan Type: 3-bay double pile
NEW 292 - 2(Number of Stories: 3	
0F 09)2	Foundation:	
8	Exterior Wall Fabric: stucco	
õ	Fenestration:	
'ECTION, JERSEY	Roof/Chimneys: Asphalt-shingled gable with mo	olded wooden cornice and architrave
	Additional Architectural Description:	

The best surviving features are the delicate architrave and the round-arched dormer with returns and multipaned sash. The first floor, from below the second-floor windows to the ground, has been thoroughly altered with the blandest of shopfront elements, ca. 1960



SURROUNDING ENVIRONMENT: Urban 🖾 Suburban 🖾 Scattered Buildings 🗆 Open Space 🗔 Woodland 🗔 Residential 🗔 Agricultural 🗔 Village 🗔
Open Space 🔲 Woodland 🔲 Residential 🗍 Agricultural 🛄 Village 🗋 Industrial 🔲 Downtown Commerical 🖾 Highway Commercial 🗔 Other 🗔
SIGNIFICANCE:
Another example of a good Federal survivor, this building is one
of the many 3-bay houses that create the basic visual identity
of the district.
residential
ORIGINAL USE: residential PRESENT USE: commercial/residential PHYSICAL CONDITION: Excellent 🗆 Good 🖾 Fair 🗔 Poor
REGISTER ELIGIBILITY: Yes \square Possible \square No \square Part of District \square
THREATS TO SITE: Roads Development 🗆 Zoning 🗆 Deterioration 🗆
No Threat 🗷 Other 🗆
COMMENTS:
Improved signage will help.
KEY CONTRIBUTING X CONTRIBUTING/CONDITIONALNON-CONTRIBUTING
REFERENCES:
Robert P. Guter, ACROTERION,
RECORDED BY: Morristown, NJ DATE: March-July 1986
Robert Thompson, City of Burlington
or of builting on

)PF-054 1/82	NEW JERSEY DEPARTMENT OF ENVIRONMENTAL PROTEC THE_OFFICE_OF_NEW_JERSEY_HERITAGE INDIVIDUAL STRUCTURE SURVEY FORM	TION HISTORIC SITES INVENTORY NO. 0305-81
	HISTORIC NAME: LOCATION: 337 High Street	COMMON NAME: BLOCK/LOT 135/14A,15
	MUNICIPALITY: City of Burlington USGS QUAD: Bristol OWNER/ADDRESS: Ms. Florence Kapoor 57 Clearwater Dr. Willingboro, NJ 08046	COUNTY: Burlington UTM REFERENCES: Zone/Easting/Northing
AGE	DESCRIPTION	·
HERITAGE	Construction Date:	Source of Date:
	Architect:	Builder:
JERSEY 1023	Style:	Form/Plan Type:
NEW 292 - 2	Number of Stories:	
40 160	Foundation:	
<u> </u>	Exterior Wall Fabric:	
0FFJ 08625	Fenestration:	
TON, RSEY	Roof/Chimneys:	
TECT W JEI	Additional Architectural Description:	
/IRONMENTAL PROTECTION, 404, TRENTON, NEW JERSEY	All that remains of this two-story a banal late-20th-century storefront is a sy fenestration covered.	gabled building above its withetic-sided facade, all
ENVIR CN 40		
01: F		
MENT		
NEW JERSEY DEPARTMENT OF ENVIRON CN 404, T		Map (Indicate North)
IBL WEW JET		COUNTRY
		ALCEN / JE

SITING, BOUNDARY DI PRETION, ALLO RELATED STRUCTURES.
SURROUNDING ENVIRONMENT: Urban 🖾 Suburban 🖾 Scattered Buildings 🗆
Open Space Woodland Residential Agricultural Village Industrial Downtown Commerical Highway Commercial Other
SIGNIFICANCE:
SIGNIFICANCE
· ·
ORIGINAL USE: commercial PRESENT USE: commercial
PHYSICAL CONDITION: Excellent 🗆 Good 🗆 Fair 🖾 Poor 🗖
REGISTER ELIGIBILITY: Yes Possible No Part of District THREATS TO SITE: Roads Development Zoning Deterioration
No Threat \square Other \square COMMENTS:
Although this building looks mummified in its present
state, rehabilitation is probably feasible.
KEY CONTREBUTING CONTREBUTING/CONDITIONAL X NON-CONTREBUTING
REFERENCES:
\cdot
Robert P. Guter, ACROIERION
RECORDED BY: Morristown, NJ DATE: March-July 1986 . Robert Thompson,
City of Burlington

7/82	NEW JERSEY DEPARTMENT OF ENVIRONMENTAL PROTEC THE OFFICE OF NEW JERSEY HERITAGE INDIVIDUAL STRUCTURE SURVEY FORM	HISTORIC SITES INVENTORY NO. 0305-82
	HISTORIC NAME: LOCATION: 335 High Street	COMMON NAME: BLOCK/LOT 135/14 & 14B
	MUNICIPALITY: City of Burlington USGS QUAD: Bristol OWNER/ADDRESS: Anthony Conda same	COUNTY: Burlington UTM REFERENCES: Zone/Easting/Northing
JERSEY HERITAGE 0023	DESCRIPTION	
HERI	Construction Date:	Source of Date:
SEY	Architect:	Builder:
JER 2023	Style: probably vernacular Federal	Form/Plan Type: 4-bay party wall
NEW 292 -	Number of Stories: 2 1/2	
OFFICE OF NEW JER 08625 (609)292.2023	Foundation:	
FICE 25 (i	Exterior Wall Fabric: stucco and brick	
	Fenestration: display windows and shuttered 2nd	d floor windows
rection, <i>N</i> Jersey	Roof/Chimneys: standing-seam metal gable wit profile brick chimney Additional Architectural Description:	th 2 segmental dormers and thin
F OF ENVIRONMENTAL PROTECTION, CN 404, TRENTON, NEW JERSEY	Shop level is altered with brickface windows. Facade is divided in two by bric 2nd floor windows have lost nearly half th lintels that resemble cardboard cutout mus	ckface "pilaster strips". Original heir height and are finished with
LOF		Map (Indicate North)
	City Office Outfilters	

SITING, BOUNDARY DESCRIPTION, AND RELATED STRUCTURES:
SURROUNDING ENVIRONMENT: Urban Suburban Scattered Buildings Open Space Woodland Residential Agricultural Village Industrial Downtown Commerical Ilighway Commercial Other
SIGNIFICANCE:
ORIGINAL USE: commercial/residential PRESENT USE: commercial PHYSICAL CONDITION: Excellent Good Fair Poor REGISTER ELIGIBILITY: Yes Possible No Part of District THREATS TO SITE: Roads Development Zoning Deterioration No Threat Other Threat Threat
Basic form, size and roof shape contribute positively to the district and suggest the potential for restoration/rehabilitation.
KEY CONTRIBUTING X CONTRIBUTING/CONDITIONAL NON-CONTRIBUTING
REFERENCES:
Robert P. Guter, ACROTERION,
RECORDED BY: Morristown, NJ DATE: March-July 1986 . City of Burlington, Robert Thompson

)PF-054 7/82	NEW JERSEY DEPARTMENT OF ENVIRONMENTAL PROTEC THE OFFICE OF NEW JERSEY HERITAGE INDIVIDUAL STRUCTURE SURVEY FORM	TION HISTORIC SITES INVENTORY NO. 0305– 83
	HISTORIC NAME: LOCATION: 333 High Street	COMMON NAME: BLOCK/LOT 135/ 13
	MUNICIPALITY: City of Burlington USGS QUAD: Bristol OWNER/ADDRESS: George Bailey same	COUNTY: Burlington UTM REFERENCES: Zone/Easting/Northing
AGE	DESCRIPTION	
HERITAGE	Construction Date:	Source of Date:
	Architect:	Builder:
W JERSEY - 2023	Style: vernacular Federal	Form/Plan Type: 1-bay party wall
NEW .	Number of Stories: 2 1/2	•
0F 1 09) 29	Foundation:	
OFFICE OF NE 08625 (609) 292	Exterior Wall Fabric: Flemish bond brick	
	Fenestration: 6/6 sash, multipaned shop window	
ECTION, JERSEY	Roof/Chimneys: standing-seam metal gable with brick chimney and one segmental Additional Architectural Description:	
IENTAL PROTECTION, RENTON, NEW JERSEY	Recently restored shopfront include with console brackets, brick bulkhead and door.	
T OF ENVIRONM CN 404, TR		
		Map (Indicate North)

Ĺ.

E

1¢

C

SURROUNDING ENVIRONMENT: Urban 🖾 Suburban 🖾 Scattered Buildings 🗔
Open Space Woodland Residential Agricultural Village Industrial Downtown Commerical Highway Commercial Other
SIGNIFICANCE:
Despite ground-floor alterations, this section of the larger Federal-era block is an important part of the district because of its repetitive, scale-giving quality.
ORIGINAL USE: commercial /office PRESENT USE: commercial PHYSICAL CONDITION: Excellent Good Fair Poor REGISTER ELIGIBILITY: Yes Possible No Part of District S THREATS TO SITE: Roads Development Zoning Deterioration No No Threat S Other Deterioration S
COMMENTS:
#333 and 335 appear to have once been a single 5-bay structure even though 333 is a separate and later addition to an existing facade.
KEY CONTRIBUTING X CONTRIBUTING/CONDITIONAL NON-CONTRIBUTING
REFERENCES:
Robert P. Guter, ACROTERION, RECORDED BY: Morristown, NJ DATE: March-July 1986
Robert Thompson, City of Burlington

)PF-054 7/82	NEW JERSEY DEPARTMENT OF ENVIRONMENTAL PROTEC THE OFFICE OF NEW JERSEY HERITAGE		
	INDIVIDUAL STRUCTURE SURVEY FORM	HISTORIC SITES INVENTORY NO. 0305–84	
	HISTORIC NAME: Wetherill/Bishop Homestead LOCATION: 331 High Street	COMMON NAME: BLOCK/LOT 135/12	
	MUNICIPALITY: City of Burlington USGS QUAD: Bristol OWNER/ADDRESS: John Conroy same	COUNTY: Burlington UTM REFERENCES: Zone/Easting/Northing	
AGE	DESCRIPTION	New Jersey Wills pg. 6511C-	
RIT	Construction Date: ca. 1700; alterations	6516C, New Jersey State Source of Date: Archives, Trenton, NJ and	
JERSEY HERITAGE 023	ca. 1880, 1920 Architect: extant by 1748	Builder: photo documentation	
	Style:	Form/Plan Type: 2-bay party wall	
NEW 192-2	Number of Stories: 2 1/2		
0F 09) 2	Foundation:		
FICE 25 ((Exterior Wall Fabric: Flemish bond brick; some 'checkerbond'.		
OFFICE 08625 (6(Fenestration: 2/2 wood sash and 6-panel windows; artificial shutters		
TION	Roof/Chimneys: asphalt side-gabled roof; no visible chimneys		
TEC W JE	Additional Architectural Description:		
T OF ENVIRONMENTAL PROTECTION, CN 404, TRENTON, NEW JERSEY	Projecting shopfront with recessed Bulkheads have been cemented.	central doorway, transom.	
VMEN TREN			
VIRONME 404, TRI			
CN L			
τo			
		Map (Indicate North)	

11 Y" Gi ini. TIP 34 25


SURROUNDING ENVIRONMENT: Urban 🖾 Suburban 🗆 Scattered Buildings 🗆 Open Space 🗆 Woodland 🗔 Residential 🗔 Agricultural 🗔 Village 🗔 Industrial 🔲 Downtown Commerical 🖾 Highway Commercial 🗔 Other 🗔
SIGNIFICANCE:
This is the original homestead of the Wetherill family, one of the Delaware Valley's most distinguished families.
The forces of change on the downtown streetscape can be clearly read on this building.
ORIGINAL USE: residential PRESENT USE: office PHYSICAL CONDITION: Excellent Good Fair Poor REGISTER ELIGIBILITY: Yes Possible No Part of District T THREATS TO SITE: Roads Development Zoning Deterioration No Threat Other Comments:
KEY CONTRIBUTING X CONTRIBUTING/CONDITIONAL NON-CONTRIBUTING
REFERENCES:
Burlington CBD Survey
Robert P. Guter, ACROTERION,
RECORDED BY: Morristown, NJ DATE: March-July 1986 . Robert Thompson, City of Burlington

)54	NEW JERSEY DEPARTMENT OF ENVIRONMENTAL PROTECT THE OFFICE OF NEW JERSEY HERITAGE INDIVIDUAL STRUCTURE SURVEY FORM	HISTORIC SITES INVENTORY NO. 0305-85	
	HISTORIC NAME: Burlington Loan and Trust Co.	COMMON NAME: Stephan Insurance Agency	
	LOCATION: 327-329 High Street Building MUNICIPALITY: City of Burlington USGS QUAD: Bristol OWNER/ADDRESS: Louis J. Stephan	BLOCK/LOT 135/11 COUNTY: Burlington UTM REFERENCES: Zone/Easting/Northing	
	same	Done/ Dusting, Nor thing	
	DESCRIPTION	Source of Date: Burlington. pg. 337–338.	
	Construction Date: 1907; alterations 1975		
	Architect: Henry Armitt Brown (?)	Builder:	
5023	Style: Demented neo-Colonial Revival	Form/Plan Type: ?	
92 - 2	Number of Stories: 2		
(609) 292 - 2023	Foundation:	• •	
	Exterior Wall Fabric: brickface and wood shingle		
08625	Fenestration: multipaned display windows and 6/6 sash		
RSEY	Roof/Chimneys: false shingle roof with alumin	um-shuttered "dormers"	
ENTON, NEW JERSEY	Additional Architectural Description:		
Z, NE		·	
NTO			
404, TR			
CN			
K		Map (Indicate North)	
and the second secon		SEE CONTINUATION SHEET	
11.21			
		-	

a barrante

-

SURROUND Open Space Industrial [
SIGNIFICAN	NCE:
	This building furnished a good example of the violence done to downtown buildings as a result of misguided efforts to create a "colonial" motif. See Vol. III of the Burlington CBD Survey for a view of the original facade.
REGISTER I	CONDITION: Excellent Good G Fair Poor C ELIGIBILITY: Yes Possible No S Part of District C
PHYSICAL (CONDITION: Excellent Good Fair Poor ELIGIBILITY: Yes Possible No Part of District C O SITE: Roads Development Zoning Deterioration No Threat Other C
PHYSICAL (REGISTER I THREATS T COMMENTS	CONDITION: Excellent Good Fair Poor ELIGIBILITY: Yes Possible No Part of District O SITE: Roads Development Zoning Deterioration No Threat Other : This simplistic approach to "Colonial" styling degrades ligh Streets genuine Federal heritage.
PHYSICAL (REGISTER I THREATS T	CONDITION: Excellent Good Fair Poor C ELIGIBILITY: Yes Possible No Part of District C O SITE: Roads Development Zoning Deterioration No Threat Other C : This simplistic approach to "Colonial" styling degrades
PHYSICAL (REGISTER I THREATS T COMMENTS	CONDITION: Excellent G Good Fair Poor C ELIGIBILITY: Yes Possible No Part of District C O SITE: Roads Development Zoning Deterioration C No Threat Other C : This simplistic approach to "Colonial" styling degrades ligh Streets genuine Federal heritage. CONTRIBUTING CONTRIBUTING/CONDITIONAL NON-CONTRIBUTI
PHYSICAL C REGISTER I THREATS T COMMENTS F	CONDITION: Excellent G Good Fair Poor C ELIGIBILITY: Yes Possible No Part of District C O SITE: Roads Development Zoning Deterioration C No Threat Other C : This simplistic approach to "Colonial" styling degrades ligh Streets genuine Federal heritage. CONTRIBUTING CONTRIBUTING/CONDITIONAL NON-CONTRIBUTI
PHYSICAL C REGISTER I THREATS T COMMENTS F KEY	CONDITION: Excellent G Good Fair Poor C ELIGIBILITY: Yes Possible No Part of District C O SITE: Roads Development Zoning Deterioration C No Threat Other C : This simplistic approach to "Colonial" styling degrades ligh Streets genuine Federal heritage. CONTRIBUTING CONTRIBUTING/CONDITIONAL NON-CONTRIBUTI
PHYSICAL C REGISTER I THREATS T COMMENTS F KEY	CONDITION: Excellent G Good Fair Poor C ELIGIBILITY: Yes Possible No Part of District C O SITE: Roads Development Zoning Deterioration C No Threat Other C : This simplistic approach to "Colonial" styling degrades ligh Streets genuine Federal heritage. CONTRIBUTING CONTRIBUTING/CONDITIONAL NON-CONTRIBUTI



325 High Street

327-329 High Street 331 High Street

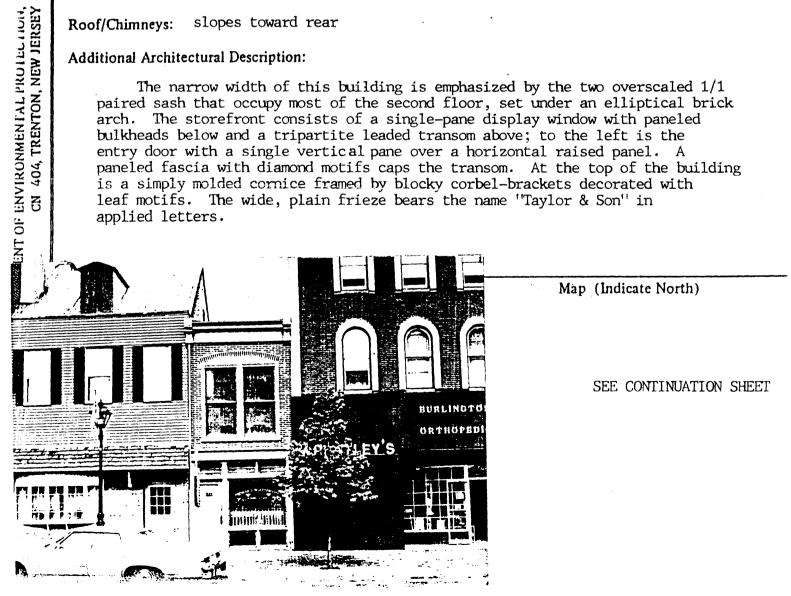
054 2	NEW JERSEY DEPARTMENT OF ENVIRONMENTAL PROTECTION THE OFFICE OF NEW JERSEY HERITAGE		
[INDIVIDUAL STRUCTURE SURVEY FORM	HISTORIC SITES INVENTORY NO. 0305-86	
	HISTORIC NAME: Dunn's Department Store LOCATION:	COMMON NAME: BLOCK/LOT 135/10	
	MUNICIPALITY: City of Burlington USGS QUAD: Bristol OWNER/ADDRESS: Billy J. Wheatley P.O. Box 310	COUNTY: Burlington UTM REFERENCES: Zone/Easting/Northing	
ł	Burlington, NJ 08016 DESCRIPTION		
	Construction Date:	Source of Date:	
		- · · · · ·	
	Architect:	Builder:	
2023	Style: Italianate commercial vernacular	Form/Pian Type: 4-bay party wall	
92 -	Number of Stories: 3		
(609) 292 - 2023	Foundation:		
· · ·	Exterior Wall Fabric: Pressed brick both buff and	d red, with knife-edge joints	
08625	Fenestration: 1/1 round arched windows in rais	sed buff brick surrounds	
RENTON, NEW JERSEY	Roof/Chimneys: slight backward slope		
	Additional Architectural Description: Facade is article brick surround. The wooden cornice has for bearing the name 'Wheatley'', and a frieze has been entirely obscured by vertical wood windows.	our console brackets, a central lunette of raised panels. The shopfront	
404, T			
J.S.			
5			
	N		
		Map (Indicate North)	
	MHRATLEY AND		
- 1		the second s	
-Linut			
117			
	BURLINDTON BURLINDTON AL		
F	ORTHOPEDIC SELVICE		
-			
Ļ			

ter and the second s SURROUNDING ENVIRONMENT: Urban 🖾 Suburban 🗆 Scattered Buildings Woodland 🗌 Residential 🗌 Agricultural 🗌 Village 🗖 Open Space 🗖 Downtown Commerical 🖾 👘 Highway Commercial 🗖 Other 🗖 Industrial 🗖 SIGNIFICANCE: This representative Italianate building reflects the later development of the District. commercial/residential PRESENT USE: commercial/residential ORIGINAL USE: Excellent 🗆 Good 🗆 Fair 🖾 Poor 🗖 PHYSICAL CONDITION: REGISTER ELIGIBILITY: Yes Possible No 🗖 Part of District 🗵 Zoning \Box Deterioration \Box Roads 🗖 Development THREATS TO SITE: No Threat \mathbf{X} Other \Box COMMENTS: Restoration is possible. KEY _____ CONTRIBUTING X CONTRIBUTING/CONDITIONAL ____ NON-CONTRIBUTING **REFERENCES:** Robert P. Guter, ACROTERION, Morristown, NJ RECURDED BY: DATE: March-July 1986 Robert Thompson, City of Burlington

054 82	NEW JERSEY DEPARTMENT OF ENVIRONMENTAL PROTECTION		
	THE OFFICE OF NEW JERSEY HERITAGE INDIVIDUAL STRUCTURE SURVEY FORM	HISTORIC SITES INVENTORY NO. 0305-87	
	HISTORIC NAME: Taylor & Son LOCATION: 321 High Street	COMMON NAME: Thomas J. Scattergood, Esq. BLOCK/LOT 135/9	
	MUNICIPALITY: City of Burlington USGS QUAD: Bristol OWNER/ADDRESS: Thomas Scattergood, Esq. P.O. Box 602 Burlington, NJ 08016	COUNTY: Burlington UTM REFERENCES: Zone/Easting/Northing	
Ī	DESCRIPTION	·	
08625 (609) 292 • 2023	Construction Date: ca. 1882	Source of Date: interview with owner	
	Architect:	Builder:	
	Style: Commercial vernacular	Form/Plan Type: 1-bay party wall	
	Number of Stories: 2		
(60) 2	Foundation:		
	Exterior Wall Fabric: common bond brick above frame storefront		
ENVIRONMENTAL PROTECTION, ULI CN 404, TRENTON, NEW JERSEY 0862	Fenestration: see below		
	Roof/Chimneys: slopes toward rear		
	Additional Architectural Description:		
	The narrow width of this building is emphasized by the two overscaled 1/1 paired sash that occupy most of the second floor, set under an elliptical brick arch. The storefront consists of a single-pane display window with paneled bulkheads below and a tripartite leaded transom above; to the left is the entry door with a single vertical pane over a horizontal raised panel. A paneled fascia with diamond motifs caps the transom. At the top of the building is a simply molded cornice framed by blocky corbel-brackets decorated with leaf motifs. The wide, plain frieze bears the name "Taylor & Son" in		

Additional Architectural Description:

The narrow width of this building is emphasized by the two overscaled 1/1paired sash that occupy most of the second floor, set under an elliptical brick arch. The storefront consists of a single-pane display window with paneled bulkheads below and a tripartite leaded transom above; to the left is the entry door with a single vertical pane over a horizontal raised panel. A paneled fascia with diamond motifs caps the transom. At the top of the building is a simply molded cornice framed by blocky corbel-brackets decorated with leaf motifs. The wide, plain frieze bears the name "Taylor & Son" in applied letters.



SURROUNDING ENVIRONMENT: Urban I Suburban Scattered Buildings Open Space Woodland Residential Agricultural Village Industrial owntewn Commercal I Highway Commercial Other Other SIGNIFICANCE: Built for Joshua Taylor. an entrepreneur with enough guile to sell both insurance and tombstones. The large scale and small size of this building give it an eccentric but peculiarly pleasing character that enlivens the streetscape.
Open Space Woodland Residential Agricultural Village Industrial Towntown Commercial Highway Commercial Other SIGNIFICANCE: Built for Joshua Taylor. an entrepreneur with enough guile to sell both insurance and tombstones. The large scale and small size of this building give it an eccentric but peculiarly pleasing character that enlivens
Open Space Woodland Residential Agricultural Village Industrial Towntown Commercial Highway Commercial Other SIGNIFICANCE: Built for Joshua Taylor. an entrepreneur with enough guile to sell both insurance and tombstones. The large scale and small size of this building give it an eccentric but peculiarly pleasing character that enlivens
Open Space Woodland Residential Agricultural Village Industrial Towntewn Commercial Highway Commercial Other SIGNIFICANCE: Built for Joshua Taylor. an entrepreneur with enough guile to sell both insurance and tombstones. The large scale and small size of this building give it an eccentric but peculiarly pleasing character that enlivens
SIGNIFICANCE: Built for Joshua Taylor, an entrepreneur with enough guile to sell both insurance and tombstones. The large scale and small size of this building give it an eccentric but peculiarly pleasing character that enlivens
Built for Joshua Taylor. an entrepreneur with enough guile to sell both insurance and tombstones. The large scale and small size of this building give it an eccentric but peculiarly pleasing character that enlivens
Built for Joshua Taylor. an entrepreneur with enough guile to sell both insurance and tombstones. The large scale and small size of this building give it an eccentric but peculiarly pleasing character that enlivens
Built for Joshua Taylor. an entrepreneur with enough guile to sell both insurance and tombstones. The large scale and small size of this building give it an eccentric but peculiarly pleasing character that enlivens
to sell both insurance and tombstones. The large scale and small size of this building give it an eccentric but peculiarly pleasing character that enlivens
eccentric but peculiarly pleasing character that enlivens
ORIGINAL USE: office PRESENT USE: office PHYSICAL CONDITION: Excellent 🖾 Good 🗔 Fair 🗌 Poor
REGISTER ELIGIBILITY: Yes Possible No Part of District THREATS TO SITE: Roads Development Zoning Deterioration
No Threat 🖾 Other 🗆
Interior restoration and renovations are first rate.
KEY CONTRIBUTING X CONTRIBUTING/CONDITIONAL NON-CONTRIBUTING
REFERENCES:
Burlington CBD Survey
Pobost P. Cutor ACROPEDION
Robert P. Guter, ACROTERION, RECORDED BY: Morristown, NJ DATE: March-July 1986
Robert Thompson,

SECTION BUDGEDUATE F

the second s

United States Department of the Interior National Park Service


National Register of Historic Places Inventory—Nomination Form

Continuation sheet

Individual Structure Survey Form

Item number 0305-87

Page



321 HIGH STREET

ca. 1880

)PF-054 1/82	NEW JERSEY DEPARTMENT OF ENVIRONMENTAL PROTECT THE OFFICE OF NEW JERSEY HERITAGE	TION				
	INDIVIDUAL STRUCTURE SURVEY FORM	HISTORIC SITES I	NVENTORY NO. 0305-88			
	HISTORIC NAME: Joseph Smith House LOCATION: 319 High Street	COMMON NAME: BLOCK/LOT 13	5/7			
	MUNICIPALITY: City of Burlington USGS QUAD: Bristol OWNER/ADDRESS: Joseph P. Montalto 317-319 High St. Burlington, NJ	COUNTY: Bur UTM REFERENCES	lington 5: Zone/Easting/Northing			
CAGE	DESCRIPTION		Book BBB, pg. 179, West			
ERIJ	Construction Date: ca. 1697, with later renova-	Source of Date:	Jersey Deeds, New Jersey			
H ZX	tions Architect:	Builder:	State Archives			
JERSEY HERITAGE 2023	Style: Commercial vernacular	Form/Plan Type:	3-bay party wall			
NEW 192 - 2	Number of Stories: 2					
0F 09)2	Foundation:					
2	Exterior Wall Fabric: Synthetic siding above bri	ickface				
õ	Fenestration: 1/1 sash; modern display window					
TION, ERSEY	Roof/Chimneys: Gable (standing seam metal) wit	th gabled dormer	c centered at front			
DTEC	Additional Architectural Description:					
ENTAL PROTECTION, ENTON, NEW JERSEY	In its present condition, the build detailing below the roofline. A pseudo per	ling exhibits no nt roof has beer	historic added recently			
NEW JERSEY DEPARTMENT OF ENVIRONM						
OF EN CN						
MENT		F				
PARTI			Map (Indicate North)			
ē, Die	RALE OF THE REPORT					
JERSI						
NEW						
	5011 - 51					

SURROUNDING ENVIRONMENT: Urban Suburban Scattered Buildings Open Space Woodland Residential Agricultural Village Industrial Downtown Commercial Highway Commercial Other
SIGNIFICANCE:
Joseph Smith was a member of one of early Burlington's founding families.
· · · · · ·
Space Woodland Residential Agricultural Village Trial Downtown Commerical (S) Highway Commercial Other FICANCE: Joseq+h Smith was a member of one of early Burlington's founding families. FICANCE: Joseq+h Smith was a member of one of early Burlington's founding families. INAL USE: residential PRESENT USE: commercial/residential CAL CONDITION: Excellent Good Fair S Poort TER ELIGIBUITY: Yes Possible (S) No Part of District ATS TO SITE: Roads Development Zoning Deterioration No Threat S) Other ENTS: Photo in BCBD shows 19th century shopfront, making restoration feasible. CONTRUBUTINC/CONDITIONAL X NUN-CONTRUBUTINC RENCES: mington CBD Survey Robert P. Guter, ACROTERION. X NUN-CONTRUBUTINC
Space Woodland Residential Agricultural Village trial Downtown Commercial (3 Highway Commercial Other FICANCE: Joseph Smith was a member of one of early Burlington's founding families. FRESENT USE: commercial/residential FICANCE: Joseph Smith was a member of one of early Burlington's founding families. PRESENT USE: commercial/residential CAL CONDITION: Excellent Good Fair Poor TER ELICIBILITY: Yes Possible (2) No TER ELICIBILITY: Yes Possible (2) No TRE ELICIBILITY: Yes Development Zouing Deterioration INTS: Photo in BCED shows 19th century shopfront, making restoration feasible. MON-CONIRIBUTINC/CONDITIONAL X NON-CONIRIBUTINC RENECES: rrlington CBD Survey Robert P. Guter, ACROITERION, NOTE: March-Joly 1986 Roth-Joly 1986 <
Open Space Woodland Residential Agricultural Village Industrial Downtown Commercial Highway Commercial Other SIGNIFICANCE: Joseph Smith was a member of one of early Burlington's founding families. founding families. ORIGINAL USE: residential PRESENT USE: commercial/residential PHYSICAL CONDITION: Excellent Good Fair © Poor REGISTER ELIGIBILITY: Yes Possible No Part of District THREATS TO SITE: Roads Development Zoning Deterioration No Threat Other To the century shopfront, making
No Threat 🖾 Other 🗔
$(x_{0},y_{1},y_{1},y_{2},y_{3},y_{4},y_{4},y_{5},y_{4},y_{5},y_{$
Burlington CBD Survey
Robert P. Guter, ACROIFRION
RECORDED BY: Morristown, NJ DATE: March-July 1986
Robert Thompson. Tity of Buri

NEW JERSEY DEPARTMENT OF ENVIRONMENTAL PROTECT THE OFFICE OF NEW JERSEY HERITAGE INDIVIDUAL STRUCTURE SURVEY FORM	N ISTORIC SITES INVENTORY NO. 0305-89				
HISTORIC NAME: LOCATION: 317 High Street	COMMON NAME: Ronnie's Men's Shop BLOCK/LOT 135/7				
MUNICIPALITY: City of Burlington USGS QUAD: Bristol OWNER/ADDRESS: Joseph Montalto 317-319 High St. Burlington, NJ	COUNTY: Burlington UTM REFERENCES: Zone/Easting/Northing				
DESCRIPTION	·				
Construction Date:	Source of Date:				
Architect:	Builder:				
Style: vernacular	Form/Plan Type: 2-bay party wall				
Number of Stories: 3					
Foundation:					
Exterior Wall Fabric: Synthetic siding					
Fenestration: $1/1$ sash with fake shutters: display windows at ground floor					
Roof/Chimneys:					
Additional Architectural Description:					
Early 20th century shopfront is chara recessed entry. Upper floors are now str					
	Map (Indicate North)				
	THE OFFICE OF NEW JERSEY HERITAGE INDIVIDUAL STRUCTURE SURVEY FORM HISTORIC NAME: LOCATION: 317 High Street MUNICIPALITY: City of Burlington USCS QUAD: Bristol OWNER/ADDRESS: Joseph Montalto 317-319 High St. Burlington, NJ DESCRIPTION Construction Date: Architect: Style: vernacular Number of Stories: 3 Foundation: Exterior Wall Fabric: Synthetic siding Fenestration: 1/1 sash with fake shutters: displ Roof/Chimneys: Additional Architectural Description: Early 20th century shopfront is chara recessed entry. Upper floors are now str				

SURROUNDING ENVIRONMENT: Urban 🖾 Suburban 🗆 Scattered Buildings 🗆 Open Space 🗆 Woodland 🗆 Residential 🗔 Agricultural 🔲 Village 🗔 Industrial 🔲 Downtown Commerical 🎑 Highway Commercial 🗔 Other 🗔
SIGNIFICANCE:
This is the finest surviving Arte Deco storefront in the City. The metal box and neon pole mounted sign in front of the building is a nice complimentary period piece.
The original building was briefly the home of Mechanics Bank, the first in the City.
ORIGINAL USE: residential PRESENT USE: commercial/residential
ORIGINAL USE: residential PRESENT USE: commercial/residential PHYSICAL CONDITION: Excellent Good Fair Poor Poor REGISTER ELIGIBILITY: Yes Possible No Part of District THREATS TO SITE: Roads Development Zoning Deterioration Deterioration COMMENTS:
Drawing in BCBD depicts vernacular Federal building (2 stories high). Accuracy of drawing is unknown.
KEY CONTRIBUTING CONTRIBUTING/CONDITIONAL X NON-CONTRIBUTING
REFERENCES:
Robert P. Guter, ACROTERION,
RECORDED BY: Drristown, NJ Robert Thompson, City of Burlington
or partington

.

2PF-054 7/82	NEW JERSEY DEPARTMENT OF ENVIRONMENTAL PROTECT THE OFFICE OF NEW JERSEY HERITAGE	HISTORIC SITES INVENTORY NO. 0305-90				
	INDIVIDUAL STRUCTURE SURVEY FORM	HISTORIC SITES INVENTORY NO. 0303-30				
OFFICE OF NEW JERSEY HERITAGE 08625 (609)292-2023	HISTORIC NAME: Dr. Richard Smith House LOCATION: 315 High Street	COMMON NAME: Antlers BLOCK/LOT 135/6				
	MUNICIPALITY: City of Burlington USGS QUAD: Bristol OWNER/ADDRESS: Harry Orfe 100 Handler Dr. Burlington Twp., NJ	COUNTY: Burlington UTM REFERENCES: Zone/Easting/Northing				
	DESCRIPTION	West Jersey Deeds Book A-C,				
	Construction Date: 1700: alteration c. 1795, ca. 1920: ca. 1937	pg. 454. New Jersey State Source of Date: Archives, Trenton, NJ, Burlington CBD Survey				
	Architect:	Builder: Joseph Scattergood				
JERSI 2023	Style: vernacular neoclassical	Form/Plan Type: 4-bay party wall				
1EW	Number of Stories: 3					
C OF N (09) 29	Foundation:					
S (Exterior Wall Fabric: running bond brick with so	ldier-course window lintels				
	Fenestration: 6/1 wood sash and central 'Chicago	'-type window				
CTION, ERSEY	Roof/Chimneys: slight backward slope; shaped cornice framed by corbel-brack	parapet rises above modillioned et				
NMENTAL PROTECTION, TRENTON, NEW JERSEY	Additional Architectural Description:					
	Shopfront has tiled pent roof; opaque transom lights. Much detailing has been stripped in preparation for upcoming renovation. Roof tiles are formed concrete. Storefront bulkheads faced with block marble. A black and white tile floor adorns the entryway.					
1RONM 404, TR						
NEW JERSEY DEPARTMENT OF ENVIRONM CN 404, TR						
		1 ²				
		Map (Indicate North)				




SITING, BOUPDARY DESCRIPTION, AND KREATER STORES

SURROUNDING ENVIRONMENT: Urban 🖾 Suburban 🗆 Scattered Buildings 🗆 Open Space 🗆 Woodland 🗆 Residential 🗆 Agricultural 🗔 Village 🗔 Industrial 🔲 Downtown Commerical 🖾 Highway Commercial 🗔 Other 🗔
SIGNIFICANCE:
The earliest parts of this building were constructed in 1700 for Dr. Richard Smith. Dr. Smith was a member of early Burlington's most distinguished family. Several generations of the family lived in this building.
The original was probably enlarged ca. 1795 to include a covered alley. It later became the home of William R. Allen, who served two terms as Mayor of the City. He was also President of Mechanic's Bank from the time of its founding in 1839 until his death in 1862. Allen was also an important figure in local education and a school is named in his honor.
ORIGINAL USE: commercial/residential PRESENT USE: commercial/residential PHYSICAL CONDITION: Excellent Good R Fair Poor REGISTER ELIGIBILITY: Yes Possible No Part of District T THREATS TO SITE: Roads Development Zoning Deterioration No Threat Other C
COMMENTS:
A carefully planned tax act project.
KEY CONTRIBUTING CONTRIBUTING/CONDITIONAL X NON-CONTRIBUTING
REFERENCES:
Burlington CBD Survey Burlington Gazette April 14, 1921
Robert P. Guter, ACROTERION, RECORDED BY: Morristown, NJ DATE: March-July 1986 . Robert Thompson, City of Burlington

,

F-054 ;82	NEW JERSEY DEPARTMENT OF ENVIRONMENTAL PROTECTION THE OFFICE OF NEW JERSEY HERITAGE INDIVIDUAL STRUCTURE SURVEY FORM HISTORIC SITES INVENTORY NO. 0305–91					
	HISTORIC NAME: LOCATION: 311-313 High Street	COMMON NAME: BLOCK/LOT 135/4				
	MUNICIPALITY: City of Burlington USGS QUAD: Bristol OWNER/ADDRESS: Sylvia Herendeen 166 So. Main St. Yardley, PA 19067	COUNTY: Burlington UTM REFERENCES: Zone/Easting/Northing				
	DESCRIPTION					
иттин тасулар ман ал алтаа 18625 (609) 292 • 2023	Construction Date:	Source of Date:				
	Architect:	Builder:				
	Style: Federal	Form/Plan Type: pair of joined 3-bay				
	Number of Stories: 3	buildings				
	Foundation:					
ד דרה 25 (6	Exterior Wall Fabric: Flemish bond brick					
0	Fenestration: $2/2$, $6/1$ and $6/6$ sash					
	Roof/Chimneys: Gable with molded cornice hung with aluminum gutter; cemented chimneys at end (partially removed).					
	Additional Architectural Description:					
MENTON, NEW JERSEY	Stone belt course between 1st and 2nd feature. Ground-floor is late 20th centur in wood. Broad fascia suggests the existe Centered between the party wall at ground- alley entrance.	y stock Colonial Revival executed nce of a pent roof originally.				



STURG, BOURDARY FERGRIFTION, AND REL. OF THE PRODUCTION
SURROUNDING ENVIRONMENT: Urban 🖾 Suburban 🗆 Scattered Buildings 🗆
Open Space Woodland Residential Agricultural Village Village Industrial Downtown Commercial Highway Commercial Other
industrial E 170 with with commencial ES might way commercial ES offici ES
SIGNIFICANCE:
This is another example of the repetitive and uniform
Federal "building blocks" from which the district derives its basic character.
ORIGINAL USE: residential PRESENT USE: commercial/resident
PHYSICAL CONDITION: Excellent 🗆 Good 🖾 Fair 🗆 Poor
THREATS TO SITE: Roads Development Zoning Deterioration
No Threat 🖾 Other 🗔
Photo in BCBD shows two dormers with Federal detailing.
KEY CONTRIBUTING X CONTRIBUTING/CONDITIONAL NON-CONTRIBUTING
REFERENCES:
Robert P. Cutor ACECTEDION
Robert P. Guter, ACROTERION, RECORDED BY MOTTISTOWD, NJ DATE March-July 1986

RECORDED BY:	Morristown, NJ
ORGANIZATION:	Robert Thompson,
	City of Burlington

)PF-054 7/82	NEW JERSEY DEPARTMENT OF ENVIRONMENTAL PROTEC THE OFFICE OF NEW JERSEY HERITAGE INDIVIDUAL STRUCTURE SURVEY FORM	TION HISTORIC SITES INVENTORY NO. 0305- 92					
	HISTORIC NAME: LOCATION: 307-309 High Street	COMMON NAME: Antique Row BLOCK/LOT 135/3					
	MUNICIPALITY: City of Burlington USGS QUAD: Bristol OWNER/ADDRESS: Thomas Scattergood 321 High Street Burlington, NJ 08016	COUNTY: Burlington UTM REFERENCES: Zone/Easting/Northing					
AGE	DESCRIPTION						
HERITAGE	Construction Date:	Source of Date:					
	Architect:	Builder:					
JERS 2023	Style: Federal vernacular	Form/Plan Type: 4-bay party wall					
JE OF NEW JERSEY (609) 292 - 2023	Number of Stories: 2 1/2						
	Foundation:						
FIC S	Exterior Wall Fabric:						
0F 0862	Fenestration: 6/6 sash and ca. 1980 multipaned display windows						
VIRONMENTAL PROTECTION, OFFICE 404, TRENTON, NEW JERSEY 08625 (60	Roof/Chimneys: Moderately pitched gable with two segmental gabled dormers with shingled cheeks, 2 gabled-end cemented chimneys. Additional Architectural Description:						
	Recent storefront conversion is characterized by pseudo pent roof and large multipaned display windows. Entrance to alley survives at left. Simple molded cornice appears to have been altered. Standing-seam metal roof survives.						
F EN CN							
NEW JERSEY DEPARTMENT OF ENVIRONM CN 404, TF							
	E C	Map (Indicate North)					
1							

SITING, BOUPDA	RY DESCRIPTION, AND R	ELATED STRUCT	URES:			-
					•	· .
	· •			·		
			•			
SURROUNDING I Open Space Industrial		Residential 🔲	an 🗆 S Agricultu by Commerci	ral 🗖	Buildings Village Other)
·····						
SIGNIFICANCE:						-
	See survey form	# 91				
						• •
						. 4
				•-		
				J.		n na san tan
	and a second			•		
ORIGINAL USE: PHYSICAL COND REGISTER ELIGI THREATS TO SIT COMMENTS:		Possible 🗆 elopment 🗖	PRESE Fair No Zoning	Poor 🗖 Part of Dist		
						, ^{to} Li dat Nati
KEY	CONTRIBUTING X	CONTREBUEL	NG/CONDITIO	DNAL	NON-CO	NIRIBUI'IN
REFERENCES:			.			
	·	•				• • • •
RECORDED BY:	Robert P. Guter, A Morristown, NJ Robert Thompson,	CNOTENION,	DATE: M	arch-July	1986	

)PF-054 7/82	THE OFFICE OF NEW JERSEY HERITAGE	
	HISTORIC NAME: LOCATION: 303-305 High St.	COMMON NAME: Artco Supply BLOCK/LOT 135/2
	MUNICIPALITY: City of Burlington USGS QUAD: Bristol OWNER/ADDRESS: Jacob Siez same	COUNTY: Burlington UTM REFERENCES: Zone/Easting/Northing
HERITAGE	DESCRIPTION	
IERI.	Construction Date: ca. 1870	Source of Date: Burlington CBD Survey
EYH	Architect:	Builder:
E OF NEW JERSEY (609) 292 - 2023	Style: vernacular Second Empire	Form/Plan Type: 5-bay party wall
NEW 92 - 2	Number of Stories: 2 1/2	
0F	Foundation:	
OFFICE 08625 (60	Exterior Wall Fabric: painted brick and paneled w	wood siding
0F 0862	Fenestration: 2/2 sash and ca. 1980 disply wind	lows with divided lites.
AL PROTECTION ON, NEW JERSEY	Roof/Chimneys: Concave mansard with patterned wooden cornice with paired brackets and Additional Architectural Description: Entire ground floor is now mock-C and oversized signboard.	paneled frieze; two cemented chimneys.
NEW JERSEY DEPARTMENT OF ENVIRONMENTAL PROTECTION, CN 404, TRENTON, NEW JERSEY		
NEW JERSEY DEPART		Map (Indicate North)

	AR5 DESCRIPTION, AND RELATED STRUCTURES:
SURROUNDING	
Open Space 🔲 Industrial 🗔	Woodland Residential Agricultural Village Uowntown Commercial Highway Commercial Other
SIGNIFICANCE:	
SIGNIFICANCE.	Together with the several other Second Empire buildings
	in the district, this functions as an instructive
	historical contrast to the vernacular of the Federal period.
	-
	commercial/residential PRESENT USE: commercial/resident
PHYSICAL COND REGISTER ELIG	
	E: Roads Development Zoning Deterioration
COMUNITY	No Threat 🖾 Other 🗔
COMMENTS:	
KEY	CONTRIBUTING X CONTRIBUTING/CONDITIONAL NON-CONTRIBUTING
REFERENCES:	
	card BCBD gives some hint of 19th-contury storefronts.
Burl	ington CBD Survey
	Robert P. Guter, ACROTERION,
RECORDED BY:	Robert P. Guter, ACROTERION, Morristown, NJ DAIE: March-July 1986 Robert Thompson,

)PF-054 1/82	NEW JERSEY DEPARTMENT OF ENVIRONMENTAL PROTEC THE OFFICE OF NEW JERSEY HERITAGE INDIVIDUAL STRUCTURE SURVEY FORM	TION HISTORIC SITES INVENTORY NO. 0305-94			
	HISTORIC NAME: I saac Collins House LOCATION: 301 High Street	COMMON NAME: Wheatleys BLOCK/LOT 135/1			
M	MUNICIPALITY: City of Burlington USGS QUAD: Bristol OWNER/ADDRESS: Billy J. Wheatley P.O. Box 310 Burlington, NJ	COUNTY: Burlington UTM REFERENCES: Zone/Easting/Northing			
AG!	DESCRIPTION				
IRI1	Construction Date: 1731	Source of Date: Dated end-wall			
JERSEY HERITAGE 023	Architect:	Builder:			
ERS 23	Style: Delaware Valley Georgian	Form/Plan Type: 2-bay double pile			
E OF NEW JER (609) 292 · 2023	Number of Stories: 2 1/2				
0F 09)2	Foundation:				
U I	Exterior Wall Fabric: Brick covered with uncoursed stone-face, stucco on sides.				
0FF1 08625	Fenestration: 6/6 sash and recent display windows				
ction, ersey		lope altered); heairly molded wood chimney (stuccoed); 2 shed dormers			
DTE(EW J	Additional Architectural Description:				
ENVIRONMENTAL PROTECTION, CN 404, TRENTON, NEW JERSEY	oversized signboard takes the	place of original pent roof			
MENT					
IRON 404, 7					
CN C					




Map (Indicate North)

SEE CONTINUATION SHEET

SITING, BOURDARY DESCRIPTION	AND RELATED STRUCTURES.
------------------------------	-------------------------

SITING, BOURDARY DESCRIPTION, AND RELATED STRUCTURES.
SURROUNDING ENVIRONMENT Urban Suburban Scattered Buildings
Open Space 🔲 Woodland 🗌 Residential 🗌 Agricultural 🗌 Village 🗌
Industrial 🗋 🛛 Downtown Commerical 🖾 🛛 Highway Commercial 🗔 🦳 Other 🗔
SIGNIFICANCE:
Isaac Collins, editor of New Jersey's first newspaper, lived here
prior to moving to East Broad Street. Converted to commercial use c. 1845 by William Allinson, a druggist. Allinson was a local
historian and leading Quaker Abolitionist of the period. Later
the home of Weaver's and then Anderson's Drug Store. Oldest
continuously run drug store in New Jersey.
Archival photos show that this building once exhibited some
relatively high-style features typical of Georgian buildings in the Philadelphia region. It was probably one of the finest
houses of its day in the district.
ORIGINAL USE: residential PRESENT USE: commercial/residential
PHYSICAL CONDITION: Excellent Good Fair Poor
REGISTER ELIGIBILITY: Yes Possible No Part of District THREATS TO SITE: Roads Development Zoning Deterioration
No Threat 🗵 Other 🗔
COMMENTS:
Shameful treatment of dignified building
KEY X CONTRIBUTING CONTRIBUTING/CONDITIONAL NON-CONTRIBUTING
REFERENCES:
Several photos and views in BCBD document 18th and 19th c. appearance
Burlington CDB Survey.
Pohent D. Cutan Amorphony
Robert P. Guter, ACROTERION, RECORDED BY: Morristown, NJ DATE: March-July 1986
Robert Thomason, City of Billington



Old City Hall

301 High Street

ca. 1845

F-054 982	NEW JERSEY DEPARTMENT OF ENVIRONMENTAL PROTEC THE OFFICE OF NEW JERSEY HERITAGE INDIVIDUAL STRUCTURE SURVEY FORM		ENTORY NO. 0305- 95		
Ĩ	HISTORIC NAME: LOCATION: 8-18 E. Union Street	COMMON NAME: BLOCK/LOT 135/1	L		
	MUNICIPALITY: City of Burlington USGS QUAD: Bristol OWNER/ADDRESS: Billy J. Wheatley P.O. Box 310 Burlington, NJ	COUNTY: Burl UTM REFERENCES:	ington Zone/Easting/Northing		
AUc	DESCRIPTION				
HERLTAGE	Construction Date:	Source of Date:			
	Architect:	Builder:			
JERSEY 2023	Style: vernacular Queen Anne influence	Form/Plan Type:	8 unit shop row; two bays per unit		
NEW 292 - 2	Number of Stories: 2		· ·		
OFFICE OF 08625 (609)	Foundation: obscured				
	Exterior Wall Fabric: pressed brick, running bond with knife-edge joints				
	Fenestration: 2/2 wood sash: one infill tripartite window				
	Roof/Chimneys: flat				
NTAL PROTECTION, NTON, NEW JERSEY	Additional Architectural Description: This row is r Queen Anne shopfronts, with recessed centr a cornice with paired brackets, and transo panes. Unfortunately, two shopfronts at H with unmentionable textured stucco.	al entry doors, p m light with stai	aneled bulkheads, ned-glass perimeter		



Map (Indicate North)

	RONMENT: Urban 🖾 Voodland 🗖 Reside wntown Commerical 🖾	Suburban ential 🔲 A Highway Co	Scattere	ed Buildings [
Open Space 🔲 🛛 🛛	Voodland 🗆 Reside	ential 🔲 🛛 A			
Open Space 🔲 🛛 🛛	Voodland 🗆 Reside	ential 🔲 🛛 A			
Open Space 🗆 🛛 🛛	Voodland 🗆 Reside	ential 🔲 🛛 A			
Open Space 🗆 🛛 🛛	Voodland 🗆 Reside	ential 🔲 🛛 A			
Open Space 🗆 🛛 🛛	Voodland 🗆 Reside	ential 🔲 🛛 A			
				Villaga	
		mennay oc		Village 🗖 Other 🗖)
				····· ·	
		•			
				1.1.1.1.4.5.	en e
SIGNIFICANCE:				100 - 100 - 100 - 100 - 100 - 100 - 100 - 100 - 100 - 100 - 100 - 100 - 100 - 100 - 100 - 100 - 100 - 100 - 100	
	unla latan Famanal	- Daulanal -	•	- •	•
meeting	nn's, later Foreman' place for the City'	s hardershop	, an important	nc aders	
occupie	d a storefront in th	is row.	porrerear re	caucis,	• •
		· · ·			
				- -	مد حمد ر
		2			
				• .	
	-				
ORIGINAL USE: CO	mmercial		PRESENT USE	E: commercia	 1
PHYSICAL CONDITION	I: Excellent 🗆 Go		Poor 🗆		
REGISTER ELIGIBILIT			Part of 1		1
THREATS TO SITE:	Roads Developm No Threat 🖾 Othe		ning 🗆 De		1
COMMENTS:					
Charfmants					
Shodifonts w	orthy of vigilant pr	eservation.			
			e da esta de		•
	RIBUTING X CC	MIRTBULING/C	ONDITIONAL	NON-C	ONIRIBUIIN
				·····	
REFERENCES:	· · · · · · · · ·				
Burlingto	on CBD Survey		•		•
				· · · · ·	
	Robert P. Guter, ACF	ROTERION,			
RECORDED BY:	Morristown, NJ Robert Thompson,	DA	TE: March-J	uly 1986	

20054	NEW JERSEY DEPARTMENT OF ENVIRONMENTAL PROTECT	TION	
124 ····	INDIVIDUAL STRUCTURE SURVEY FORM	HISTORIC SITES INV	VENTORY NO. 0305- 96
	HISTORIC NAME: Exchange Hotel LOCATION: 245 High Street	COMMON NAME: BLOCK/LOT 118/	Polsky's 29
	MUNICIPALITY: City of Burlington USGS QUAD: Bristol OWNER/ADDRESS: Wynn-Lyson Assoc. 1200 Church St. Mt. Laurel, NI 08054	COUNTY: Burl UTM REFERENCES:	ington Zone/Easting/Northing
LAGE	DESCRIPTION	_	
HERITAGE	Construction Date:	Source of Date:	
ЕУ Н	Architect:	Builder:	
V JERSEY 2023	Style: vernacular Second Empire	Form/Plan Type:	5-bay block, with curved 6-bay Union St. front.
NEW 92 -	Number of Stories: 2 with attic		Corner entrance.
се оғ New (609) 292 - 2	Foundation: stone		
FICI	Exterior Wall Fabric: synthetic facing imitate as	nlar	
OFFICE 08625 (6(Fenestration: 2/2 sash, plate-glass shop winde	OWS	
TION, ERSEY	Roof/Chimneys: Fishscale shingled mansard roo	of with pronounce	d concave profile.
NEW JERSEY DEPARTMENT OF ENVIRONMENTAL PROTECTION, CN 404, TRENTON, NEW JERSEY	Additional Architectural Description: Building has a molded cornice with sr character of its shopfronts has been obscur windows	nall paired brack red by facing and	et. The replacement
CONME			
AVIR N 40			
ULE E			• • .
IENT O			
SEY DEPARTM		M	ap (Indicate North)
New Jer.			·

-


	SHING, POUNDARY DESCRIPTION, AND RELATED STRUCTURE
	·
	SURROUNDING ENVIRONMENT: Urban 🖾 Suburban 🖾 Scattered Buildings 🗔
	Open Space 🔲 Woodland 🖾 Residential 🖾 Agricultural 🖾 Village 🗖
	Industrial 🔲 🛛 Downtown Commerical 🖾 🛛 Highway Commercial 🗔 🦳 Other 🗔
	SIGNIFICANCE:
	This building was the Exchange Hotel as early as 1800 and
	was important due to its proximity to City Hall, which was located in the
	intersection of High and East Union Streets from 1797 until 1851. Early
	drawing shows a gabled building.
	ORIGINAL USE: tavern/hotel PRESENT USE: commercial/residential
	PHYSICAL CONDITION: Excellent Good Fair Fair Foor
	REGISTER ELIGIBILITY: Yes Dessible No Part of District 🖾
	THREATS TO SITE: Roads Development Zoning Deterioration
• •	No Threat 🖾 Other 🗆 COMMENTS:
	Shutters and appropriate cornice moldings would add to the building's character.
	KEY CONTRIBUTING X CONTRIBUTING/CONDITIONAL NON-CONTRIBUTING
	REFERENCES:
	Burlington CBD Survey
	Charles Boyer. Old Inns and Taverns in West Jersey
	Robert P. Guter, ACROTERION,
	RECORDED BY: Morristown, NJ DATE: March-July 1986
	Robert Thompson,
	City Burlington

)PF-054 1/82	NEW JERSEY DEPARTMENT OF ENVIRONMENTAL PROTECT THE OFFICE OF NEW JERSEY HERITAGE	
	INDIVIDUAL STRUCTURE SURVEY FORM	HISTORIC SITES INVENTORY NO. 0305–97
	HISTORIC NAME: Quicksall Building LOCATION: 243 High St.	COMMON NAME: BLOCK/LOT 188/28
	MUNICIPALITY: City of Burlington USGS QUAD: Bristol OWNER/ADDRESS: John Jacobs same	COUNTY: Burlington UTM REFERENCES: Zone/Easting/Northing
CΕ	DESCRIPTION	
HERITAGE	Construction Date: 1831	Source of Date: Burlington Enterprise, March 4, 1921
	Architect:	Builder:
E OF NEW JERSEY (609) 292 · 2023	Style: vernacular Federal	Form/Plan Type: Twin 3-bay party wall blocks
1EW 12 - 2	Number of Stories: ³	
OFFICE OF N 8625 (609) 29	Foundation:	
0	Exterior Wall Fabric: Flemish bond brick on left	half, stuccoed on right
0	Fenestration: 6/6 and 1/1 sash: large-pane dis	play windows
CTION	Roof/Chimneys: standing seam metal gable with a central chimney.	molded wood cornice; brick
SW J	Additional Architectural Description:	
NEW JERSEY DEPARTMENT OF ENVIRONMENTAL PROTECTION, CN 404, TRENTON, NEW JERSEY	Left-hand wooden storefront ap century, and exhibits good integrity recessed entry between display windows cornice/fascia is used to good advanta floors has segmental transom over Late is party-wall door to alley. Right has twin bay windows, mansard pent roof, an moldings diminish design quality.	with traditional arrangement of over pareled bulkheads. Wooden ge for sign. Entry to upper -19th-century door. At right nd storefront projects, with
VT O		
IME		
AR		Map (Indicate North)
iersey di		
NEW		SEE CONTINUATION SHEET

۹.

Same Proto

Urban 🖾 Scattered Buildings SURROUNDING ENVIRONMENT: Suburban Agricultural Village 🔲 Residential Open Space Woodland Highway Commercial Other 🗆 Downtown Commerical Industrial 🖂 SIGNIFICANCE: Built for John Quicksall, a Quaker merchant whose store was located across the street at 228 High Street. This building was at one time the home and office of Dr. Joseph Parrish. a important public and professional figure in the City. PRESENT USE: commercial/residential ORIGINAL USE: residential PHYSICAL CONDITION: Excellent Good 🗵 Fair 🗔 Poor 🗌 Yes 🗆 No 🗆 Part of District Possible 🔲 **REGISTER ELIGIBILITY:** Roads Development 🗆 THREATS TO SITE: Zoning 🗖 Deterioration No Threat Other 🖂 COMMENTS: brick facade and windows need repair CONTRIBUTING X CONTRIBUTING/CONDITIONAL NON-CONTRIBUTING KEY **REFERENCES:** Robert P. Guter, ACROTERION, Morristown, NJ March-July 1986 **RECORDED BY:** DATE: Robert Thompson, City of Burlington





)PF-054 1/82	NEW JERSEY DEPARTMENT OF ENVIRONMENTAL PROTEC THE OFFICE OF NEW JERSEY HERITAGE INDIVIDUAL STRUCTURE SURVEY FORM	HISTORIC SITES INVENTORY NO. 0305-98
Ĩ	HISTORIC NAME: LOCATION: 239-241 High Street	COMMON NAME: Good Look Beauty Shop et.al. BLOCK/LOT 118/27
-	MUNICIPALITY: City of Burlington USGS QUAD: Bristol OWNER/ADDRESS: Nicholas Biancosino Burrs Rd. Burlington Twp., NJ	COUNTY: Burlington UTM REFERENCES: Zone/Easting/Northing
AGE	DESCRIPTION	
RIT	Construction Date: prior to 1840	Source of Date: physical evidence
W JERSEY HERITAGE -2023	Architect:	Builder:
/ JERS 2023	Style: commercial vernacular	Form/Plan Type: 4-bay party wall; irregular bay division
NEW 92 -	Number of Stories: 3	
OFFICE OF NEW 08625 (609)292-2	Foundation:	
FIC	Exterior Wall Fabric: stucco	
	Fenestration: $1/1$ sash with fake shutters; sing	gle pane display windows
TION RSE	Roof/Chimneys: gable with wooden molded con	rnice and frieze; interior end-chimney
V JE	Additional Architectural Description:	
NEW JERSEY DEPARTMENT OF ENVIRONMENTAL PROTECTION, CN 404, TRENTON, NEW JERSEY	A mission tile pent roof extends acr have been recently modernized with alu fake Colonial doors. The facade now The structure appears to be a three-ba to the south.	uminum-framed display windows and looks rather featureless and bland.
FMENT C		
PART		Map (Indicate North)
new Jersey Def		

-1

2410

5

A. 244.5

нç.)

8

- NEW

SITING, BOUNDA	RY DESCRIPTION, AND REL. 1	Received the second sec		
			• • •	
			C	
SURROUNDING E	NVIRONMENT: Urban 🖾 Woodland 🗆 Reside	Suburban 🗖 ential 🗖 Agricu	Scattered Building Iltural 🔲 Village	
Industrial 🗌	Downtown Commerical	llighway Comme	ercial 🖾 Other 🗆]
				* * * *
SIGNIFICANCE:			· · ·	
•				
				• •
<u>с</u>			1 = 1 + 1 + 1 + 1 + 1 + 1 + 1 + 1 + 1 + 1 + 1 +	
		·	•	
				· ······ · · · ·
				terst state stat
			•••	
ORIGINAL USE:			ESENT USE: commer	cial/residenti
PHYSICAL COND REGISTER ELIGI		bod 🖾 Fair 🗆	Poor □ Part of District ⊠	
THREATS TO SIT	E: Roads Develop No Threat 🖾 Oth		Deterioration	
COMMENTS:	No mileat ED Oth			
	nstallation of windows o			d and
third	floor would add to the	design quality of	t this building.	
KEY	CONTRIBUTING X C	ONTRIBUTING/CONDI	TIONAL NO	N-CONIRIBUIING
REFERENCES:				
	· · · · · · · · · · · · · · · · · · ·			
	Robert P. Guter, ACRO			
RECORDED BY:	Robert P. Guter, ACRO Morristown, NJ Robert Thompson,		March-July 1986	

≏F-054 ⊺∕82	NEW JERSEY DEPARTMENT OF ENVIRONMENTAL PROTECT THE OFFICE OF NEW JERSEY HERITAGE INDIVIDUAL STRUCTURE SURVEY FORM	TION HISTORIC SITES INVENTORY NO. 0305- 99
	HISTORIC NAME: LOCATION: 235 High Street	COMMON NAME: BLOCK/LOT 118/26A
듸	MUNICIPALITY: City of Burlington USGS QUAD: Bristol OWNER/ADDRESS: Clarence Bookbinder 524 Lehigh Ave. Burlington Twp., NJ 08016	COUNTY: Burlington UTM REFERENCES: Zone/Easting/Northing
ĽAGI	DESCRIPTION	
HERITAGE	Construction Date:	Source of Date:
	Architect:	Builder:
JERSEY 2023	Style:	Form/Plan Type:
NEW 292 -	Number of Stories: 1	
Е ОF NEW JER (609) 292 - 2023	Foundation: stone	
OFFICE 08625 (6(Exterior Wall Fabric: brick	
, 080 080	Fenestration:	
ERSE	Roof/Chimneys:	
OTEC EW JI	Additional Architectural Description:	
NMENTAL PROTECTION, TRENTON, NEW JERSEY	This is a one-story brick "tax and no architectural aspiration	
ARTMENT OF ENVIRONM CN 404, TF		
DEPARTM		Map (Indicate North)
W JERSEY		

	· · · · · · · · · · · · · · · · · · ·			·
				• • • • • • • •
SURROUNDING E Open Space Industrial		esidential 🔲	Agricultural 🗖	Buildings 🗆 Village 🗔 Other 🗔
				and the second
				÷ .
SIGNIFICANCE:				
				• * • • • • • • • • • • • • • • • • • •
				internet in the second second
				age géléne a la parte
				e serve en el composition de la composi
				er e e start de la
ORIGINAL USE: PHYSICAL CONDI REGISTER ELIGIB THREATS TO SITE COMMENTS:	BILITY: Yes 🗆 H E: Roads Deve		PRESENT USE: Fair Poor Poor Dis No Part of Dis Zoning Deter	commercial trict trict tritet trict trict trict trict trict trict tric
The bu	uilding rests upon ar impacts adversely u	earlier stor	e foundation. Th tscape.	e structure's
KEY	CONTRIBUTING	CONTRIBUTIN	G/CONDITIONAL	NON-CONTRIBUT
REFERENCES:				
			···-	
				• .
RECORDED BY:	Robert P. Guter, AC Morristown, NJ	ROTERION,	DATE: March-July	1086

954 2	NEW JERSEY DEPARTMENT OF ENVIRONMENTAL PROTECT THE OFFICE OF NEW JERSEY HERITAGE INDIVIDUAL STRUCTURE SURVEY FORM		VENTORY NO. 0305-100					
	HISTORIC NAME: LOCATION: 233 High Street	COMMON NAME: Y BLOCK/LOT 118	e Old Butcher Shoppe					
	MUNICIPALITY: City of Burlington USGS QUAD: Bristol OWNER/ADDRESS: Robert Carpenter 345 Glenwood Ave. Burlington, NJ 08016	COUNTY: Burlin UTM REFERENCES:						
	DESCRIPTION							
	Construction Date:	Source of Date:						
	Architect:	Builder:						
. 2023	Style: vernacular Federal	Form/Plan Type:	2-bay party wall, irregular fenestration					
292 -	Number of Stories: 2		pattern					
(609) 292	Foundation:							
	Exterior Wall Fabric: stucco							
Y U8625	Fenestration: 6/6 sash and multipaned bay shop window							
W JERSEY	Roof/Chimneys: standing seam metal gable with flush eaves, molded wooden cornice and cement block exterior chimney Additional Architectural Description:							
CN 404, FRENTON, NEW JERSEY	Recently modernized facade includes Despite these changes, the basic con building continue to make a positive	nfiguration and s						
		Ň	lap (Indicate North)					

||; <u>C</u>];

SITING, BOUND	APY DESCRIPTION, AND RELATED STRUC	FURES:		
		<u>на на селото н </u>		
	•	÷		
		han 🗔 Saattar	ed Buildings 🗔	
Open Space 🗔	ENVIRONMENT: Urban 🖄 Subur Woodland 🗆 Residential 🗆	Agricultural 🗖	Village 🗖	
Industrial 🗔	Downtown Commerical 🖾 🛛 Highv	way Commercial 🗖	Other 🗖	
SIGNIFICANCE:				
	aliy.			•
			· .	
		. بنه ا		
				- -
			• • • • •	
			•20 p	
		-		
ORIGINAL USE: PHYSICAL CONI	residential DITION: Excellent 🗔 Good 🕱	Fair 🗖 🛛 Poor 🕻		residential
REGISTER ELIG	TE: Roads Development		District 🖾 eterioration 🗔	
COMMENTS:	No Threat 🖾 🛛 Other 🗔			
current	t plaque sign excellent.			
001				
	RIBUTING X CONTRIBUTING/CC		NON-CONTREBU	
REFERENCES:				
`				
RFCORDED BY:	Robert P. Guter, ACROTERION, Morristown, NJ	DATE: March-J	July 1986	
ORGANIZATION			2	
	see, or surrigeon			I

2PF-054 1/82	NEW JERSEY DEPARTMENT OF ENVIRONMENTAL PROTECT THE OFFICE OF NEW JERSEY HERITAGE	TION
	INDIVIDUAL STRUCTURE SURVEY FORM	HISTORIC SITES INVENTORY NO. 0305-101
	HISTORIC NAME: LOCATION: 231 High Street	COMMON NAME: BLOCK/LOT 118/25
	MUNICIPALITY: City of Burlington USGS QUAD: Bristol OWNER/ADDRESS: Robert Carpenter 345 Glenwood Ave. Burlington, NJ 08016	COUNTY: Burlington UTM REFERENCES: Zone/Easting/Northing
HERITAGE	DESCRIPTION	·
IERI	Construction Date: before 1840	Source of Date:
	Architect:	Builder:
OFFICE OF NEW JERSEY 8625 (609)292-2023	Style: Federal	Form/Plan Type: 2-bay party wall (joined to identical
NEW 292 -	Number of Stories: 3	#229)
0F	Foundation: Flemish checkerbond and	
FICE	Exterior Wall Fabric: Common bond brick with rand	lom header courses; stucco end wall
0FFI 08625	Fenestration: 6/6 sash with louvered shutters	
ION,	Roof/Chimneys: table with flush eaves and box	ed cornice
IENTAL PROTECT RENTON, NEW JEI	Additional Architectural Description: Detail includes projecting display w pent roof with molded wooden entablat beneath transom.	rindow with wood paneled bulkheads, ture, and single-lite door
VIRONM 404, TI		
DF ENVIR CN 40		:ť
NT C		
RTMI		Map (Indicate North)
NEW JERSEY DEPARTMENT OF ENVIRONMENTAL PROTECTION, CN 404, TRENTON, NEW JERSEY		


SURROUNDING ENV Open Space Industrial D	IRONMENT: Urban 🖾 Suburban 🗆 Scattered Buildings 🗆 Woodland 🗆 Residential 🗆 Agricultural 🗆 Village 🗆 owntown Commerical 🖄 Highway Commercial 🗔 Other 🗔
SIGNIFICANCE:	
•	
	n 1990 - Paris Maria (1990) 1990 - Paris Andrea (1990) 1990 - Paris Andrea (1990) 1990 - Paris Andrea (1990)
PHYSICAL CONDITIO REGISTER ELIGIBIL THREATS TO SITE:	
COMMENTS: The facade bric evolution of th	kwork and the storefront clearly indicate the long is building.
KEY CO	VERTBUTING X CONTREBUTING/CONDITIONAL NON-CONTREBUTING
REFERENCES:	
BDBD	photos document turn-of-the-century appearance.
	Robert P. Guter, ACROTERION,
RECORDED BY:	Morristown, NJ DATE: March-July 1986 Robert Thompson, City of Burlington

INDIVIDUAL STRUCTURE SURVI	EYFORM	HISTORIC SITES IN	VENTORY NO. 0305- 10			
HISTORIC NAME: LOCATION: 229 High Stree	et	COMMON NAME: BLOCK/LOT 118/	The Fair Exchange 24			
MUNICIPALITY: City of Bu USGS QUAD: Bristol OWNER/ADDRESS: Frank Mc 41 Pinew Burlingt	Donnell	COUNTY: Bur UTM REFERENCES	lington : Zone/Easting/Northing			
DESCRIPTION						
Construction Date:		Source of Date:				
Architect:		Builder:				
Style: debased Federal		Form/Plan Type:	2-bay party wall			
Number of Stories: 3			(half of #331)			
Foundation:						
Exterior Wall Fabric: 'Permastone''						
Fenestration: 1/1 sash and multipaned display windows						
Roof/Chimneys: standing seam metal-table with wooden boxed cornice						
Roof/Chimneys: standing se	am metal-table wit	th wooden boxed cor	nice			
Additional Architectural Descrip	ption:	·				
Additional Architectural Descrip Shopfront pent ro photos show that	ption: of and entablature	e matches those at a united the display	#331. Old			
Additional Architectural Descrip Shopfront pent ro photos show that	ption: of and entablature a leaded transom u	e matches those at a united the display	#331. Old			
Additional Architectural Descrip Shopfront pent ro photos show that	ption: of and entablature a leaded transom u	e matches those at a united the display	#331. Old			
Additional Architectural Descrip Shopfront pent ro photos show that	ption: of and entablature a leaded transom u	e matches those at mited the display now exist.	#331. Old windows where			
Additional Architectural Descrip Shopfront pent ro photos show that	ption: of and entablature a leaded transom u	e matches those at mited the display now exist.	#331. Old			
Additional Architectural Descrip Shopfront pent ro photos show that	ption: of and entablature a leaded transom u	e matches those at mited the display now exist.	#331. Old windows where			
Additional Architectural Descrip Shopfront pent ro photos show that	ption: of and entablature a leaded transom u	e matches those at mited the display now exist.	#331. Old windows where			
Additional Architectural Descrip Shopfront pent ro photos show that	ption: of and entablature a leaded transom u	e matches those at mited the display now exist.	#331. Old windows where			
Additional Architectural Descrip Shopfront pent ro photos show that	ption: of and entablature a leaded transom u	e matches those at mited the display now exist.	#331. Old windows where			
Additional Architectural Descrip Shopfront pent ro photos show that	ption: of and entablature a leaded transom u	e matches those at mited the display now exist.	#331. Old windows where			
Additional Architectural Descrip Shopfront pent ro photos show that	ption: of and entablature a leaded transom u	e matches those at mited the display now exist.	#331. Old windows where			

÷.

	·
Open Space [
Industrial 🗖	Downtown Commerical 🖾 🛛 Highway Commercial 🗖 🛛 Other 🗖
SIGNIFICANCE	E:
	· · · ·
ORIGINAL US	E: residential PRESENT USE: commercial/residen
PHYSICAL CO	NDITION: Excellent 🗆 Good 🖾 Fair 🗆 Poor 🗖 IGIBILITY: Yes 🖾 Possible 🖾 No 🗔 Part of District 🖾
	SITE: Roads Development Zoning Deterioration
COMMENTS:	No Threat 🖾 Other 🗆
KEY	CONTRIBUTING CONTRIBUTING/CONDITIONAL X NON-CONTRIBUTIN
REFERENCES	
	BCBD photos document former appearance.
	Robert P. Guter, ACROTERION,
RECORDED BY	Y: Morristown, NJ DATE: March-July 1986

54	NEW JERSEY DEPARTMENT OF ENVIRONMENTAL PROTECT THE -OFFICE OF NEW JERSEY HERITAGE INDIVIDUAL STRUCTURE SURVEY FORM	TION HISTORIC SITES INVENTORY NO. 0305–103
	HISTORIC NAME: LOCATION: 227 High Street	COMMON NAME: Gaslight Barber Shop BLOCK/LOT 118/23
	MUNICIPALITY: City of Burlington USGS QUAD: Bristol OWNER/ADDRESS: Fred Janson same	COUNTY: Burlington UTM REFERENCES: Zone/Easting/Northing
	DESCRIPTION	
	Construction Date:	Source of Date:
	Architect:	Builder:
+ - -	Style: vernacular Number of Stories:	Form/Plan Type: 2-bay party wall (probably built as part of #229-231)
	Foundation:	
	Exterior Wall Fabric: Brick-Pattern stucco ; stucco	o end-wall
1000	Fenestration: 1/1 sash: plate glass shop window	
	Roof/Chimneys: Gable with boxed cornice is do with paired windows and expose Additional Architectural Description:	ominated by large gabled dormer ed rafter-tails.
1,110,111,111,1	Modern pent roof connects this N	building to #223.
5		



ייין אחין ווענועוטון אוריי

Map (Indicate North)

				an a	ال <u>يون</u> اليونية في المحمد من معينة المعينة. ال
					••• • • •
SURROUNDING Open Space []] Industrial []]		Residential 🗌	urban 🔲] Agric way Comm	ultural 🗖	Buildings 🗖 Village 🗖 Other 🗍
					····.
SIGNIFICANCE:					
					•
			· · · · · · · · · · · · · · · · · · ·	a all'internetti dagin	·영상: 문화: 1991년 1991년 1991년 1991년 1991
				tan an a	
				en e	
				•	
PHYSICAL CONE REGISTER ELIG	residential DITION: Excellent [] IBILITY: Yes []	Possible	Fair 🗖 No 🗖	Poor □ Part of Di	
THREATS TO SH	FE: Roads [] E No Threat [23]	Other	Zoning	, Dele	noration L
COMMENTS:					
KEY CON	TRIBUTING	CONTRIBUTING	CONDITIO	NAL X	NON-CONTRIBUTI
	•				
REFERENCES:		·	191		
	hoto depicts build:	ing before do	mer and j	pent roof.	
		-	mer and j	pent roof.	
	Robert P. Guter	-		pent roof. March-Jul	y 1986

054 	NEW JERSEY DEPARTMENT OF ENVIRONMENTAL PROTE THE OFFICE OF NEW JERSEY HERITAGE INDIVIDUAL STRUCTURE SURVEY FORM	CTION HISTORIC SITES INVENTORY NO. 0305-104					
	HISTORIC NAME: LOCATION: 223-225 High Street	COMMON NAME: Camera Supply BLOCK/LOT 118/22					
	MUNICIPALITY: City of Burlington USGS QUAD: Bristol OWNER/ADDRESS: Mrs. Raymond Horn 223 High St. Burlington, NJ	COUNTY: Burlington UTM REFERENCES: Zone/Easting/Northing					
Ī	DESCRIPTION						
	Construction Date:	Source of Date:					
	Architect:	Builder:					
53	Style: vernacular	Form/Plan Type: 2-bay & 4-bay connected					
2 - 20	Number of Stories:	party wall buildings					
(609) 292 - 2023	Foundation:						
- 1	Exterior Wall Fabric: Brick pattern stucco						
08625	Fenestration: 1/1 and 2/2 sash; large modern display windows						
	Roof/Chimneys:						
V JER	Additional Architectural Description:						
, TRENTON, NEW JERSEY	The three-story #223 has a gable roo gabled-end chimney. Number 225 is two s Both have similar boxed cornices and are modern pent roof.	tories with a flat roof.					
404							
£							
		Map (Indicate North) SEE CONTINUATION SHEET					


(). (2

.....

1

MI

SURROUNDIN Open Space Industrial []]		Residential	urban 🗍] Agriculti way Commerc		ige 🗖
SIGNIFICANC	E:				
	X				• •
			. • •		an a
				tin service	
					•
				· · · · · · · · · · · · · · · · · · ·	
		Possible 🗔 evelopment 🗔 Other 🗔	Fair 🗖 No 🗖 Zoning 🗖	Poor 🗔 Part of District [] Deteriorati	
COMMENTS:	2 doors, Haruware and	CTIM HIRILAL	le age or bu	ulding.	
					VAL CONTRACTOR
Interio	CONTRIBUTING X	CONTRIBU	TING/CONDIT	IONAL P	KON-CONIRIBUI'IN
Interio	•				
Interio					
Interio	•	ate 19th cent	cury shopfro		



323 - 325 High Street

THE OFFICE OF NEW JERSEY HERITAGE INDIVIDUAL STRUCTURE SURVEY FORM	HISTORIC SITES INVENTORY NO. 0305- 105
HISTORIC NAME: LOCATION: 221 High Street	COMMON NAME: BLOCK/LOT 118/21
MUNICIPALITY: City of Burlington USGS QUAD: Bristol OWNER/ADDRESS: Gary Paolillo 518 Lehigh Ave. Burlington, NI 08016	COUNTY: Burlington UTM REFERENCES: Zone/Easting/Northing
DESCRIPTION	
Construction Date:	Source of Date:
Architect:	Builder:
Style: vernacular Colonial Revival on Federal block Number of Stories: 2 1/2	Form/Plan Type: 3-bay party wall
Foundation:	
Exterior Wall Fabric: Common bond brick	
Fenestration: 6/6 paired sash	
Roof/Chimneys: standing seam metal gable w dormers with end returns Additional Architectural Description: Door and paired facade wind	
Entry has single-pane transom and Gable roof is set behind low parap	flush door with square pane.
	Map (Indicate North)

MEW JENGEL DIA TRIANTINE CN 404, TRENTON, NEW JERSEY 08625 (609) 292 - 2023

-**054**

	•	- 		-	
SURROUNDING I Open Space Industrial		lential 🔲 Agric	ultural 🗖	Buildings Village Other	
				• • • • • • • •	
SIGNIFICANCE:				.	¹
SIGHT ICANCE.					
				•	. :
				:.	• •
		• • •	na na Airth		: .
			•••		
			· · · · · ·		
			: ::	tin di Santa e	
ORIGINAL USE:	commercial/residential	PI	RESENT USE:	residentia	al
PHYSICAL COND REGISTER ELIGI THREATS TO SIT	ITION: Excellent 🗆 G BILITY: Yes 🗔 Poss E: Roads 🗆 Develop	Good 🖾 Fair 🗆 sible 🗆 No 🗆 pment 🗆 Zoning het 🗆	Poor 🗖 Part of Di		-
		:	•		
					• *
KEY	CONTRIBUTING X	CONTREBUTING/COND	ITIONAL	NON-CONIT	RIBUI'INC_
REFERENCES:			••••••••••••••••••••••••••••••••••••••		· ·
	BCBD photo shows tha	it this was once a	1 4-bay faca	ade.	
RECORDED BY:	Robert P. Guter, ACRO Morristown, NJ	IERION, DATE:	March-Jul		

)PF-054 182	NEW JERSEY DEPARTMENT OF ENVIRONMENTAL PROTE THE OFFICE OF NEW JERSEY HERITAGE INDIVIDUAL STRUCTURE SURVEY FORM	CTION HISTORIC SITES INVENTORY NO. 0305- 106				
	Allinson's Cash and Carry/ HISTORIC NAME: Tony's LOCATION: 219 High Street	COMMON NAME: Cafe Gallery BLOCK/LOT 118/20				
	MUNICIPALITY: City of Burlington USGS QUAD: Bristol OWNER/ADDRESS: James Fisher same	COUNTY: Burlington UTM REFERENCES: Zone/Easting/Northing				
CAGE	DESCRIPTION	۰. ·				
HERITAGE	Construction Date:	Source of Date:				
	Architect:	Builder:				
E OF NEW JERSEY (609) 292 - 2023	Style: late 20th century Colonial Revival renovation	Form/Pian Type: 4-bay double pile				
NEW 292 -	Number of Stories: 2					
509)	Foundation:					
8	Exterior Wall Fabric:					
0FF1 08625	Fenestration: 6/6 sash and multipaned shop w	indow				
	Roof/Chimneys: flat roof with exaggerated con					
TEC N JE	Additional Architectural Description:					
NEW JERSEY DEPARTMENT OF ENVIRONMENTAL PROTECTION, CN 404, TRENTON, NEW JERSEY	Recent neo-Colonial Revival rehabili shutters, and double doors. 2 story being added to west side.	itation includes pent roof, y wing large plate-glass windows				
JF ENVIRON CN 404,						
, ENT						
PARTM		Map (Indicate North)				
v jersey de		SEE CONTINUATION SHEET				
NEN						
		n na hanna an				

					•	•
SURROUNDING ENVIE	RONMENT: Urb:	ın 🖾	Suburban	Scatte	ered Buildings	
Open Space 🗆 🛛 🛛	Woodland 🗖	Residentia	л 🗆 л	gricultural		
Industrial Dov	wntown Commeri		півпімаў СС	ommercial 🗖		
						n fan de service de se Service de service de s
SIGNIFICANCE:					, , , , , , , , , , , , , , , , , , ,	
					an sa Na santara	a la seconda de la composición de la co
						•
					hjasj, en s	
		•			e te a	
					e las classiques	
ORIGINAL USE: res					SE: commerc	ial
PHYSICAL CONDITION REGISTER ELIGIBILIT		Good (Possible		PoorPart o		
THREATS TO SITE:	Roads D	evelopment	🗆 Zo		Deterioration	
COMMENTS:	No Threat 🖾	Uther L	L			
A three-bay build	ing with extra	bay added	l to north	1.		•
KEY CONI	RIBUJING	CONTR	LBUTING/C	ONDITIONAL	NON-	CONIRIBUIIN
REFERENCES:		-				
. –				••		· · · ·
Burlington CB	D Survey					•
						· · · ·
	obert P. Guter, prristown, NJ	ACROTERI	[ON,	TE: March-	T 1 4667	a t

