UNITED STATES DEPARTMENT OF THE INTERIOR NATIONAL PARK SERVICE

NATIONAL REGISTER OF HISTORIC PLACES INVENTORY -- NOMINATION FORM

FOR NPS USE O	VLY.	
RECEIVEDMAY	1980	
MAY	TO COMPANY OF WARRING A STATE OF THE PARTY O	**************************************
DATE ENTERED	JUN - 4 !	QΩ

		O COMPLETE NATIONAL I		
NAME	TEALE ENTITES C	OWN CLICATICOADCE C	COTTONO	
			•	
HISTORIC 16		D DDTDC		
AND/OR COMMON	FISH CREEK COVERE	D BRIDGE.		and the second s
n kindik ting kapi. Talah salah Basi	aja — Lander Miller eta (1) erra Natural eta eta eta (1) erra	ili - maylanggan ili misa yil mesa ikitasan Tanggan adalah salah ili salah s	• •	
LOCATION				• * * *
STREET & NUMBER		් ක්රම් වන ක්ෂුල්ල්ලක්ම්කර් වරේ වික්ෂ්රිත්වර්		
ondary Route 13 ne	ar junction of U.	S. Route 250 crossing	-Fish Creek (
OTTY TOWN		VICINITY OF Hundred	CONCRECCIONAL DICTO	
STATE st Virginia		CODE 54	COUNTY Wetzel	CODE / 03
		en e	5-75-80-14-44-44-44-44-44-44-44-44-44-44-44-44-	
CLASSIFICATI	OIA			
CATECORY			10.75.00.00	
	WNERSHIP Blic	STATUS		ENTUSE
		X occupied in service	AGRICULTURE	MUSEUM
XSTRUCTUREBC	NVATE	UNOCCUPIED	COMMERCIAL	PARK
	UBLIC ACQUISITION	WORK IN PROGRESS ACCESSIBLE	EDUCATIONAL	PRIVATE RESIDENC
	PROCESS	_YES: RESTRICTED	ENTERTAINMENT	RELIGIOUS
	ING CONSIDERED	X_YES: UNRESTRICTED	GOVERNMENT	SCIENTIFIC
08	HING CONSIDERED	NO	INDUSTRIAL MILITARY	X_TRANSPORTATIONOTHER:
OWNER OF PR	OPERTY			
NAME				
	: Virginia Departm	ment of Highways		
STREET & NUMBER				
1900	Washington Stree	et, East		
CITY. TOWN			STATE	05205
Charleston		VICINITY OF	West Virginia	25305
LOCATION OF	LEGAL DESCR	IPTION		
COURTHOUSE. REGISTRY OF DEEDS, ETC.	Wateral Cour	ter Court House		
STREET & NUMBER	wetzel Cour	ty Court House		
Omen a nomoch				•
CITY, TOWN	_		STATE	
New Martinsville	e		West Virgin	ia
REPRESENTA	MON IN EXIST	ING STIRVEYS	ter vol. (a. j.) a. 2. amerikansk and findere et e. j.).	and a second
•	AROIVAIN ESENDA.			
TITLE		None		
DATE				
		FEDERALSTA	TECOUNTYLOCAL	
DEPOSITORY FOR	and the second of the second o		namene de la	
AUGUST P\$4040				
SURVEY RECORDS	•		<u> </u>	



CONDITION

__EXCELLENT

X.FAIR

__DETERIORATED

__RUINS

CHECK ONE

__UNALTERED
X_ALTERED

CHECK ONE

X_ORIGINAL SITE

_MOVED DATE____

DESCRIBE THE PRESENT AND ORIGINAL (IF KNOWN) PHYSICAL APPEARANCE

The Fish Creek Covered Bridge is 12 feet-10 inches wide and 36 feet in length. Wooden siding painted barn red and a galvanized metal roof cover the superstructure. The kingpost truss has two-8inch square diagonals extending from the notched ends of the 9 x $9\frac{1}{2}$ inch bottom chord to the mortise and tenon joint at the 9 x 11 inch centerpost. Knee braces at the centerpost and at either endpost help to stiffen the frame. Metal tension straps bolted to the sides of the center post support the 8 x $9\frac{1}{2}$ inch transverse floor beam which supports the floor stringers at midspan.

Modern reinforcement consists of six 8 x 12 inch wide flange stringers that support the deck, which originally rested on wooden stringers.



SPECIFIC DATES C 1881 BUILDER/ARCHITECT Unknown STATEMENT OF SIGNIFICANCE					
1700-1799 X_1800-1899 1900-	ARTENGINEERINGMUSIC COMMERCEEXPLORATION/SETTLEMENTPHILOSOPHYCOMMUNICATIONSINDUSTRYPOLITICS/GOVERNMENTINVENTION	THEATER TRANSPORTATION OTHER (SPECIFY)			
1500-1599 1600-1699	AGRICULTUREECONOMICSLITERATUREARCHITECTUREEDUCATIONMILITARY	:SCULPTURESOCIAL/HUMANITARIAN			
PREHISTORIC	ARCHEOLOGY-PREHISTORICCOMMUNITY PLANNINGLANDSCAPE ARCHITECTUREARCHEOLOGY-HISTORICCONSERVATIONLAW	RERELIGION SCIENCE			
PERIOD	AREAS OF SIGNIFICANCE CHECK AND JUSTIFY BELOV	N			

On July 27, 1881 a committee was appointed by the Wetzel County Court for letting out a contract for a bridge to be built across Fish Creek "near the mouth of Rush". This information, obtained from Wetzel County Court Records describes the location of the present covered bridge, which crosses Fish Creek near the mouth of Rush Run near Hundred, West Virginia. The most likely date for completion of construction was

probably in 1881 (as a postcard (2) of the bridge indicates) or within a few years following. A thorough search of the court records failed to yield any further infor-

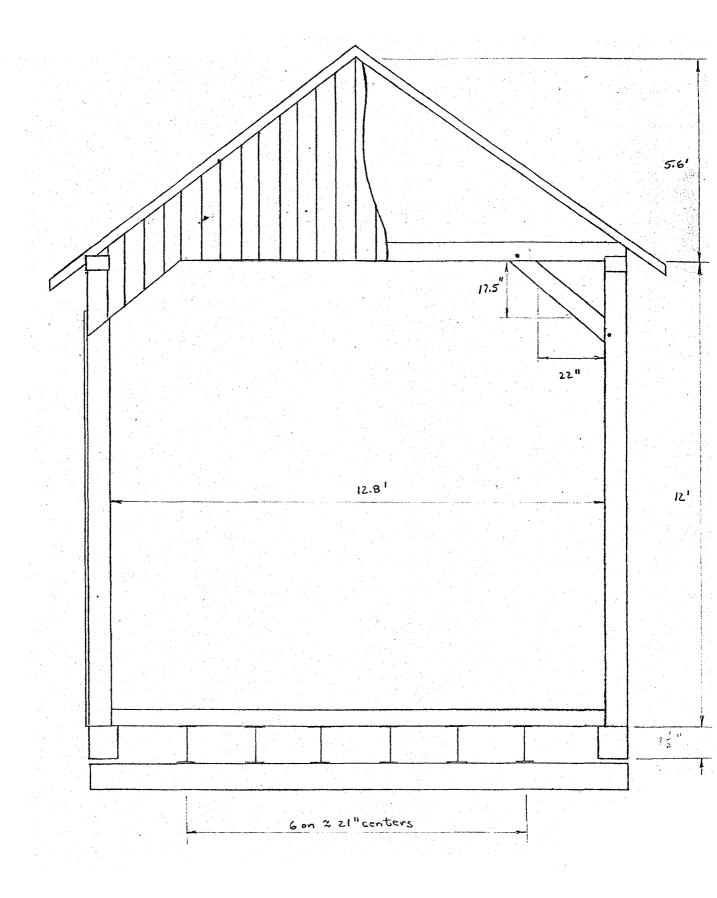
mation concerning the construction of the bridge.

The Fish Creek Covered Bridge is the only remaining covered bridge in Wetzel County, which had a number of bridges in the past. Along with the Dents Run covered bridge, the Fish Creek bridge is one of the two remaining bridges in West Virginia having the single kingpost truss design.

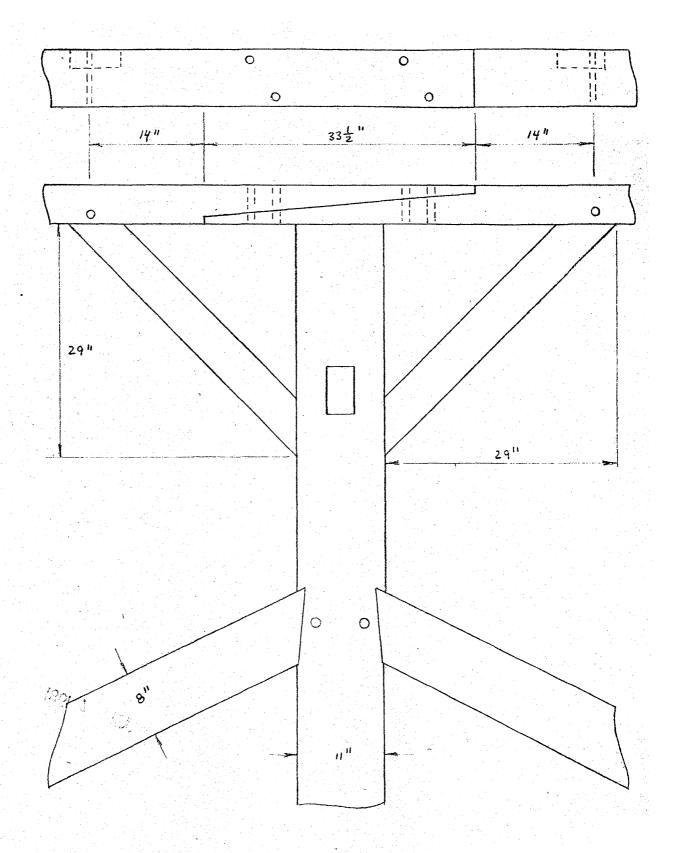
MAJOR BIBLIOGRAPHICAL REFERENCES

- 1. Order Book #1, Wetzel County Court.
- 2. Postcard Depicting the Fish Creek bridge, Hundred, West Virginia
- 3. Allen, Richard Sanders, Covered Bridges of the Middle Atlantic States.
 Brattleboro, Vermont: The Stephen Green Press, 1959, p. 86.

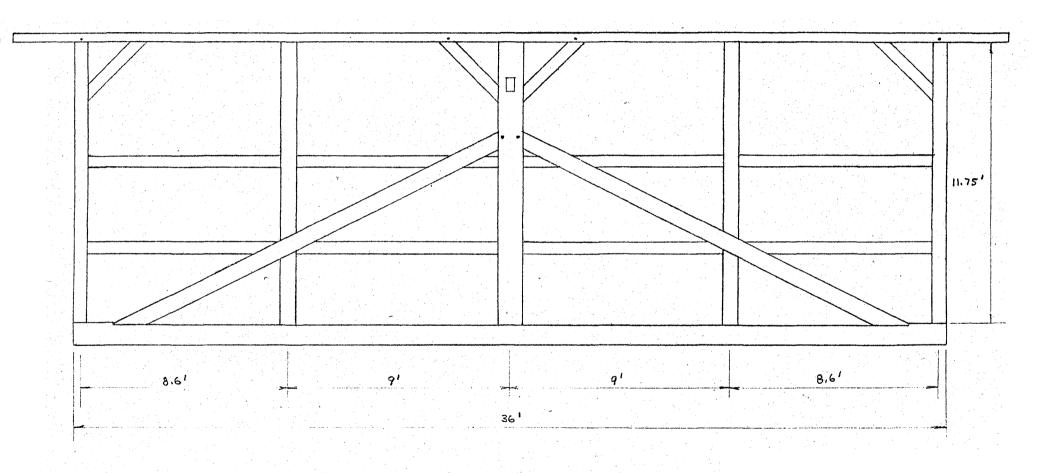
ACREAGE OF NOMINATED PROPERTY Not applicable	UTM NOT VERIFIED
QUADRANGLE NAME Hundred	FAGE WOT VERENGLE SCALE 1:24000
A 1, 7 5 4, 6 9, 7, 0 4, 3 9, 1 3, 2, 4	BITTITUTE
ZONE EASTING NORTHING	ZONE EASTING NORTHING
	District Line Line Land Land Land Land Land Land Land Land
ELI LLLLI LILLLI	Flui Lillini Lillini
	District Helphan of the kind for the second
VERBAL BOUNDARY DESCRIPTION	
in die en de la men Durallin de Africa de la composition de la composition de la composition de la composition La composition de la composition de la La composition de la	ම සහ සහ ප්රතිකාවේ දැන්නේ දැන්නේ සිට සහ සිට සහ සිට සහ සහ සහ සිට සහ සහ සිට සහ සහ සිට සහ සහ සිට සිට සහ සහ සිට සි සිට සිට සිට සිට සිට සිට සිට සිට සිට සිට
LIST ALL STATES AND COUNTIES FOR PROPER	TIES OVERLAPPING STATE OR COUNTY BOUNDARIES
The collection of the confidence of the collection of the	on the release is a made to a made the contract of the contrac
CODE CODE	COUNTY To make the modern on the profession CQDEs and item
STATE CODE	COUNTY
C.L. Kemp, Professor History of Science & ORGANIZATION Vest Virginia University	Technology and of Civil Engineering DATE
STREET & NUMBER	TELEPHONE
G14 Woodburn Hall, Town Campus	<u> </u>
forgan town	West Virginia 26056
STATE HISTORIC PRESERVATIO	
Extraorie	FTHIS PROPERTY WITHIN THE STATE IS:
	TELOCAL
NATIONAL	V G. Johnson
	National Historic Preservation Act of 1966 (Public Law 89-665). I Register and certify that it has been evaluated according to the
STATE HISTORIC PRESERVATION OFFICER SIGNATURE	
TITLE	DATE
FOR NPS USE ONLY THEREBY CERTIFY THAT THIS PROPERTY IS INCLUDED	D IN THE NATIONAL REGISTER
	DATE
KEEPER OF THE NATIONAL REGISTER ATTEST:	DATE
CHIEF OF REGISTRATION	VAIC
Chart of probabilities.	



19. FISH CREEK COVERED BRIDGE



19. FISH CREEK COVERED BRIDGE



19. FISH CREEK COVERED BRIDGE