Form 10-300 (July 1969)

I. NAME COMMON:

2. LOCATION

AND/OR HISTORIC:

CITY OR TOWN: Key West

3. CLASSIFICATION

District

Agricultural

Commercial

☐ Educational

CITY OR TOWN:

CITY OR TOWN:

TITLE OF SURVEY:

Entertainment

OWNER OF PROPERTY

STREET AND NUMBER:

STREET AND NUMBER:

Key West

DATE OF SURVEY: 1970

STREET AND NUMBER:

CITY OR TOWN:

Washington 5. LOCATION OF LEGAL DESCRIPTION COURTHOUSE, REGISTRY OF DEEDS, ETC:

Naval Station

6. REPRESENTATION IN EXISTING SURVEYS

DEPOSITORY FOR SURVEY RECORDS:

Tallahassee

National Register

Department of State

Site

STREET AND NUMBER:

Florida

CATEGORY

(Check One)

Object

■ Building

X Structure

PRESENT USE (Check One or More as Appropriate)

Department of the Navy

UNITED STATES DEPARTMENT OF THE INTERIOR NATIONAL PARK SERVICE

NATIONAL REGISTER OF HISTORIC PLACES INVENTORY - NOMINATION FORM

(Type all entries - complete applicable sections)

😠 Public

Private

☐ Both

Government Industrial

⋈ Military

Museum

c/o Chief of Naval Operations

Engineering Division, Public Works Dept.

Division of Archives, History and Records

Fort Zachary Taylor

Fort Zachary Taylor

Naval Station

T OF THE INTERIOR SERVICE	STATE:						
	COUNTY:	Florida county:					
HISTORIC PLACES							
ATION FORM	FOR NPS (Monroe FOR NPS USE ONLY					
applicable sections)	ENTRY NUMBE	ENTRY NUMBER DAT					
-pp.:		l					
	ingere La Roje II (848)	•	al.				
CODE COUNTY							
CODE	Monroe		CODE	1			
	POTTOE						
OWNERSHIP	STATUS		ESSIBLE				
			HE PUBLIC				
Public Acquisition:	Occupied	Ye X Re	s: estricted				
Being Considere	Unoccupied \overline{\infty} Unoccupied		nrestricted				
	in progress	″ \ □ No)				
ite)				-			
Park	Transportation	□ Соп	nments				
Private Residence	XX Other (Specify)						
Religious	Storage	-					
Scientific		, , , , , ,	567				
				<u></u>			
				STATE:			
······································				i,			
tions							
514	TE:	}	CODE				
	D.C. 20350	1					
				-00			
blic Works Dept.				COUNTY:			
				ΤΥ:			
STA	TE		CODE				
	Florida						
				m			
				ENTRY NUMBER			
Federal X S	tate 🗌 County	☐ Local		۲ ^۲			
				Z Z			
story and Records	Management			JE R			
01 East Gaines Str	eet						
STA	TE:		CODE	+-			
`	Florida			0			

Z 0 2 Z ш ш

DESCRIPTION	Ι			(Chec	k One)			
CONDITION	☐ Excellent	☐ Good	☐ Fair	☐ Dete	eriorated	Ruins	Unexposed	
CONDITION	(Check One)				(Check One)			
	∑ Alter	ed	Unaltered	ı		☐ Moved	Coriginal Site	
DESCRIBE THE PE	RESENT AND ORI	GINAL (if kno	WD) PHYSICA	I APPEA	RANCE			

Fort Taylor is a product of the Bernard Board system of harbor defenses devised in 1821. Most of the fortifications resulting from the Board were replacement and restoration of older works. Fort Taylor was one of the few entirely new coastal defenses. Some of the principal forts of the system are the most spectacular defense structures to come out of any era of military architecture. These fortifications were a large group of massive walled forts embodying structural durability, heavy armament, and enormous firepower.

The original structure, largely built between 1844 and 1850, was reached by a 1,000 foot long pier, with entrance over a drawbridge at the gate on the landward side or gorge. By continuous filling the fort is now landlocked. The gorge face of the trapezoid-like structure was 494 feet in length; the north face, 335 feet; the front face, 319 feet; and, the south flank face, 335 feet. The gate and sally port pierced the middle of the gorge and led into the parade.

The fort was a three-tier structure, the third tier actually consisting of an earth-filled terreplein and parapet designed to prevent penetration by fragments of shells exploding over the living quarters. The gorge contained over 60 rooms consisting of officer's quarters, company barracks rooms, kitchens, closets, fireplaces, offices, storerooms, and washrooms. Thirty to 36 windows per tier faced the land and 22 windows per tier faced the parade. Twelve doors on the first tier face the parade. There were six guns on the first tier and 22 on the second. The terreplein contained two barbette guns, one on the terreplein of each half bastion.

Each of the three remaining faces contained 14 guns per tier and on the terreplein, 14 barbette emplacements, one above each casemate. The west and south bastions each contained two guns in the lower tier, three on the second and one on the terreplein. Under each lower tier casemate and living quarters, cisterns collected rain water through an ingenious system of pipes. Communication between the lower tier and the terreplein in the three casemated sides was assured by four spiral stairways.

Alterations of the Defenses

The Bernard Board fortifications were technically an impressive combination of design excellence, construction quality and armament power. But they became obsolete during the Civil War due to the appearance of the rifled gun. The elongated projectiles had greater mass and penetrating power than the smooth bore's round shot of the same diameter and could reduce vertical walls to rubble. With the approach of the Spanish American War, the Army again examined the defenses at Fort Taylor and found that her guns were outranged by those of the new battleships. A new-type battery was installed.

SIGNIFICANCE			
 PERIOD (Check One or More as A	ppropriate)		
Pre-Columbian	16th Century	18th Century	20th Century
☐ 15th Century	☐ 17th Century	19th Century	
SPECIFIC DATE(S) (If Applicable	e and Known)		
AREAS OF SIGNIFICANCE (Chec	k One or More as Appropr	riate)	
Abor iginal	Education	□ Political	Urban Planning
Prehistoric	Engineering	Religion/Phi-	Other (Specify)
☐ Historic	☐ Industry	losophy	
☐ Agriculture	Invention	Science	
Architecture	Landscape	Sculpture	
☐ Art	Architecture	Social/Human-	
☐ Commerce	Literature	itarian	
☐ Communications	XX Military	☐ Theater	
☐ Conservation	Music Music	Transportation	
I			and the second s

STATEMENT OF SIGNIFICANCE

Fort Zachary Taylor defended the naval station at Key West, Florida -the most important naval base during the Spanish-American War. The Osceola battery, an implacement called for by the Endicott Board in the late 1880's, was installed in 1896 within the partially dismantled fortification originally constructed between 1844 and The disappearing guns of the battery as well as those of the fortified martelo towers defended the headquarters and fleet of the North Atlantic Squadron under the command of Admiral William T. Sampson. The U.S.S. Maine left Key West for Havana harbor on January 25, 1898, and when it was blown up the news was received first at Key West. It was from Key West that the Cuban blockade was commanded and from that base that Admiral Sampson, joined by Commodore Winfield S. Schley, set sail with the White Squadron to confront Spanish Admiral Cervera. They succeeded in destroying his fleet at Santiago on July 3, 1898. The victory at Santiago virtually ended the war.

Of lesser importance were the other defensive roles of Fort Taylor at different times in the Nation's history. Fort Zachary Taylor defended the strategic harbor and Naval Station at Key West, Florida, for over a century. Although never attacked, it guarded the headquarters for the naval blockade of Confederate Gulf ports and the more than 299 prizes captured during that blockade. Along with Fort Jefferson, Fort Taylor guarded Key West's forward position in the Gulf. Fort Taylor joins Forts Pickens and Jefferson as the three Federal fortifications never seized by Confederate forces. Unlike many similiar fortifications, Fort Taylor exemplifies a century of defense modification from pre-Civil War days, through the Spanish-American War, to a third generation of alterations in World War II. Additionally, Fort Taylor is potentially one of the largest repositories of Civil War ordnance--the very same ordnance directely associated with the Fort.

History

Key West first attracted military attention in 1823 when the naval station was established to base the West Indies Squadron which was

9	MA IOP RI	BLIOGRAPHI	CAL DE	EEDENCE									
🕮													
	Vaughn	Camp, Jr.,	, ''Car	otain Bi	rann	an's I	Οi.	lemma:	Key W	lest 18	61," <u>T</u>	'eques	ta:
		The Journ XX (1960)	lai 0]	t the Hi	LSTO	rical	A:	ssociat	ion of	South	ern Flo	rida,	No.
		XX (1900)	, 51.	-44.									
	Emmanue	1 R Lewis	. Sa	iconet I	in Zám í :	i fi aa		o or all or Salar a salar	41. 2 17.2	** 1 0		,	
		1 R. Lewis	ory I	listory	CMA	ching	110	ons or	the Un	ited S	tates:	An	
	•	Introduct 1970).	-01y 1	1130019	(na	Sittif	LOI	I. SIIII	cnsoni	an ins	titutio	n Pre	ss,
		1070).							* . "				
	Clayton	D. Roth,	Jr	"150 Ye	ars	of De	e f	ense Ac	tivity	in Ke	v West	1820.	-1070 1
		requesta	NO.	XX (197	70),	33-51	L.	31130 AC	CIVICY	III KC	y Hest,	1020	-1970,
10		PHICAL DAT	A					r					
	I	TITUDE AND L G A RECTANGE					0				GITUDE CO POINT OF		
				l			R				AN TEN AC		
	CORNER	LATITUDE			GITUD				ATITUDE		 	ONGITUE	
	NW De	egrees Minutes S o ,	econds	Degrees Mi o	nutes:	Seconds "		Degrees		Seconds 51 -	,	Minutes 48	Seconds
	NE NE	о ,		0	,	n		24.0	32	31 "	810	40	3/ "
	SE	۰ ,	,,	۰	,	,,							
	SW	o ,		o	,	,,							
		ATE ACREAGE	OF NOM	INATED PE	OPER	RTY:	- 3	3-1/2 a	cres		·		
	LIST ALL S	TATES AND CO	UNTIES	FOR PROP	ERTIE	ES OVER	LA	PPING STA	TE OR C	OUNTY BO	DUNDARIES		
	STATE:					CODE	_ [COUNTY					CODE
							1						
	STATE:					CODE	վ ՙ	COUNTY:					CODE
							\perp						
	STATE:					CODE	┨`	COUNTY:					CODE
				· · · · · · · · · · · · · · · · · · ·		CODE	+	2011177					CODE
	STATE:					CODE	┨`	COUNTY:					CODE
	EODU DI	REPARED BY				L	1						
100000	NAME AND												
	Benjar	min Levy,	Histo	rian									
	ORGANIZA	TION Divisi	on of	Histor	у, (Office	0	f Arch	eology	and	DATE		
	Historic Preservation, National										2/5	/73	
	STREET AN	ID NUMBER:											
	1100 1	L Street,	N.W.										
	CITY OR TO						s	TATE					CODE
<u> </u>	Washington 12							D.C.					
12	. STATE L	IAISON OFFI	CER CE	RTIFICAT	ION		1	N,	ATIONAL	REGIST	ER VERIF	ICATIO	N
	As the d	esignated Stat	e Liaiso	on Officer i	for the	Na-							
	tional Hi	istoric Preserv	ation A	ct of 1966	(Publi	ic Law		-		_	roperty is	included	in the
	89-665),	I hereby nomin	ate this	s property i	or inc	clusion	National Register.						
	in the Na	ational Registe	er and c	ertify that	it has	been							
	evaluate	d according to	the crit	teria and p	rocedu	res set							
	forth by the National Park Service. The recommende				mended		Chief. C	Office of	Archeolog	y and Hist	oric Pre	servation	
	level of	significance of	f this no				-	,		J	•		
	Nati	ional 🗌	State		ocal								
								Date					
	Name									·····			
								ATTEST	`:				:
	Title												
									Keepe	t of The I	Vational R	egister	
									- 4			O 1	
	Date						11	Date					*

Form 10-300a (July 1969)

UNITED STATES DEPARTMENT OF THE INTERIOR NATIONAL PARK SERVICE

NATIONAL REGISTER OF HISTORIC PLACES INVENTORY - NOMINATION FORM

TATE	
Florida	
OUNTY	
Monroe	
FOR NPS USE ONL	Y
ENTRY NUMBER	DATE

Fort Zachary Taylor

(Continuation Sheet)

(Number all entries)

7. Description

(Continued)

Page 1

The transformation of Fort Taylor resulted in the obliteration of the second and third tiers of the structure. The most interesting aspect of the modification took place at the south flank and front curtains. After removal of the obsolete ordnance and the reduction of the upper levels, the guns and stores were then dumped into an 8-casemate section of the lower tier, and rubble and sand thrown in after them. The concrete battery was poured along the rear line of the casemates thus sealing them. In filling empty spaces between the old and new construction, old cannon were again used in spots. Rubble, sand, and sod were dumped to even up the slopes of the battery. This new structure, named Battery Osceola, contained two emplacements for model 1896 12-inch disappearing rifles and four pits for 8-inch mortars. The battery may also have contained rapid fire guns. During World War II, a 5-inch anti-aircraft gun was positioned on top of the remnants of the spiral stairway of the west bastion and another one on the left flank of the mortar pits.

Associated with the Fort are two "martelo towers." West martelo tower has been seriously impacted by its use as an artillery target. East martelo tower is in good condition and is located 2-1/2 miles east of the Fort at Key West International Airport on U.S. Route AlA. It is occupied by both the Art Gallery of Key West and the Historical Society of Key West. Not completed during the Civil War it was fortified during the Spanish American War.

The Excavation

Under authorization from the commanding officer of the Naval Station, the base Historical Committee began limited excavation. The operation emptied two-and-a-half casemates and recovered, (1) 7,000 gallon per day pre-Civil War desalinization plant, (2) two 10-inch Rodman clumbiads, (3) one 8-inch Coehorn siege mortar, (4) two 10-inch columbiads, 1853 and 1854, (5) one 300-pounder Parrott rifle, (6) 1,500 cannon balls of various calibers, (7) iron cannon carriages and spare parts. It is estimated that still remaining in each of the 16 additional filled casemates are (1) two 10-inch Rodmans on carriages, (2) 3 or 4 Parrott rifle carriages, (3) iron wheels, forks, carriages, canister, grape, and an average of 1,200, 8 and 10-inch cannon balls. What is more, in the concrete fill behind the south curtain lie 75 to 100 cannon, seven of which are visible--six, 10-inch Rodmans and one 300-pounder Parrott rifle. Reportedly, three, 15-inch Rodmans are buried in the fill between the front curtain and the concrete mortar pits.

Form 10-300a (July 1969)

UNITED STATES DEPARTMENT OF THE INTERIOR NATIONAL PARK SERVICE

NATIONAL REGISTER OF HISTORIC PLACES INVENTORY - NOMINATION FORM

STATE	
Florida	
COUNTY	
Monroe	
FOR NPS USE ONL	Y
ENTRY NUMBER	DATE

Fort Zachary Taylor

(Continuation Sheet)

(Number all entries)

8. Significance

(Continued)

page 1

created to destroy Caribbean piracy. Strategically, the base, situated in a safe harbor, commanded and provided access to the Gulf of Mexico and a large portion of the Caribbean Sea. With the routing of the pirates and increases in yellow fever, the squadron was removed in 1826. The only operation remaining was a coaling and supply station which seems to have been upgraded to a naval depot in 1856. In the 1830's several companies of infantry were stationed at Key West in the wake of Indian uprisings. During the following decade, construction of Fort Zachary Taylor began as part of the Bernard Board's effort to strengthen the Florida coasts.

With the onset of the Civil War, Florida let pass the opportunity of seizing Fort Taylor. The Civil War intensified activity at Key West. With the blockade of Southern ports, the headquarters of the Gulf Blockading Squadron was established at Key West. When the squadron was divided into east and west sections, Key West remained headquarters for the East. The East Squadron captured 299 Confederate blockaderunners which were brought before the prize-court (the building is destroyed), condemned, and sold at auction. At the same time, the naval station provided comfort and safety for merchantmen bound for northern ports. During the Civil War and the establishment of the blockade, Fort Taylor defended the Naval Station although it was never attacked and the lack of a Confederate navy made an attack a problematical operation.

At the end of the Civil War, the naval station reverted once again to a coaling and supply point. In 1870 the Army withdrew its garrison from the Fort which was then used for storage. Permanent defenses decayed swiftly, but by 1889 some observers expressed a concern that the Nation's defenses were becoming vulnerable to the new iron-clads equipped with heavy rifled cannon. Anticipating a conflict with Spain, the Navy enlarged the Naval Station and the Army reactivated the post. An artillery battery arrived in 1896 and "modernization" of the defenses were completed by 1899. The Army enlarged Key West Barracks and prepared the post's hospital for an expected large number of casualties.

During the Spanish-American War, Key West Naval Station was the most important base in the Nation. Headquarters was established there for the North Atlantic Squadron under the command of William T. Sampson. Admiral Sampson was given the New York (Flagship), Iowa, Indiana, and the Oregon. The U.S.S. Maine left Key West for Havana harbor on January 25, 1898, and when it was blown up the news was received first at Key West. It was from Key West that the Cuban blockade was commanded and from that base that Admiral Sampson, joined by Commodore Winfield S. Schley, set sail with the White Squadron to confront Spanish Admiral

Form 10-300a (July 1969)

UNITED STATES DEPARTMENT OF THE INTERIOR NATIONAL PARK SERVICE

NATIONAL REGISTER OF HISTORIC PLACES INVENTORY - NOMINATION FORM

STATE	
Florida	
COUNTY	
Monroe	
FOR NPS USE ONL	_Y
ENTRY NUMBER	DATE

Fort Zachary Taylor

(Continuation Sheet)

(Number	all	entries)	

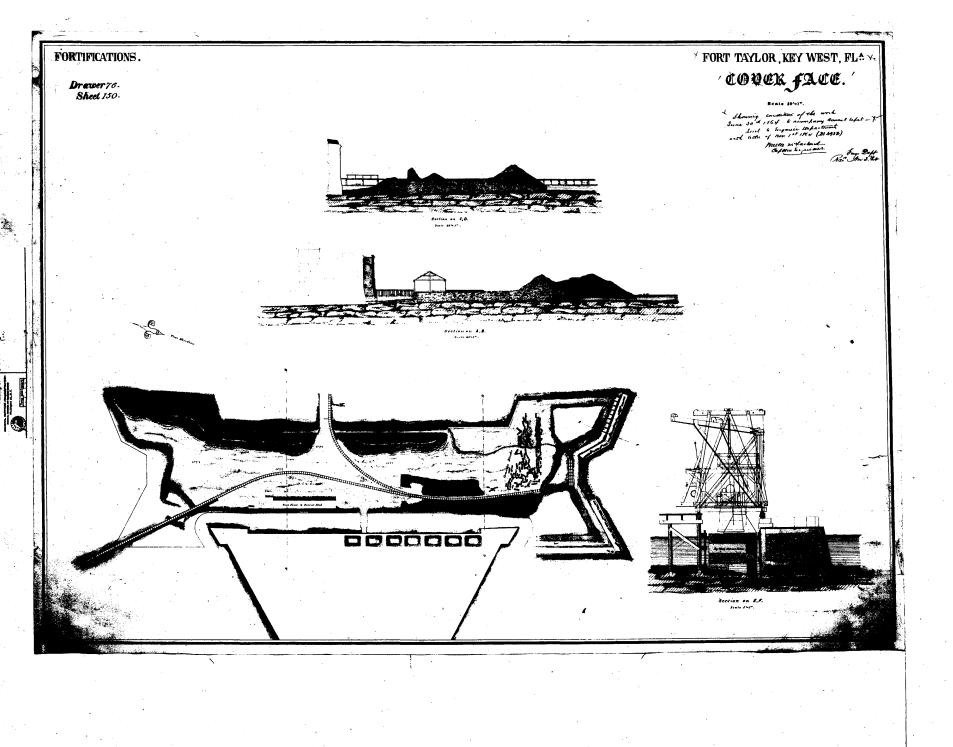
8. Significance


(Continued)

page 2


Cervera. They succeeded in destroying his fleet at Santiago on July 3, 1898. The victory at Santiago virtually ended the war.

After the Spanish-American War, the defense role of Fort Taylor diminished. While the Naval Station became headquarters for the Seventh Naval District during World War I, Fort Taylor did not assume its traditional role of defense at this time. While the status of the Naval Station wavered between the World Wars, by 1942 the Seventh Naval District was reestablished at Key West with a relatively significant role in submarine defense. At this time Fort Taylor reasserted its defense role and served as an emplacement for antiaircraft artillery. Two years after the war the Army entirely abandoned Key West and turned Fort Taylor over to the Navy.






FORT TAYLOR, KEY WEST, FLORIDA.—From a Drawing by a Member of the Garrison.—[See preceding Page.]



TUE FORTIFICATIONS AT KEY WEST, FLORIDA -- FORT TATLOR. CAPT. JOHN BRENNAN. COMMANDER. U. S. A., IN POSSESSION OF THE UNITED STATES GOVERNMENT. -- FROM A SKRICH BY AN OFFICER





THE NAVAL REVIEW-KEY WEST, FROM THE MARTELLO TOWER-FORT TAYLOR AND FLEET IN THE DISTANCE.—Drawn by Granville Perrins.—[See Page 348.]

