

NAME: Ranger Station Cabin--Belly River Ranger Station Historic District LOCATION: Glacier National Park, MT Alp A. PHOTOGRAPHER: Dave Shea DATE OF PHOTOGRAPH: August 1975 LOCATION OF NEGATIVE: Rocky Mountain Regional Office, National Park Service, Denver, CO PHOTO NUMBER: 1



NAME: Ranger Station (LCS-188), Bellv River Ranger Station, Historic District LOCATION: Glacier National Park MRA.MT PHOTOGRAPHER: Glacier National Park DATE: 9/25/83 VIEW: SW Corner LOCATION OF NEGATIVE: Rocky Mountain Regional Office, National Park Service, Denver, CO **PHOTO:** 1




NAME: Barn and Residence--Belly River Ranger Station Historic District LOCATION: Glacier National Park, MT PHOTOGRAPHER: Dave Shea DATE OF PHOTOGRAPH: August 1975 LOCATION OF NEGATIVE: Rocky Mountain Regional Office, National Park Service, Denver, CO PHOTO NUMBER: 2



NAME: Fire Cache--Belly River Ranger Station Historic District LOCATION: Glacier National Park, MT PHOTOGRAPHER: Dave Shea DATE OF PHOTOGRAPH: August 1975 LOCATION OF NEGATIVE: Rocky Mountain Regional Office, National Park Service, Denver, CO PHOTO NUMBER: 4



NAME: Trail Cabin (LCS-492), Belly River Ranger Station, Historic District LOCATION: Glacier National Park, MT PHOTOGRAPHER: Glacier National Park MUANT DATE: 9/25/83 VIEW: SW Corner LOCATION OF NEGATIVE: Rocky Mountain Regional Office, National Park Service, Denver, CO PHOTO #: 1



NAME: Trail Quarters--Belly River Ranger Station Historic District MRA LOCATION: Glacier National Park, MT PHOTOGRAPHER: Dave Shea DATE OF PHOTOGRAPH: August 1975 LOCATION OF NEGATIVE: Rocky Mountain Regional Office, National Park Service, Denver, CO PHOTO NUMBER: 4



NAME: Woodshed (LCS-490), Belly River Ranger Station. Historic District LOCATION: Glacier National Park MRA MA PHOTOGRAPHER: Glacier National Park DATE: 9/25/83 VIEW: SW Corner LOCATION OF NEGATIVE: Rocky Mountain Regional Office, National Park Service, Denver, CO PHOTO #: 1



NAME: Woodshed (LCS-490) Belly River Ranger Station, Historic District LOCATION: Glacier National Park PHOTOGRAPHER: Glacier National Parkment Met DATE: 9/25/83 VIEW: NE Corner LOCATION OF NEGATIVE: Rocky Mountain Regional Office, National Park Service, Denver, CO PHOTO #: 2



NAME: Outhouse Belly River RS Historic District LOCATION: Glacier National Park PHOTOGRAPHER: Glacier National Park MAAMT DATE: 9/25/83 VIEW: NE Corner LOCATION OF NEGATIVE: Rocky Mountain Regional Office, National Park Service, Denver, CO PHOTO #: 1



NAME: Outhouse Belly River Ranger Station Historic District LOCATION: Glacier National Park PHOTOGRAPHER: Glacier National Park MAA M DATE: 9/25/83 VIEW: SW Corner LOCATION OF NEGATIVE: Rocky Mountain Regional Office, National Park Service, Denver, CO PHOTO #: 1




NAME: Tent #2, Belly River Ranger Station Historic District LOCATION: Glacier National Park MRA MT PHOTOGRAPHER: Glacier National Park DATE: 9/25/83 VIEW: SW Corner LOCATION OF NEGATIVE: Rocky Mountain Regional Office, National Park Service, Denver, CO PHOTO #: 2



NAME: Tent #1 Belly River RS Historic District LOCATION: Glacier National Park MA, MT PHOTOGRAPHER: Glacier National Park DATE: 9/25/83 VIEW: SW Corner LOCATION OF NEGATIVE: Rocky Mountain Regional Office, National Park Service, Denver, CO PHOTO #: 2







Belly River Ranger Station HS 188 Belly Ruler BSHD Glacurco, NT. Glacur NP Pholo # Z



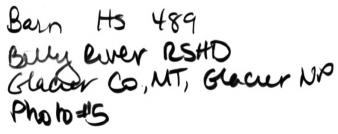
Belly River Ranger Station HS 188 Belly River RSHD Glacoer CO., MT, Gleccer NP Photo #3




Belly River Ranger Station

## HS 188 Belly River RBHD Glasser Co., MT, Glacuer NP Photo #4





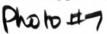








## HS 491 Belly Rever RSHD Glacer 60, MT, Glacer NP





Pit Toilet

## HS 491 Bully River 18HD Charler Co., MT, Blacker NP Pholo#8



