

FOR NPS USE ONLY NATIONAL PARK SERVICE MAY 17 1976 RECIEVED NATIONAL REGISTER OF HISTORIC PLACES PROPERTY PHOTOGRAPH FORM SEP 2 7 1976 DATE ENTERED SEE INSTRUCTIONS IN HOW TO COMPLETE NATIONAL REGISTER FORMS TYPE ALL ENTRIES -- ENCLOSE WITH PHOTOGRAPH **NAME** HISTORIC AND/OR COMMON El Presidio Historic District **LOCATION** STATE Arizona Tucson CITY, TOWN VICINITY OF **PHOTO REFERENCE** PHOTO CREDIT **DATE OF PHOTO** Janet Stewart 1975 NEGATIVE FILED AT 5145 North Campana Circle Tucson, Arizona 85718 **IDENTIFICATION** DESCRIBE VIEW, DIRECTION FTC IF DISTRICT GIVE BUILDING NAME & STREET PHOTO NO. Gustav Hoff House, 127 Franklin Street (1) from the southeast



UNITED STATES DEPARTMENT OF THE LATERIOR NATIONAL PARK SERVICE NATIONAL REGISTER OF HISTORIC PLACES PROPERTY PHOTOGRAPH FORM SEE INSTRUCTIONS IN HOW TO COMPLETE NATIONAL REGISTER FORMS TYPE ALL ENTRIES -- ENCLOSE WITH PHOTOGRAPH **NAME** HISTORIC AND/OR COMMON **LOCATION**

SEP 2 7 1976 DATE ENTERED

MAY 17 1976

FOR NPS USE ONLY

RECIEVED

El Presidio Historic District

CITY, TOWN

PHOTO CREDIT

VICINITY OF

STATE

NEGATIVE FILED AT 5145 North Campana Circle, Tucson

IDENTIFICATION

Jules Flin-ElCharro Restaurant

DESCRIBE VIEW, DIRECTION, ETC. IF DISTRICT, GIVE BUILDING NAME & STREET

PHOTO REFERENCE Janet Stewart

DATE OF PHOTO

Arizona

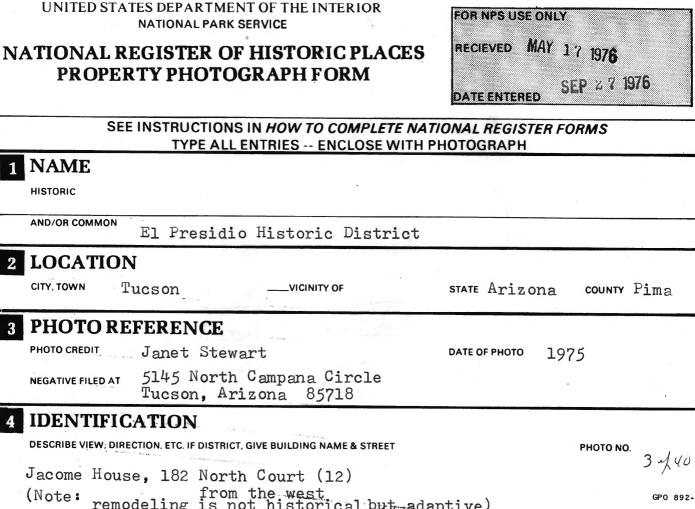
COUNTY Pima

PHOTO NO.

1975

Tucson







UNITED STATES DEPARTMENT OF THE INTERIOR FOR NPS USE ONLY NATIONAL PARK SERVICE RECIEVED MAY 17 1976 NATIONAL REGISTER OF HISTORIC PLACES PROPERTY PHOTOGRAPH FORM SEP 2 7 1976 DATE ENTERED SEE INSTRUCTIONS IN HOW TO COMPLETE NATIONAL REGISTER FORMS TYPE ALL ENTRIES -- ENCLOSE WITH PHOTOGRAPH NAME HISTORIC AND/OR COMMON El Presidio Historic District LOCATION county Pima state Arizona __VICINITY OF Tucson CITY, TOWN **PHOTO REFERENCE** DATE OF PHOTO 1975 рното сперіт Janet Stewart 5145 North Campana Circle NEGATIVE FILED AT Tucson, Arizona 85718 **IDENTIFICATION** PHOTO NO. DESCRIBE VIEW, DIRECTION, ETC. IF DISTRICT, GIVE BUILDING NAME & STREET 4 0/40 Cordova House, 171-177 North Meyer (13) Restoration Note: North patio wall, at right, GPO 892-45 is new construction in Sonoran tradition of adobe building.



FOR NPS USE ONLY NATIONAL PARK SERVICE MAY 1 7 1976 RECIEVED NATIONAL REGISTER OF HISTORIC PLACES PROPERTY PHOTOGRAPH FORM DATE ENTERED SEP 2 7 1976 SEE INSTRUCTIONS IN HOW TO COMPLETE NATIONAL REGISTER FORMS TYPE ALL ENTRIES -- ENCLOSE WITH PHOTOGRAPH NAME HISTORIC AND/OR COMMON El Presidio Historic District LOCATION Tucson STATE Arizna county Pima CITY, TOWN VICINITY OF **PHOTO REFERENCE** Janet Stewart PHOTO CREDIT 1975 **DATE OF PHOTO** 5145 North Campana Circle **NEGATIVE FILED AT** Tucson, Arizona 85718 IDENTIFICATION Taken from the Transamerica Bldg., 177 North Chur from the southeast DESCRIBE VIEW, DIRECTION, ETC. IF DISTRICT, GIVE BUILDING NAME & STREET Birds Eye View of North Court (right foreground) and North Meyer (to left) Pyramidal roofed bldg. at Meyer

GP0 892-

and Franklin is Coman Market (4) west of it is Thorr



FOR NPS USE ONLY NATIONAL PARK SERVICE MAY 17 1976 RECIEVED NATIONAL REGISTER OF HISTORIC PLACES PROPERTY PHOTOGRAPH FORM SEP 2 7 1976 DATE ENTERED SEE INSTRUCTIONS IN HOW TO COMPLETE NATIONAL REGISTER FORMS TYPE ALL ENTRIES -- ENCLOSE WITH PHOTOGRAPH NAME HISTORIC AND/OR COMMON El Presidio Historic District LOCATION CITY, TOWN VICINITY OF Tucson STATE Arizona COUNTY Pima **PHOTO REFERENCE PHOTO CREDIT** Janet Stewart **DATE OF PHOTO** 1975 NEGATIVE FILED AT 5145 North Campana Circle

Tucson, Arizona 85718

from the southeast

IDENTIFICATION

DESCRIBE VIEW, DIRECTION, ETC. IF DISTRICT, GIVE BUILDING NAME & STREET

Troy McCleary House, 241-245 West Franklin (5)

PHOTO NO.



UNITED STATES DEPARTMENT OF THE INTERIOR FOR NPS USE ONLY NATIONAL PARK SERVICE MAY 17 1976 RECIEVED NATIONAL REGISTER OF HISTORIC PLACES PROPERTY PHOTOGRAPH FORM SEP 2 7 1976 DATE ENTERED SEE INSTRUCTIONS IN HOW TO COMPLETE NATIONAL REGISTER FORMS TYPE ALL ENTRIES -- ENCLOSE WITH PHOTOGRAPH **NAME** El Presidio Historic District HISTORIC AND/OR COMMON El Presidio Historic District **LOCATION**

CITY, TOWN Tucson _VICINITY OF

STATE Arizona COUNTY Pima

PHOTO REFERENCE PHOTO CREDIT Janet Stewart **DATE OF PHOTO** 1975

Tucson Gas and Electric Company Building, 220 West Sixth Street.

NEGATIVE FILED AT

DESCRIBE VIEW, DIRECTION, ETC. IF DISTRICT, GIVE BUILDING NAME & STREET

IDENTIFICATION

5145 North Campana Tucson, Arizona 85718

Streetscape of North Meyer Avenue (west side), with

PHOTO NO.



FOR NPS USE ONLY NATIONAL PARK SERVICE MAY 17 1976 RECIEVED NATIONAL REGISTER OF HISTORIC PLACES PROPERTY PHOTOGRAPH FORM SEP 2 7 1976 DATE ENTERED SEE INSTRUCTIONS IN HOW TO COMPLETE NATIONAL REGISTER FORMS TYPE ALL ENTRIES -- ENCLOSE WITH PHOTOGRAPH NAME HISTORIC AND/OR COMMON El Presidio Historic District LOCATION Tucson CITY, TOWN STATE Arizona county Pima VICINITY OF **PHOTO REFERENCE** Janet Stewart PHOTO CREDIT DATE OF PHOTO 1975 5145 North Campana **NEGATIVE FILED AT** Tucson, Arizona 85718 **IDENTIFICATION** DESCRIBE VIEW, DIRECTION, ETC. IF DISTRICT, GIVE BUILDING NAME & STREET PHOTO NO. Sam Hughes Property, 135-137 West Washington 8 ml 4



UNITED STATES DEPARTMENT OF THE INTERIOR FOR NPS USE ONLY NATIONAL PARK SERVICE RECIEVED MAY 17 1976 NATIONAL REGISTER OF HISTORIC PLACES PROPERTY PHOTOGRAPH FORM SEP 2 7 1976 DATE ENTERED SEE INSTRUCTIONS IN HOW TO COMPLETE NATIONAL REGISTER FORMS TYPE ALL ENTRIES -- ENCLOSE WITH PHOTOGRAPH **NAME** HISTORIC AND/OR COMMON El Presidio Historic District LOCATION STATE Arizona Pima _VICINITY OF COUNTY CITY, TOWN Tucson **PHOTO REFERENCE** DATE OF PHOTO 1975 PHOTO CREDIT Janet Stewart **NEGATIVE FILED AT** 5145 North Campana Tucson, Arizona 85718 **IDENTIFICATION** DESCRIBE VIEW, DIRECTION, ETC. IF DISTRICT, GIVE BUILDING NAME & STREET PHOTO NO. Verdugo House, 317-325 North Main Avenue from the southwest

o miri book .torie effect. or perhaps for the effect. Wood trim o Note: Just the front portion of the house is stuccoed and that is

FOR NPS USE ONLY NATIONAL PARK SERVICE MAY 17 1976 RECIEVED NATIONAL REGISTER OF HISTORIC PLACES PROPERTY PHOTOGRAPH FORM SEP 2 7 1976 DATE ENTERED SEE INSTRUCTIONS IN HOW TO COMPLETE NATIONAL REGISTER FORMS TYPE ALL ENTRIES -- ENCLOSE WITH PHOTOGRAPH NAME HISTORIC AND/OR COMMON El Presidio Historic District LOCATION Tucson STATE Arizona county Pima CITY, TOWN VICINITY OF **PHOTO REFERENCE** ARIZONA HISTORICAL SOCIETY PHOTO CREDIT DATE OF PHOTO circa 1930 Arizona Historica Society **NEGATIVE FILED AT** 949 East 2nd Street - Tucson, Arizona 85719 **IDENTIFICATION** DESCRIBE VIEW, DIRECTION, ETC. IF DISTRICT, GIVE BUILDING NAME & STREET PHOTO NO. 10 M/6 Mrs. Hiram Stevens (Petra) in frostevens House, 151 North Main Avenue P.T.O.



E01:801:408851:8010190 NATIONAL PARK SERVICE MAY 17 1976 RECIEVED NATIONAL REGISTER OF HISTORIC PLACES PROPERTY PHOTOGRAPH FORM SEP 2 7 1976 DATE ENTERED SEE INSTRUCTIONS IN HOW TO COMPLETE NATIONAL REGISTER FORMS TYPE ALL ENTRIES -- ENCLOSE WITH PHOTOGRAPH NAME HISTORIC AND/OR COMMON El Presidio Historic District LOCATION Tucson STATE Arizona county Pima VICINITY OF CITY. TOWN **PHOTO REFERENCE** Janet Stewart PHOTO CREDIT 1975 **DATE OF PHOTO** 5145 North Campana **NEGATIVE FILED AT** Tucson, Arizona 85718 **IDENTIFICATION** DESCRIBE VIEW, DIRECTION, ETC. IF DISTRICT, GIVE BUILDING NAME & STREET PHOTO NO. North portion of Hiram Stevens House, 151 North Main 11 /4 at left is south of J. Knox Corbett property GPO 892 from west



FOR NPS USE ONLY NATIONAL PARK SERVICE MAY 17 1976 RECIEVED NATIONAL REGISTER OF HISTORIC PLACES PROPERTY PHOTOGRAPH FORM SEP 2 7 1976 DATE ENTERED SEE INSTRUCTIONS IN HOW TO COMPLETE NATIONAL REGISTER FORMS TYPE ALL ENTRIES -- ENCLOSE WITH PHOTOGRAPH NAME HISTORIC AND/OR COMMON El Presidio Historic District LOCATION Tucson COUNTY Pima Arizona CITY, TOWN VICINITY OF PHOTO REFERENCE 1975 **PHOTO CREDIT DATE OF PHOTO** Janet Stewart 5145 North Campana **NEGATIVE FILED AT** Tucson, Arizona 85718 **IDENTIFICATION** PHOTO NO. DESCRIBE VIEW, DIRECTION, FTC. IF DISTRICT, GIVE BUILDING NAME & STREET J. Knox Corbett House 170 North Main Arrange for atmost acons inin with whate 11



UNITED STATES DEPARTMENT OF THE INTERIOR FOR NPS USE ONLY NATIONAL PARK SERVICE MAY 17 1976 RECIEVED NATIONAL REGISTER OF HISTORIC PLACES PROPERTY PHOTOGRAPH FORM SEP 2 7 1976 DATE ENTERED SEE INSTRUCTIONS IN HOW TO COMPLETE NATIONAL REGISTER FORMS TYPE ALL ENTRIES -- ENCLOSE WITH PHOTOGRAPH **NAME** HISTORIC

AND/OR COMMON El Presidio Historic District

LOCATION

Tucson. CITY, TOWN VICINITY OF

Tucson, Arizona 85718

PHOTO REFERENCE Janet Stewart PHOTO CREDIT

NEGATIVE FILED AT

IDENTIFICATION

223 North Main Avenue

5145 North Campana Circle

DESCRIBE VIEW, DIRECTION, ETC. IF DISTRICT, GIVE BUILDING NAME & STREET

West facade entry, Sam Hughes House

DATE OF PHOTO

STATE Arizona county

Pima

1975

PHOTO NO.



FOR NPS USE ONLY NATIONAL PARK SERVICE MAY 17 1976 RECIEVED NATIONAL REGISTER OF HISTORIC PLACES PROPERTY PHOTOGRAPH FORM SEP 2 7 1976 DATE ENTERED SEE INSTRUCTIONS IN HOW TO COMPLETE NATIONAL REGISTER FORMS TYPE ALL ENTRIES -- ENCLOSE WITH PHOTOGRAPH NAME HISTORIC AND/OR COMMON El Presidio Historic District LOCATION Tucson STATE Arizona COUNTY Pima CITY, TOWN ____VICINITY OF **PHOTO REFERENCE** Janet Stewart 1975 PHOTO CREDIT DATE OF PHOTO 5145 North Campana **NEGATIVE FILED AT** Tucson, Arizona 85718 IDENTIFICATION DESCRIBE VIEW, DIRECTION, ETC. IF DISTRICT, GIVE BUILDING NAME & STREET PHOTO NO. Viga and savina ceiling. Sam Hughes House 223 North Main Avenue



NATIONAL PARK SERVICE NATIONAL REGISTER OF HISTORIC PLACES PROPERTY PHOTOGRAPH FORM SEE INSTRUCTIONS IN HOW TO COMPLETE NATIONAL REGISTER FORMS TYPE ALL ENTRIES -- ENCLOSE WITH PHOTOGRAPH **NAME** HISTORIC AND/OR COMMON El Presidio Nistoric District **LOCATION** Tucson CITY, TOWN VICINITY OF

DATE ENTERED

SEP 2 7 1976

FOR NPS USE ONLY

RECIEVED MAY 17 1976

STATE Arizona

Pima

PHOTO REFERENCE

PHOTO CREDIT DATE OF PHOTO Janet Stewart 1975 NEGATIVE FILED AT 5145 North Campana

IDENTIFICATION DESCRIBE VIEW DIRECTION FTC IF DISTRICT, GIVE BUILDING NAME & STREET

Tucson, Arizona

Purkham Purcell House. 265. North Main Avenue

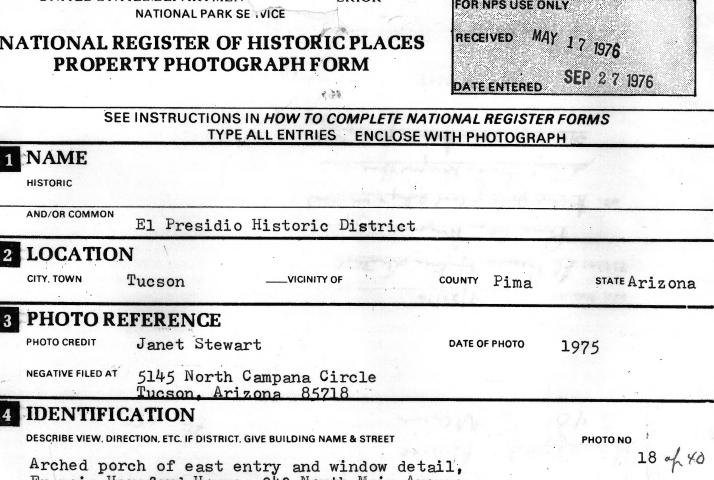


UNITED STATES DEPARTMENT OF THE INTERIOR FOR NPS USE ONLY NATIONAL PARK SERVICE RECIEVED MAY 17 1976 NATIONAL REGISTER OF HISTORIC PLACES PROPERTY PHOTOGRAPH FORM SEP 2 7 1976 DATE ENTERED SEE INSTRUCTIONS IN HOW TO COMPLETE NATIONAL REGISTER FORMS TYPE ALL ENTRIES -- ENCLOSE WITH PHOTOGRAPH **NAME** HISTORIC AND/OR COMMON El Presidio Historic District LOCATION COUNTY Pima Tucson STATE Arizona CITY, TOWN VICINITY OF **PHOTO REFERENCE** Janet Stewart PHOTO CREDIT 1975 DATE OF PHOTO NEGATIVE FILED AT 5145 North Campana Tucson, Arizona 85718 **IDENTIFICATION** DESCRIBE VIEW, DIRECTION, ETC. IF DISTRICT, GIVE BUILDING NAME & STREET PHOTO NO. 16 14 Window construction and ornamentation, south facade,



UNITED STATES DEPARTMENT OF THE INTERIOR FOR NPS USE ONLY NATIONAL PARK SERVICE MAY 17 1976 RECIEVED NATIONAL REGISTER OF HISTORIC PLACES PROPERTY PHOTOGRAPH FORM SEP 2 7 1976 DATE ENTERED SEE INSTRUCTIONS IN HOW TO COMPLETE NATIONAL REGISTER FORMS TYPE ALL ENTRIES -- ENCLOSE WITH PHOTOGRAPH NAME HISTORIC AND/OR COMMON El Presidio Historic District LOCATION STATE Arizona COUNTY Pima CITY, TOWN Tucson PHOTO REFERENCE Janet Stewart **PHOTO CREDIT DATE OF PHOTO** 1975 NEGATIVE FILED AT 5145 North Campana **IDENTIFICATION** PHOTO NO. DESCRIBE VIEW, DIRECTION, ETC. IF DISTRICT, GIVE BUILDING NAME & STREET North facade. Francis Hereford House. 340 North Main Avenue, from the northeast.







FOR NPS USE ONLY NATIONAL PARK SERVICE MAY 1 7 1976 RECIEVED NATIONAL REGISTER OF HISTORIC PLACES PROPERTY PHOTOGRAPH FORM SEP 2 7 1976 DATE ENTERED SEE INSTRUCTIONS IN HOW TO COMPLETE NATIONAL REGISTER FORMS TYPE ALL ENTRIES -- ENCLOSE WITH PHOTOGRAPH **NAME** HISTORIC AND/OR COMMON El Presidio Historic District LOCATION Tucson Arizona CITY, TOWN STATE Pima VICINITY OF COUNTY **PHOTO REFERENCE** 1918 Arizona Historical Society PHOTO CREDIT DATE OF PHOTO NEGATIVE FILED AT 942 East 2nd St. Tucson, Arizona 85719 **IDENTIFICATION**

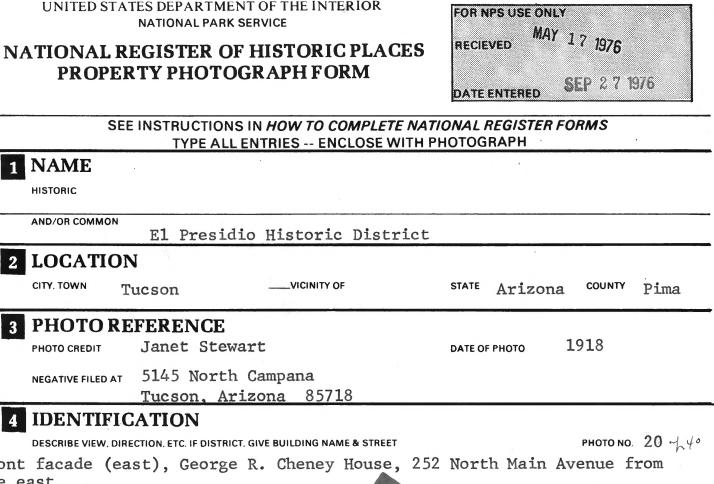
PHOTO NO. 19 440

DESCRIBE VIEW, DIRECTION, ETC. IF DISTRICT, GIVE BUILDING NAME & STREET

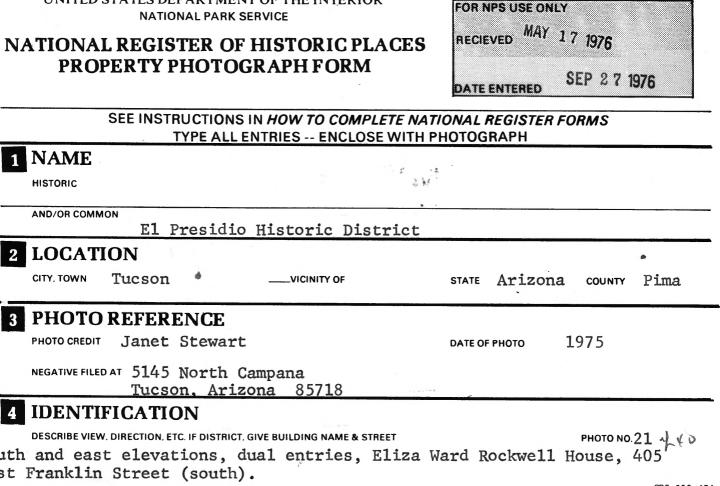
300 North Main Street, Tucson

Albert Steinfeld House











MAY 17 1976 **RECIEVED** NATIONAL REGISTER OF HISTORIC PLACES PROPERTY PHOTOGRAPH FORM SEP 2 7 1976 DATE ENTERED SEE INSTRUCTIONS IN HOW TO COMPLETE NATIONAL REGISTER FORMS TYPE ALL ENTRIES -- ENCLOSE WITH PHOTOGRAPH **NAME** HISTORIC AND/OR COMMON El Presidio Historic District LOCATION Tucson STATE Arizona Pima CITY, TOWN _VICINITY OF COUNTY **PHOTO REFERENCE** 1975 PHOTO CREDIT Janet Stewart DATE OF PHOTO

NATIONAL PARK SERVICE

FOR NPS USE ONLY

NEGATIVE FILED AT

5145 North Campana Tucson, Arizona 85718 IDENTIFICATION

DESCRIBE VIEW DIRECTION ETC IF DISTRICT. GIVE BUILDING NAME & STREET Front facade PHOTO NO. 22 / \sqrt{b} ast) of Jacome-Kaibab Shop, 271 North Stone Avenue and C.T.R. Bates House rther north), 283 North Stone Avenue, from the southeast.



UNITED STATES DEPARTMENT OF THE INTERIOR FOR NPS USE ONLY NATIONAL PARK SERVICE RECIEVED MAY 17 1976 NATIONAL REGISTER OF HISTORIC PLACES PROPERTY PHOTOGRAPH FORM DATE ENTERED SEE INSTRUCTIONS IN HOW TO COMPLETE NATIONAL REGISTER FORMS TYPE ALL ENTRIES -- ENCLOSE WITH PHOTOGRAPH NAME HISTORIC AND/OR COMMON El Presidio Historic District LOCATION Tucson CITY, TOWN VICINITY OF STATE **PHOTO REFERENCE PHOTO CREDIT** Janet Stewart

Arizona Pima COUNTY

DATE OF PHOTO 1975

NEGATIVE FILED AT

IDENTIFICATION

5145 North Campana Tucson, Arizona 85718

aken from Tucson City Hall, 250 West Alameda, looking northwest.

DESCRIBE VIEW, DIRECTION, ETC. IF DISTRICT, GIVE BUILDING NAME & STREET

In the immediate foreground is the Tucson Art Center. In the left preground is the I. Know Corbett House on the east side of North Main 90 892.454

Bird's eye view PHOTO NO.

SEP 2 7 1976



UNITED STATES DEPARTMENT OF THE INTERIOR FOR NPS USE ONLY NATIONAL PARK SERVICE MAY 1 7 1976 RECEIVED NATIONAL REGISTER OF HISTORIC PLACES PROPERTY PHOTOGRAPH FORM DATE ENTERED SEE INSTRUCTIONS IN HOW TO COMPLETE NATIONAL REGISTER FORMS TYPE ALL ENTRIES -- ENCLOSE WITH PHOTOGRAPH **NAME** HISTORIC El Presidio Historic District AND/OR COMMON LOCATION COUNTY _VICINITY OF CITY, TOWN Pima Tucson **PHOTO REFERENCE** Arizona State Parks Board DATE OF PHOTO PHOTO CREDIT **NEGATIVE FILED AT** Arizona State Parks Board

Arizona

STATE

SEP 2 7 1976

April 1976

IDENTIFICATION

рното No. 24 740

DESCRIBE VIEW, DIRECTION, ETC. IF DISTRICT, GIVE BUILDING NAME & STREET

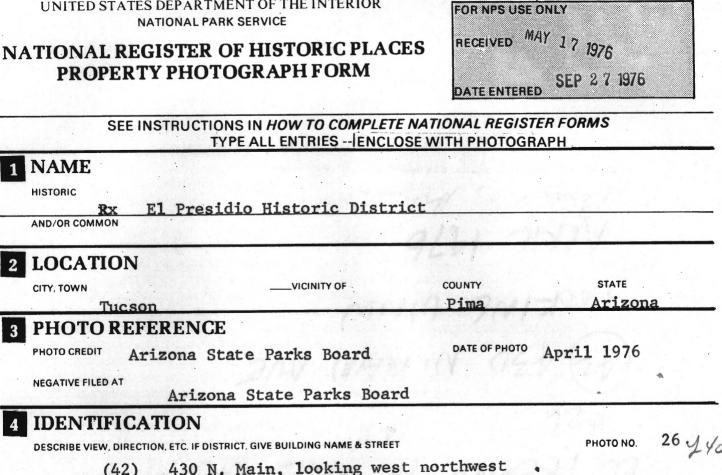
Intrusion

Franklin St between Main & Granada looking southwest



UNITED STATES DEPARTMENT OF THE INTERIOR FOR NPS USE ONLY NATIONAL PARK SERVICE RECEIVED MAY 17 1976 NATIONAL REGISTER OF HISTORIC PLACES PROPERTY PHOTOGRAPH FORM SEP 2 7 1976 DATE ENTERED SEE INSTRUCTIONS IN HOW TO COMPLETE NATIONAL REGISTER FORMS TYPE ALL ENTRIES -- ENCLOSE WITH PHOTOGRAPH NAME HISTORIC Presidio Historic District AND/OR COMMON **LOCATION** CITY, TOWN VICINITY OF COUNTY STATE Tucson Pima Arizona **PHOTO REFERENCE** PHOTO CREDIT Arizona State Parks Board April 1976 DATE OF PHOTO **NEGATIVE FILED AT** Arizona State Parks Board **IDENTIFICATION** DESCRIBE VIEW, DIRECTION, ETC. IF DISTRICT, GIVE BUILDING NAME & STREET







UNITED STATES DEPARTMENT OF THE INTERIOR FOR NPS USE ONLY NATIONAL PARK SERVICE RECEIVED MAY 17 1976 NATIONAL REGISTER OF HISTORIC PLACES PROPERTY PHOTOGRAPH FORM DATE ENTERED SEP 2 7 1976 SEE INSTRUCTIONS IN HOW TO COMPLETE NATIONAL REGISTER FORMS TYPE ALL ENTRIES -- ENCLOSE WITH PHOTOGRAPH NAME HISTORIC El Presidio Historic Distri AND/OR COMMON **LOCATION** CITY, TOWN VICINITY OF COUNTY STATE Tucson Pima Arizona **PHOTO REFERENCE** Arizona State Parks Board April 1976 DATE OF PHOTO **NEGATIVE FILED AT** Arizona State Parks Board **IDENTIFICATION** DESCRIBE VIEW, DIRECTION, ETC. IF DISTRICT, GIVE BUILDING NAME & STREET (44)Owls Club 378 N. Main. looking west



NATIONAL PARK SERVICE NATIONAL REGISTER OF HISTORIC PLACES PROPERTY PHOTOGRAPH FORM

SEP 2 7 1976 DATE ENTERED SEE INSTRUCTIONS IN HOW TO COMPLETE NATIONAL REGISTER FORMS TYPE ALL ENTRIES -- ENCLOSE WITH PHOTOGRAPH

MAY 17 1976

FOR NPS USE ONLY

RECEIVED

NAME

HISTORIC

El Presidio Historic District

DESCRIBE VIEW, DIRECTION, ETC. IF DISTRICT, GIVE BUILDING NAME & STREET

AND/OR COMMON

LOCATION

CITY, TOWN

Tucson

COUNTY Pima STATE

Arizona

3 PHOTO REFERENCE

NEGATIVE FILED AT Arizona State Parks Board

IDENTIFICATION

(46)

PHOTO CREDIT Arizona State Parks Board

Steinfeld House, 300 N. Main, looking southwest

DATE OF PHOTO

April 1976

PHOTO NO.

_VICINITY OF



UNITED STATES DEPARTMENT OF THE INTERIOR NATIONAL PARK SERVICE NATIONAL REGISTER OF HISTORIC PLACES PROPERTY PHOTOGRAPH FORM

SEP 2 7 1976 DATE ENTERED SEE INSTRUCTIONS IN HOW TO COMPLETE NATIONAL REGISTER FORMS TYPE ALL ENTRIES -- ENCLOSE WITH PHOTOGRAPH

MAY 17 1976

FOR NPS USE ONLY

RECEIVED

COUNTY

Pima

NAME

HISTORIC El Presidio Historic District

AND/OR COMMON

LOCATION

CITY, TOWN

PHOTO CREDIT

NEGATIVE FILED AT

IDENTIFICATION

Tucson **PHOTO REFERENCE**

DESCRIBE VIEW, DIRECTION, ETC. IF DISTRICT, GIVE BUILDING NAME & STREET

Arizona State Parks Board

VICINITY OF

Arizona State Parks Board

April 1976 DATE OF PHOTO

Arizona

PHOTO NO.

STATE



UNITED STATES DEPARTMENT OF THE INTERIOR NATIONAL PARK SERVICE NATIONAL REGISTER OF HISTORIC PLACES PROPERTY PHOTOGRAPH FORM SEE INSTRUCTIONS IN HOW TO COMPLETE NATIONAL REGISTER FORMS TYPE ALL ENTRIES -- ENCLOSE WITH PHOTOGRAPH NAME HISTORIC El Presidio Historic District

SEP 2 7 1976 DATE ENTERED

FOR NPS USE ONLY

RECEIVED

AND/OR COMMON

LOCATION CITY TOWN ··· VICINITY OF COUNTY Tucson Pima Arizona

PHOTO REFERENCE PHOTO CREDIT

STATE

Arizona State Parks Board DATE OF PHOTO

NEGATIVE FILED AT

Arizona State Parks Board

April 1976

IDENTIFICATION PHOTONO. 30 MAS DESCRIBE VIEW, DIRECTION, ETC. IF DISTRICT, GIVE BUILDING NAME & STREET



FOR NPS USE ONLY NATIONAL PARK SERVICE RECEIVED MAY 17 1976 NATIONAL REGISTER OF HISTORIC PLACES PROPERTY PHOTOGRAPH FORM SEP 2 7 1976 DATE ENTERED SEE INSTRUCTIONS IN HOW TO COMPLETE NATIONAL REGISTER FORMS TYPE ALL ENTRIES -- ENCLOSE WITH PHOTOGRAPH NAME HISTORIC El Presidio Historic District AND/OR COMMON **LOCATION** VICINITY OF COUNTY STATE CITY. TOWN Tucson Pima Arizona PHOTO REFERENCE Arizona State Parks Board April 1976 **PHOTO CREDIT** DATE OF PHOTO **NEGATIVE FILED AT** Arizona State Parks Board **IDENTIFICATION** РНОТО NO. 31 4 DESCRIBE VIEW, DIRECTION, ETC. IF DISTRICT, GIVE BUILDING NAME & STREET

(62) 25 II Alamada laalaina Nauth



NATIONAL PARK SERVICE RECEIVED MAY 17 1976 NATIONAL REGISTER OF HISTORIC PLACES PROPERTY PHOTOGRAPH FORM SEP 2 7 1976 DATE ENTERED SEE INSTRUCTIONS IN HOW TO COMPLETE NATIONAL REGISTER FORMS TYPE ALL ENTRIES -- ENCLOSE WITH PHOTOGRAPH NAME HISTORIC El Presidio Historic District AND/OR COMMON LOCATION STATE COUNTY VICINITY OF CITY, TOWN Pima Arizona Tucson PHOTO REFERENCE

PHOTO CREDIT **NEGATIVE FILED AT**

Arizona State Parks Board

DATE OF PHOTO

Arizona State Parks Board

DESCRIBE VIEW, DIRECTION, ETC. IF DISTRICT, GIVE BUILDING NAME & STREET

IDENTIFICATION

April 1976



UNITED STATES DEPARTMENT OF THE INTERIOR FOR NPS LISE ONLY NATIONAL PARK SERVICE RECEIVED MAY 17 1976 NATIONAL REGISTER OF HISTORIC PLACES PROPERTY PHOTOGRAPH FORM SEP 2 7 1976 DATE ENTERED SEE INSTRUCTIONS IN HOW TO COMPLETE NATIONAL REGISTER FORMS TYPE ALL ENTRIES -- ENCLOSE WITH PHOTOGRAPH **NAME** HISTORIC El Presidio Historic District AND/OR COMMON LOCATION COUNTY STATE VICINITY OF CITY TOWN Pima Arizona Tucson **PHOTO REFERENCE** Arizona State Parks Board DATE OF PHOTO April 1976 PHOTO CREDIT

Arizona State Parks Board **NEGATIVE FILED AT**

IDENTIFICATION

DESCRIBE VIEW, DIRECTION, ETC. IF DISTRICT, GIVE BUILDING NAME & STREET

(66) 328 N. Church, looking southeast

РНОТО NO. 33 4 40



INITED STATES DEPARTMENT OF THE INTERIOR NATIONAL PARK SERVICE NATIONAL REGISTER OF HISTORIC PLACES PROPERTY PHOTOGRAPH FORM SEE INSTRUCTIONS IN HOW TO COMPLETE NATIONAL REGISTER FORMS TYPE ALL ENTRIES -- ENCLOSE WITH PHOTOGRAPH NAME HISTORIC El Presidio Historic District AND/OR COMMON

SEP 2 7 1976 DATE ENTERED

MAY 17 1976

VICINITY OF Tucson

FOR NPS USE ONLY

RECEIVED

LOCATION CITY, TOWN

PHOTO REFERENCE April 1976 DATE OF PHOTO PHOTO CREDIT

NEGATIVE FILED AT

Arizona State Parks Board

STATE Arizona COUNTY Pima

Arizona State Parks Board

IDENTIFICATION

DESCRIBE VIEW, DIRECTION, ETC. IF DISTRICT. GIVE BUILDING NAME & STREET



Rev 10-74) UNITED STATES DEPARTMENT OF THE INTERIOR NATIONAL PARK SERVICE NATIONAL REGISTER OF HISTORIC PLACES PROPERTY PHOTOGRAPH FORM SEE INSTRUCTIONS IN HOW TO COMPLETE NATIONAL REGISTER FORMS

SEP 2 7 1976 DATE ENTERED

NAME

HISTORIC El Presidio Historic District

LOCATION

AND/OR COMMON

CITY, TOWN

VICINITY OF

COUNTY Pima

EOR NES LISE ONLY

RECEIVED MAY 17 1976

PHOTO REFERENCE PHOTO CREDIT

Tucson

Arizona State Parks Board

STATE Arizona

NEGATIVE FILED AT

TYPE ALL ENTRIES -- ENCLOSE WITH PHOTOGRAPH

April 1976 DATE OF PHOTO

Arizona State Parks Board

PHOTO NO. 35 of 40

IDENTIFICATION DESCRIBE VIEW, DIRECTION, ETC. IF DISTRICT, GIVE BUILDING NAME & STREET

(40-41) 427-433 N. Main. looking southeast



UNITED STATES DEPARTMENT OF THE INTERIOR FOR NPS USE ONLY NATIONAL PARK SERVICE RECEIVED MAY 17 1976 NATIONAL REGISTER OF HISTORIC PLACES PROPERTY PHOTOGRAPH FORM SEP 2 7 1976 DATE ENTERED SEE INSTRUCTIONS IN HOW TO COMPLETE NATIONAL REGISTER FORMS TYPE ALL ENTRIES -- ENCLOSE WITH PHOTOGRAPH ... NAME HISTORIC El Presidio Historic District AND/OR COMMON LOCATION COUNTY VICINITY OF CITY, TOWN Pima Arizona Tucson **PHOTO REFERENCE** Arizona State Parks Board April 1976 PHOTO CREDIT DATE OF PHOTO **NEGATIVE FILED AT** Arizona State Parks Board **IDENTIFICATION** DESCRIBE VIEW, DIRECTION, ETC. IF DISTRICT, GIVE BUILDING NAME & STREET PHOTO NO.

describe view, direction, etc. if district, give building NAME & STREI

(57) 451 Granada, looking east



FOR NPS USE ONLY NATIONAL PARK SERVICE RECEIVED NATIONAL REGISTER OF HISTORIC PLACES PROPERTY PHOTOGRAPH FORM SEP 2 7 1976 DATE ENTERED SEE INSTRUCTIONS IN HOW TO COMPLETE NATIONAL REGISTER FORMS TYPE ALL ENTRIES -- ENCLOSE WITH PHOTOGRAPH NAME HISTORIC El Presidio Historic District AND/OR COMMON **LOCATION** COUNTY STATE CITY, TOWN VICINITY OF Pima Arizona Tucson PHOTO REFERENCE

Arizona State Parks Board PHOTO CREDIT

IDENTIFICATION

NEGATIVE FILED AT

PHOTO NO.

37 of 4)

(58-59) 453, 455 Granada, looking north northeast

Arizona State Parks Board

DESCRIBE VIEW, DIRECTION, ETC. IF DISTRICT, GIVE BUILDING NAME & STREET

DATE OF PHOTO

April 1976



UNITED STATES DEPARTMENT OF THE INTERIOR NATIONAL PARK SERVICE NATIONAL REGISTER OF HISTORIC PLACES PROPERTY PHOTOGRAPH FORM

MAY 17 1976 SEP 2 7 1976 DATE ENTERED SEE INSTRUCTIONS IN HOW TO COMPLETE NATIONAL REGISTER FORMS TYPE ALL ENTRIES -- ENCLOSE WITH PHOTOGRAPH

NAME

HISTORIC Presidio Historic District

LOCATION

CITY, TOWN

AND/OR COMMON

Tucson

VICINITY OF

PHOTO REFERENCE PHOTO CREDIT

Arizona State Parks Board

April 1976 DATE OF PHOTO

COUNTY

Pima

FOR NPS USE ONLY

RECEIVED

NEGATIVE FILED AT

Arizona State Parks Board

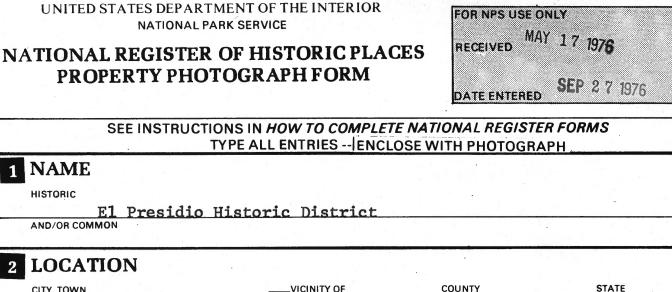
IDENTIFICATION

STATE Arizona

PHOTO NO. 38 0/ 40

DESCRIBE VIEW, DIRECTION, ETC. IF DISTRICT, GIVE BUILDING NAME & STREET (28-29) Fish-Stevens Houses at right Main Avenue, looking north from Alameda





CITY, TOWN

PHOTO CREDIT

NEGATIVE FILED AT

COUNTY Pima STATE

Arizona

Tucson

PHOTO REFERENCE

Arizona State Parks Board

Arizona State Parks Board

IDENTIFICATION

DESCRIBE VIEW, DIRECTION, ETC. IF DISTRICT, GIVE BUILDING NAME & STREET

April 1976 DATE OF PHOTO

PHOTO NO.

*** (16) 186-204 N. Meyer, looking northeast



UNITED STATES DEPARTMENT OF THE INTERIOR NATIONAL PARK SERVICE NATIONAL REGISTER OF HISTORIC PLACES PROPERTY PHOTOGRAPH FORM SEE INSTRUCTIONS IN HOW TO COMPLETE NATIONAL REGISTER FORMS

SEP 2 7 1976 DATE ENTERED TYPE ALL ENTRIES -- ENCLOSE WITH PHOTOGRAPH

MAY 17 1976

NAME

HISTORIC

CITY, TOWN

El Presidio Historic District

AND/OR COMMON

LOCATION

Tucson

DESCRIBE VIEW, DIRECTION, ETC. IF DISTRICT, GIVE BUILDING NAME & STREET

VICINITY OF

COUNTY Pima

FOR NPS USE ONLY

RECEIVED

April 1976

PHOTO NO. 40 of

PHOTO REFERENCE Arizona State Parks Board PHOTO CREDIT **DATE OF PHOTO** Arizona State Parks Board

NEGATIVE FILED AT

IDENTIFICATION

STATE Arizona