NPS Form 10-900 (Oct. 1990)		Ş	RECEIVED 2220	OMB No. 10024-0018
United States Department of the Interior National Park Service			3 I997	1292
National Register of Historic Places Registration Form			NAT RECISSION OF MISTORY	ACES
National Register of Historic Pl by entering the information re- architectural classification, ma	ting or requesting determination acces Registration Form (Nationa quested. If an item does not ap tenals, and areas of significance continuation sheets (NPS Form	al Register Bulletin 16 ply to the property be a, enter only categoria	SA). Complete each item by n eing documented, enter "N/A ies and subcategories from th	narking "x" in the appropriate box or " for "not applicable." For functions, he instructions. Place additional
1. Name of Property				
historic name	Appanoose County	y Sheriff's R	esidence and Jail	·
other names/site numbe	٢			
2. Location				
street & number	527 North Main			N/A not for publication
	Centerville			_
city or town				NA vicinity
state Iowa	code <u>IA</u> c	county Appanoc	code	007 zip code
3. State/Federal Agen	cy Certification			
D hationally D stree Tott U Signature of certifying	CAL SOCIETY OF ION	uation sheet for addit	Lat this property be considered tional comments.) $D - 47$	1 significant
In my opinion, the pro comments.)	perty 🗌 meets 🗌 does not me	eet the National Regi	ster criteria. (🗌 See continue	ation sheet for additional
Signature of certifying	official/Title	Date		
State or Federal agen	cy and bureau	0		
4. National Park Serv	ice Certification	- Add		
hereby certify that the prop entered in the Natio See continu determined eligible National Register	nal Register. ation sheet.	and bignature of	Healt Bealt	Date of Action
See continu determined not eligi	ble for the			
National Register.				
Register.				
				<b></b>

Appanoose County Sheriff's Residence & Jail Name of Property

Appanoose County, Iowa County and State

Ownership of Property (Check as many boxes as apply)	Category of Property (Check only one box)	Number ( (Do not incli	of Resounde previo	Inces with usly listed n	nin Proper sources in th	ty ve count.)
🖾 private	Ex building(s)	Contributi	ng	Noncon	tributing	
D public-local	□ district	1	•	5	•	buildings
public-State public-Federal	☐ site ☐ structure ☐ object					•
						structure
						objects
				F	· · · ·	Total
Name of related multiple p (Enter "N/A" if property is not part	of a multiple property listing.)	in the Na			sources p	reviously listed
Architectural & Histor	rical Resources of Cente	rville, IA	0			
6. Function or Use						
Historic Functions (Enter categories from instructions)		Current Fur (Enter categori		structions)		
GOVERNMENT: Correctional Facility		RECREATI	ION & C	ULTURE:	Museum	l
	······································		<u> </u>			
		••••••••••••••••••••••••••••••••••••				
7. Description						
Architectural Classification		Materials (Enter categori	ies from in	structions)		
(Enter categories from instructions	1					
(Enter categories from instructions, No Style	·	foundation_	Stone			
	,	foundation _ walls	Stone Brick			
	, 					
	, 		Brick			
	, 	walls	Brick Stone			

Narrative Description (Describe the historic and current condition of the property on one or more continuation sheets.)

#### Appanoose County Sheriff's Residence & Jail Name of Property

### 8. Statement of Significance

**Applicable National Register Criteria** 

(Mark "x" in one or more boxes for the for National Register listing.)

- X A Property is associa a significant contrib our history.
- B Property is associa significant in our p
- X C Property embodies of a type, period, c represents the wor high artistic values distinguishable enti individual distinctio
- D Property has yield information importa

Property is:

- A owned by a religion religious purposes
- B removed from its
- C a birthplace or gra
- $\Box$  D a cemetery.

- E a reconstructed b
- F a commemorative
- G less than 50 years within the past 50

Appanoose County, Iowa

County and State

Areas of Significance

	tional Register listing.)	(Enter categories from instructions)
	Property is associated with events that have made	LAW
	a significant contribution to the broad patterns of our history.	ARCHITECTURE
) B	Property is associated with the lives of persons	
	significant in our past.	
X C	Property embodies the distinctive characteristics of a type, period, or method of construction or represents the work of a master, or possesses	
	high artistic values, or represents a significant and distinguishable entity whose components lack individual distinction.	Period of Significance 1872–1946
	Property has yielded, or is likely to yield, information important in prehistory or history.	
	eria Considerations < "x" in all the boxes that apply.)	Significant Dates 1872
Prop	perty is:	1904
	A owned by a religious institution or used for religious purposes.	
	B removed from its original location.	Significant Person (Complete if Criterion B is marked above)
	C a birthplace or grave.	<u>N/A</u>
□ D a cemetery.		Cultural Affiliation
	E a reconstructed building, object, or structure.	
	F a commemorative property.	
	G less than 50 years of age or achieved significance within the past 50 years.	Architect/Builder Shaw, Jacob and Wentworth, Thomas Pauly Jail Building Co.
(Exp	rative Statement of Significance plain the significance of the property on one or more continuation sheet	3.)
	Major Bibliographical References	
Bib (Cite	ilography a the books, articles, and other sources used in preparing this form on	one or more continuation sheets.)
Pre	evious documentation on file (NPS):	Primary location of additional data:
[	<ul> <li>preliminary determination of individual listing (36 CFR 67) has been requested</li> <li>previously listed in the National Register</li> <li>previously determined eligible by the National Register</li> <li>designated a National Historia Landmark</li> </ul>	<ul> <li>State Historic Preservation Office</li> <li>Other State agency</li> <li>Federal agency</li> <li>Local government</li> <li>University</li> <li>Other</li> </ul>
[	designated a National Historic Landmark recorded by Historic American Buildings Survey #	Name of repository:
1	recorded by Historic American Engineering Record #	
Į	· ·	

Appanoose County Sheriff's Residence & Jail	Appanoose County, Iowa
Name of Property ,	County and State
10. Geographical Data	
Acreage of PropertyLess than one acre.	
UTM References (Place additional UTM references on a continuation sheet.)	
1     1 <td>3        Zone   Easting   Northing     4       O See continuation sheet</td>	3        Zone   Easting   Northing     4       O See continuation sheet
Verbal Boundary Description (Describe the boundaries of the property on a continuation sheet.)	
Boundary Justification (Explain why the boundaries were selected on a continuation sheet.)	
11. Form Prepared By	
name/title Marlin O'Connor, ACHS, and Molly M	yers Naumann, Consultant
organization Centerville Historic Preservation	Comm. date2/97
street & number 167 West Alta Vista	telephone (515) 682-2743
city or townOttumwa	
Additional Documentation	
Submit the following items with the completed form:	
Continuation Sheets	
Maps	

A USGS map (7.5 or 15 minute series) indicating the property's location.

A Sketch map for historic districts and properties having large acreage or numerous resources.

#### Photographs

Representative black and white photographs of the property.

#### Additional items

(Check with the SHPO or FPO for any additional items)

Property Owner			
(Complete this item	at the request of SHPO or FPO.)		
name	Appanoose County Historical Society	(ACHS), Marlin O'Connor, Preside	ent
street & number	100 West Maple	telephone (515) 856-8040	
city or town	Centerville		
	· · ·	• • •	

Paperwork Reduction Act Statement: This information is being collected for applications to the National Register of Historic Places to nominate properties for listing or determine eligibility for listing, to list properties, and to amend existing listings. Response to this request is required to obtain a benefit in accordance with the National Historic Preservation Act, as amended (16 U.S.C. 470 et seq.).

Estimated Burden Statement: Public reporting burden for this form is estimated to average 18.1 hours per response including time for reviewing instructions, gathering and maintaining data, and completing and reviewing the form. Direct comments regarding this burden estimate or any aspect of this form to the Chief, Administrative Services Division, National Park Service, P.O. Box 37127, Washington, DC 20013-7127; and the Office of Management and Budget, Paperwork Reductions Projects (1024-0018), Washington, DC 20503.

# National Register of Historic Places Continuation Sheet

Section number \_\_\_\_ Page \_\_\_\_

CFN-259-1116

APPANOOSE COUNTY SHERIFF'S RESIDENCE & JAIL APPANOOSE COUNTY, IA

### **CLASSIFICATION:**

Name of related multiple property listing: "Iowa Correctional Facilities: 1839-1942"

#### **DESCRIPTION:**

The Appanoose County Sheriff's Residence and Jail, built in 1872, is located on the east side of Main Street one and one-half blocks north of the Courthouse Square in Centerville. The area around the jail is residential in nature. The grade of Main Street has been raised over the years, and it is now necessary to descend a set of steps to reach the front yard and entrance of the building.

The two distinct functions of the sheriff's residence and jail  $(42' \times 42')$  are readily apparent from the exterior with a front portion of brick and a rear wing of stone. The main (front) block is a two story brick rectangle measuring  $42' \times 22'$  with a symmetrical three bay facade on the side gable. The entrance features a transom and sidelights and the 6/6 double hung windows have limestone sills and lintels. The end walls contain two windows on each floor. The roof appears to be flat but slopes gently to the rear. Brick corbeling is found along the cornice. A broad porch extends across the facade. This porch retains elements from two different periods: 19th century brackets and early 20th century classically-inspired columns.

On the interior the house follows the typical I-house plan having a central hall with staircase leading to the second floor. A single room (measuring  $14' \times 16'$ ) is located on each side of this hall, a parlor and dining room on the first floor, and two bedrooms on the second. Walnut was used for the staircase and woodwork, and all interior doors feature transoms. Ceilings throughout are 9' 7". The walls are plastered and currently covered with wallpaper. Present flooring is of 2" oak. Around 1879 a single story frame wing  $(11' \times 24")$  was added to the south end of the house to serve as a kitchen and pantry. This part of the house has a gable roof. A small porch extends across the rear of the kitchen wing, opening into the back yard. The living quarters is the only part of the building to have a basement, or cellar. This has a dirt floor and walls of coursed limestone rubble.

The single story rear jail portion  $(42' \times 20')$  is of locally quarried blue limestone. It rests on a stone foundation said to be 9' thick (several feet of riprap covered with a cut stone foundation). The walls are 2' thick and are of coursed ashlar blocks measuring from 4 to 10' long. The jail originally contained four cells which were also made of cut stone and which were set with iron balls, making it almost impossible to remove a stone. Each cell measured 6' x 10' with a 10' ceiling and had an iron door which opened into the central hall. A door from this hall into the sheriff's residence was the only entrance/exit. The cells were located in the center of the room, with a 10' wide hallway along three sides. Windows in the jail were located 7' above the floor and measured  $2'5" \times 1'10"$  with heavy iron bars.

In 1904 the jail was remodeled with the installation of steel and iron cells, new windows

## National Register of Historic Places Continuation Sheet

Section number 7 Page 2

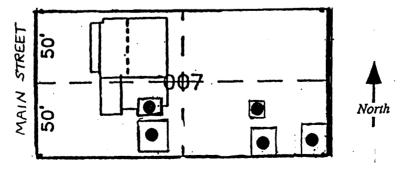
CFN-259-1116

APPANOOSE COUNTY SHERIFF'S RESIDENCE & JAIL APPANOOSE COUNTY, IA

DESCRIPTION (Continued):

and new ceilings. The present interior reflects this remodeling. At that time the door opening directly into the sheriff's residence was closed, and a new door was created in the south wall (the southwest corner of the jail block). The cells were designed and installed by the Pauley Company of St. Louis at a cost of \$4,087. This Pauley system included four cells for men, each measuring 6'6" x 8', and a separate area for women and juveniles. The men's cells were arranged in a cell block in the center of the room, with a narrow corridor on all four sides. New, larger windows allowed adequate light and ventilation into the cell block without the prisoners being near the exterior walls. The metal cell block held two cells on each side of a 7' corridor. Each cell held four bunks. The doors into the individual cells were controlled by levers located on the outside of the cell block in the jailor's corridor. A brick wall was constructed to separate the south part of the jail and two metal cells were installed in this area to house women and/or juveniles. These cells were the same size as those in the men's area and also opened into a narrow locked corridor for safety purposes. During this remodeling plans were also being made for future plumbing and heating improvements.

The present owners (the Appanoose County Historical Society) have maintained the property as a museum, making improvements in recent years. The old roof has been replaced on both parts of the building. Landscaping has included a new brick sidewalk and flower garden in the front yard with old-fashioned street lights. A log cabin has been moved to the site and is located immediately south of the building. Shortly after the turn of the century a small gable roof building was constructed near the southeast corner of the kitchen wing. Around 1940 a shed roof was built over the area between the kitchen, the jail, and this building, to protect the sheriff and prisoners, and to create a carport which opens to the east. This is not visible from the street. A log cabin has been moved to the site and is located immediately south of the building and there are three sheds located at the rear of the 200' lot. The gable roof building, log cabin, and three sheds are considered noncontributing but are not intrusive. These are indicated by dots on the site map below.



This property retains a high level of integrity and is a good example of its building type, the combination sheriff's residence and jail. For a full discussion of integrity requirements for this property type see Section 8, page 9.

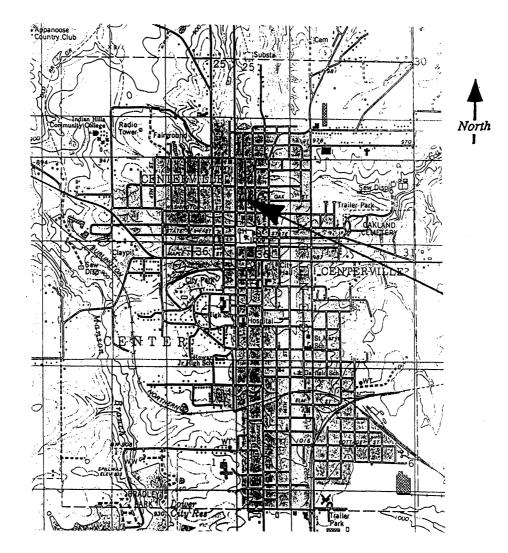
# National Register of Historic Places Continuation Sheet

Section number 7 Page 3

CFN-259-1116

APPANOOSE COUNTY SHERIFF'S RESIDENCE & JAIL APPANOOSE COUNTY, IA

DESCRIPTION (Continued):



U.S.G.S Map of Centerville

Courthouse Square is shown as white square near center. Location of Sheriff's Residence and Jail is indicated by arrow.

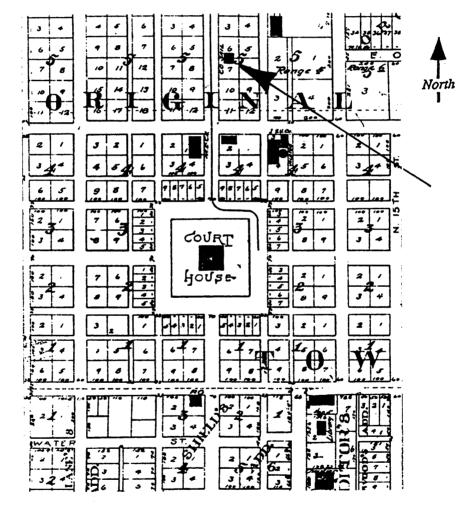
# National Register of Historic Places Continuation Sheet

Section number \_\_\_\_7 Page \_\_\_\_4

CFN-259-1116

APPANOOSE COUNTY SHERIFF'S RESIDENCE & JAIL APPANOOSE COUNTY, IA

**DESCRIPTION (Continued):** 



Plat map shows location of Sheriff's Residence and Jail (see arrow) in relation to the Courthouse Square.

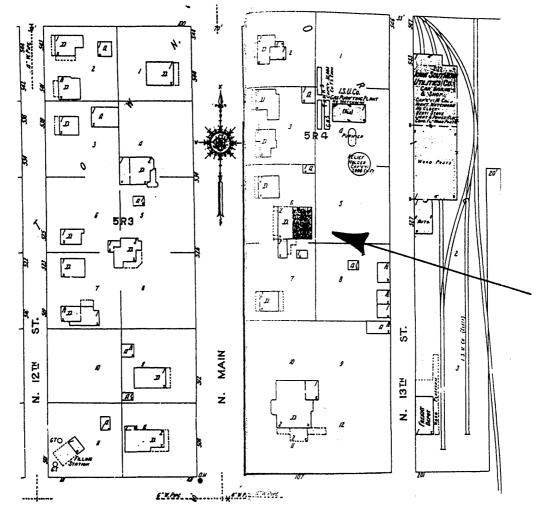
# National Register of Historic Places Continuation Sheet

Section number \_\_\_\_ Page \_\_\_\_ 5

CFN-259-1116

APPANOOSE COUNTY SHERIFF'S RESIDENCE & JAIL APPANOOSE COUNTY, IA

DESCRIPTION (Continued):



1924 Sanborn Map shows relationship of Sheriff's Residence and Jail to other houses in the neighborhood. Note presence of front porch, back porch on kitchen wing, and small building due east of the kitchen.

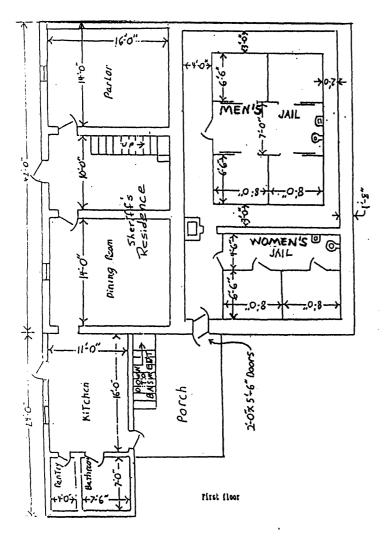
# National Register of Historic Places Continuation Sheet

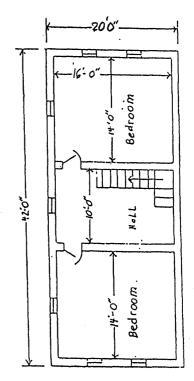
Section number \_\_\_\_ Page \_\_\_\_6

CFN-259-1116

APPANOOSE COUNTY SHERIFF'S RESIDENCE & JAIL APPANOOSE COUNTY, IA

DESCRIPTION (Continued):





Second floor



Floor Plans

CFN-259-1116

United States Department of the Interior National Park Service

## National Register of Historic Places Continuation Sheet

Section number \_\_\_\_\_ Page \_\_\_7

APPANOOSE COUNTY SHERIFF'S RESIDENCE & JAIL APPANOOSE COUNTY, IA

STATEMENT OF SIGNIFICANCE:

The Appanoose County Sheriff's Residence and Jail (1872) is locally significant under Criterion A for its century of service as a county jail and because it illustrates Centerville's importance as the seat of county justice. It is significant under Criterion C as a good example of the sheriff's quarters/jail subtype of a local corrections facility.

The development of correctional facilities in lowa was covered in detail in loyce McKay's survey and later National Register of Historic Places Multiple Property Documentation Form prepared for the State Historical Society of Iowa, "Municipal, County, and State Corrections Properties in Iowa " (1992). In the section "County and Municipal Corrections Properties in Iowa: 1849-1942" she addressed the development of local jail facilities. In summary, the county sheriff was charged with maintaining all felons committed by the county court in a jail facility. In the early years of lowa history this often meant a single room within the sheriff's own residence. Originally the local jails were primarily places for detention prior to trial and for debtors. However, as times changed, the county jails became the location of prisoners convicted of misdemeanors and other minor crimes who were serving terms of less than one year, and the need for larger jails became apparent. At that time the counties began building proper jail facilities. These were almost always located in the county seat community within a few blocks of the county courthouse. The most common type built in the state between the 1840's and c.1950 was the sheriff's quarters/jail combination. In this type, the sheriff's residence looked much like any other dwelling, but was physically attached to a wing containing the actual jail cells. There are 52 examples of the sheriff's quarters/jail subtype remaining in the state of Iowa that are more than 50 years of age. (At least one identified by McKay, that in Keokuk County, has been demolished since her survey).

The sheriff and his family resided in the house, with his wife usually in charge of providing meals and laundry services for the prisoners. The jail wing contained multiple cells, often in the form seen in the Appanoose County facility, a cluster of individual cells within a larger steel cell block. In addition, there would usually be one or more cells isolated from the main cell block that could be used for female prisoners or juveniles. County and municipal jails were viewed as places of incarceration, custodial in nature, with no effort being made toward reform. These jails have been referred to as "publicly maintained facilities for the teaching of vice." (McKay, MPD, p. 101) Although a study of lowa jail facilities was conducted as early as 1911, there was no state-wide program of inspection until 1968. Marked improvement has been made since that time, with many of the county jails, including the one in Centerville, no longer in use.

County jails were viewed as important public buildings and usually given a place of prominence along a major street, just as the Appanoose County Jail is located one and one-half blocks north of the Courthouse Square on Main Street. Like other public buildings these were built of brick and/or stone to give an appearance of mass and permanence. Note that the two parts of the Appanoose County building were defined by the use of different materials: brick for the residence, and stone for the jail.

Early in the history of Appanoose County arrangements were made to build a jail, and specifications were prepared, but the project was abandoned, probably due to lack of funds. About

CFN-259-1116

United States Department of the Interior National Park Service

## National Register of Historic Places Continuation Sheet

Section number \_\_\_\_8 Page \_\_\_8

APPANOOSE COUNTY SHERIFF'S RESIDENCE & JAIL APPANOOSE COUNTY, IA

STATEMENT OF SIGNIFICANCE (Continued):

1855, a small stone building was constructed to serve as a "strong house." This was used for about ten years, until an alleged horse thief easily escaped. For several years following this, prisoners were sent to Ottumwa for incarceration. (1878 History of Appanoose County, Iowa, p. 433)

In 1871 the Board of Supervisors agreed to the need for a new jail facility, and on June 9, 1871 awarded a contract to Jacob Shaw and Thomas Wentworth to furnish the material and do all the masonry work necessary for the erection of a county jail. J.D. Jenks was given the contract to supply the material and provide all the carpenter and iron work for the same. Shaw and Wentworth's bid was for \$6,176.37, while Jenks' was for \$2,545.22. (Weekly Citizen, June 17, 1871) The jail was completed the following year. In addition to carrying a complete description of the new facility, the newspaper noted that

.....something like 100,000 brick and 800 perches of stone will be used in its construction. The stone used is of the best quality and is from quarries near town. It is blue limestone and age and weather will not have the least effect upon it.......When completed the jail will be one of the best and strongest in lowa. With a \$30,000 Court house, a \$10,000 jail, a \$6,000 poor farm, and the County Treasurer prepared to redeem outstanding warrants, who can say that the financial condition of Appanoose County is not of the best? (<u>Centerville</u> Citizen, May 18, 1872)

In 1904 the Board of Supervisors again had problems with the county's jail facilities. It was felt that in "its present condition" it was both unsafe and exceedingly unsanitary. The newspaper noted that

At present there is great danger of disease and a resultant damage case. Also men and women cannot be secluded, there being at present four women in the jail and no way of putting more than a thin wall between them and the men. (Centerville lowegian, April 8, 1904)

The improvements recommended for the jail included installation of new steel and iron cells, new windows to provide more light and ventilation, and a new ceiling. The Board of Supervisors contracted with the Pauly Co. of St. Louis, Missouri to provide the cells at a cost of \$4,087. The contract for the other necessary work (windows, etc.) was given to W.M. Peatman for \$798. The Pauly steel cells installed in the Appanoose County Jail are of the Auburn type, that is, the steel cell block is located in the center of the room, with open space around it, rather than the cells being built along the exterior walls of the building. The cell block contained four cells arranged two to a side with a center corridor. The Auburn type became the most common in the late 19th century.

According to McKay's MPD (p. 124) the Pauly Co. was also known as P.J. Pauly & Bro. and as the Pauly Jail Building and Manufacturing Co. It has been determined that they supplied the

CEN-259-1116

United States Department of the Interior National Park Service

## National Register of Historic Places Continuation Sheet

Section number <u>8</u> Page <u>9</u>

APPANOOSE COUNTY SHERIFF'S RESIDENCE & JAIL APPANOOSE COUNTY, IA

STATEMENT OF SIGNIFICANCE (Continued):

iron work for at least eight other county jails in Iowa between 1878 and 1912 (including those in Franklin and Wapello counties).

The building was utilized as the sheriff's residence and jail until the mid-1960s. In 1973 the Board of Supervisors presented the deed to the building to the Appanosse County Historical Society for use as a museum.

The integrity requirement outlined by McKay for the sheriff's quarters/jail subtype include: original location; original design and workmanship; original floor plan for both jail and dwelling post-1942 additions to the rear of the building which do not alter function or change the overall exterior appearance are acceptable; equipment contemporary with the building of the jail is preferred; and, while original materials might suffer some changes, retention of the original materials and their massiveness as well as the interior materials of the jail and equipment is particularly important. The 1904 remodeling altered the interior arrangement, but it installed new equipment which is significant in the development of corrections facilities. This remodeling is an important part of the jail's history and is not considered intrusive. The Appanoose County Sheriff's Residence and Jail retains a high level of both exterior and interior integrity and meets the registration requirements established by McKay.

# National Register of Historic Places Continuation Sheet

Section number <u>9 & 10</u> Page <u>10</u>

CFN-259-1116

APPANOOSE COUNTY SHERIFF'S RESIDENCE & JAIL APPANOOSE COUNTY, IA

### **BIBLIOGRAPHY:**

Andreas, A.T. <u>Illustrated Historical Atlas of the State of Iowa</u>. Chicago: Andreas Atlas Co., 1875.

Centerville Citizen, May 18, June 1, September 14, October 5, 1872.

Centerville lowegian. April 8, April 12, 1872.

History of Appanoose County, Iowa. Chicago: Western Historical Co., 1878.

McKay, Joyce. <u>Municipal, County, and State Corrections Properties in Iowa</u>. A Multiple Property Documentation Form for the National Register of Historic Places. Prepared for the State Historical Society of Iowa, 1992.

Sanborn Fire Insurance Maps of Centerville: 1883, 1888, 1893, 1898, 1907, 1913 and 1924.

Taylor, L.L. (Ed.) Past and Present of Appanoose County, Iowa. Chicago: S.J. Clarke Pub. Co., 1913.

Weekly Citizen, June 17, 1871.

### VERBAL BOUNDARY DESCRIPTION:

Original Town, S 1/2 Lot 6, N 1/2 Lot 7, S 1/2 Lot 5, N 1/2 Lot 8, Block 5, Range 4.

#### **BOUNDARY JUSTIFICATION:**

This is the area historically associated with this resource.

# National Register of Historic Places Continuation Sheet

Section number Photo Page 11

CFN-259-1116

APPANOOSE COUNTY SHERIFF'S RESIDENCE & JAIL APPANOOSE COUNTY, IA

PHOTOGRAPHS: Appanoose County Sheriff's Residence & Jail 527 N. Main, Centerville Appanoose County, Iowa

All photographs of the Appanoose County Sheriff's Residence and Jail were taken by Nancy Bennett in February 1997, and all negatives are located in the files of the Community Programs Bureau, State Historical Society of Iowa (SHSI), Des Moines, IA.

- #1 Facade (west elevation) and kitchen wing showing log cabin, looking northeast.
- #2 Facade, looking southeast.
- #3 Facade and kitchen, looking north northeast.
- #4 Kitchen wing (south elevation), looking north.
- #5 Jail wing (east and north elevations), looking southwest.
- #6 Jail (east elevation), looking northwest.
- #7 Interior: Detail of plaque "The Pauly Jail Building Co., St. Louis, MO"