

MAIN HOUSE. BONNIE OAKS HISTORIC DISTRICT Near Briggsville, Marquette Co., WI.

E.L. Miller, photographer, Oct 1985.

Negatives on file at SHSW View from south. No.1 of 17.



MAIN HOUSE, BONNIE OAKS HISTORIC DISTRICT Near Briggsville, Marquette Co., WI.

E.L. Miller, photographer, Oct 1985.

Negatives on file at the SHSW.
View from the southeast. No. 2 of 17.



LOG HOUSE, BONNIE OAKS HISTORIC DISTRICT Near Briggsville, Marquette Co., WI.

E.L. Miller, photographer, Oct 1985.
Negatives on file at the SHSW.

Negatives on file at the SHSW. View from the southeast. No. 3 of 17.



LOG HOUSE. BONNIE OAKS HISTORIC DISTRICT

Near Briggsville. Marquette Co.. WI. E.L. Miller, photographer, Oct 1985 Negatives on file at the SHSW.

View from the southwest. No. 4 of 17.



THE TOWER, BONNIE OAKS HISTORIC DISTRICT Near Briggsville, Marquette Co., WI.

E.L. Miller, photographer, Oct 1985. Negatives on file at the SHSW.


Negatives on file at the SHSW. View from the southeast. No. 5 of 17.



CARPENTER'S SHOP, BONNIE OAKS HISTORIC DISTRICT Near Briggsville, Marquette Co., WI.

E.L. Miller, photographer, Oct 1985.
Negatives on file at the SHSW.

Negatives on file at the SHSW. View from the east. No. 6 of 17.



CARPENTER'S SHOP, BONNIE OAKS HISTORIC DISTRICT Near Briggsville. Marquette Co.. WI.

E.L. Miller, photographer, Oct 1985.


Negatives on file at the SHSW.

View from the southeast. No. 7 of 17.



ORMSBY BARN, PUMP HOUSE, AND BOAT HOUSE BONNIE OAKS HISTORIC DISTRICT

Near Briggsville, Marquette Co., WI. E.L. Miller, photographer, Oct 1985 Negatives on file at the SHSW. View from the southeast. No. 8 of 17.




WOOD SHED, BONNIE OAKS HISTORIC DISTRICT Near Briggsville, Marquette Co., WI.

E.L. Miller, photographer, Oct 1985

Negatives on file at the SHSW.

View from the southeast. No. 9 of 17.



WOOD SHED AND OUTHOUSE, BONNIE OAKS HISTORIC DISTRICT

Near Briggsville, Marquette Co., WI. E.L. Miller, photographer, Oct 1985. Negatives on file at the SHSW.

View from the west. No. 10 of 17.



MACHINE SHED. BONNIE OAKS HISTORIC DISTRICT

Near Briggsville, Marquette Co., WI. E.L. Miller, photographer, Oct 1985

Negatives on file at the SHSW.


View from the southeast. No. 11 of 17.



MILKING SHED, BONNIE OAKS HISTORIC DISTRICT Near Briggsville, Marquette Co., WI.

E.L. Miller, photographer, Oct 1985.
Negatives on file at the SHSW


Negatives on file at the SHSW.
View from the northeast. No. 12 of 17.



CHICKEN COOP, BONNIE OAKS HISTORIC DISTRICT Near Briggsville. Marquette Co.. WI.

E.L. Miller, photographer, Oct 1985.
Negatives on file at the SHSW.

Negatives on file at the SHSW.
View from the northeast. No. 13 of 17.



CORN CRIB. BONNIE OAKS HISTORIC DISTRICT

Near Briggsville, Marquette Co., WI. E.L. Miller, photographer, Oct 1985.

Negatives on file at the SHSW.

View from the southeast. No. 14 of 17.



BIRD EFFIGY, BONNIE OAKS HISTORIC DISTRICT

Near Briggsville, Marquette Co., WI. E.L. Miller, photographer, Oct 1985.

Negatives on file at the SHSW. View from the west. No. 15 og 17.



BEAR EFFIGY, BONNIE OAKS HISTORIC DISTRICT Near Briggsville. Marquette Co.. WI.

E.L. Miller, photographer, OCT 1985

Negatives on file at the SHSW. View from the east. No. 16 of 17.



OVAL MOUND. BONNIE OAKS HISTORIC DISTRICT

Near Briggsville, Marquette Co., WI. E.L. Miller, photographer, Oct 1985. Negatives on file at the SHSW.

View from the north. No. 17 of 17.