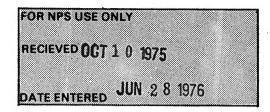


UNITED STATES DEPARTMENT OF THE INTERIOR NATIONAL PARK SERVICE

NATIONAL REGISTER OF HISTORIC PLACES PROPERTY PHOTOGRAPH FORM



SEE INSTRUCTIONS IN HOW TO COMPLETE NATIONAL REGISTER FORMS TYPE ALL ENTRIES -- ENCLOSE WITH PHOTOGRAPH

1 NAME

HISTORIC

McCranie's Turpentine Still

AND/OR COMMON

2	LOCATION
---	----------

CITY. TOWN Willacoochee

X VICINITY OF

Georgia state Atkinson

Atkinson COUNTY

PHOTO REFERENCE

PHOTO CREDIT David J. Kaminsky

DATE OF PHOTO March 21, 1975

NEGATIVE FILED AT Department of Natural Resources

IDENTIFICATION

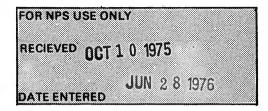
DESCRIBE VIEW DIRECTION ETC. IF DISTRICT. GIVE BUILDING NAME & STREET McCranie's Still facing North, with buildings 8, 7, 6, 5, 4, in view from the left to right

GPO 892-454



> UNITED STATES DEPARTMENT OF THE INTERIOR NATIONAL PARK SERVICE

NATIONAL REGISTER OF HISTORIC PLACES PROPERTY PHOTOGRAPH FORM




SEE INSTRUCTIONS IN HOW TO COMPLETE NATIONAL REGISTER FORMS TYPE ALL ENTRIES -- ENCLOSE WITH PHOTOGRAPH

HISTORIC McCranie's Turpentine Still

AND/OR COMMON

2 LOCATION			
CITY, TOWN Willacoochee	X_VICINITY OF Georgia	STATE Atkinson	COUNTY .
3 PHOTO REFERENCE	a	<u></u>	•
PHOTO CREDIT David J. Kaminsky	у	DATE OF PHOTO Marc	ch 21, 1975
NEGATIVE FILED AT Department of	Natural Resources		
4 IDENTIFICATION			
DESCRIBE VIEW, DIRECTION, ETC. IF DISTRICT,	GIVE BUILDING NAME & STREET		PHOTO NO. 2 04 15
Closer view facing north o Building number 7 is "The		acing (left to right	t)
			GPO 892-454



> UNITED STATES DEPARTMENT OF THE INTERIOR NATIONAL PARK SERVICE

NATIONAL REGISTER OF HISTORIC PLACES PROPERTY PHOTOGRAPH FORM

FOR NPS USE (
RECIEVEST 1	0 1975
DATE ENTERED	JUN 2 8 1976


SEE INSTRUCTIONS IN HOW TO COMPLETE NATIONAL REGISTER FORMS TYPE ALL ENTRIES -- ENCLOSE WITH PHOTOGRAPH

1 NAME

HISTORIC McCranie's Turpentine Still

AND/OR COMMON

2	LOCAT	TION					•	-
	CITY, TOWN	Willacoochee		Georgia	STATE A	tkinson	COUNTY	
3	рното	DREFERENCE		3				
	PHOTO CREDI	T David J. Kaminsky			DATE OF PHO	Marc	h 21, 19	75
	NEGATIVE FIL	EDAT Department of 1	latural Resou	rces				-4 *
4	IDENT	IFICATION						
		W, DIRECTION, ETC. IF DISTRICT, G				and the	PHOTO NO.	30415
	Buildin	ng number 1, the Main	n Log House,	racing nor	cn.			




Form No. 10-301a (Rev 10-74) UNITED STATES DEPARTMENT OF THE INTERIOR FOR NPS USE ONLY NATIONAL PARK SERVICE RECIEVED OCT 1 0 1975 NATIONAL REGISTER OF HISTORIC PLACES **PROPERTY PHOTOGRAPH FORM** DATE ENTERED JUN 28 1976 SEE INSTRUCTIONS IN HOW TO COMPLETE NATIONAL REGISTER FORMS **TYPE ALL ENTRIES -- ENCLOSE WITH PHOTOGRAPH** NAME HISTORIC McCranie's Turpentine Still AND/OR COMMON LOCATION Atkinson COUNTY Willacoochee Georgia STATE CITY, TOWN **PHOTO REFERENCE** DATE OF PHOTO March 21, 1975 PHOTO CREDIT David J. Kaminsky NEGATIVE FILED AT Department of Natural Resources **IDENTIFICATION** 40415 DESCRIBE VIEW, DIRECTION, ETC. IF DISTRICT, GIVE BUILDING NAME & STREET PHOTO NO.

Facing east, on the left building number 2 (shed); on the right the west side of the Main Log House (building number 1).



UNITED STATES DEPARTMENT OF THE INTERIOR NATIONAL PARK SERVICE

NATIONAL REGISTER OF HISTORIC PLACES PROPERTY PHOTOGRAPH FORM



SEE INSTRUCTIONS IN HOW TO COMPLETE NATIONAL REGISTER FORMS TYPE ALL ENTRIES -- ENCLOSE WITH PHOTOGRAPH

NAME

HISTORIC	McCranie's	Turpentine	Still
----------	------------	------------	-------

AND/OR COMMON

2 LOCATION

CITY, TOWN Willacoochee	Georgia	STATE	Atkinson	COUNTY
-------------------------	---------	-------	----------	--------

3 PHOTO REFERENCE

PHOTO CREDIT David J. Kaminsky

DATE OF PHOTO March 21, 1975


PHOTO NO.

NEGATIVE FILED AT Department of Natural Resources

IDENTIFICATION

DESCRIBE VIEW, DIRECTION, ETC. IF DISTRICT, GIVE BUILDING NAME & STREET

Building number 2, the log shed, facing east.



UNITED STATES DEPARTMENT OF THE INTERIOR NATIONAL PARK SERVICE

NATIONAL REGISTER OF HISTORIC PLACES PROPERTY PHOTOGRAPH FORM

FOR NPS USE ON	iLY
RECIEVEDOCT 1	. 0 1975
DATE ENTERED	JUN 28 1976

SEE INSTRUCTIONS IN HOW TO COMPLETE NATIONAL REGISTER FORMS TYPE ALL ENTRIES -- ENCLOSE WITH PHOTOGRAPH

NAME

HISTORIC	McCranie's	Turpentine	Still
----------	------------	------------	-------

AND/OR COMMON

CITY, TOWN	Willacoochee	Georgia	STATE Atkinson	COUNTY

3 PHOTO REFERENCE

PHOTO CREDIT David J. Kaminsky

DATE OF PHOTO March 21, 1975

NEGATIVE FILED AT Department of Natural Resources

IDENTIFICATION

DESCRIBE VIEW, DIRECTION, ETC. IF DISTRICT, GIVE BUILDING NAME & STREET

The Cooper's House (building number 3) facing east.

PHOTO NO. 6 0%



UNITED STATES DEPARTMENT OF THE INTERIOR NATIONAL PARK SERVICE

NATIONAL REGISTER OF HISTORIC PLACES PROPERTY PHOTOGRAPH FORM

FOR NPS USE C	ONLY	
RECIEVED OCT	1 0 1975	
DATE ENTERED	JUN 28	1976

SEE INSTRUCTIONS IN HOW TO COMPLETE NATIONAL REGISTER FORMS TYPE ALL ENTRIES -- ENCLOSE WITH PHOTOGRAPH

1 NAME

HISTORIC	McCranie's	Turpentine	Still
	TCOLGILLO O	rarponterno	

AND/OR COMMON

2 LOCATION

CITY, TOWN	Willacoochee	XVICINITY OF	Georgia	STATE	Atkinson	COUNTY
------------	--------------	--------------	---------	-------	----------	--------

3 PHOTO REFERENCE

PHOTO CREDIT David J. Kaminsky

DATE OF PHOTO March 21, 1975

NEGATIVE FILED AT Department of Natural Resources

IDENTIFICATION

DESCRIBE VIEW, DIRECTION, ETC. IF DISTRICT, GIVE BUILDING NAME & STREET

Buildings 6, 5, 4 (left to right) facing west.

PHOTO NO. 7 OK 15



> UNITED STATES DEPARTMENT OF THE INTERIOR NATIONAL PARK SERVICE

NATIONAL REGISTER OF HISTORIC PLACES PROPERTY PHOTOGRAPH FORM

FOR N	PS US	E ONL	r		
RECIE	VED	OCT 1	0 197	5	
DATE	ENTER	IED e	IUN 2.	8 197	6

SEE INSTRUCTIONS IN HOW TO COMPLETE NATIONAL REGISTER FORMS TYPE ALL ENTRIES -- ENCLOSE WITH PHOTOGRAPH


1 NAME

HISTORIC	McCranie's	Turpentine	Still
----------	------------	------------	-------

AND/OR COMMON

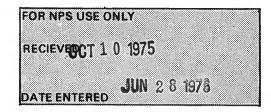
LOCA	ΓΙΟΝ				-	
CITY, TOWN	Willacoochee		Georgia	STATE	Atkinson	COUNTY
РНОТ	O REFERENCE	······································				
PHOTO CRED	TDavid J. Kaminsky			DATE OF	рното Marcl	h 21, 1975
NEGATIVE FI	LED AT Department o	f Natural Resou	rces			

Close up of the wood burning oven in building number 6, facing north. Barrels in foreground were used for collection and shipment of turpentine and rosin. The wooden platform above the oven is the "Top Deck".



> UNITED STATES DEPARTMENT OF THE INTERIOR NATIONAL PARK SERVICE

NATIONAL REGISTER OF HISTORIC PLACES PROPERTY PHOTOGRAPH FORM



SEE INSTRUCTIONS IN HOW TO COMPLETE NATIONAL REGISTER FORMS TYPE ALL ENTRIES -- ENCLOSE WITH PHOTOGRAPH

1 NAME

HISTORIC

McCranie's Turpentine Still

AND/OR COMMON


CITY, TOWN	Willacoochee	<u>_X_vicinity of Georgia</u>	STATE Atkinson county
	OREFERENCE David J. Kamins	ky	DATE OF PHOTO March 21, 1975
	LED AT Department	of Natural Resources	

DESCRIBE VIEW DIRECTION ETC. IF DISTRICT. GIVE BUILDING NAME & STREET Close up of the "Top Deck" in building number 6, facing north-west. The wooden tub (D) is at left and the copper condenser (C) is at right.



UNITED STATES DEPARTMENT OF THE INTERIOR NATIONAL PARK SERVICE

NATIONAL REGISTER OF HISTORIC PLACES PROPERTY PHOTOGRAPH FORM



SEE INSTRUCTIONS IN HOW TO COMPLETE NATIONAL REGISTER FORMS TYPE ALL ENTRIES -- ENCLOSE WITH PHOTOGRAPH

1 NAME

McCranie's Turpentine Still

AND/OR COMMON

2	LOCATION	
4	LOCATION	

CITY. TOWN Willacoochee

X_VICINITY OF

Georgia state At

Atkinson county

PHOTO REFERENCE


PHOTO CREDIT David J. Kaminsky

DATE OF PHOTO March 21, 1975

NEGATIVE FILED AT Department of Natural Resources

IDENTIFICATION

DESCRIBE VIEW DIRECTION ETC. IF DISTRICT. GIVE BUILDING NAME & STREET View of the coil or worm (E) inside the still tub (D). Looking down into the tub. The walls of the tub are of cedar and the coil is of copper. In use the tub is filled with water. GPO 892-454



UNITED STATES DEPARTMENT OF THE INTERIOR NATIONAL PARK SERVICE

NATIONAL REGISTER OF HISTORIC PLACES PROPERTY PHOTOGRAPH FORM

FOR NPS USE ON	ILY			
RECIEVED OCT 1	0 197	5		
HEGEVED		-		
DATE ENTERED	<u>.</u>	M 28	1976	

SEE INSTRUCTIONS IN HOW TO COMPLETE NATIONAL REGISTER FORMS TYPE ALL ENTRIES -- ENCLOSE WITH PHOTOGRAPH

1 NAME

HISTORIC

McCranie's Turpentine Still

AND/OR COMMON

2	LOCAT	ION	

CITY. TOWN Willacoochee

_X_VICINITY OF Georgia STATE

Atkinson county

PHOTO REFERENCE

PHOTO CREDIT David J. Kaminsky

DATE OF PHOTO March 21, 1975

NEGATIVE FILED AT Department of Natural Resources


IDENTIFICATION

DESCRIBE VIEW, DIRECTION, ETC. IF DISTRICT, GIVE BUILDING NAME & STREET The copper kettle covered in brick (B) with the opening on the left side for the rosin to exit into the strainers (not shown). Foreground, numerous Herty (clay) Turpentine Cups in storage. GPO 892-454



> UNITED STATES DEPARTMENT OF THE INTERIOR NATIONAL PARK SERVICE

NATIONAL REGISTER OF HISTORIC PLACES PROPERTY PHOTOGRAPH FORM



SEE INSTRUCTIONS IN HOW TO COMPLETE NATIONAL REGISTER FORMS TYPE ALL ENTRIES -- ENCLOSE WITH PHOTOGRAPH

1 NAME

HISTORIC McCranie's Turpentine Still

AND/OR COMMON

2 LOCATION	N. MONTY OF	Georgia		Atlaingon	
CITY.TOWN Willacoochee		Georgia	STATE	Atkinson	COUNTY
3 PHOTO REFERENCE					

PHOTO CREDIT David J. Kaminsky

DATE OF PHOTO March 21, 1975

NEGATIVE FILED AT Department of Natural Resources

IDENTIFICATION

DESCRIBE VIEW. DIRECTION. ETC. IF DISTRICT. GIVE BUILDING NAME & STREET PHOTO NO. 12 % /5 Facing north, the insides of building 5, where the rosin was strained and filtered once it left the copper kettle (B). The area has much storage material lying about,

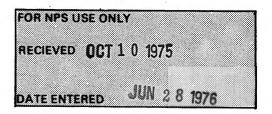
obscuring the use of the area.

GPO 892-454



UNITED STATES DEPARTMENT OF THE INTERIOR NATIONAL PARK SERVICE

NATIONAL REGISTER OF HISTORIC PLACES PROPERTY PHOTOGRAPH FORM



SEE INSTRUCTIONS IN HOW TO COMPLETE NATIONAL REGISTER FORMS TYPE ALL ENTRIES -- ENCLOSE WITH PHOTOGRAPH

1 NAME

HISTORIC McCranie's Turpentine Still

AND/OR COMMON

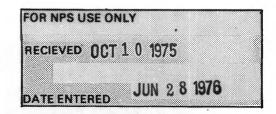
CITY, TOWN	Willacoochee	X_VICINITY OF Georgia	STATE Atkinson o	OUNTY
РНОТ	O REFERENCE	<u>.</u>		
PHOTO CREE	David J. Kamins	ky	DATE OF PHOTO March	21, 1975
NEGATIVE FI	LED AT Department o	f Natural Resources		

Building number 8 from which the barrels of turpentine and rosin were shipped to market. Building number 7 (at the right) is "The Spirit Room" facing north



UNITED STATES DEPARTMENT OF THE INTERIOR NATIONAL PARK SERVICE

NATIONAL REGISTER OF HISTORIC PLACES PROPERTY PHOTOGRAPH FORM



SEE INSTRUCTIONS IN HOW TO COMPLETE NATIONAL REGISTER FORMS TYPE ALL ENTRIES -- ENCLOSE WITH PHOTOGRAPH

1 NAME

HISTORIC McCranie's Turpentine Still

AND/OR COMMON

2	LOCAT	TION					
	CITY, TOWN	Willacoochee	X VICINITY OF	Georgia	STATE	Atkinson	COUNTY
3	РНОТС	DREFERENCE	12.47				
	PHOTO CREDI	^T David J. Kaminsl	кy		DATE OF	PHOTO Marc	h 21, 1975
	NEGATIVE FIL	ED AT Department of	E Natural Reso	urces			

IDENTIFICATION

DESCRIBE VIEW DIRECTION ETC. IF DISTRICT, GIVE BUILDING NAME & STREET The pond (number 9) where the water was pumped for the cooling of the still facing north.



UNITED STATES DEPARTMENT OF THE INTERIOR NATIONAL PARK SERVICE

NATIONAL REGISTER OF HISTORIC PLACES PROPERTY PHOTOGRAPH FORM

FOR NP			1975			
DATE EN	ITEREI	o '	JUN 2	8 19	76	

SEE INSTRUCTIONS IN HOW TO COMPLETE NATIONAL REGISTER FORMS TYPE ALL ENTRIES -- ENCLOSE WITH PHOTOGRAPH

1 NAME

HISTORIC	McCranie's	Turpentine	Still
----------	------------	------------	-------

AND/OR COMMON

2 I	LOCATION						
C	TTY, TOWN	Willacoochee	X_VICINITY OF	Georgia	STATE Atkinson	COUNTY	
3 F	РНОТС	DREFERENCE					
PI	HOTO CREDIT	^T David J. Kaminsky			DATE OF PHOTO Marc	h 21, 1975	
N	EGATIVE FILE	EDAT Department of M	Natural Resou	irces			

IDENTIFICATION

DESCRIBE VIEW DIRECTION ETC. IF DISTRICT GIVE BUILDING NAME & STREET One of the three remaining houses adjacent to the still used by workers as "The Quarters or Village", facing southwest.