United States Department of the Interior Heritage Conservation and Recreation Service

National Register of Historic Places Inventory—Nomination Form

For HCRS use only received SEP 1.6 1980 date entered JUN 2.6 1981

See instructions in *How to Complete National Register Forms*Type all entries—complete applicable sections

1. Nam	ie			
historic I	Isley Field Historic	c District		
and/or common	Isley Field			
2. Loca	ation			
street & number	Saipan Internat	tional Airport		not for publication
city, town As	s Lito, Saipan	vicinity of	congressional district	londa .
state	cod		orthern mariana is.	code 96950
3. Clas	sification			
Category _X_ district building(s) structure site object	Ownership _X_ public private both Public Acquisition in process being considered	Status _X_ occupied _x_ unoccupied work in progress Accessible _x_ yes: restricted _x_ yes: unrestricted no	Present Use agriculture commercial educational entertainment government industrial military	museum park private residence religious scientific _X transportation other:
	nmonwealth of the No	orthern Marianas Gov	ernment	**************************************
street & number	(Administered by	the CNMI Airport Au	thority)	
city, town Sa	aipan	vicinity of	state	CNMI
5. Loca	ation of Leg	al Description	n	
	stry of deeds, etc. Land:			
street & number		the Northern Marian	a Islands	
city, town			state	
	resentation	in Existing S		
title Field S	Survey of Isley/Asl	ito Airfieldas this pro	perty been determined el	egible? yesx_n
date Septemb	ber 1980		federalx sta	te county loca
depository for su	urvey records Histor	ic Preservation Offi	ce	
city, town Sa	aipan		state	CNMI

7. Description

Condition	****	Check one	Check one	
_	XX deteriorated	unaltered	original si	
good fair	ruins	x_ altered	moved	date
	unexposed			

Describe the present and original (if known) physical appearance

The area commonly known as Isley Field/Saipan International airport is located on the southern end of Saipan.

Official/U.S. military histories and local spellings of the World War II airfield are incorrect. The airbase was named after Commander Robert H. Is y of VT-16. Prior to the American capture of Saipan it was a Japanese forward maintenance and fighter base named Aslito. Construction of Aslito began in 1934 and continued to the time of the invasion of Saipan in June 1944.

Aslito airfield was secured by troops of the U.S. Army 27th Division on 18 June, 1944. P-47's of the 318th Fighter Group flew into Aslito on 22 June. Aviation/ Engineers and a Naval Construction Battalion moved four million cubic meters of earth to construct a 2,667 meter runway for the B-29 superfortresses that were to bomb the Japanese homeland. The first B-29 landed on the completed runway on October 12, 1944. By November 1944 15,000 members of the 73rd Bomb Wind had arrived as well as the aircraft of this unit.

The first B-29 raid on Japan was launched on 24 November, 1944.

Isley field was deactivated in 1949. In October 1973 construction was begun on the Saipan International airport. The present runway is located on top of the Isley field south runway. The terminal building is situated at the site of a Japanese hanger and revetted munitions building. The Isley field district has three distinct areas; the Japanese Aslito field complex, the two Isley runways, taxiways and 110 hardstands, and the 73rd Bomb Wind Headquarters and living area.

Located within the Aslito field complex are twenty-seven intact Japanese constructed buildings. Brief descriptions of a sample of the buildings is offered below. Attached are elevations for one of the more significant buildings. Additionally, there are hundreds of foundations of American buildings and relics of Isley Field. The foundations and building functions are delineated in a 1980 survey of the district.

Intact Structures

Operations Center

This former Japanese Operations Center was employed by the U.S. 73rd Bomb Wing for similar purposes. Today it is adjacent to the Saipan International Airport terminal and is a fine example of adaptive reuse.

WWII Bomb damage to the building has been repaired, the building has been painted, and new tile floors have been installed. It now serves as a tourist information center and office of the Marianas Visitors Bureau.

8. Significance

1400–1499 1500–1599 1600–1699 1700–1799 1800–1899	Areas of Significance—C archeology-prehistoric agriculture architecture art commerce communications	community planning conservation economics education engineering exploration/settlemen	law literaturex_ military music	science sculpture social/ humanitarian theater
Specific dates	1934-1949	Builder/Architect Jag	panese Military/U.S.	Air Corps

Statement of Significance (in one paragraph)

The Marianas were captured (and Guam recaptured) for their tactical importance in the B-29 neutralization of Japan. It was from these islands that the war in the Pacific was brought to the Japanese homeland and ultimate victory achieved in large part by the B-29 bombing raids. Of the B-29 bases in the Marianas Isley Field was the most important and has the greatest number of features that recall its World War II history. As indicated in section 7 there are 27 intact structures, two runways, and hundreds of hardstands and foundations from the U.S. period. Concrete and asphalt roads have survived as have other relics of the Japanese and American bases.

9. Major Bibliographical References

Crowl, Phillip A. Campaign in the Marianas. World War II. United States Army in World War II. Washington D.C. 1959 Rust, Kenn C. Twentieth Air Force, Historical Aviation Album Temple City, CA. 1979

10 0000				
10. Geog	raphical Da	ta Sin		
Acreage of nominated Quadrangle name	1 property1,189.35 55	ACTUAL NO	Quadrang	le scale 1,25,000
A 5 5 3 6 3 6 3 6 3 6 3 6 6	5 0 0	0 B 5 5 5 5 Zone	3 6 13 8 4 1 5 Easting	1 6 7 3 4 4 0 Northing
C 515 3 614 1	1910 116 713 0141	5 D 5 15	3 6 14 5 19 10	1 6 7 3 2 9 0
E 515 3 615 1			3 6 15 3 10 10	116 711 91919
G 515 3 614 7	1210 116 711 4121	0 H 5 ₁ 5	3 6 4 2 0 0	11671111610
The Isley Field District because American Periods		been selected to dertinent historic f	eatures from b	daries of the Historion oth the Japanese and
state	code	county		code
state	code	county		code
organization Hist	Denfeld, Phd Histor coric Preservation (Office d	ate 1 July 19	80
city or town Saips	an, CNMI	s	tate	
	an, CNMI Historic Pr			ertification
The evaluated signific na As the designated Sta 665), I hereby nominate	Historic Pr ance of this property within tional state te Historic Preservation Of the this property for inclusion	n the state is: local ficer for the National Histor in the National Register	Officer C	et of 1966 (Public Law 89– as been evaluated
The evaluated signific	ance of this property within tional state te Historic Preservation Of the this property for inclusion and procedures set fortil	n the state is: local ficer for the National Histor in the National Register h by the Heritage Conserv	oric Preservation Acand certify that it hation and Recreatio	et of 1966 (Public Law 89– as been evaluated
The evaluated signific	Historic Prance of this property within tional state te Historic Preservation Office this property for inclusion and procedures set forth	eservation In the state is: — local Ifficer for the National History in the National Register In by the Heritage Conserv	oric Preservation Acand certify that it hation and Recreation	et of 1966 (Public Law 89– as been evaluated
The evaluated signific	Historic Prance of this property within tional state te Historic Preservation Of the this property for inclusion and procedures set forth ation Officer signature wision of Historic Include that this property is include	eservation In the state is: local Ificer for the National History in the National Register In by the Heritage Conserv Local B. Langue Preservation	oric Preservation Acand certify that it hation and Recreation	et of 1966 (Public Law 89– as been evaluated
The evaluated signific	Historic Property within tional state the Historic Preservation Office this property for inclusion and procedures set forth ation Officer signature wision of Historic Inhalt this property is included.	eservation In the state is: local Ificer for the National History in the National Register In by the Heritage Conserv Local B. Langue Preservation	oric Preservation Ac and certify that it hation and Recreation	et of 1966 (Public Law 89– as been evaluated

United States Department of the Interior Heritage Conservation and Recreation Service

National Register of Historic Places Inventory—Nomination Form

For HCRS use only received SEP 1.6 1980 date entered JUN 2.6 1981

Continuation sheet

Item number

Page 1 of

Extant is the original wood ceiling, wiring conduits, steel doors, and windows. The interior configuration retains the original floor plan.

This concrete building survived the bombardment of Saipan with major damage limited to a bomb hole (lm + 1.50 m.) in the operations office (today, director of the Visitors Bureau Office). The hole was repaired during the construction of the Saipan airport. The original 2 cm. thick steel plate doors and window covers are in place.

Elevations of this building are attached.

Gas Drum Storage Bunkers (4)

These concrete and rebar bunkers are 8.4 meters high, and the walls are 80 cm. thick. Windows and doors are sheltered by steel plates 2 cm. thick. The inside dimensions are 14.20 m. x 16.00 m.

Bomb damage, including penetration, is present at each of the bunkers.

The interiors are open and contain four roof support posts. The roof interiors in two bunkers are spalling.

Other Intact Buildings

A bunkered, two story, power plant building and a two story generator building have survived. There is also a semi-underground bomb storage building, revetted by a L shaped concrete and soil wall $150 \times 50 \text{ m}$. A gun emplacement is on the soil covered roof of this structure. This is the only remaining example of this type of building in Micronesia, and the structure is in excellent condition.

Another unique building is a semi-underground fuel storage facility (inside dimensions 10.45×14.80 meters), with three large fuel tanks. Adjacent to the fuel storage building is a pump house, upon which camouflage paint is still visible.

Additional buildings are a torpedo regulating shop, ll concrete air raid shelter, and a cold storage building.

United States Department of the Interior Heritage Conservation and Recreation Service

National Register of Historic Places Inventory—Nomination Form

For HCRS use only received SEP 1 6 1980 date entered LM 2 5 1981

Continuation sheet

Isley Field

Item number

10

Page 1 of 1

Geographical Data: UTM References

	ZONE	EASTING	NORTHING
I.	55	363 210	1671 460
J.	55	362 930	1671 370
K.	55	362 430	1671 430
L.	55	361 920	1671 410
Μ.	55	362 250	1671 930
N.	55	362 950	1673 050

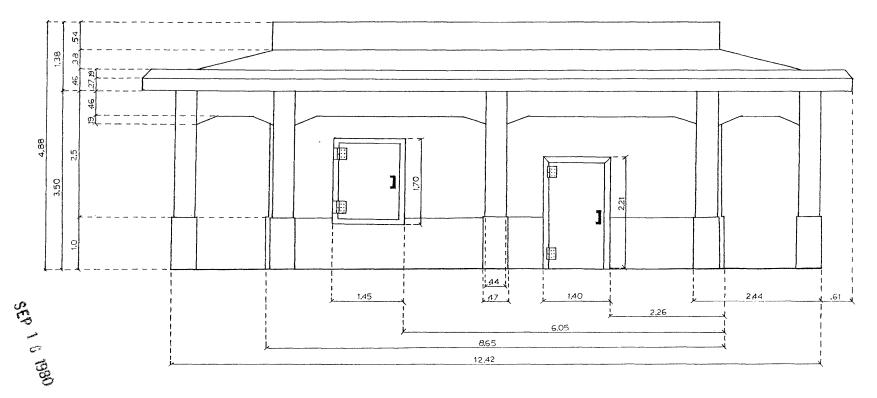


FIGURE 1. OPERATIONS BUILDING: MARIANAS VISITORS BUREAU BUILDING, ISLEY FIELD, SAIPAN (North Elevation)

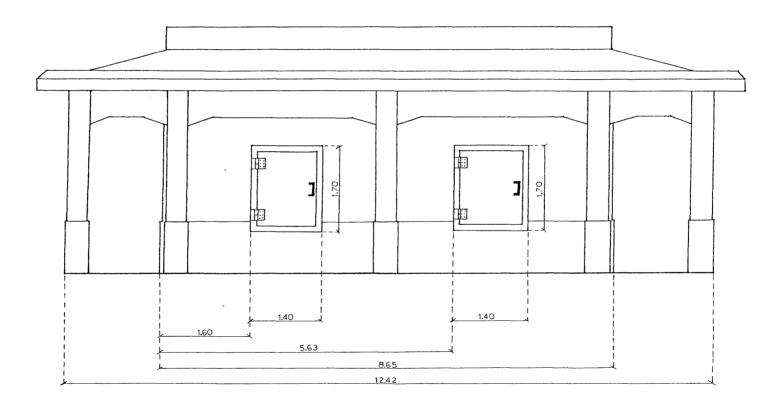


FIGURE 2. OPERATIONS BUILDING: MARIANAS VISITORS BUREAU BUILDING, ISLEY FIELD, SAIPAN (South Elevation)

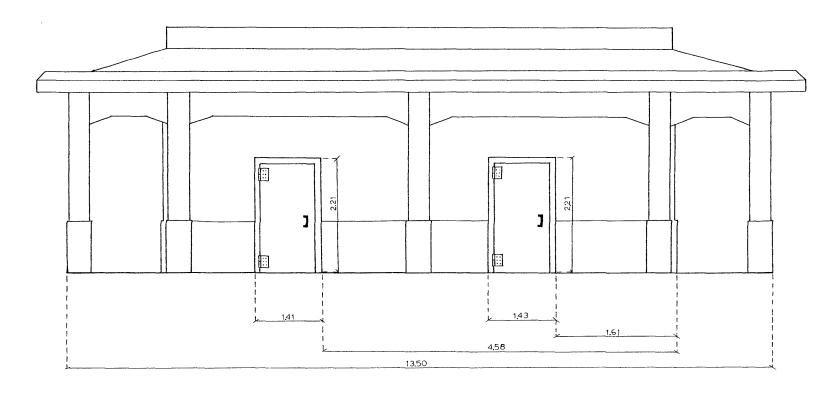


FIGURE 3. OPERATIONS BUILDING: MARIANAS VISITORS BUREAU BUILDING, ISLEY FIELD, SAIPAN (East Elevation)

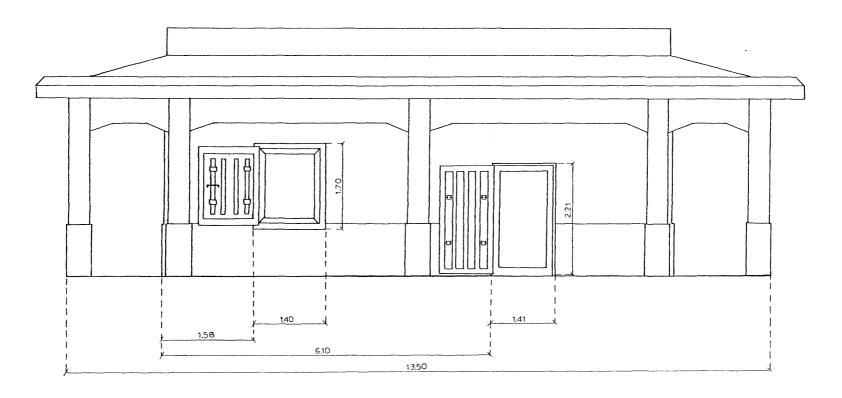


FIGURE 4. OPERATIONS BUILDING: MARIANAS VISITORS BUREAU BUILDING, ISLEY FIELD, SAIPAN (West Elevation)

JUN 26 1981

500 100 1000

