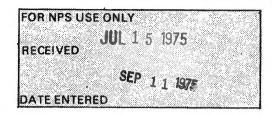


Form No. 10-301a (Pev. 10-7 +)

UNITED STATES DEPARTMENT OF THE INTERIOR NATIONAL PARK SERVICE

NATIONAL REGISTER OF HISTORIC PLACES PROPERTY PHOTOGRAPH FORM



SEE INSTRUCTIONS IN HOW TO COMPLETE NATIONAL REGISTER FORMS TYPE ALL ENTRIES ENCLOSE WITH PHOTOGRAPH

1 NAME			
HISTORIC Waxhaw Presbyterian Church Cemetery	y		
AND/OR COMMON 01d Waxhaw Cemetery			
2 LOCATION		×	
CITY, TOWN X_VICINITY OF	county Lancaster	state South Car	rolina
3 PHOTO REFERENCE			
PHOTO CREDIT	DATE OF PHOTO	.1975	
NEGATIVE FILED AT files of Nancy Crockett			
4 IDENTIFICATION			
DESCRIBE VIEW, DIRECTION, ETC. IF DISTRICT, GIVE BUILDING NAME & S	TREET	ΡΗΟΤΟ ΝΟ	128


View of cemetery; Waxhaw Presbyterian Church in background



Form No. 10-301a (Pev. 10-7.)

> UNITED STATES DEPARTMENT OF THE INTERIOR NATIONAL PARK SERVICE

NATIONAL REGISTER OF HISTORIC PLACES PROPERTY PHOTOGRAPH FORM



SEE INSTRUCTIONS IN HOW TO COMPLETE NATIONAL REGISTER FORMS TYPE ALL ENTRIES ENCLOSE WITH PHOTOGRAPH

COUNTY

Lancaster

DATE OF PHOTO

1 NAME

HISTORIC

Waxhaw Presbyterian Church Cemetery

AND/OR COMMON

01d Waxhaw Cemetery

2

LOCATION

CITY, TOWN

Lancaster

3 PHOTO REFERENCE

PHOTO CREDIT

H. L. Montgomery

NEGATIVE FILED AT

Lee's Studio, Lancaster, South Carolina



IDENTIFICATION

DESCRIBE VIEW, DIRECTION, ETC. IF DISTRICT, GIVE BUILDING NAME & STREET

View toward southeast of Davie Memorial plot

X_VICINITY OF

PHOTO NO

August 24, 1970


South Carolina





UNITED STATES DEPARTMENT OF THE INTERIOR NATIONAL PARK SERVICE

NATIONAL REGISTER OF HISTORIC PLACES **PROPERTY PHOTOGRAPH FORM**



SEE INSTRUCTIONS IN HOW TO COMPLETE NATIONAL REGISTER FORMS TYPE ALL ENTRIES ENCLOSE WITH PHOTOGRAPH

1	N	Al	ME
---	---	----	----

HISTORIC

Waxhaw Presbyterian Church Cemetery

AND/OR COMMON

01d Waxhaw Cemetery

LOCATION

	city, town Lancaster		county Lancaster	state South Carolina	
3	PHOTO REFERENCE				
	PHOTO CREDIT H. L. Montgomery NEGATIVE FILED AT		DATE OF PHOTO	August 24, 1970	
	Lee's Studio, Lanc	aster, South Carolina	·		
4	IDENTIFICATION				
	DESCRIPE VIEW DIRECTION ETC IE DISTRIC	T GIVE BUILDING NAME & STREET		PHOTO NO 3 1	7

DESCRIBE VIEW, DIRECTION, ETC. IF DISTRICT, GIVE BUILDING NAME & STREET


View toward southwest of Andrew Jackson Family Memorial contained in the Revolutionary Memorial plot



Form No. 10-301a (Pev. 10-7+)

UNITED STATES DEPARTMENT OF THE INTERIOR NATIONAL PARK SERVICE

NATIONAL REGISTER OF HISTORIC PLACES **PROPERTY PHOTOGRAPH FORM**



SEE INSTRUCTIONS IN HOW TO COMPLETE NATIONAL REGISTER FORMS TYPE ALL ENTRIES ENCLOSE WITH PHOTOGRAPH

NAME

Waxhaw Presbyterian Church Cemetery

AND/OR COMMON

01d Waxhaw Cemetery

COUNTY	
Lancaster	South Carolina
DATE OF PHOTO	1974
	Lancaster

NEGATIVE FILED AT

files of Nancy Crockett

IDENTIFICATION

DESCRIBE VIEW, DIRECTION, ETC. IF DISTRICT, GIVE BUILDING NAME & STREET


stone walled enclosure -- contains graves of relatives of Robert Leckie



Form No. 10-301a (Pev. 10-74)

UNITED STATES DEPARTMENT OF THE INTERIOR NATIONAL PARK SERVICE

NATIONAL REGISTER OF HISTORIC PLACES PROPERTY PHOTOGRAPH FORM



SEE INSTRUCTIONS IN HOW TO COMPLETE NATIONAL REGISTER FORMS TYPE ALL ENTRIES ENCLOSE WITH PHOTOGRAPH

1 NAME

HISTORIC

Waxhaw Presbyterian Church Cemetery

AND/OR COMMON

01d Waxhaw Cemetery



LOCATION

city, town Lancas ter	X VICINITY OF	county Lancaster	_{STATE} South Carolina
3 PHOTO REFERENCE			
PHOTO CREDIT		DATE OF PHOTO	1974

NEGATIVE FILED AT

files of Nancy Crockett



IDENTIFICATION

DESCRIBE VIEW, DIRECTION, ETC. IF DISTRICT, GIVE BUILDING NAME & STREET


one of oldest tombstones in cemetery, 1758



Form No. 10-301a (Pev. 10-7.)

UNITED STATES DEPARTMENT OF THE INTERIOR NATIONAL PARK SERVICE

NATIONAL REGISTER OF HISTORIC PLACES PROPERTY PHOTOGRAPH FORM



SEE INSTRUCTIONS IN HOW TO COMPLETE NATIONAL REGISTER FORMS TYPE ALL ENTRIES ENCLOSE WITH PHOTOGRAPH

1 NAME

HISTORIC

Waxhaw Presbyterian Church Cemetery

AND/OR COMMON 01d Waxhaw Cemetery

2 LOCATION

city, town Lancaster	<u>X</u> VICINITY OF	COUNTY Lancaster	South Carolina
3 PHOTO REFERENCE			
PHOTO CREDIT NEGATIVE FILED AT files of Nancy Crock	vett	DATE OF PHOTO	1974
4 IDENTIFICATION			

DESCRIBE VIEW, DIRECTION, ETC. IF DISTRICT, GIVE BUILDING NAME & STREET

John Crockett's Tombstone

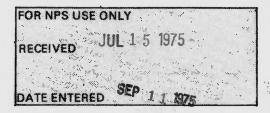
6 0



Form No. 10-301a (Pev. 10-7)

> UNITED STATES DEPARTMENT OF THE INTERIOR NATIONAL PARK SERVICE

NATIONAL REGISTER OF HISTORIC PLACES PROPERTY PHOTOGRAPH FORM



SEE INSTRUCTIONS IN HOW TO COMPLETE NATIONAL REGISTER FORMS TYPE ALL ENTRIES ENCLOSE WITH PHOTOGRAPH

1	NAME
÷	

HISTORIC

Waxhaw Presbyterian Church Cemetery

AND/OR COMMON

01d Wawhaw Cemetery


2 LOCATION

. 644	city, town Lancaster	X VICINITY OF	county Lancas ter	state South Carolina	
3	PHOTO REFERENCE				
	PHOTO CREDIT		DATE OF PHOTO	1974	
	NEGATIVE FILED AT files of Nancy Crockett	;			19.1

IDENTIFICATION

DESCRIBE VIEW, DIRECTION, ETC. IF DISTRICT, GIVE BUILDING NAME & STREET


Major John Barkley's tombstone



Form No. 10-301a (Pev. 10-7.)

> UNITED STATES DEPARTMENT OF THE INTERIOR NATIONAL PARK SERVICE

NATIONAL REGISTER OF HISTORIC PLACES PROPERTY PHOTOGRAPH FORM



SEE INSTRUCTIONS IN HOW TO COMPLETE NATIONAL REGISTER FORMS TYPE ALL ENTRIES ENCLOSE WITH PHOTOGRAPH

1	NAME
---	------

HISTORIC

Waxhaw Presbyterian Church Cemetery

AND/OR COMMON

01d Waxhaw Cemetery

2 LOCATION

1.5M	CITY, TOWN	_X_VICINITY OF	COUNTY	STAT	-c
	Lancaster		Lancaster	South C	
3	PHOTO REFERENCE				
	PHOTO CREDIT		DATE OF PHOTO	1974	
	NEGATIVE FILED AT files of Nancy Crockett	2			
4	IDENTIFICATION				·

DESCRIBE VIEW, DIRECTION, ETC. IF DISTRICT, GIVE BUILDING NAME & STREET

gravestone: 1817