1. Name of Resource:

Col. John Bowman

Kennedy Bridge Road

409 N. College Street

KY Landmark Certificate

Harrodshurg, Kentucky 40330

Mult.Resource Area: Mercer Co.

John W. Landrum

2. Original Owner:

Other Names: Bellevue 4. Prehistoric Site

Historic Site

6. Owner's Name:

7. Owner's Address:

9. Recognition & Date:

Nat.Landmark Nat.Register

Highway Marker

10. N.R.Status & Date:

District Name:

Thematic Name:

12. Historical Theme:

Secondary:

Other:

8. Evaluation:

11. N.R.Group:

5. Location:

Col. John Bowman House

Building X

Structure

KENTUCKY HISTO Individual Inv

[030]

KENTUCKI HISTO	Resource # Me-83			
Individual Inve	entor	ry Form	Mercer	County
House	16.	Date: Original Building Addition	c. 1800 1820	[8]
	17.	Style: Federal		[21]
uilding X Object ructure Other		Architect/Builder: Unknown		
oad		No. of Stories: Original Floor Plan: Central Passage		[1.5]
f _ 7		Single Pile X Doul Roof Form & Materia	l: Origin	A.
[p]	23.	Gable/Asbestos Structural Material: Brick	Not Origina	al x [B]
[N]		Exterior Material: Brick : Flemish	bond	[B]
Local Landmark	25.	Stone	N.	[s]
HABS/HAER KY Inventory 1970, 1982	26.	Major Alterations: Moved/Rebuilt Additions	None Other	
	27.	Matthew Lowry w	oodwork(att	ributed
Mercer Co. []	28. 29.	Brick outhouse		[]

Single family dwelling

13. Statement of Significance:

Primary: Architecture

See Attached.

33. Attach Photos:

Roll:

Photo Nos: 2 - 24

30. Present Use:

31. Condition:

Good 32. Endangered:

Vacant

No. of Slides:

Yes

No

14. History: The original portion of the house was probably built by John Bowman. At his death in 1825, he left the house and the land bound by Dix River, Cane Run, and Kings Mill Turnpike to his cousin John Bowman, son of Abraham Bowman. At his death in 1873, the land was divided among his sons Dudley M., John B., and A. H. The two sections of the house seem to have been built during the tenures of the two John Bowmans.





[01A]

[99V]



15. Source of historical information and/or contact person: KHC Inventory forms: 1970 Frances Keightly

KHC Inventory forms: 1982

Clay Lancaster

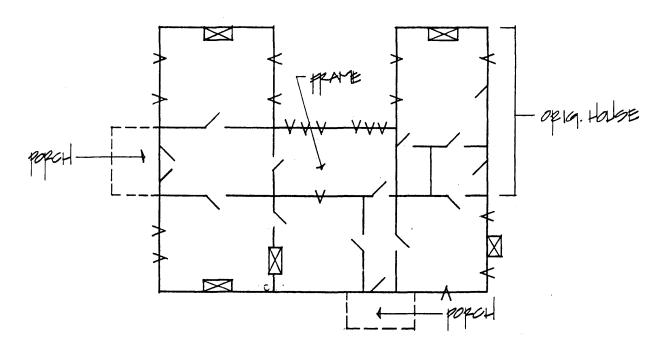
34. Prepared by: H. Powell & F. 35. Organization: Landmark Association 36. Date: 1986 37. New Survey Resurvey

KENTUCKY HISTORIC RESOURCES Individual Inventory Form

Resource # Me-83

38.	UTM Point of Primary Building: Quadrant: Bryantsville	Zone <u>16</u>	Easting 700250	Northing 411910		G.I.S. Mod. Coordi.Accuracy	[]
41.	UTM Points of Boundary (for N. R. A. B. C.	. eligibl 	e site s o nly): I I I					
42.	Total Acreage in Present Property	7 :	43. Acre	eage included in p	ropose	d N.R. boundary:		

44. Site Plan (and boundary description and justification for N.R. sites):



45. Description and House Plan:

The Bowman House is a one and one half story brick residence built in the early nineteenth century. The portion of the house which faces Kennedy Road is perhaps the last section to be built. An earlier brick core forms the east and north facades. The present front or south facade is five bay with a central doorway. The windows are 16 over 12. The doorway is framed by a fanlight and sidelights. A one story, one bay pedimented portico frames the entrance. On the interior, the central hall is flanked on either side by a single room with interior end chimneys. There are enclosed stairs leading to the loft in the west end of the hall. The woodwork on the mantels and door surrounds is attributed to Matthew Lowry. There are two brick outbuildings adjacent to the house. One was used as an outhouse and the other as a carriage house.


Page 3 of 5





































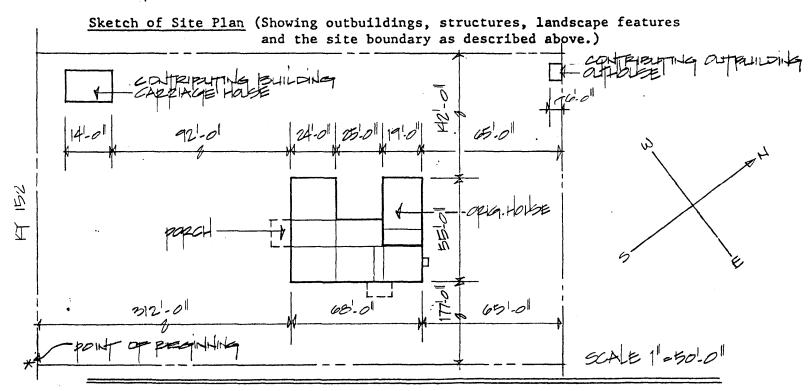


KENTUCKY HISTORIC RESOURCE INVENTORY SUPPLEMENT BOUNDARY AND LOCATION INFORMATION

Historic Property Name	Bellevue	Site #_Me-83
Multiple Resource/Themati	c Nomination Title	MERCER COUNTY MRA
U.T.M. Coordinates - List	multiple UTMs if pro	operty is ten or more acres.
A	D	-
В	E	
c	F	
Verbal Boundary Descripti	ion Acrea	ge 3.8

From a point in the north right of way of KY 152; then west 374 feet to a point; then north 445 feet to a point; then east 374 feet to a point; then south 445 feet to the point of beginning.

The point of beginning is 312 feet south and 177 feet east of the southeast corner of the building.



Official Courthouse Property Reference:

Page 5 of 5

Continuation Sheet: Me-83 Colonel John Bowman House

Significance Statement

The Colonel John Bowman House is significant under Criterion C for the period from 1800 to 1820 as an example of how home owners updated their houses as conceptions of spatial organization changed and new types of ornamentation became accepted. As one of the earlier examples of this rebuilding phenomenon, the Bowan house demonstrates that homeowners were anxious to have stylish dwellings and adopted popular conceptions of spatial organization during the settlement period, as soon as their situation allowed. The outbuildings date to the same period as the rebuilding.

Verbal Boundary Justification

The boundary was chosen because it contains all of the domestic elements (residence, outhouse, carriage house) which contribute to the site and maintain integrity. The road is the boundary on the southwest side to provide a setting for the contributing elements and to preserve the setback. The other boundary lines were chosen to enclose the contributing domestic elements.

The boundary contains three contributing buildings.