National Park Service

United States Department of the Interior

RECEIVED

OMB No. 10024-0018

FEB 12 1993

National Register of Historic Places JUN 2 1993 Registration Form

NATIONAL

Ala. Historical Commission

This form is for use in nominating or requesting determinations for individual properties and districts. See instructions in How to Complete the National Register of Historic Places Registration Form (National Register Bulletin 16A). Complete each item by marking "x" in the appropriate box or by entering the information requested. If an item does not apply to the property being documented, enter "N/A" for "not applicable." For functions, architectural classification, materials, and areas of significance, enter only categories and subcategories from the instructions. Place additional entries and narrative items on continuation sheets (NP\$ Form 10-900a). Use a typewriter, word processor, or computer, to complete all items.

. Name of Property
istoric nameCedar Grove Plantation
istoric name
ther names/site number N/A
. Location
treet & number Marengo County Road 54, west of State Highway 25 NZAnot for publication
ity or town
tate Alabama code AL county Marengo code 091 zip code 36738
. State/Federal Agency Certification
As the designated authority under the National Historic Preservation Act, as amended, I hereby certify that this \(\text{N} \) nomination \(\text{\t
Signature of certifying official/Title Date
State or Federal agency and bureau
. National Park Service Certification
hereby certify that the property is: Signature of the Keeper Date of Action
entered in the National Register. See continuation sheet. See Continuation sheet. See Continuation Sheet.
determined eligible for the National Register See continuation sheet.
determined not eligible for the National Register.
removed from the National Register.
Other. (explain)

<u>Cedar Grove</u> Name of Property		Marengo County and	<u>County, Alabama</u> State	•
5. Classification				
Ownership of Property (Check as many boxes as apply)	Category of Property (Check only one box)	Number of Resources within Property (Do not include previously listed resources in the count.)		
	□ building(s)☑ district	Contributing 2	Noncontributing 1	
☐ public-State ☐ public-Federal	☐ site ☐ structure		<u> </u>	buildings sites
_ public-i ederal	☐ object		-	structures
		<u> </u>		objects
•		2	1	Total
Name of related multiple property listing (Enter "N/A" if property is not part of a multiple property listing.) Plantation house of the Alabama Canebrake and their associated outbuildings (1818-1942)		Number of conin the National	tributing resources prev Register	iously listed
6. Function or Use				
Historic Functions (Enter categories from instructions)	• •	Current Functions (Enter categories from		
Domestic/single dwelling		Domestic/single dwelling		
Domestic/secondary st	ructure	Domestic/sec	ondary structure	
Agricultural/Subsistence		Agricultural	1/Subsistence/Anima	l facility
7.00				
7. Description		Materials		
Architectural Classification (Enter categories from instructions)		Materials (Enter categories from	instructions)	
Mid-19th century: Gre	ek Revival	foundation Brick		

walls ____Wood

roof ___

Asbestos

other _____

Narrative Description

(Describe the historic and current condition of the property on one or more continuation sheets.)

Cedar Grove Plantation	Marengo County, Alabama
Name of Property	County and State
10. Geographical Data	
Acreage of Property 44 acres	
UTM References (Place additional UTM references on a continuation sheet.)	
1 1 6 4 4 5 7 3 0 3 5 9 0 2 9 0 Zone Easting Northing 2 1 6 4 4 6 1 2 0 3 5 9 0 1 0 0	3 1 6 4 4 6 1 2 0 3 5 8 9 7 7 Zone Easting Northing 4 1 6 4 4 5 7 6 0 3 5 8 9 7 5 See continuation sheet
Verbal Boundary Description (Describe the boundaries of the property on a continuation sheet.)	
Boundary Justification (Explain why the boundaries were selected on a continuation sheet.)	
11. Form Prepared By	
name/titleJeff Mansell; Melanie Betz/AHC Revie	ewer - 205/242-3184
organization Cahaba Trace Commission	date February 9, 1993
street & number Route 1, Box 147	telephone (205) 665-7982
city or townBrierfield	state Alabama zip code35035
Additional Documentation	
Submit the following items with the completed form:	
Continuation Sheets	
Maps	
A USGS map (7.5 or 15 minute series) indicating the	e property's location.
A Sketch map for historic districts and properties ha	ving large acreage or numerous resources.
Photographs	
Representative black and white photographs of the	property.
Additional items (Check with the SHPO or FPO for any additional items)	
Property Owner	
(Complete this item at the request of SHPO or FPO.)	
name Thomas Lide Alison	
street & number P. O. Box 157	
city or town	Alabama 36738 state zip code
Paperwork Reduction Act Statement: This information is being collected	for applications to the National Register of Historic Places to nominate

Paperwork Reduction Act Statement: This information is being collected for applications to the National Register of Historic Places to nominate properties for listing or determine eligibility for listing, to list properties, and to amend existing listings. Response to this request is required to obtain a benefit in accordance with the National Historic Preservation Act, as amended (16 U.S.C. 470 er seq.).

Estimated Burden Statement: Public reporting burden for this form is estimated to average 18.1 hours per response including time for reviewing instructions, gathering and maintaining data, and completing and reviewing the form. Direct comments regarding this burden estimate or any aspect of this form to the Chief, Administrative Services Division, National Park Service, P.O. 85x 37127, Washington, DC 20013-7127; and the Office of Management and Budget, Paperwork Reductions Projects (1024-0018). Assemption, DC 20523.

National Register of Historic Places Continuation Sheet

Section number7 Page1	Cedar Grove Plantation
	Marengo County, Alabama

The Cedar Grove Plantation rests at the junction of the old Upper and Lower Demopolis Roads, approximately 7 miles west of Uniontown on Marengo County Road 54, east of State Highway 25. The plantation main house rests approximately one quarter of a mile from the intersection of the two roads. Originally, the approach to the dwelling was from the east, down a long entrance drive. Today, one approaches the house from the north. The remnants of a large grove of cedar trees, from which the plantation drew its name, are still visible. The house is a mixture of Greek Revival and Neo-classical detailing.

The main house is basically U-shape in plan, with a large two story central block with two rear wings. The house is platform frame construction and rests on brick piers. Originally, the house began as a hall-and-parlor plan I-house; in 1857, a large addition was attached to the east end of the I-house and the original part of the dwelling became the rear northwest wing. The two story central block had a hipped roof with interior chimneys, the five bay facade contains a central double leaf entrance with transom and side lights on both floors. The transom and sidelights contain colored glass panes. The windows are 9/9 double hung sash and are set in pedimented enframements. The central block is embraced on three sides by a one story porch with boxed columns with a two story entrance portico with a flat roof. The two story entrance portico and the porch projections on the north and south facades feature triple posts. On the north and south elevations, the porch projects slightly at each of the side entrances. The porch features a wide cornice with a small band of dentil work and exposed rafters which give the impression of dentil work. Originally, the porch was only one story (with no second tier for the portico) and featured slender posts connected by delicate lattice screens. The porch was altered and achieved its present appearance during a renovation circa 1900, which gave the dwelling a more pronounced Neoclassical appearance.

The two rear wings are connected by a one story porch with boxed posts. The southwest wing contains one large room; this room was originally separated from the main house by an open breezeway which was enclosed in 1991 to form a bathroom. The southwest wing features a hipped roof and a recessed porch on the north elevation. The two wings are connected by a rear one story porch.

The floorplan of the dwelling contains a cross-hall plan, dividing the downstairs into four large compartments. Elaborate plaster brackets and decorative arches are located at the juncture of the cross halls. The two front (east) rooms contain elaborate plaster moldings, cornice, and chandelier medallions. While throughout the house, the mantles are original, in these front two formal rooms, the mantles date from the early 1900s. Each room opens into the hallway through triple folding doors, creating a large suite when opened. The staircase is located in the left (south) cross hall and is a reversed stair. A large bedroom is located in the southwest corner of the main block while the dining room is located in the northwest wing. The dining room was remodelled during the early 1900s and features beaded board wall material and a plate rail. The dining room is a large room that encompasses the original first floor of the earlier structure. A modern kitchen

National Register of Historic Places Continuation Sheet

Section number ⁷	Page	2	Cedar Grove Plantation Marengo County, AL

wing is being constructed to the rear of the dining room (1992).

The upstairs features three bedrooms and a trunk room in the two story central block and a bedroom and storage room above the rear dining room. The interior decoration is much more simple in these rooms than in the downstairs rooms. All bedrooms feature simple Greek Revival mantles and simple Greek Revival door and window surrounds.

A barn and modern shed are also located on the property. The barn dates from the late nineteenth century while the shed is of fairly recent construction and is a noncontributing resource. Remnants of the original gardens which flanked the house on the north and south elevations are still evident with sections of an elaborate rail fence remaining.

The main house at the Cedar Grove retains much of its original design, materials, craftsmanship, workmanship, and feeling and a high degree of its original components and stylistic detailing. The structure has undergone some changes but still retains a high degree of architectural and historical significance.

NPS Form 10-900-4 (9-96) OMB Approval No. 1094-0018

United States Department of the Interior National Park Service

National Register of Historic Places Continuation Sheet

Section number	8	Page3	Cedar Grove Plantation Marengo County, AL

Criterion C: Architecture

The Cedar Grove plantation house is a significant example of a large Canebrake plantation house which incorporated Greek Revival detailing. Too, the main house reflects the change of a plantation dwelling over a period of time, from the construction of the original wing of the house (ca. 1840) to the 1857 addition, to the remodeling around 1900. The plantation house yields information regarding the styles, forms, construction methods, and techniques, and craftsmanship utilized by the residents of the Canebrake from 1830-1865. The plantation house at Cedar Grove retains a high degree of design, materials, workmanship, feeling, and setting.

Historical Summary:

In 1854, Charles Walker of Pulaski County, Georgia purchased the plantation of a Mr. McAlpine. Located on the plantation was a two story hall and parlor plan I-house. In 1857, Walker engaged local builder, Theophilus Fowler to erect an addition to the east wing of the existing structure, resulting in a large rambling plantation house. Fowler utilized a cross hall plan and embellished the formal rooms with elaborate plasterwork, cornices, and chandelier medallions. Charles Walker was a wealthy planter, in 1860 his real estate was valued at \$85,000 while his personal property was worth #\$172,952. Walker owned 154 slaves and his plantation comprised 1700 acres. The plantation passed to Charles Walkers's son, Mims Walker, who renovated the house around the turn of the century, modifying the porch, replacing some mantles, and refurbishing the dining room. Cedar Grove remained in the Walker family until the late 1980s when it was sold. In 1990, it was purchased by Thomas Alison who has since undertaken an extensive renovation of the dwelling.¹

Archeological Potential

Although no formal archeological survey has been made at the Cedar Grove plantation, the potential for subsurface remains may be high. Properties of this type were sited within a constellation of dependencies such as kitchens and other outbuildings. Buried portions may contain significant information that may be useful in interpreting the entire property.

¹John Witherspoon Dubose, "Chronicles of the Canebrake. " Alabama Historical Quarterly, Winter, 1947, p. 606; Theophilus Fowler, "Memoirs," privately printed, n.d. Sixth Federal Census of the United States, Marengo County.

National Register of Historic Places Continuation Sheet

Section number10	Page 4	Cedar Grove Plantation
		Marengo County, AL

Verbal Boundary Description

That tract of land, comprising 44 acres, lying in the northwest quarter of Section 15, Township 17 North, Range 5 East, conveyed from Burt and Debbie Perkins to Thomas Lide Alison on August 20, 1990. For exact boundaries, please see tax map.

Boundary Justification

The boundaries were drawn to include the remaining tract of land of the original plantation which contains the historic resources associated with the Cedar Grove Plantation.

National Register of Historic Places Continuation Sheet

	F	5		
Section	number	hotograp ————	Page	

Cedar Grove Plantation Marengo County, AL

Photographs

For Photographs 1-7, the information in sections 1-5 is the same:

- 1. Cedar Grove
- 2. Faunsdale vicinity, Marengo County, Alabama
- 3. Jeff Mansell, photographer
- 4. Negatives on file, Alabama Historical Commission
- 5. August 7, 1991: There has been no change to the property since a site visit on October 24, 1992.
- 6. Front facade, camera facing north
- 7. Photograph #1
- 6. Front facade, camera facing west
- 7. Photograph #2
- 6. North elevation, camera facing south
- 7. Photograph #3
- 6. Rear elevation, camera facing east
- 7. Photograph #4
- 6. Detail, side entrance, south elevation
- 7. Photograph #5
- 6. Rear wing, south elevation
- 7. Photograph #6
- 6. North elevation, northwest wing, part of original dwelling
- 7. Photograph #7

For photographs, #8-12, the information in section 1-5 is the same

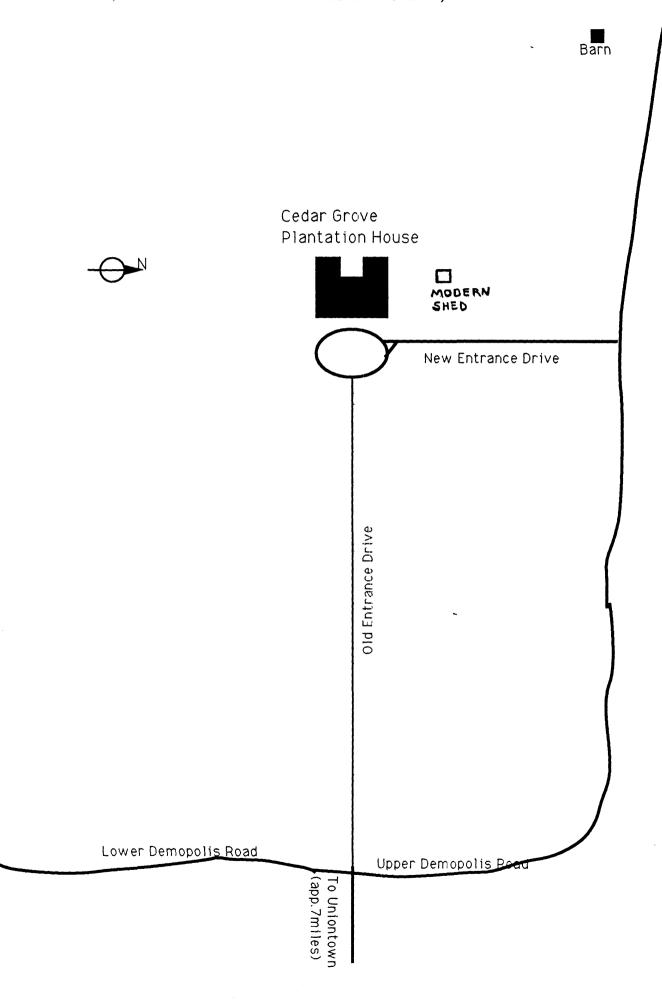
- 1. Cedar Grove
- 2. Faunsdale vicinity, Marengo County, AL
- 3. Christine Rottmeir
- 4. Negatives on file Alabama Historical Commission
- 5. Fall, 1989
- 6. Interior dining room, facing west
- 7. Photograph #8
- 6. Interior, detail of cornice molding
- 7. Photograph #9

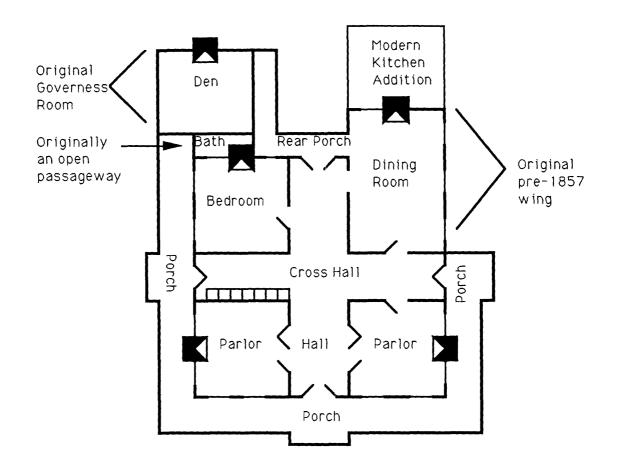
National Register of Historic Places Continuation Sheet

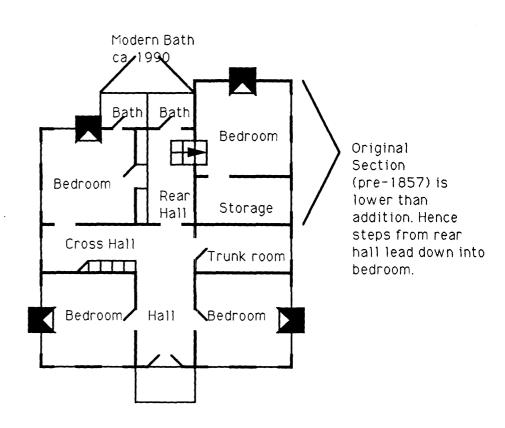
Section number Photographs 6 Page

Cedar Grove Plantation Marengo County, AL

- 6. Interior, stairwell
- 7. Photograph # 10
- 6. Interior, detail of crosshall
- 7. Photograph #11
- 6. Interior, detail of southeast room
- 7. Photograph #12
- 6. Interior, hallway facing north, detail of rear entrance and staircase
- 7. Photograph #8
- 6. Interior, hallway facing northeast, detail of staircase
- 7. Photograph #9
- 6. Interior, detail of door in right (east) room
- 7. Photograph #10
- 6. Interior, detail of upper story, left (west) room
- 7. Photograph #11







Cedar Grove Plantation Floorplan
MARENGO COUNTY, ALABAMA

