

Photo #2 Spade Ranch SH00-30 Sheridan County, Nebraska Cookhouse, east facade, site map #1 photo by David Murphy, September, 1978 7809/6:34, Nebr. State Historical Society

15-55/871

78016-34



0 S 5 7809/5r 2 1232-40 3 Photo #3 JAN 2.3 19803 1980 Spade Ranch SH00-30 Sheridan County, Nebraska Cookhouse, north facade, site map #1 photo by David Murphy, September, 1978 7809/5:27 Nebr. State Historical Society



035 2809/2 13A 140 10 70 3 1 Photo #4 Spade Ranch SH00-30 JAN 23 1980 Sheridan County, Nebraska Richards-Bixby house, south & west facades site map #17 FEB 2 8 1980 photo by Janet Jeffries Spencer, Sept. 1978 7809/7:13A, Nebr. State Historical Society.



Photo #5 Spade Ranch SH00-30 **JAN 23 1980** Sheridan County, Nebraska Richards-Bixby house, south & west facades site map #17 photo by David Murphy, Nebr. State Historical Society, September 1978 7809/6:9



-2		
		Q Gr
		25
		,
		2
		0,81
		9
		16
		916-28
		2
		12
		1632
		42
		S
		-
		1
		-
		•
	Photo #6	
	Spade Ranch SH00-30 JAN 23 1980 Sheridan County, Nebraska	
	Sheridan County, Nebraska bunk houses, east facades site map #2 (near cookhouse) FEB 28 1980	
	(near cookhouse) FEB 28 1980	
	6 photo by David Murphy, Nebr. State Historical Society, September 1978	
	7809/6:28	





1651-50

035

Photo #7 Spade Ranch SH00-30 Sheridan County, Nebraska bunk houses, north & east facades site map #2 (near cookhouse) photo by David Murphy, September 1978 7809/6:32 Nebraska State Historical Society

V



Photo #8 JAI	N 23	1980	
Spade Ranch SH00-30	-	2.0	
Sheridan County, Nebraska bunk house, south & west face	FEB	28	1980
bunk house, south & west faca	ades	site	map #2
(near chicken house)			
photo by David Murphy, Septer	mber	1978	
7809/5:10 Nebr. State Histori	ical	Socie	ety

51

12131-50

780915-10



035 9.-8/ 6086 rubl-52 N Photo #9 JAN 23 1980 Spade Ranch SH00-30 Sheridan County, Nebraska FEB 28 1980 Comstock homestead house, east facade site may Q map #20 photo by Janet Jeffries Spencer, Sept. 1978 7809/8:6 Nebr. State Historical Society.




Photo #10 Spade Ranch SH00-30 JAN 2 3 1980 Sheridan County, Nebraska FEB 2.8 1980 Comstock homestead house, looking northwest, site map #20
sice map #20
photo by Janet Jeffries Spencer, Sept. 1978 7809/8:9 Nebraska State Historical Society.

780918-9



	-5/b082
	 V
	05-1011
•	S,
μ. 	Photo #11 Spade Ranch SH00-30 JAN 23 1980 Sheridan County, Nebraska FEB 28 1000 machine shop, south & east facades, site map #8 photo by David Murphy, September 1978 7809/5:5, Nebr. State Historical Society.



-	
	Photo #12
	Spade Ranch SH00-30 JAN 2 3 1980
	Sheridan County, Nebraska
	view of barn and corrals, looking west,
1	site map #10
	photo by Janet Jeffries Spencer, Sept. 1978 7809/7:20a Nebr. State Historical Society
	1003/1:20a Nebr. State Historical Society
	FER 2 8 1000
1	

035 1207-60 780917-20A

12



						4		1
				- an-				
1- 09 -10								
121								
(1 01/1-26A			÷	Breaking p	ounty, Nebrasl en, looking no	orthwest, sit	28 1990 te map #12	
000 ·	b.		13	photo by J.	anet Jeffries Nebr. State H	Spencer, Sep	pt. 1978	-



550 515 11.123-10 00 Photo #14 JAN 23 1980 Spade Ranch SH00-30 Sheridan County, Nebraska FEB 2 8 General view of corral looking northeast photo by D. Murphy, Sept. 1978 7809/5:15 Nebr. State Historical Society.



035 7809/4-27 Tr 1681-40 Photo #15 JAN 23 1980 Spade Ranch SH00-30 Sheridan County, Nebraska View of corral looking northeast FEB 2 8 1980 photo by D. Murphy, Sept. 1978 7809/4:27 Nebr. State Historical Society








Photo #17 JAN 23 1980 Spade Ranch SH00-30 Sheridan County, Nebraska Calving shed near Comstock homestead house, looking northeast site map #9 (northeast of #20) photo by Janet Jeffries Spencer, Sept. 1978 7809/8:2, Nebr. State Historical Society.

18091


œ

پٰ

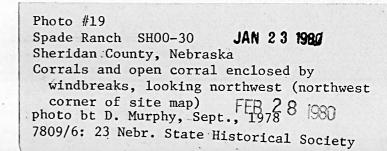
1231-45

 $\boldsymbol{\omega}$









19

520

7809/6

Ś



03 S 7809/6-a6 1631-50 5 Photo #20 Spade Ranch SH00-30 JAN 23 1980 Sheridan County, Nebraska 20 Granary, corrals & sheds, looking southwest, site map #6 photo by D. Murphy, Sept. 1978 1980 7809/6:26 Nebr. State Historical Society



Photo #21 Spade Ranch SH00-30 **JAN 23 1980** Sheridan County, Nebraska Corral & scales, looking northwest, site map #13 photo by D. Murphy, Nebr. **State Historical** Society 7809/6:17, September, 1978

SERVICE MARKED

035

780916-17


12Br


48

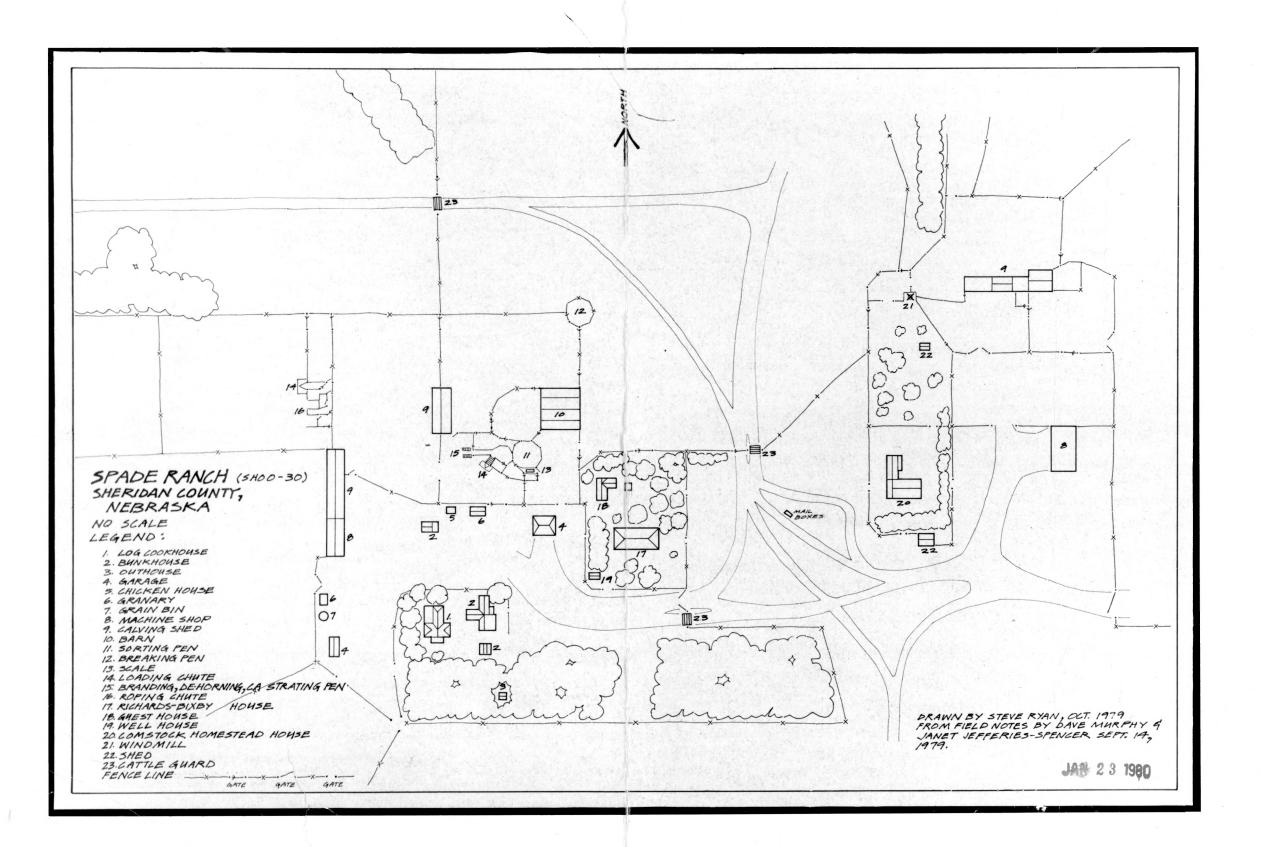
51



035 7809/7-35A 1201 6051 Photo #22 JAN 23 1980 Spade Ranch SH00-30 Sheridan County, Nebraska 22 View looking west toward Richards-Bixby house house photo by Janet Jeffries Spencer, Sept. 1978 7809/35a, Nebr. State Historical Society.







FEB 2.8 1990

