MAY 20 1991

National Register of Historic Places Registration Form

NATIONAL REGISTER

This form is for use in nominating or requesting determinations of eligibility for individual properties or districts. See instructions in Guidelines for Completing National Register Forms (National Register Bulletin 16). Complete each item by marking "x" in the appropriate box or by entering the requested information. If an item does not apply to the property being documented, enter "N/A" for "not applicable." For functions, styles, materials, and areas of significance, enter only the categories and subcategories listed in the instructions. For additional space use continuation sheets (Form 10-900a). Type all entries.

1. Name of Property						
historic name						
other names/site number	Lower Central Business	District				
2. Location						
street & number roughly bo	unded by Canal, Tchoupitoul	las, Poydras, N	A not for publication			
city, town New Orleans	O'Keefe, Common & S.	Saratoga N	A vicinity			
state Louisiana c	ode LA county Orles	ans code 07	1 zip code 70113 &			
3. Classification						
Ownership of Property	Category of Property	Number of Reso	ources within Property			
X private	building(s)	Contributing	Noncontributing			
public-local	X district	247	32 buildings			
public-State	site		sites			
public-Federal	structure		structures			
	object		objects			
		247	32 Total			
Name of related multiple property	v listing:		ributing resources previously			
N/A	, namy.					
		listed in the Nat	ional negister			
. State/Federal Agency Ce	rtification					
	eslie Tassin, LA SHPO, Dept	of Culture,	May 15, 1991 Date			
Recreation and Tourism State or Federal agency and bure						
In my opinion, the property	meets does not meet the National	Register criteria. See	continuation sheet.			
Signature of commenting or other	official	Date				
State or Federal agency and bure	au					
5. National Park Service Ce	rtification		Entered in the			
, hereby, certify that this propert	y is:	1	Mational Magista			
Mentered in the National Regist	ter.	1	/ /			
See continuation sheet.	Melan	et trus	6/2//91			
determined eligible for the Na	tional	000	/- 4/-4/			
Register. See continuation s						
determined not eligible for the	9					
National Register.						
removed from the National Re	egister.					
other, (explain:)						
	Signatur	e of the Keeper	Date of Action			

6. Function or Use						
Historic Functions (enter categories from instructions) COMMERCE/TRADE: business, specialty	Current Functions (enter categories from instructions) COMMERCE/TRADE: business, professional					
store, department store, financial	financial institution, specialty store,					
institution, professional, restaurant	department store, restaurant					
7. Description						
Architectural Classification (enter categories from instructions)	Materials (enter categories from instructions)					
	foundation	brick, concrete				
Greek Revival	walls	brick				
Italianate						
Classical Revival	roof	tar, metal, slate				
Moderne	other	cast-iron				
	279.57	anada.				

Describe present and historic physical appearance.

The boundaries of the Lower Central Business District encompass a total of 293 buildings. The district contains one certified historic district, Picayune Place, as well as a portion of the city-designated Canal Street Historic District, which has not been certified. Contributing elements within the district range in age from 1830 to 1941, and consist primarily of buildings which were erected to house commercial and office uses. The district has a non-contributing rate of only 11%, and most of the non-contributing buildings are in scale with their historic neighbors. As the name indicates, the district is only a portion of the New Orleans CBD. The rest of the CBD is visually separated by the almost completely redeveloped four lane Poydras Avenue and was listed on the Register last year as the Upper CBD.

The Lower Central Business District occupies a portion of the tract of land which was owned by Don Bertrand Gravier and Madame Marie Gravier in the late eighteenth century. The Gravier property was subdivided into streets and blocks by the Spanish Royal Surveyor Carlos Trudeau in 1788. The land between Common and Iberville Streets was to remain city property, known as the City Commons, until 1810 when the city surveyor Jacques Tanesse prepared a plan which defined the location of Common, Canal and Iberville Streets. The extraordinary width of Canal Street was due to the fact that an extension of the Carondelet Canal was to be built down the center of the street, a venture which was never undertaken.

Development of the Lower Central Business District began in the late eighteenth century, but there are no surviving buildings from that period in the district today. With the entry of Louisiana into the United States in 1812, the flow of Anglo-American immigrants from the rest of the country increased rapidly, with most of these new arrivals moving into the section of the city upriver from the French Quarter. By 1820, according to no less a figure than the architect Benjamin Latrobe, the current Central Business District was the scene of a significant amount of new construction activity, including both residential and commercial buildings. The Lower Central Business District, with its proximity to Canal Street, became the focus of the business and commercial interests of New Orleans, and the overwhelming majority of the buildings built in this section, both before and after the Civil War, were intended for one of those uses. Improvements in building technology after the Civil War led to the construction of larger and taller commercial buildings, many of which replaced smaller antebellum commercial buildings. The first half of the twentieth century saw continued commercial building activity, with the use of steel frame structural systems leading to the erection of the city's first 20+ story office buildings, erected for some of the larger banks in the city. X See continuation sheet

National Register of Historic Places Continuation Sheet

Lower	Central	Business	District,	New	Orleans,	Orleans	Parish,	LA
Section n	umber _	7 P	age					

As was the case with the Upper Central Business District, the character of the Lower Central Business District is formed by the concentration of common wall structures, all of masonry or steel frame construction. Contributing buildings in the district range in scale from two stories up to bank buildings in excess of twenty stories in height.

1830-1860 - 47%

This period of the district's development is most prominent in the area bounded by Tchoupitoulas, Common, Camp and Poydras Streets, where the majority of the antebellum buildings in the district stand. These buildings are of masonry construction, generally three or four stories in height, sharing common walls with their neighbors. The Greek Revival and Italianate styles are naturally dominant with respect to these early structures. (See Photos 8-11.) The most important of these Greek Revival style commercial buildings is the structure located at 301 Magazine Street, Photo No. 13, which was designed by the noted architect James Dakin in 1843 to serve as the offices of the New Orleans Canal and Banking Company. The entire facade of this building is clad in Quincy granite, as are the two identical but separate stores which were built for the company on Gravier Street. Immediately adjacent to the Dakin designed structure is a row of seven identical four story commercial buildings which were designed by the architect Lewis Reynolds in 1854, combining both Greek Revival and Italianate elements on their facades.

These early buildings have relatively small footprints, due to the limiting factors imposed by masonry bearing wall construction methods. As demand increased for larger structures, both their depth and height rose, as in the case of Factor's Row in the 800 block of Perdido Street, designed by Lewis Reynolds in 1858, Photo No. 20. Factors Row could be considered as the prototypical professional office building group in New Orleans, as they were erected on a speculative basis for the occupancy of brokers and traders in the cotton trade, one of the mainstays of the city's antebellum economy.

There was only minimal residential construction in this area prior to the Civil War, for even in the 1830s the Lower Central Business District had become recognized as the center of the city's commercial activity. Within the district's boundaries there is only one surviving residential building, located at 824 Canal Street, Photo No. 4. Designed by the architect James Gallier, Sr., the house was built in 1844 for Dr. William Newton Mercer. Its survival is due to the fact that in 1884 it was acquired by a private men's club, the Boston Club, and has been used by that organization ever since.

National Register of Historic Places Continuation Sheet

Lower Central Business District, New Orleans, Orleans Parish, LA

Section number ___7 Page __2__

1860 - 1900 - 12%

In spite of the rather low percentage of buildings in the Lower Central Business District built between 1860 and 1900, it would be incorrect to assume that this time period had little impact upon the district's architectural character. The continuing development of the port of New Orleans as well as the city's business sector led to the construction of several major new buildings, including the first true skyscraper in the city. The new commercial buildings of this period differ significantly from their antebellum counterparts with respect to their physical size as well as their architectural style.

The Italianate style, which had surfaced in the district just before the Civil War, continued in popularity after 1865, with an increase in exterior ornamentation. The group of commercial buildings at 624-634 Canal Street, Photo No. 7, illustrate this more florid stage in the use of the Italianate style. The Produce Exchange, Photo No. 12, designed by the architect James Freret in 1883, uses details which could be considered as Italianate in spirit, yet its overall appearance owes some debt to the architecture of the French Second Empire.

The appearance in the 1880s of more progressive styles in commercial buildings can be attributed to the arrival of the architect Thomas Sully. Sully, both by himself and in association with Albert Toledano, was responsible for many of the city's best commercial buildings. Within the Lower Central Business District, his extant works include the flamboyant New Orleans National Bank at 201 Camp Street, Photo No. 16, built in 1884, and the ten story Hennen Building, built in 1894-95 at 203 Carondelet Street, Photo No. 24. The latter structure, individually listed on the National Register, set the pattern for all future large scale office construction in the city, using a steel frame to support its weight, and occupying a large portion of a city block.

1900 - 1941 - 30%

The first forty years of the twentieth century saw significant new construction in the Lower Central Business District, both on a large and a small scale. The standard for the large office building that had been established at the end of the nineteenth century was taken to its more massive form in this period with the construction of four major high-rise towers for the city's most prominent banks, as well as other smaller scale office blocks. The Hennen Building was surpassed as the city's tallest structure in 1904 with the construction of the Hibernia Bank Building at 226 Carondelet Street, in the foreground of Photo No. 22. Designed by the nationally prominent architectural firm of D. H. Burnham & Company of Chicago, it rose to the height of thirteen floors. Its exterior is simply detailed, with the windows paired side by side to add vertical emphasis.

National Register of Historic Places Continuation Sheet

Lower Central Business District, New Orleans, Orleans Parish, LA

Section number __7 Page __3_

The 1920s were the boom years in terms of major high-rise construction in New Orleans, with virtually all of it taking place within the boundaries of the Lower Central Business District. In 1920, the Whitney National Bank built a twenty story addition to their 1909 structure, at 628 Common Street. In 1920-21, the Hibernia National Bank erected their new twenty-three story office tower at 301 Carondelet Street, designed by the New Orleans architectural firm of Favrot & Livaudais. In 1926-27, the building at 210 Baronne Street, built for the Canal Bank and Trust Company and now the home of the First National Bank of Commerce, rose to a height of nineteen floors, and was designed by Emile Weil. This building, shown in Photo No. 26, followed the lead of the Hibernia in using classical forms on its exterior. The American Bank Building, located at 200 Carondelet, in the rear of Photo No. 22, was constructed in 1928-29 from designs by Moise Goldstein. Twenty-six stories tall, it broke new ground in that it departed from the classicism of all of the other bank towers, the bank electing to have their new building in the Moderne style instead.

Two other major 1920s office blocks, the Pere Marquette Building at 150 Baronne Street, Photo No. 27, and the Masonic Temple at 333 St. Charles Avenue, Photo No. 18, built in 1925 and 1926, respectively, used vaguely Gothic elements on their exteriors.

The 1900-1941 period also saw the construction of some smaller scale buildings, most of which stand along Canal Street. Most of the buildings in the 700 block of Canal Street, illustrated in Photo No. 5, were constructed between 1905 and 1910 to house various retail establishments. The very fine classical headquarters of the Benevolent and Protective Order of the Elks at 127 Elks Place, Photo No. 1, was designed by the firm of Toledano, Wogan and Bernard and erected in 1917. Unusual in that it dates from the late 1930s and the depths of the Great Depression is the fine Moderne style drugstore building at 900 Canal Street, Photo No. 3, which was designed by the firm of Weiss, Dreyfous and Seiferth and built in 1938.

Intrusions - 11%

An intrusion (or non-contributing element) is defined as a resource less than fifty years old or an historic resource that has lost its integrity. An 11% intrusion rate is remarkably low for a major urban CBD. (Most Register districts in Louisiana have a 20-30% intrusion rate.) With but one exception the modern skyscrapers in the district are on the edge along Canal Street. They exist side by side with significant historic buildings, and to have cut them out would have created boundaries that look gerrymandered. Most of the intrusions are much more modest and in scale with their historic neighbors.

Note: Many of the modern skyscrapers visible in the photos are outside the district boundaries.

8. Statement of Significance	or and						
Certifying official has considered the s	significance o		perty in		ner propert locally	ies:	
Applicable National Register Criteria	_A _I	3 XC					
Criteria Considerations (Exceptions)	□A □E	в □с			F □G	N/A	
Areas of Significance (enter categories from instructions) architecture			Period of Si 1830	gnificance -1941		Significant Dates 1830-1941	
				Cultural Affil	liation		-
Significant Person N/A				Architect/Bu	ilder s (see t	ext)	

State significance of property, and justify criteria, criteria considerations, and areas and periods of significance noted above.

The Lower Central Business District is of statewide significance in the area of architecture because it and the recently listed Upper Central Business District are Louisiana's finest collections of historic commercial buildings. The Lower CBD achieves this distinction due to several factors, including an early building stock, the quality of its commercial Italianate architecture, its unparalleled collection of skyscrapers, and the large number of landmarks (often architect designed) from various periods. The period of significance ranges from 1830 to 1941 (the fifty year cutoff). The Lower CBD, like other New Orleans districts, should be regarded as a toute ensemble of many styles and periods as well as building types. While it is true that certain elements, as explained below, make the greatest contribution to its architectural character and quality, every fifty year old building that retains integrity should be considered contributing.

Given the incredible developmental pressure in downtown New Orleans, it is quite remarkable that almost half of the buildings in the district date from before the Civil War. The typical central business district in the state, whether it be in a large city or a small town, is almost completely twentieth century. The small percentage of earlier buildings that exist are, generally speaking, late nineteenth century watered down Italianate commercial buildings. In terms of antebellum commercial architecture, only three significant collections exist, and all are located in New Orleans. In addition to the buildings found in the Lower Central Business District, important collections can be found in the Vieux Carre National Historic Landmark district and in the Upper Central Business District listed on the Register last year. It should also be noted that a significant number of the antebellum commercial buildings in the district are in the Greek Revival style. While Louisiana is justly famous for its Greek Revival domestic architecture, it is rare to find even a single surviving commercial example, let alone an entire collection. In fact, the only places in the state with concentrations of Greek Revival commercial buildings are the Upper CBD, the Lower CBD, and the Vieux Carre.

Sanborn Insurance Maps, New Orleans, 1876, 1	885, 1895, 1909, 1940.
New Orleans Architecture: Volume 2, The American Publishing Company, 1972.	erican Sector. Gretna, Louisiana: Pelican
Recommendations for National Register District Prepared for the Historic District Orleans, by Koch & Wilson/Urban, O	Landmarks Commission, City of New
Historic District and Landmark files, CBD Hi 830 Julia Street, New Orleans, LA.	
Previous documentation on file (NPS):	See continuation sheet
preliminary determination of individual listing (36 CFR 67)	Primary location of additional data:
has been requested	State historic preservation office
previously listed in the National Register	Other State agency
previously determined eligible by the National Register	Federal agency
designated a National Historic Landmark	X Local government
recorded by Historic American Buildings	University
Survey #	Other
recorded by Historic American Engineering	Specify repository:
Record #	Historic District Landmarks Commission
X boundaries encompass certified historic	830 Julia Street
10. Geographical Data district (Picayune Place)	New Orleans, LA 70113
Zone Easting Northing	3 1 5 7 8 3 2 2 0 3 3 1 6 8 4 0 Northing 1 1 5 7 8 2 2 0 0 3 3 1 6 7 2 0
Verbal Boundary Description	
Please refer to district map.	
	See continuation sheet
Boundary Justification Boundaries were drawn to encompa- buildings as defined in section 8. In most inst by the surrounding intrusive new development. Of the district abuts the Vieux Carre (NHL). To the the Upper CBD, listed on the Register last year.	tances the exact boundary lines were determin On the north, between N. Peters and N. Rampa ne south (beyond redeveloped Poydras) is
11. Form Prepared By	(Part 8 by LA State Historic Preservation
name/title John C. Ferguson, Senior Architectural	
organization Historic District Landmarks Commission	
street & number 830 Julia Street	telephone 504 - 523-7501
city or townNew Orleans	state Louisiana zip code 70113

9. Major Bibliographical References

National Register of Historic Places Continuation Sheet

Lower Central	Busine	ss Dis	trict,	New	Orleans,	Orleans	Parish,	LA
Section number	8	age_	1					

The Lower CBD and the adjacent Vieux Carre contain Louisiana's finest Italianate commercial buildings. Very little "full-blown" commercial Italianate architecture exists outside these two districts. The typical Italianate commercial building in Louisiana is a very much watered down (and usually late) manifestation of the style, featuring perhaps segmentally arched windows and a corbelled cornice. By contrast, examples found in the Lower CBD are characterized by free-standing columns, oculus windows, brackets several feet high, round head windows, elaborate tablets, paneled friezes with double modillions, spandrel panels, etc. One even has a full pedimented pavilion. The isolated full-blown examples of the style that exist here and there in other towns in the state pale in comparison to the district's flamboyant Italianate landmarks.

The district is also significant for its unrivaled collection of skyscrapers. The skyscaper is of paramount importance, being one of very few building types one can point to as an American invention. While about half a dozen towns in Louisiana have one, two or three historic skyscrapers, the Lower CBD is the only place where one could say there was a concentration, yielding the standard urban America skyline. The district contains numerous examples, ranging from the Chicago School to the Modernistic style. The district's skyscapers also are the state's largest, both in terms of height and footprint. Two even have striking rooftop pavilions visible from across the city, a feature found nowhere else in the state.

Finally, the district derives significance from the high percentage of landmark buildings from various periods, many of which are architect designed. Many of these stellar properties are either already on the Register individually or would be eligible for such a designation. Numerous others, while district material in New Orleans, would be clearly individually eligible if they were located anywhere else in the state.

National Register of Historic Places Continuation Sheet

Upper Central Business District, New Orleans, Orleans Parish, LA

Section number ____10 ___ Page ____1__

Boundary Justification:

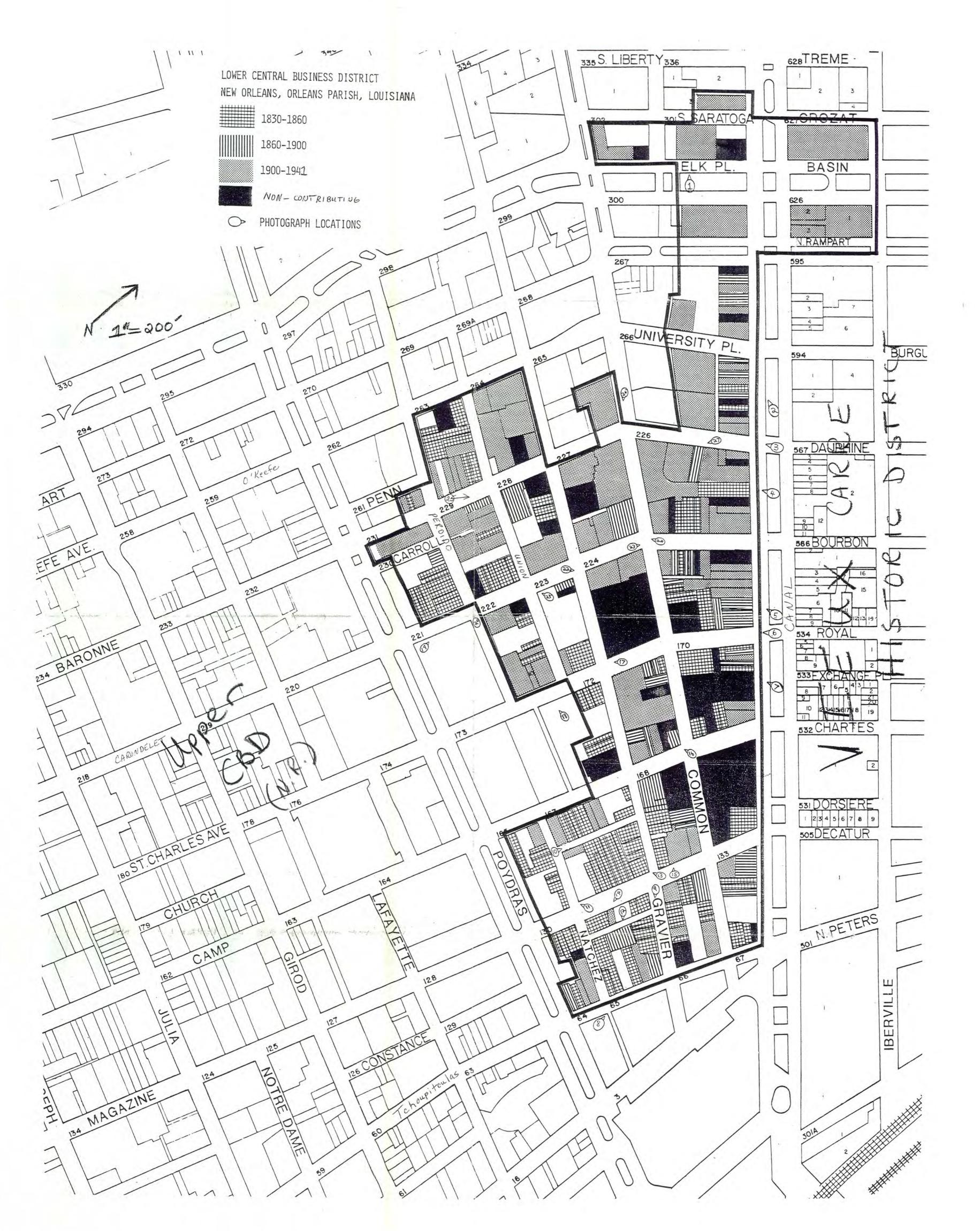
Boundaries were drawn to encompass the concentration of significant historic resources as defined in Section 8. Loss of concentrations due to intrusive new development and demolition determined the exact boundary lines for the district. The remainder of the CBD is visually separated from the nominated district by the almost completely redeveloped four lane Poydras Avenue. (This section of the CBD will be nominated separately later this year.)

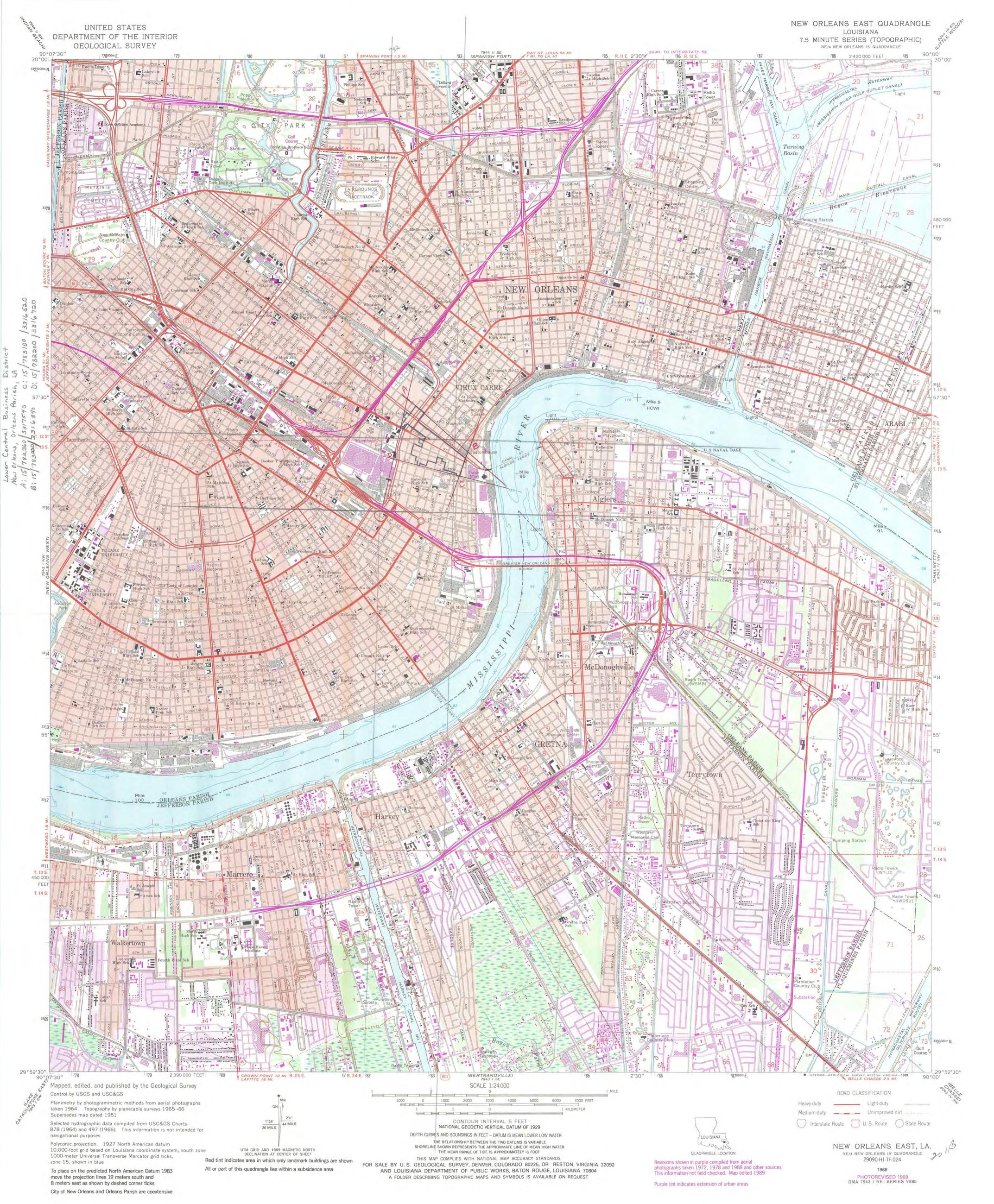
The Upper CBD boundaries encompass and exceed the boundaries of two historic districts certified by NPS in 1979 and 1980 (Lafayette Square and the Warehouse District). The boundaries of these two districts would not "stand up in court" so-to-speak by today's standards. This is chiefly true of the Warehouse District, where there are instances of buildings beyond the boundaries being of equal or greater significance than those within.


The only instance where the Upper CBD boundaries subtract from the certified historic district boundaries is at the northeastern edge of the Warehouse District (see blocks 4 and 5 on accompanying map, bounded by Convention Center Boulevard, Poydras, Fulton and Girod). At the time of certification there were historic buildings on the two blocks; however, they have since been redeveloped as parking lots. Because this redevelopment occurred after the district was certified, the two blocks are now being omitted.













. 127 Elks Place Louisiana. New Orleans, Louisiana 3. John C. Ferguson 4. May 1990 5. HDLC offices, New Orleans, LA 6. Camera facing Northwest 7. Photo 10+27



2. New Orleans, Unisiana 3. John C. Kerguson. 4. May 1990 5. HDLC Offices, 830 Julia St. 6. Camera facing West 7. Proto 2 of 27




Lower Central Business District 2. New Orleans, Louisiana 3. John C. Ferguson 5. HDLC Offices, 830 Julia Street, 4. May, 1990 6. Camera facing Southwest 7. Photo 3 of 27



824 4828 Canal Mistrict Central Business District 2. New Orleans, Louisiana 3. John C. Ferguson 4. May 1990
5. HDLC offices, 830 Julia Street
5. HDLC offices, New Orleans, LA
5. HDLC offices, New South west
6. Camera facing
7. Photo 4 of 27
7. Photo 4 of 27




1. 700 block Canal street, Lower Central Business District 2. New Orleans, Louisiana 3. John C. Kerguson 4. May, 1990
5. HDLC Offices, 830 Julia Street
New Orleans, LA
G. Camera facing Southwest
7. Proto No. 5 of 27
7. Proto No. 5 of 27




1. 100 block St. Charles Ave. Sistrict Lower Central Business District 2. New Orleans, Louisiana 3. John C. Ferguson 4. May, 1990
5. HDLC Offices, 830 Julia Street
New Orleans, A
New Orleans, CA
Camera facing Southwest 7. Photo NO 6 of 27



600 block Central Business District 2. New Orleans, Louisiana 3. John C. Ferguson 5. HDLC Offices, 830 Julia Street 4. May, 1990 6. Camera facing Southwest 1. Photo No. 7 of 27



2. New Orleans, Louisiana 3. John C. Perguson 4. May 1990 5. HOLC Offices, 820 Julia Street, Wew Orleans. LA North G. Camera facing North 7. proso No. 8 of 27



2. New Orleans, Louisiana 3. John C. Furguson 5. HDLC Offices, 820 Julia Street, New Orleans, CA New Orleans, CA Camera facing Southeast 6. Camera facing Southeast 7. Proto No. 9 of 27




Lower Central Business District 2. New Orleans, Louisiana 3. John C. Ferguson 4. May 1990 Julia Street, 5. HDLE Offices, 830 Julia Street, 4. New Orlians, LA Morth 4. Carnera facing North 7. Photo No. 10 of 27



Business District.

Business District.

2. New Orleans, Coursiana 3. John C. Ferguson 4. May 1990 5. HDLC Offices, 830 Julia Street, 1. Camera facing rivest 7. Photo No. 11 of 27



Proposed of Trade plag. Lower Comments. Business District Louisiana.

2. New Orleans, Louisiana 3. John C. Ferguson 4. May 1990 5. HOLE Offices, 830 Julia Street, New Orlians, LA Southeast 6. Camera facing Southeast 7. Photo No. 12 of 27



301 Magazine St. Lawar Com Business District ana 2. New Orleans, Louisiana 3. John C. Ferguson 4. May 1890
5. ADLE offices, 830 Julia Street,
6. How Orleans, LA South west
7. Photo No. 13 of 27



2. New Orleans, Coursiana 3, John C. Firqueson 4. May offices, 830 Julia Street, 5. HDLC offices, LASouth New or leaves, LASouth Camera facing 27 7. Photo No. 14 of 27 7. Photo No. 14 of 27



2. New Orleans, Louisiana 3. John C. Furguson 4. May 1990 5. HDLK Offices, 830 Julia Strect, New Orleans, LA New Orleans, LA Northwest 6. Camera facing Northwest 7. Proto No. 15 of 27



, 201-217 (amp>+, 10,000) Business District and 2. New Orleans, Louisia na 3. John C. Ferguson 5. HDLE Offices 820 Julia Street, New Orleans, LA South west 6. Carrera facing 27 7. Photo No. 16 st 27



2. New Orleans Louisiana 2. New Orleans Louisiana 3. John C. Perquesn 4. May 1990 5. HDLC offices, 830 Julia St., New Orleans, LA Southwest G. Camera facing 37 7. Propo No. 17 of 27



Lower Central Business District 2. New Orleans, Louisiana 2. New Orleans 3. John C. Ferguson
3. John C. Ferguson
4. May 1990
5. HDLC Offices 830 Julia Street
6. New Orleans, LA West
6. Camera facing
7. Photo No. 18 of 27



400 plack aronages, or, we Central Business District 2. New Orleans, Louissana 4. May, 1990 5. HOLE Offices, 230 Julia Street, New Orleans, LA, 1 6. Camera facing North 7. Photo No. 19 of 27




, 800 block relates st. would 2. New Orleans, Louisiana 3. John C. Kerguson 4. May 1 offices, 830 Julia Street, 5. HOLE Offices, 830 Julia Street, New Orleans, LA Northwest 6. Camera Facing Northwest 7. Photo No. 20 of 27



325-353 Carondeler St., Lower Central Business Pistrict 2. New Orleans, Louisiana 3. John C. Farqueson 4. May, 1990 5. HDLC Offices, 830 Julia Street, New Orleans, Southwest New Orleans, Southwest 6. Camera Facing Southwest 7. Photo No. 21 of 27



Central Business District. Lower 2. New Orleans, Louisiana 3. John C. Ferguson 4. May 1990 5. April Offices, 830 Julia Street, New Orleans, LA 6. Camera Facing North east 7. Photo No. 22 of 27



1. 153-119 Carondelet St. Lower Central Business District 2. New Orleans, Louisiana 3. John C. Ferguson 4. May 1990
4. May 1990
5. HDLC offices, 830 Julia Street,
New Orleans, North
6. Camera Facing 127
7. Photo No. 23 of 27




201-237 Caronaeres, Comos District 2. New Orleans, Louisiana n. John C. Herguson
4. May 1 1990 5. HDLC Offices, 830 Julia Street, 6. Camera Facing Southwest 7. Photo No. 24 of 27



1. 300 block Baronne District 2. New Orleans, Louisiana 2. New Orleans, Louisiana 4. Nay, 1990 5. HDLC Offices, 830 Julia Street, New Orleans, LA Northeast New Orleans, LA 1. Photo No. 25 of 27 7. Photo No. 25 of 27 3. John C. Farguson



Lower Central Business Distitle 2. New Orleans, Louisiana 3. John C. Ferguson 4. May 1990 Julia Street, 5. HDLC Offices, 830 Julia Street, New Orleans, LA sexust G. Camera Hacing of 27 7. Photo No. 26 of 27



1.124-150 Baronne Street, Lower Central Business District 2. New Orleans, Louisiana 3. John C. Kerguson 4. May 1990
5. Hole Offices, 830 Julia Street,
New Orleans, LA Southwest
4. Camera Facing Southwest
7. Photo No. 27 of 27

National Register of Historic Places

Note to the record

Additional Documentation: 2015

United States Department of the Interior National Park Service

National Register of Historic Places Continuation Sheet

Lower Central Business District (Bo	
Increase I) Additional Documentation	on
Name of Property	-
Orleans Parish, LA	
County and State	

The state of the s	RECEIVED 2280
 Lower Central Business District (Boundary Increase I) Additional 	al Documentation
2. State/Federal Agency Certification	DEC - 5 2014
3. As the designated authority under the National Historic Preserv hereby certify that this nomination request for determinat the documentation standards for registering properties in the National requirement Places and meets the procedural and professional requirement In my opinion, the property meets does not meet the National	tion of eligibility meets, meets ational Register of Historic ts set forth in 36 CFR Part 60.
Fam means	12-1-14
Signature of certifying official/Title: Pam Breaux, State Historic Preservati	ion Officer Date
Louisiana Department of Culture, Recreation, and Tourism	
State or Federal agency/bureau or Tribal Government	

- - Number of Resources Within Property
 - Contributing Buildings: 259
 - Non-contributing buildings: 31
 - 15 buildings previously listed on National Register (individual listings)
 - Updating period of significance for existing district changes 3 buildings from non-contributing to contributing. 3 contributing buildings now change to non-contributing due to demolition.

Part 7:

The Lower Central Business District was updated in 2006 to a period of significance from 1830-1956. This current additional documentation document further updates that period of significance to 1964. By updating the period of significance to 1964, the contributing/non-contributing status of 6 buildings total (3 from contributing to non-contributing and 3 from non-contributing to contributing). The following inventory further describes these 6 buildings in detail.

Buildings within existing boundaries that are now CONTRIBUTING:

1. 838 Canal Street - Contributing. Formerly a bank, then used as the temporary museum of anatomy according to Sanborn map 1885 (Souchon). Renovated in 2/8/1965, architects: Lowrey, Hess, Boudreaux, Farnet. Renovation plans at the New Orleans Public Library (NOPL) show the addition of a slipcover façade to the original building. During the renovation, the parapet wall and the plasterwork on the front façade were removed. In 2012, the building received a Façade grant to restore the neo-classical revival style façade. The 1965 slipcover façade was removed. The ground floor features a recessed center entry with butt glazed glass display windows. The second floor windows are currently covered with a metal sign for the current business. The third floor windows, separated from the second floor by an inset panel,

United States Department of the Interior National Park Service

National Register of Historic Places Continuation Sheet

Lower Central Business District (Boundary
Increase I) Additional Documentation
Name of Property
Orleans Parish, LA
County and State

include four sets of double casement windows that are eight lites each. Topping each set is a four lite transom. Above the windows are decorative blocks, which are then topped by a stepped parapet that steps back to create an inset panel. The 2012 rehabilitation helped this building to return to a more historic look and be a contributing member of the district.

- 2. **814 Canal Street** Contributing. Former A. Schwartz + Sons Dry goods (early 1900's), then the Trianon Theatre opened Jan 16, 1912, at this location. After years as various businesses, the building was considered non-contributing in previous district nominations due to inappropriate alterations. In 2007, like its neighbor at 838 Canal, this building received a rehabilitation façade grant to help bring back its original façade design. The ground floor is a modern design with a central recessed entry and display windows on each side. A modern designed gallery is found above the storefront. 1940-51 Sanborn maps show the building as having a gallery above the first floor. The 2nd through 4th floors feature three bays with two replacement windows topped by a transom in each bay. A decorative egg and dart molding separates the second and third floor. Four engaged Ionic columns separate the bays of the third and fourth floors. The fourth floor is topped by decorative molding, a simple band of stucco, a dentilated molding, and the cornice tops the building off with four simple piers in the same location as the lonic columns with panels set in between them. While the windows are replacements, they are set within the original openings and are a compatible design. Overall, because of the rehabilitation in 2007, following the last district update, this building is now considered contributing and retains a moderate level of historic integrity.
- 3. 353 Carondelet Building contributing. The Union Savings & Loan Building opened in 1958 (built 1957-58). During this renovation, both original street facing facades were demolished and the modernist façade and interior renovation was completed in 1958. This façade includes porcelain enamel facing with spandrel glass and travertine accents at the ground level. A mosaic tile corner post as well as two other mosaic tile posts are also found on the façade. The building was designed by local modern architect August Perez + Associates (Horace Trapagnier and Harry Baker Smith). The ground floor is composed of large plate glass windows with two entrances. The far right of the Carondelet elevation has a blue mosaic tile wall matching the columns. Above that, there are thin slit windows on the far right of the Carondelet elevation and five sets of matching slit windows on the Perdido Street elevation. Between these windows are black porcelain enamel panels separated by a thin space to show a lighter line beneath. This helps create blocks of panels that really fit into the mid-century design of the building. The building retains a high degree of integrity related to the 1957-58 renovation of the building and looks much as it did the day it opened. Because the period of significance has been extended to 1964, this building is now contributing.

Buildings within existing boundaries that are now NON-CONTRIBUTING:

4. **399 Tchoupitoulas Street -** *non-contributing*. Historic building was demolished and new construction has been built in its place.

United States Department of the Interior National Park Service

National Register of Historic Places Continuation Sheet

Lower Central Business District (Boundary
Increase I) Additional Documentation
Name of Property
Orleans Parish, LA
County and State

- 5. **453 Camp Street** *non-contributing*. Historic building was demolished and the lot is now a parking lot.
- 6. **306 Carondelet Street** non-contributing. Historic building was demolished. Building and lot of record is a part of a subdivision of land at 310 Carondelet Street that is now a modern parking garage.

Part 8:

New period of significance: 1830-1964

Statement of Significance Summary Paragraph (Provide a summary paragraph that includes level of significance, applicable criteria, justification for the period of significance, and any applicable criteria considerations.)

The Lower Central Business District is of statewide significance in the area of architecture because it and the Upper Central Business District are Louisiana's finest collections of historic commercial buildings. The Lower CBD achieves this distinction due to several factors, including an early building stock, the quality of its commercial Italianate architecture, its unparalleled collection of skyscrapers and Mid-Century Modern architecture, and the large number of landmarks (often architect designed) from various periods. The period of significance ranges from 1830 to 1964 (the fifty year cutoff). The Lower CBD, like other New Orleans districts, should be regarded as a toute ensemble of many styles and periods as well as building types. This document does not aim to change the significance of the district, but rather to supplement the previous district nomination. Additionally, this document seeks to update the period of significance for the district and explain how the accompanying Boundary Increase II document relates to the district's overall architectural significance.

Narrative Statement of Significance (Provide at least one paragraph for each area of significance.)

Significance of the Lower CBD

Given the incredible developmental pressure in downtown New Orleans, it is quite remarkable that almost half of the buildings in the district date from before the Civil War. The typical central business district in the state, whether it be in a large city or a small town, is almost completely twentieth century. The small percentage of earlier buildings that exist are, generally speaking, have nineteenth century watered down Italianate commercial buildings. In terms of antebellum commercial architecture, only three significant collections exist, and all are located in New Orleans. In addition to the buildings found in the Lower Central Business District, important collections can be found in the Vieux Carré National Historic Landmark district and in the Upper Central Business District listed on the Register last year. It should also be noted that a significant number of the antebellum commercial buildings in the district are in the Greek Revival style. While Louisiana is justly famous for its Greek Revival domestic architecture, it is rare to find even a single surviving commercial. example, let alone an entire collection. In fact, the only place in the state with concentrations of Greek Revival commercial buildings are the Upper

United States Department of the Interior National Park Service

National Register of Historic Places Continuation Sheet

Lower Central Business District (Boundary
Increase I) Additional Documentation
Name of Property
Orleans Parish, LA
County and State

CBD, the Lower CBD, and the Vieux Carré.

The Lower CBD and the adjacent Vieux Carré contain Louisiana's finest Italianate commercial buildings. Very little "full-blown" commercial Italianate architecture exists outside these two districts. The typical Italianate commercial building in Louisiana is a very much watered down (and usually late) manifestation of the style, featuring perhaps segmentally arched windows and a corbelled cornice. By contrast, examples found in the Lower CBD are characterized by free-standing columns, oculus windows, brackets several feet high, round head windows, elaborate tablets, paneled friezes with double modillions, spandrel panels, etc. One even has a full pedimented pavilion. The isolated full-blown examples of the style that exist here and there in other towns in the state pale in comparison to -the district's flamboyant Italianate landmarks.

The district is also significant for its unrivaled collection of skyscrapers. The skyscraper is of paramount importance, being one of very few building types one can point to as an American invention. While about half a dozen towns in Louisiana have one, two or three historic skyscrapers, the Lower C.BD is the only place where one could say there was a concentration, yielding the standard urban America skyline. The district contains numerous examples, ranging from the Chicago School to the Modernistic style. The district's skyscrapers also are the state's largest, both in terms of height and footprint. Two even have striking rooftop pavilions visible from across the city, a feature found nowhere else in the state.

1940s and 50s buildings:

When the Lower CBD was first designated as a National Register District in 1991, the period of significance ended in 1941 and left out the district's collection of mid-century modern architecture. In 2006, the district was updated to include buildings constructed through 1956. This nomination serves to further update the district to include more of its collection of mid-century modern buildings constructed through the 1960s.

The mid-century modern buildings of the Lower CBD represent Louisiana's only collection of cultural resources exemplifying an important American architectural phenomenon of the 1940s and 50s -- the triumph of European Modernism on the corporate/ institutional/ urban scene. Other larger downtowns in the state simply do not have as significant or concentrated architectural resources that date from this period. Generally speaking, the buildings in these other Central Business Districts either represent the pre-World War II era or the immediate recent past (1970s and later). The only comparable district is the downtown district in Shreveport, but that district is not nearly on the same scale as the Lower CBD.

Probably the overriding American urban architectural trend of the post-World War II era, through the 1950s, was the triumph of European Modernism. It was a boom that, on the whole, relaxed some of the rigors of Modernist ideology but embraced its architectural vocabulary. The European International Style, which had only a fledgling hold in this country before the war, emerged as the standard American way to be modern. Indeed, the International Style, in its various permutations, reshaped major downtowns and created a new image of the American

NPS Form 10-900-a OMB No. 1024-0018

United States Department of the Interior National Park Service

National Register of Historic Places Continuation Sheet

Lower Central Business District (Boundary	
Increase I) Additional Documentation	
Name of Property	
Orleans Parish, LA	
County and State	_

city that would have international reach.

The 1950s American building boom was fueled by post-war recovery, prosperity and the resulting need for new buildings of all kinds. And, for a variety of reasons, it came to be dominated by the abstractions of what we now term the late International Style. Some have noted the influence of Walter Gropius, who became Dean of Harvard's Graduate School of Design in 1937. His many graduates of the 1930s and 40s read like a *Who's Who* of American architectural practice from the 1950s and beyond. Similarly, Ludwig Mies Van Der Rohe became director of the architecture program of the Armour Institute in Chicago (later the Illinois Institute of Technology) in 1938 and had his own stream of dedicated graduates as well as a wide circle of professional influence. Others have noted widespread corporate patronage. Then, too, there were the efforts of the *Union Internationale des Architects*, dubbed "one of the most influential propagators of modern architecture after the Second World War."

But in a larger sense, from reviewing the history of the post-war period, one can also infer that by 1950 the old Art Deco mode was fading from fashion. The International Style was relatively new on the greater American scene, had a strong quasi-moral philosophy behind it (as Art Deco did not) and for a long time had no serious competition (at least not for large and/or tall buildings).

Aesthetes and critics of the day hailed the style's emergence. In 1958, *Look* 's architectural editor John Peter noted:

"There is now a general body of theory and practice that constitutes a Modern style which is rapidly becoming as clearly defined as the Greek style or the Gothic style. . . . In almost every type of building - office, factory, bridge, dam, school, hospital - modern architecture. works. Only in the private family dwelling, where human needs are scaled to modest and even obsolete handicraft building methods, does modern architecture lag behind. Architecture has now scraped itself clean of the encrustations of the past. It has advanced new purposes and new forms."

In the same vein, Wolf von Eckardt offered in 1961, "Even those who still prefer 'traditional' at home accept 'modern' as the appropriate architecture for the schools of their children, their places of business, and – a little more reluctantly – for their churches and temples." The triumphal emergence was complete.

In a poetical sense, to a later generation Modernist post-war buildings came to symbolize their era, a period of growing corporate wealth and power and of American ascendancy. Writing in 1992, architectural historian Alan Gowans asserted that "Modern coincided with and came in great part to express the nation's rise to imperial superpower." Be that as it may, American Modernism surely did inspire imitation in other countries. In the decade or so after the 1950s, the gleaming curtain-wall downtown office block in cities like Chicago and New York inspired tall building project developments across the world in cities ranging from London to Singapore. For

NPS Form 10-900-a OMB No. 1024-0018

United States Department of the Interior National Park Service

National Register of Historic Places Continuation Sheet

Lower Central Business District (Boundary
Increase I) Additional Documentation
Name of Property
Orleans Parish, LA
County and State

these projects, American downtowns projected to the world "the image of the modern city," as the Taschen guide to the International Style has noted so succinctly.

The New Orleans Context

The emergence of the American "modern city" in the New Orleans Central Business District was the centerpiece of a larger post-war building boom. One local commentator recounts that during these years "there was so much construction going on hailed as the "second largest construction year in the city's history." A mid-1950s source refers to "the unprecedented demand in New Orleans for first-class office space." All this was fueled by a strong and expanding post-war economy. There was the prosperity of the petro-chemical industry, as symbolized by the construction, in 1952, of the Shell (Oil Company) Building on Common Street (NR). Surpassing oil was the meteoric rise of the city's port. In 1952, *Newsweek* declared, "The Port of New Orleans, in sixteenth place after the first world war, has moved into second place among the nation's shipping centers (after New York)." The following year another article noted eighty-nine public wharves with seven million feet of covered storage and berthing for two hundred deepwater vessels. By 1956 the value of commerce through the port had risen to over \$1.6 billion. During these years population rose as well -- up by 15% between 1940 and 1950. The much-ballyhooed goal of a million residents by 1960 was never realized.

Expanded Importance – Buildings from 1957-1964

The buildings from the period 1957 to 1964 in the expanded Lower CBD make a significant contribution to the district's patrimony. They further build on the discussion above of the Lower CBD's collection of mid-century modern resources and its architectural significance within the state of Louisiana. These buildings were left out of the most recent update mainly based on their construction dates, which postdated 1956.

Mayor DeLesseps "Chep" Morrison governed the city from 1946-1959 and oversaw much of the postwar and petroleum boom in New Orleans. During this boom, he commissioned the development of a Civic Center just outside the northern border of the Lower Central Business District. The development of a Civic Center influenced the design of the New Orleans Public Library (built in 1958 and added to the district in 2006) and the renovation of 234 Loyola in its 1957 and 1961 iterations of the building (glass and metal slipcovers recently removed in 2013). The mid-century designs used for the buildings in the Civic Center area displayed the modernist influence over New Orleans and differentiated it from the historical disposition of the city. In 1959, after 107 years, City Hall relocated from Gallier Hall to the Civic Center at Duncan Plaza (located catty-corner from 234 Loyola). This modernist spirit continued into the 1960s as is seen on the buildings located within the Boundary Increase II area.

In addition to becoming a modern city, the petroleum industry brought wealth and increased the population of the New Orleans metro region. New Orleans' population peaked in 1960 at 627,525 persons and became the fifteenth largest city in the United States; suburban Jefferson Parish more than doubled from 103,873 persons in 1950 to 208,769 persons in 1960. The rise of petroleum around coastal Louisiana and off shore oil brought investment, professionals and "triggered"

NPS Form 10-900-a OMB No. 1024-0018

United States Department of the Interior National Park Service

National Register of Historic Places Continuation Sheet

Lower Central Business District (Boundary
Increase I) Additional Documentation
Name of Property
Orleans Parish, LA
County and State

construction of skyscrapers." The Boundary Increase II document includes prominent examples of oil related buildings such as the Oil and Gas building (individually listed) and the Rault Center.

The Boundary Increase II of the historic district and the Additional Documentation to update the period of significance are in keeping with the Lower CBD's social and architectural history. The Lower CBD continues to retain integrity of location, setting, materials, design, workmanship, feeling, and association. Looking at the area of the Boundary Increase II and the updating of the period of significance through 1964, it does not appear that any other updates will be needed in the foreseeable future. The majority of the non-contributing buildings in the district have construction dates in the 1980s and would thus, not be eligible for inclusion in the district for at least 20-30 years.

9. Bibliography

Campanella, Richard. *Geographies of New Orleans: Urban Fabrics before the Storm.* Lafayette, LA: Center for Louisiana Studies, 2006. Print.

"Downtown New Orleans." *DDD's 21st Facade Improvement Grant on Canal Street to Restore Historic 838 Canal, Future Home of New Era...* @. Downtown Development District, 24 Apr. 2012. Web. 18 Sept. 2014.

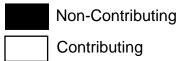
Handlin, David P. American Architecture. London: Thames and Hudson, 1985. Print.

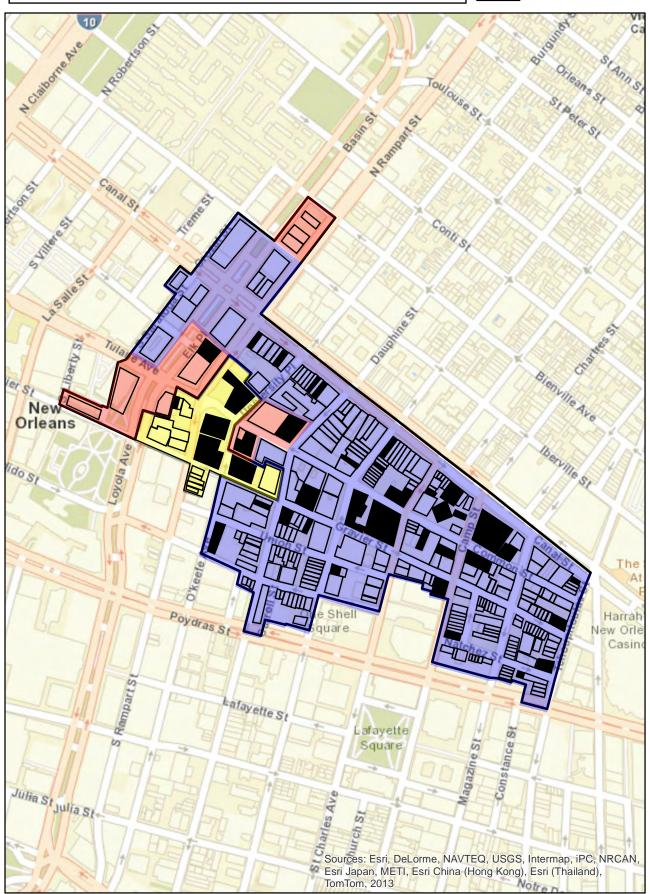
New Orleans Architecture: Volume 2, The American Sector. Gretna, Louisiana: Pelican Publishing Company, 1972

Sanborn Insurance Maps, New Orleans, 1909

Wagner, Jacob A., and Michael Frisch. *New Orleans and the Design Moment*. London, NY: Routledge, 2013. Print.

Lower Central Business District (Boundary Increase II)
Orleans Parish, LA
Boundary Map and Photo Key





N

Original 1991 District Boundaries

Boundary Increase I (2006)

Boundary

Increase II (2014)

0

UNITED STATES DEPARTMENT OF THE INTERIOR NATIONAL PARK SERVICE

NATIONAL REGISTER OF HISTORIC PLACES EVALUATION/RETURN SHEET

REQUESTED ACTION: ADDITIONAL DOCU	JMENTATION
PROPERTY Lower Central Business NAME:	District
MULTIPLE NAME:	
STATE & COUNTY: LOUISIANA, Orlean	ns
DATE RECEIVED: 12/05/14 DATE OF 16TH DAY: DATE OF WEEKLY LIST:	DATE OF PENDING LIST: DATE OF 45TH DAY: 1/20/15
REFERENCE NUMBER: 91000825	
NOMINATOR: STATE	
REASONS FOR REVIEW:	
APPEAL: N DATA PROBLEM: N LANDS OTHER: N PDIL: N PERIC REQUEST: Y SAMPLE: N SLR I	
COMMENT WAIVER: N	
ACCEPTRETURNREJEC	CT 1.20-2018 DATE
ABSTRACT/SUMMARY COMMENTS: Extends P.D. S for District Bldgs According	+ + changes shows 6
RECOM./CRITERIA ACCEPT AD	
REVIEWER THE I	DISCIPLINE
TELEPHONE	DATE
DOCUMENTATION see attached comment	s Y/M see attached SLR Y/M
If a nomination is returned to the	
nomination is no longer under cons	sideration by the NPS.

National Register of Historic Places Memo to File

Correspondence

The Correspondence consists of communications from (and possibly to) the nominating authority, notes from the staff of the National Register of Historic Places, and/or other material the National Register of Historic Places received associated with the property.

Correspondence may also include information from other sources, drafts of the nomination, letters of support or objection, memorandums, and ephemera which document the efforts to recognize the property.

UNITED STATES DEPARTMENT OF THE INTERIOR NATIONAL PARK SERVICE

NATIONAL REGISTER OF HISTORIC PLACES EVALUATION/RETURN SHEET

REQUESTED ACTION: NOMINA	TION				
PROPERTY Lower Central	Rusine	ss Distr	ict		
NAME:	busino	33 21301	100		
MULTIPLE					
NAME:					
STATE & COUNTY: LOUISIAN.	A, Orl	eans			
DATE RECEIVED: 5/20	/91	DATE	OF	PENDING LIST:	6/06/91
DATE OF 16TH DAY: 6/22	/91	DATE	OF	45TH DAY:	7/04/91
DATE OF WEEKLY LIST:					
REFERENCE NUMBER: 910008	25				
NOMINATOR: STATE					
REASONS FOR REVIEW:					
APPEAL: N DATA PROBLEM:	N LA	NDSCAPE:	N	LESS THAN 50 Y	EARS: N
OTHER: N PDIL:	N PE			PROGRAM UNAPPE	ROVED: N
REQUEST: N SAMPLE:	N SL	R DRAFT:	N	NATIONAL:	N
COMMENT WAIVER: N			1	7	
./		6	1/2	1/91	4150
RETURN	RE	JECT	10	9/9/ DATE	Hatical Register
ADOTO ACT /CHIMMADY COMMENTS	o o				

DOCUMENTATION see attached comments Y/N see attached SLR Y/N

CLASSIFICATION	
countresource type	
STATE/FEDERAL AGENCY CERTIFICATI	ON
FUNCTION	
historiccurrent	
DESCRIPTION	
architectural classification materials descriptive text	
SIGNIFICANCE	
Period Areas of Significan	ceCheck and justify below
Specific dates Bu	ilder/Architect
Statement of Significance (in on	
applicable criteriajustification of areas checkerelating significance to thecontextrelationship of integrity tojustification of exceptionother	resource
BIBLIOGRAPHY	
GEOGRAPHICAL DATA	
acreageverbal bounda UTMsboundary just	
ACCOMPANYING DOCUMENTATION/PRESE	NTATION
sketch mapsUSGS maps _	photographspresentation
OTHER COMMENTS	
Questions concerning this nomina	tion may be directed to
Signed	Date



Paul Hardy Lieutenant Governor and Commissioner



State of Louisiana

Department of Culture, Recreation and Tourism

Secretary

Leslie P. Tassin, Sr.

Assistant Secretary

OFFICE OF CULTURAL DEVELOPMENT

May 15, 1991

NATIONAL REGISTER

Henry A. Truxillo

Chief of Registration National Register of Historic Places National Park Service P. O. Box 37127 Washington, D. C. 20013-7127

Dear Sir:

Enclosed is the completed and signed nomination form for the Lower Central Business District, New Orleans, Orleans Parish, along with maps and photographs. If additional information is needed, please contact our office.

Sincerely,

Donna Fricker

Donna Fricker

National Register Coordinator

DF/bc

Enclosure



United States Department of the Interior

NATIONAL PARK SERVICE 1849 C Street, N.W. Washington, D.C. 20240



June 14, 2012

Mr. Charles Loescher Loescher Realty, LLC 3003 Jean Lafitte Chalmette, LA 70043

Property: 300 Baronne Street, New Orleans, Louisiana

Project Number: 27124

Dear Mr. Loescher:

I have concluded my review of your appeal of the decision of the National Register of Historic Places (NRHP), National Park Service (NPS), denying your request for certification of significance for the property referenced above. The appeal was made in accordance with Department of Interior regulations (36 CFR Part 67) governing certifications for the Federal income tax incentives for historic preservation as specified in the Internal Revenue Code. I want to thank you, Mr. John Gutierez, and Mr. Ken Abne for your participation in the appeal by conference call on June 7, 2012, and for providing a detailed account of the circumstances involved in your appeal.

After carefully considering the complete record of the project, including the information provided as part of your appeal, I have determined that at the time of your application for certification of significance, the building at 300 Baronne Street contributed to the Lower Central Business District, in which it is located. Accordingly, the opinion issued by the NRHP on April 17, 2012, denying certification of historic status for this building, is hereby reversed.

The Standards for Evaluating Significance Within Registered Historic Districts, incorporated in the NPS regulations at 36 CFR §67.5, define a building which contributes to the significance of a district as "one which by location, design, setting, materials, workmanship, feeling and association adds to the district's sense of time and place and historical development." Conversely, a building that lacks significance within a historic district is one that does not contribute to the special qualities and characteristics that identify the place, or is one where particular features

"have been so altered or have so deteriorated that the overall integrity of the building has been irretrievably lost."

The building at 300 Baronne Street was constructed in the 1850s at the intersection of Baronne and Gravier Streets. As built, it was a simply-massed, two-story, commercial building with brick bearing walls, cast iron interior columns supporting wooden beams and floors, a bracketed cornice, and a flat roof. The façade, which is consistent on both street façades, was storefronts on the first floor and the second floor featured tall, arched-top windows. The building has been used variously as shops, offices, a dance studio, and a bowling alley. The current windows are not historic and the historic, scored-stucco façade has been covered with a contemporary insulated finish.

After thoroughly considering the documentation, including the additional photographs you submitted as part of the appeal, I have determined that the overall historic physical integrity of the building as a 19th century commercial building is consistent with the district's defined period of significance. Overall, the building's scale and massing, materials of construction, and fenestration pattern still remain from the district's period of significance. I have also determined that, although the historic windows have been replaced and the exterior has been clad in a contemporary stucco-like finish, the overall integrity of the building has not been irretrievably lost. Consequently, I have determined that the building retains sufficient historic character to contribute to the district's sense of time and place and historical development. Accordingly, I find that 300 Baronne Street is a certified historic structure for purposes of Federal tax laws.

As Department of Interior regulations provide, my decision is the final administrative decision regarding your appeal from the April 17, 2012, denial of certification of significance. A copy of this decision will be provided to the IRS. Questions concerning specific tax consequences of this decision or interpretations of the Internal Revenue Code should be addressed to the appropriate office of the Internal Revenue Service.

Sincerely,

John A. Burns

John A. Burns, FAIA Chief Appeals Officer Cultural Resources

cc: SHPO- LA

IRS

bcc: SOL-Lurie, Rm. MS 5311 MIB

2201-Burns 2255-Goeken 2255-Auer 2255-White File 2280-Gabbert

UNITED STATES DEPARTMENT OF THE INTERIOR NATIONAL PARK SERVICE

NATIONAL REGISTER OF HISTORIC PLACES EVALUATION/RETURN SHEET

REQUESTED AC	CTION: ADDITION	ONAL DO	CUMENTA'	TION			
PROPERTY NAME:	lew Orleans Low	wer Cer	itral Bu	sine	ss District		
MULTIPLE NAME:							
STATE & COUN	NTY: LOUISIAN	A, Orle	ans				
DATE RECEIVED DATE OF WEEK	H DAY:	/06			PENDING LIST 45TH DAY:	2/18/	06
REFERENCE NU	JMBER: 910008	25					
NOMINATOR: S	STATE						
REASONS FOR	REVIEW:						
	DATA PROBLEM: PDIL: SAMPLE:	N PER	NDSCAPE: RIOD: R DRAFT:	N	LESS THAN 50 PROGRAM UNAP NATIONAL:		N N
COMMENT WAIT	JER: N						
ACCEPT	RETURN	RE	JECT		DATE		
ABSTRACT/SUM	MMARY COMMENTS		sion Accepta	d			
В	soundary Increase a	ccepted i	n 2006 - re	eferen	ce number: 0600	0110	
RECOM./CRITE	erma acce	ty			01-		
REVIEWER_U	dson 13e		DISCIP	LINE	Histor	non	
TELEPHONE			DATE_	2	-19/00		
DOCUMENTATIO	ON see attache	d comme	ents Y/N	see	attached SL	R Y/N	
If a nominat	tion is return is no longer u	ed to t	he nomi	nati tion	ng authority by the NPS.	, the	





PAM BREAUX

ASSISTANT SECRETARY

JAY DARDENNE LIEUTENANT GOVERNOR

State of Conisiana

OFFICE OF THE LIEUTENANT GOVERNOR
DEPARTMENT OF CULTURE, RECREATION & TOURISM
OFFICE OF CULTURAL DEVELOPMENT
DIVISION OF HISTORIC PRESERVATION

December 1, 2014

TO:	Mr. James Gabbert National Park Service 2280, 8 th Floor; National Register of Historic Places 1201 "I" Street, NW; Washington, DC 20005
FROM:	Jessica Richardson, National Register Coordinator Louisiana Division of Historic Preservation
RE:	Lower Central Business District (Boundary Increase I) Additional Documentation, Orleans Parish, LA
Jim,	
CBD (Boun	ed disk contains the true and correct copy of the nomination for the Lower dary Increase I) Additional Documentation to the National Register of Historic second disk contains the photographs of the property in TIF format. Should ny questions, please contact me at 225-219-4595 or jrichardson@crt.la.gov .
Thanks,	
Jessica 9	72_
Enclosures X X X	CD with PDF of the National Register of Historic Places nomination form Physical Transmission Letter Physical Signature Page, with original signature Other:
Comments:	Please ensure that this nomination receives substantive review This property has been certified under 36 CFR 67 The enclosed owner(s) objection(s) do do not constitute a majority of property owners. Other: