National Register of Historic Places Continuation Sheet

Section number	Page

SUPPLEMENTARY LISTING RECORD					
NRIS Reference Number: 90001661	Date Listed:	11/15/90			
Gull Pt. State Park, Area A Property Name	Dickinson County	IA State			
CCC Properties in Iowa State Parks MPS Multiple Name	_				
This property is listed in the National Register of Historic Places in accordance with the attached nomination documentation subject to the following exceptions, exclusions, or amendments, notwithstanding the National Park Service certification included in the nomination documentation.					
Bell Boland Signature of the Keeper	11/5/90 Date of Actio	n			

Amended Items in Nomination:

NOTE: This property is not part of a discontinuous district.

Item #3, Classification: The corrrect count of resources is 2
contributing buildings and 0 noncontributing resources.

Item #8, Significance:

The period of significance is 1934--1942. Architecture is one of the areasa of significance.

References to this district are found in Section 7, pp. 1-2, 4-6, and 9; Section 8, pp. 2, 4, 8, 10, 11, and 12; and Section 10, pp. 1-5.

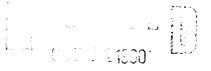
DISTRIBUTION:

National Register property file Nominating Authority (without nomination attachment)

16601

United States Department of the Interior National Park Service

National Register of Historic Places Registration Form



NATIONAL REGISTER

This form is for use in nominating or requesting determinations of eligibility for individual properties or districts. See instructions in *Guidelines* for Completing National Register Forms (National Register Bulletin 16). Complete each item by marking "x" in the appropriate box or by entering the requested information. If an item does not apply to the property being documented, enter "N/A" for "not applicable." For functions, styles, materials, and areas of significance, enter only the categories and subcategories listed in the instructions. For additional space use continuation sheets (Form 10-900a). Type sill entries.

orm to observe type on ormitee.			
Name of Property			
storic name Gull Point	State Park: Area A		
ner names/site number			
Location			
eet & number Route 2, S	TH_86		not for publication N/A
y, town Milford			violnity
ate Iowa coo	• IA county Dicken	son code 059	zip code 51351
Classification			
vnership of Property	Category of Property	Number of Resource	es within Property
private	building(s)		loncontributing
public-local	x district	4	1 buildings
public-State	site	0	0 sites
public-Federal	structure	_1	1 structures
	object	0	Oobjects
		5	2Total
ime of related multiple property i	leting:	Number of contribut	ing resources previously
CC Properties in Iowa S	State Parks: 1933-42	listed in the Nationa	•
State/Federal Agency Cert			
	er the National Historic Preservation		· · · · · · · · · · · · · · · · · · ·
Signature of certifying official			Date /
State Historical Socie	etv of lowa		
State or Federal agency and bureau	•		
In my opinion, the property I	neets does not meet the National	Register criteria. See con	inuation sheet.
Signature of commenting or other o	ficial		Date
State or Federal agency and bureau			
National Park Service Cert			
nereby, certify that this property	€:		
entered in the National Registe	. 2110,		././.
See continuation sheet.	Beth Bolan	d	11/15/90
determined eligible for the Nation	onal		7
Register. See continuation she		÷ r	
determined not eligible for the			
National Register.			
Hariottal Habiatal			_
removed from the National Reg	lster.		
other, (explain:)			
Journal (avbigur)			
	Signature	of the Keeper	Date of Action
	Signature	1100po.	

Current Functions (enter categories from instructions) LANDSCAPE/park		
Materials (er	nter categories from instructions)	
foundation	CONCRETE	
walls	Limestone	
	Sandstone	
roof	ASPHALT	
other	Log	

	Materials (en	

Describe present and historic physical appearance.

8. Statement of Significance			
Certifying official has considered the		perty in relation to other properties: Statewide X locally	
Applicable National Register Criteria	XA B XC	o	
Criteria Considerations (Exceptions)	_A _B _c	□D □E □F □G	
Areas of Significance (enter categories LANDSCAPE ARCHITECTURE POLITICS/GOVERNMENT SOCIAL HISTORY CONSERVATION RECREATION	s from instructions)	Period of Significance 1933-35 Cultural Affiliation N/A	Significant Dates 1933
Significant Person N/A		Architect/Builder Central Design Offi	ice, Ames

State significance of property, and justify criteria, criteria considerations, and areas and periods of significance noted above.

	•
	X See continuation sheet
Previous documentation on file (NPS):	see pp. 9-1 to 9-4
preliminary determination of individual listing (36 CFR 67)	Primary location of additional data:
has been requested	X State historic preservation office
previously listed in the National Register	Cther State agency
previously determined eligible by the National Register	E Federal agency
designated a National Historic Landmark	Local government
recorded by Historic American Buildings Survey #	University Other
recorded by Historic American Engineering	Specify repository:
Record #	National Archives
	State Historical Society of Iowa
10. Geographical Data	
Acreage of property 3.87 acres	
UTM References	
Zone Easting Northing	Zone Easting Northing
	D
	X See continuation sheet
Verbal Boundary Description	
see pp. 10-1 to 10-2	See continuation sheet
Boundary tuetification	
Boundary Justification	
see pp. 10-1 to 10-2	See continuation sheet
14 Form Dropped By	
11. Form Prepared By name/title Joyce McKay, Cultural Resources Cons	sultant
nameAltie <u>Joyce McKay, Cultural Resources Cons</u> organization <u>private consultant</u>	dete June 1, 1990
street & number P.O. Box 258	telephone 608-424-63]5
city or townBelleville	etate Wisconsin zlp code 53508
U.S.QPO:1988-0-223-918	

9. Major Bibliographical References

National Register of Historic Places Continuation Sheet

Sec	Section number 7 Page 1					
****	2. Addresses		0114-235-1110			
1	State Park Gull Point State Park Route 2, STH 86	County	County Code			
	Milford, Iowa 51351 (in Wahpeton)	Dickenson	Ø59			
	Wanata State Park CTH M27 and STH10 Peterson, Iowa 51047 (in vicinity of Peterson)	Clay	Ø 4 1			
	Tappers Bay State Park Route M32 Lake Park, Iowa 51347 (in vicinity of Lake Park)	Dickenson	Ø 59			
	Pikes Peak State Park STH 9 and STH 71 Spirit Lake, Iowa 51360 (in vicinity of Spirit Lake)	Dickenson	Ø59			
	Pillsbury Point State Park STH 71 Arnolds Park, Iowa 51331 (in Arnolds Park)	Dickenson	Ø59			

National Register of Historic Places Continuation Sheet

Section number 7 Page 2

Table 1 Contributing/Noncontributing Propeties in the Northern Iowa Lakes State Parks					
No. Common Name	Property Subtype	Contributing/ Noncontributing	Category		
G	ıll Point State Park	: 3.87 Acres			
Area A: Bathing Area	: 2.46 Acres				
GUL5 lodge	refectories & con- cessions	- contributing	l building		
GUL6 boathouse	boathouses	contributing	1 building		
Area B: Custodial Gr	oup: 1.41 Acres				
GUL2 residence	<pre>custodian's & staff residence</pre>	contributing	l building		
GULl service buil- ding	equipment & main- tenance building	contributing	l building		
 storage shed 	post-CCC building	noncontributing			
<pre>- fence GUL4 portals</pre>	<pre>post-CCC structure entranceway & che- cking stations</pre>		l structure l structure		
P	ikes Peak State Par	k: .37 Acres			
GUL18 picnic shelter	-	contributing	l building		
GUL19 stone steps	shelters trail steps & trails	contributing	1 structure		
Trappers's Bay State Park: .18 Acres					
GUL22 picnic shelter	picnic & kitchen shelter	contributing	l building		
Wanata State Park: .19 Acres					
GUL24 picnic shelter	picnic & kitchen	contributing	l building		

shelter

National Register of Historic Places Continuation Sheet

Section nu	umber <u>7</u> Pa	ige3		
				CFN-259-1116
	Pills	sbury Point State Park: 1.83 Acres		
GUL21	overlook	trailside seats, contributing shelters & overlooks	1	structure
- Total	metal bench	<pre>post-CCC structure noncontributing]</pre>		structure structures

National Register of Historic Places Continuation Sheet

Saction	number	7	Page	4
Section	number		Page	

CFN-259-1116

7. Description

Materials:

Roof: Shingles

Statement of Description

The Northern Iowa Lakes State Park Districts focus buildings and structures erected in five state parks including Gull Point State Park, Milford, Wanata State Park, Peterson, Trappers Bay State Park, Lake Park, Pikes Point State Park, Spirit Lake, and Pillsbury Point State Park, Arnolds Park. These parks were all constructed by CCC company 778 encamped first at Spencer and then at Milford. They occur in the Iowa Great Lakes area in the north central park of the state. All are small parks ranging between 6.48 and 181. 43 acres in 1942 and located adjacent to or in and closely associated with municipalities. Like municipal parks, they tended to serve a limited number of recreational functions, a combination of picnicking and hiking and less frequently camping. Gull point also offered bathing and boating. Four of the parks lay directly adjacent to the lakes. The larger three are wooded parks while the other three are composed of lawns. Terrain ranges from relatively flat lake-side lands to rolling hills with ravines. Thus, the parks share similar developmental backgrounds and periods of construction locations, and functions.

Because the focus in this discontinuous district is primarily the built environment as examples of resource subtypes, properties tend to lie in areas denoting single buildings and structures except for Gull Point. With this emphasis, landscaping is less central to the district than other parks developed by the CCC with the exception of Pillsbury Point. The ten contributing resources include the portal, service building, custodian's residence, lodge or refectory, boathouse, picnic shelter, and overlook. With such a focus, boundary lines are drawn tightly around each area in the district.

The contributing buildings and structures follow the guidelines of the mature rustic style as it developed during the CCC period in general shaping, floor plan, materials, decorative elements, functions, property subtypes, and setting. CCC Company 778 arrived at Spencer to work at scattered parks across north central Iowa on June 1, 1933. It moved to camp SP9 at Milford on October 23, 1933 and remained through the fifth period which ended September 30,

National Register of Historic Places Continuation Sheet

Section number7 Page	5
----------------------	---

CFN-259-1116

1935 (Alleger and Alleger ca. 1935: 41-42; U.S. NPS, Project Supervisor 1933-47 [3/35, box 76]). These resources belong to the property type CCC Resources in Iowa Parks which are presented in section F. Resources are described by park.

Gull Point State Park lies on the west shore of Lake Okoboji in Wahpeton. A wooded park of gently rolling terrain, it contained 77.80 acres in 1942 (Iowa State Conservation Commission 1935-42 [1942: 127-28]). Located along the lake, area A contains the lodge (GUL5) (refectories and concessions, IIB) and boathouse (boathouse, IIF). At the west entrance, area B includes the custodian's residence (GUL2) (custodian and staff residence, IE), service building (equipment and maintenance building, IF), and west entrance portals (entranceway and checking stations, IA). These groups of buildings and structures are surrounded by lawns and in area A lie adjacent to the lake.

The lodge (GUL5) in area A overlooks Lake Okoboji from the rear of the building with its entrance to the west facing a circular park drive. It is an irregularly shaped, low, rambling, massive random rubble sandstone building standing on a concrete foundation. stretches 150 feet in length and measures 80 feet at its greatest The main section containing the dining and meeting room is ell-shaped. The rectangular wing to the north contains the kitchen. Separated from the main room by the long entry hall with the main entrance at the west end, the south wing is angled to the west and includes four smaller rooms, the men's and women's restrooms, a coat room, and a lounge or women's powder room. Basements for storage and the furnace occur below the kitchen and the south end of the building. Asphalt shingles cover the intersecting gable roof which is supported by timber framing. irregularly spaced windows include eight hopper windows in the restrooms and 51 casement windows in the remainder of the building. Double and triple windows and bands of windows add to the building's horizontal thrust. Wood lintels occur above most of the An exterior chimney dominates the center of its front while the other chimney is placed between the kitchen and main room. Additionally, a three-sided bay covered by a pyramid roof in the main room overlooks the lake. A relatively ornate CCC building, the bay displays exposed timber purlins, log buttressing, and floor length windows outlined by several half-logs on each side. Exposed rafters and purlins appear under the broad overhang. Segmental window and door lintels accent important openings. roof extends over two porches along the rear of the lodge and is supported by vertical timbers with bracing. The porches are

National Register of Historic Places Continuation Sheet

Section number	7	Page	6
----------------	---	------	---

CFN-259-1116

partially closed with stone walls on their east side. Rough, knotty pine paneling covers the interior walls. The timber roof supports are visible under the roof. Wrought iron light fixtures and furniture fashioned by the CCC remain. Alterations include the asphalt roof and some interior remodeling in the restrooms.

The boathouse (GUL6) is located adjacent to the lodge on its north side just south of a park boundary. Despite its tower, the boathouse has a low, massive appearance created by the use of large split sandstone boulders in fabrication and its general portions. The rectangular building with hexagonal, tower on its northeast corner stands on a concrete footing. Each side of the tower measures 9 feet and the main portion of the building is 28.5 by 25 Asphalt shingles cover the gable and six-sided roofs. Twelve light casement and six light awning windows pierce the A wood paneling with a herring-bone motif remains between the glassed doors and 12 light casement windows on the east While the first floor of the tower is enclosed, the second is open above the waist-high wall. Wood stairs ascend to the second floor of the tower along the north wall. Peeled timbers partially exposed at their ends under a broad overhang support the main roof. A timber framework with timber bracing placed on stone extensions from the upper wall of the tower hold its roof. function of the boathouse altered to the lake patrol headquarters in 1987, the interior was remodeled. Alterations in the building in addition to asphalt shingling and the interior remodeling include the replacement of the side-hinged, wood doors with a set of glassed entry doors and a double casement window. The window panes have been replaced, and the window on the south end has also been shortened the addition of stonework.

In area B, four entrance portals (GUL4) mark the west entrance to the park at the intersection of the park road with STH 86. At the mouth of the entrance, the road splits to form a grassy triangle with the main road. One set of portals flanks either side of the park road at both ends of the triangle. All four are composed of split sandstone boulders. The set to the east at the base of the triangle consist of a main rectangular pillar which descends and curves to the east. The portals at the apex of the triangle are composed of a squarish pillar with a shorter buttress projecting at right angles to the pillar. Overall, the west portals measures 11 by 4 feet each while the east pillar are 11 by 8 feet each. The 12 foot high by 14 foot long log gates are no longer present and were being rebuilt during the summer of 1989.

National Register of Historic Places Continuation Sheet

Section number	7	Page	
			OCN DEC

The custodian's residence (GUL2) stands northeast of the entrance portals and northwest of the service building (GUL1). recent service buildings lie beyond the district boundaries to the east of the dwelling. Facing west, the one story, 47.5 by 36.5 foot dwelling is approximately ell-shaped. Standing over a basement with a poured concrete foundation, the residence is composed of random rubble and covered with an intersecting gable roof shingled with asphalt. Primarily double hung windows with 4/4 lights are placed singly and in groups of two and three thus adding to the horizontal extent of the dwelling. The two front windows which flank the end chimney are finished with segmental arches. Purlins and rafters are exposed. The front entrance opens out onto a small stone patio. An entry porch with stone side walls occurs on the south side of the house. Remodeling of the interior includes the covering the pine panelling with more recent paneling and the removal of some interior partitions.

The service building (GUL1) is located south of the custodian's dwelling. A recent, small frame shed and chain link fence stand adjacent to the rear or west side and the north side of the building. Standing on a poured concrete footing, the single story, rectangular, random rubble building measures 22 by 34 feet. Asphalt shingle covers roof supported by timbers exposed both on the exterior and interior. Two double hung windows with 1/1 lights and three casement windows with 4 lights pierce the wall. segmental arch extends over the double window on the south side. Two wood overhead garage doors close the front facade at the north The broad overhang of the eaves and verge partially protect exposed purlins and rafters. The interior is divided into a two stall garage on the north end and an office at the south end, and it remains unfinished. The exterior remains intact except for the replacement of the shingle roof and the side-hinged garage doors, and the covering of one rear window from the interior. The north office partition has been added to the interior.

Pikes Point State Park lies just south of Spirit Lake on a point of land projecting into West Okoboji Lake. The picnic shelter (GUL18) is built at the base of the slope down to the lake. The rear or west wall and stepped end walls are composed of random rubble stone. The gathered stone is at least partly limestone. Four rounded timber posts with bracing hold the timber roof supports and shed roof which is covered with asphalt shingle. Log bracing occurs along the rear or west wall. Purlins and rafters are exposed. On the interior are a fireplace with a segmental opening and two stone benches flanking it. A seven foot overhang braced

National Register of Historic Places Continuation Sheet

Section number7	Page ⁸	•	
		C	CEN-259-1116

with timber extends from the rear of the shelter over a stone patio. An exterior fireplace occurs in the center of this wall. It is flanked by two stone benches which run the length of the The patio extends from the shelter into the hillside ending in a curved stone bench. Both the seat and back of the At the southwest bench are composed of faced, random rubble. corner is inscribed "ECW/SP9/1934." A set of 29 stone steps (GUL19) ascend 25 feet up the hillside just south of the shelter. The four foot wide, cemented random rubble forms fairly regular steps generally placed in picnic areas. Several railroad ties have been added to the south side of the steps. The few modifications at Pikes Point include the replacement of wood with asphalt shingles on the roof, the addition of the poured concrete over the stone floor, and the placement of ties adjacent to the steps.

Trapper's Bay State Park is located along the north shore of Silver Lake adjacent to Lake Park. The picnic shelter lies on a small point of land along the lake. Random rubble stone composes the rear and two end walls. Rounded timber posts with bracing support the timber roof framing along the front. Wood shingling covers the roof and weatherboard closes the gable ends. Exposed purlins extend out under the overhang of the roof. Openings covered by wood shutters pierce the end and rear. The large stone chimney stands in the center of the rear wall. The fireplace has a segmental opening placed under several timbers carrying a mantle of dimension lumber. Modifications include the addition of a concrete floor and probably the replacement of the mantle.

Wanata State Park lies on the extreme south edge of the lakes district just south of Peterson along the bottomlands of the Little Sioux River. The shelter sits along the slope of a hill facing the river. Random rubble stone, primarily limestone, composes the rear and end walls and the lower portion of the front wall. Four stone pillars placed along the front wall support the front of the gable roof which is covered with asphalt shingle. Four vertical timbers with bracing support the overhang of the front eaves and rest on stone buttresses placed just in front of the pillars. A door and window opening with squared timber lintels pierce each end wall. The broad overhang protects exposed rafters and purlins. random ruble retaining walls flank each side of the shelter. chimney is placed on the center of the rear wall. The interior fireplace has a segmental opening. The floor is composed of cemented stone. A small stone basement occurs under the shelter in the northwest corner. Modifications are limited to the replacement of wood with asphalt shingles.

National Register of Historic Places Continuation Sheet

Section number7	Page9	
-----------------	-------	--

Pillsbury Point Park is located within the city limits of Arnolds Park on West Okoboji Lake. The narrow park extends along a point of land adjacent to private summer houses. Five stone benches and two steps landscape the end of the point which is primarily planted in cut grasses. A three-sided bench occurs along the shore at the base of the point. Possessing a back and seat of random rubble, it forms a U along the slope and has a center section of 13 feet and Two steps flanked on either side by two two wings of 10 feet. benches are placed on the top of the bank well above the first Both the base and back of the benches are composed of random rubble set in concrete. The four benches above measure between 10 and 11 feet long by 6.3 to 8.3 feet high. The 5 by 13 foot long steps are built of random rubble set in concrete. steps rise at a regular height and lack side walls. into this area include one post-CCC metal park bench adjacent to the steps.

individual or several properties rather than Focusing upon landscapes, the district contains few modern intrusions. Mainly deterioration in part perhaps caused by the original construction techniques and modifications demanded for modern use of the park have caused alteration within the district. Intrusions include a shed and fence adjacent to the service building (GUL1) at Gull Point and the metal bench at Pillsbury Point. Modifications include the replacement of wood with asphalt shingles on roofs and the covering or replacement of stone floor in shelter with concrete except at Wanata State Park. The lodge at Gull Point (GUL5) has undergone limited interior remodeling in the restrooms. Removal of garage doors and replacement of windows and extensive interior remodeling have occurred at the Gull Point boathouse (GUL6). wood entrance gates at Gull Point's portal (GUL4) are missing. residence (GUL2) has undergone interior remodeling, adjacent service building has received new garage doors and a new partition.

Some deterioration has occurred in many of these resources. However, CCC properties must be viewed as semi-permanent park resources built by essentially unskilled labor under the supervision of trained architects, landscape architects, and craftsmen, primarily locally experienced men. They are also often open to the effects of weathering which promotes deterioration. And, the resources were erected to serve a public with needs differing from current park patrons. Modification derive from these sources. Because the district emphasizes major building elements rather than landscaping, minor intrusions into the setting

National Register of Historic Places Continuation Sheet

Section number	·7	Page	
		_	CFN-259-1116

become less important. In general, the integrity of exterior elements is relatively high. However, the need to modify function to retain properties has caused interior changes. A reasonable integrity of workmanship and exterior design and integrity of location maintains association of the resources with their CCC origins.

National Register of Historic Places Continuation Sheet

Section	number	8	Page	11
---------	--------	---	------	----

CFN-259-1116

8. Statement of Significance

The CCC resources within the five parks of the Northern Iowa Lakes State Park Districtsgain historical significance under criterion A in association with the context Civilian Conservation Corps Properties in Iowa State Parks: 1933-1942 and the property type: CCC Properties in Iowa Parks. The district represents the theme through the areas of CONSERVATION, RECREATION, SOCIAL HISTORY, and POLITICS/GOVERNMENT. The CCC was a national level government program carried out through the state within its parks. It sought to provide recreational opportunities for local communities and conserve the parks' landscapes by utilizing unemployed youths in make-work projects, a move toward social welfare at the national Additionally, the resources in the Northern Iowa Lakes State Park District acquire significance under criterion C in the area of ARCHITECTURE as an example of rustic architecture. buildings, structures, and objects reflect the effort of this landscape movement to blend park amenities into the natural landscape in their material, design, workmanship, and immediate setting and reflect common types developed by the National Park Service for park construction. Thus, the conservation naturalistic perspective of the CCC relates well architecture which it erected in parks such as these. Because the park amenities within this district were constructed for the enjoyment of local communities as well as their tourists and with the exception of the lodge at Gull Point (GUL5) do not contain single examples of exceptionally well preserved, scarce cultural resources or outstanding examples of Iowa state park rustic architecture, the resources of the district gain significance at The period of significance extends from the the local level. commencement of CCC work in the park in 1933 to its close in 1935 (Alleger and Alleger ca. 1935: 41-42; U.S. NPS, Project Supervisor 1933-37 [3/35, box 76]).

Background

CCC Company 778 established a camp in the Northern Iowa Lakes area at Spencer in June 1, 1933. Beginning as a Forest Service camp, the company worked on both park and private soil conservation projects within a 50 mile radius of Spencer. During the second period, they worked at Mini Wakan, Pillsbury Point, Rush Lake, Medium Lake, Silver Lake at or near Trapper's Bay, and Lost Island Lake principally on soil erosion or landscaping projects. They moved to the Milford camp SP9 on October 23, 1933. At this time,

National Register of Historic Places Continuation Sheet

Section number _	8	Page _	2	
Section number —		rage_		

CFN-259-1116

they transferred to the National Park Service. The camp continued to work on multiple projects at widely scattered locations including such parks as Cheever's Lake, Dewey Lake, Fort Defiance, Four Mile Lake, Gull Point, Lost Island, Mini Wakan, Okamanpedan, Orleans Hatchery, Petersen Preserve or Wakan, Pikes Point, Pillsbury Point, Silver Lake, and Rush Lake. Company 778 remained at Milford through period 5 ending their stay on September 30, 1935 (Iowa Department of Agriculture 1935-36 [1935: 30, 206]; U.S. NPS, District Office 1933-37 [11/27/33, 12/2/33, 1/2/34, 3/17/34, 9/30/35, box 2]); Alleger and Alleger ca. 1935: 41-42).

A map of northern Iowa identifies it as the Iowa Lakes region and associates it with the Lake Okoboji CCC camp Company 778 (Iowa State Conservation Commission 1933-42b [map, n.d.]). State Conservation Board accepted a donation of \$5000 from local citizens to acquire a tract of land at Gull Point on October 13 to 14, 1933. Counties in the area subscribed \$500 to \$1500 toward the land, and private donations were also accepted. The board pledged \$6000 and purchased the property from numerous owners primarily in During at least the fourth period, local citizens assisted with some of the CCC building projects in Gull Point and the other lake district parks. These parks also attracted numerous visitors during this period (U.S. NPS, Project Supervisor 1933-47 [3/35, box Iowa State Conservation Commission 1917-73 [minutes, 10/13-14/1933; THE NEWS 1933 [10/21, Estherville]; SIOUX CITY JOURNAL 1935 [9/8]). By 1936, the custodian at Gull Point had taken Mini Wakan, Pillsbury Pint, Pike's Point, and Tapper's Bay state parks under his charge (REPORTER 1936 [6/25, Spencer]).

The CCC work at Gull Point was concentrated primarily in 1934 and The lodge (GUL5) was begun by July, 1934 and finished and ready for use in April, 1935. The scope of the project delayed its completion (SIOUX CITY JOURNAL 1935 [9/8]; U.S. NPS, Project Supervisor 12/34-5/35, box 76]; District Office 1933-37 [7/3/34, 12/16/34, 5/28/35, box 22]). Simultaneously, crews were working on the boathouse (GUL6) beginning September 24, 1934. The boathouse was completed by February, 1935. It provided space for 30 boats and the custodian's office (Iowa State Conservation Commission 1917-73 [letter, 12/12/34]; BEACON 1935 [4/8, Spirit Lake]; NPS, Project Supervisor 1933-47 [10/34-2/35, box 76]). concrete footings of the residence (GUL2) were in place by September, 1934. The CCC workmen completed the building which included two bedrooms, a bath, living and dining room, kitchen, and furnace in the basement by May, 1935 (U.S. NPS, Project Supervisor 1933-47 [12/34-5/35]; Iowa State Conservation Commission 1917-73

National Register of Historic Places Continuation Sheet

Section number	8	Page	3
----------------	---	------	---

CFN-259-1116

[letter 12/12/34]; BEACON 1935 [4/16]). They had begun to collect local stone for the footings of the service building (GUL1) by October, 1934 and completed the building in March, 1935 (U.S. NPS, Project Supervisor 1933-47 [10/34-3/35, box 76]). The construction of the west entrance (GUL4) gates was delayed because of lack of building stone. Although begun and 25% complete by February, 1935, their completion date is unclear (U.S. NPS, Project Supervisor 1933-47 [2/35-3/35]).

The state dedicated Pikes Point State Park in 1931. The CCC constructed the shelter (GUL18) and completed the adjacent steps, trails, plantings, and the footings for the pre-existing latrine by March 17, 1934 (Iowa State Conservation Commission 1933-42a [plans, 1/34]; Alleger and Alleger ca. 1935: 43; U.S. NPS, District Office 1933-37 [3/17/34, box 2]; Project Supervisor 1933-47 [3/34, box 76]; sign on shelter dated 1934). The state acquired 1.59 acres for Trapper's Bay or Silver Lake State Park in 1933. Company 778 began park development constructing roads and a vehicle bridge and riprapping the shoreline in 1933. It completed the shelter and latrines begun in 1933 by March, 1934 (U.S. NPS, Project Supervisor 1933-47 [2/28/34, 3/31/34, box 76; Alleger and Alleger ca. 1935: Iowa State Conservation Commission 1917-73). Spaulding of Petersen led the movement to purchase the land for Wanata or Petersen State Park which was dedicated in 1934. A. Ray drew the undated plans for the park shelter. substantially match the current building except for the presence of the basement. V.W. Flickinger designed the master plan in January, 1934. 778, the date Although erected by company construction remains unspecified but probably occurred in 1934 along with the development work in the other small parks (Iowa State Conservation Commission 1935-42 [1942: 127-28]; 1917-73; Iowa State Conservation Commission 1933-42a [map by Ray, n.d.; master plan, 1934]). The State of Iowa purchased the site of Pillsbury Park through quitclaim deed in 1928. During period 2 from October, 1933 to March, 1934, the CCC constructed the walks along the lake, stone steps, and the benches. The work was in progress in March, 1933. Master plans dated February and December, 1934 illustrate the five benches and two sets of steps. The state erected another set of steps to the lake in 1941 (Iowa State Conservation Commission 1917-1973; Alleger and Alleger ca. 1935: 43; U.S. NPS, Project Supervisor 1933-47 [2/34, 3/34, 12/34, box 76]; District Office 1933-37 [3/17/34, box 2]; Iowa State Conservation Commission 1933-4b [master plan, 2/34]).

Visitation in the parks varied according to their size and

National Register of Historic Places Continuation Sheet

Section number8 P	² age ⁴
-------------------	-------------------------------

CFN-259-1116

accessibility. Just opened that season, Gull Point officially received 200 visitors in 1934-1935 but in 1935-1936 recorded 54,150 and by 1941-1942 approximately 58,367. However, Wanata, twice the size of Gull Point and also purchased in 1934, received 9970 visitors in 1934-1935 and 11,905 in the next season. It remained relatively isolated to non-local visitors as did Trapper's Bay, a 57.50 acres park located away from the center of the lakes district. It recorded 2500 in 1934-1935 after its founding in 1933 and 3500 in 1935-1936. Visitors rose to 7500 by 1941-1942. Both small parks founded in the 1920s, Pillsbury Point and Pikes Peak received a modest number although near Spirit Lake. 1934-1935 and 1941-1942, Visitors rose from 500 and 10,000 to 7500 20,000 respectively. This variation likely reflects differences in usage and ability to record the number of visitors (Iowa State Conservation Commission 1935-42 [1936: 118-19; 1940: 127-281).

The Iowa master plan for park development (Crane 1933) suggested the creation of specific types of parks to serve particular The Iowa State Conservation Commission reclassified these parks several times so that by 1942 four of the parks were lake reserves while Wanata was a forest reserve (Iowa State Conservation Commission 1935-42 [1942: 127-28]). The three smaller parks were primarily created for picnicking but also camping. Arnold's Park residents used Pillsbury Point park primarily for walks. As a larger park in a less accessible area, Wanata offered picnicking and hiking in the forest preserve. The community of Petersen held concerts in their park in the CCC period. More developed and at the center of the tourist area, Gull Point offered more diversified recreational activities: boating, picnicking, hiking, fishing, camping, public dining, and a meeting place for local community organizations. Its concessions included a dining room, refreshments, and the sale of miscellaneous items from 1936 The state contracted with a private concessionaire to provide these services. In this period, the lodge served as the focal point of the park (Iowa State Conservation Commission 1935-42 [1936: 118-19, 135; 1938: 135; 1940: 190-91; 1942: 144-45, 173-74];1937, 1941 [1941: 14]; 1917-73 [anon. history written in the 1930s]; DNR 1917-89 [concession agreements 1936-42]; SIOUX CITY JOURNAL 1935 [9/8]; U.S. NPS, Project Supervisor 1933-47 [3/31/34, Thus, even during the CCC period the four state parks received moderate to heavy public use depending on their size and They served their local communities and Gull Point, a large accessible park, very likely served the growing tourist trade.

National Register of Historic Places Continuation Sheet

Section	number	8	Page	5
Section	Hullibel		lage	

CFN-259-1116

Historical Significance

Iowa state parks preserve in a very tangible way evidence of the CCC program. The four areas of significance which relate to the district through criterion A, GOVERNMENT/POLITICS, SOCIAL HISTORY, CONSERVATION, and RECREATION, are tightly intertwined. Thus, the legislation of the New Deal at the national level directed the improvement of state parks to provide welfare in the form of work for the unemployed building facilities. They were in part intended to offer local recreational opportunities for the idle to ensure a smoother recovery from depression.

GOVERNMENT/POLITICS

The national government reached a sufficient level of maturity to create and operate a public works program by the depression era. Although conceived during the Progressive Era, the bureaucratic government came of age to oversee such programs with professionally led government agencies only in the 1930s. Through a bureaucratic government, the nation influenced such areas as social welfare, conservation, and recreation, in, for example, CCC programs. And, through such programs, it heavily influenced the orientation of state and local government in these areas. Where before welfare, conservation, and recreation had been the concern of the individual family or at most the community, they were now influenced by the federal government (Berthoff 1971: 330-38, 342, 357, 359-61; Hays 1957: 48, 140-41, 150; Weibe 1967: 111, 131).

To participate in the CCC program, each state was required to submit a park development plan. Iowa was among a small number of states which had developed such a plan and an organization, what became the Iowa State Conservation Commission, by 1933. By 1934 it This planning allowed State created a State Planning Board. Forester G.R. McDonald to present a proposal for sixteen Iowa camps soon after the creation of the CCC. Like the national level organization, the operation of the Iowa CCC relied upon the cooperation of a multitude of state, local, and private agencies (Iowa Department of Agriculture 1935-37 [1935: 6-7, 191]; Wirth 1980: 150; Merrill 1981: 128). The State Conservation Commission directed the effort, the Central Design Office created many of the plans, and many other state agencies provided services in area of their expertise (U.S. NPS, District Office 1933-35 [12/16/34, box 6]; Iowa State Planning Board 1936-38 [1936: 1 (1): 4]).

National Register of Historic Places Continuation Sheet

Section	number	8	Page	6
Section	Humber		1 aye	

CFN-259-1116

The Iowa CCC was underway by April, 1933 with Company 769 which first worked at Albia (Alleger and Alleger ca. 1935: 14). park work led by the National Park Service began with two companies and expanded to thirteen by October, 1933, the peak number except in the fifth period (4-9/1935) when it reached fourteen. number declined to five by the tenth period (10/1937-3/1938), three by the seventeenth period (4/1941-9/1941), and ended with two by the eighteenth period (10/1941-3/1942) (U.S. CCC, Office of the Director 1933-41 [1935: appendix D, 1937: appendix C, appendix D, 1939: appendix H, 1940: appendix D, 1941: appendix D). However, the National Forest Service camps also significantly contributed to the state park cause as shown with company 778 but not included in this count. This work advanced park development greatly in Iowa. The State Conservation Commission was able to complete 75% of its 25 year master plan between 1933 and 1937 (Grieshop 1989).

SOCIAL HISTORY

The bureaucracy of the national government enabled it to become responsible for the welfare of the nation's individual citizens through state and local governments and local representatives of the federal agencies. Again, although such concepts were not wholly new, they had not been activated at the federal level. context of the depression demanded new solutions to the social welfare problem (Howard 1943: 651-52; Johnson 1941: 48; Scheslinger 1940: 1-4; U.S. Federal Emergency Administration of Public Works 1934: 71-72). The national government created the CCC program to provide temporary relief and secondarily offer training in work skills to destitute young men. It taught them social maturity, new values, and a sense of responsibility, gave them hope for a brighter future, and offered limited education opportunities. And, it purposefully utilized this human resource to conserve the nation's environment (Paige 1985: 126, 132; Holland and Hill 1974 [1944]: 113; Wirth 1980: 100). Between 1933 and 1942, the Iowa program created work for 5% of the male population or 45,846 Their accomplishments, the development of state parks, provided recreational opportunities which were utilized soon after construction. It had been one of the goals of park development to create opportunities to engage the idle and boost their sense of optimism and confidence in the future. It also provided economic opportunities for local communities since CCC camps purchased many supplies locally. And, communities reciprocated by gifts of land and materials for the park projects (Iowa Secretary of State

National Register of Historic Places Continuation Sheet

Section number	8	Page	
			CEN-259-1116

1939-40: 308-09; Merrill 1981: 128; Wirth 1980: 145; Paige 1985: 127). As noted, some of the communities adjacent to the Northern Iowa Lakes parks provided funding for land or assisted in construction.

CONSERVATION

The conservation projects reaching the scale of those executed by the CCC were economically if not philosophically inconceivable under normal conditions. These projects not only provided a source of make-work projects but began to refurbish the nation's ailing natural resources and as importantly highlighted their deteriorated condition to the nation. These resources could no longer be taken for granted (U.S. Federal Emergency Administration of Public Works 1934: 67; U.S. Federal Security Agency 1941: 3; Owen 1983: 82, 120). The conservation movement in Iowa had slowly begun as early as 1895 (IOWA CONSERVATIONISTS 1943: 2 (2): 9) and reached a clear expression as Iowans gained concern for the erosion of their natural resources in the REPORT ON THE IOWA TWENTY-FIVE YEAR CONSERVATION PLAN (Crane 1933: 2, 13-17). The plan spelled out both the steps necessary to restore the state's resources and to create a state-wide park system which ensured the preservation of these resources. The CCC projects in parks included conservation Park amenities were not to of the parks' natural resources. intrude upon them either visually or physically. Almost all if not all park development required landscaping through the planting of trees, shrubs, and grasses around new construction and many times throughout the entire park. In the Northern Iowa Lakes District, although the focus is upon the buildings and structures, these properties were designed to blend into the landscape and they all received landscaping by the CCC. Pillsbury Point represents a landscaping effort.

RECREATION

CCC park development erected facilities which did not intrude upon the natural setting and thus ensured a healthful environment for the escape of local communities from the circumstances of the depression. Also, in the long run, increasing mechanization created greater leisure time but also increasing stress. To cope, the individual needed to seek relaxation and rejuvenation of mind and spirit in a non-mechanized environment or nature. This increasing mechanization also provided the means to physically

National Register of Historic Places Continuation Sheet

Section number	8	Page8	•	
		-		CEN 250 1116

reach beyond the built environment through the automobile. provided an opportunity to satisfy the immediate requirement created by the depression. As it lifted, they offered an escape necessary because of man's isolation from the inspiration of his natural surroundings (Crane 1933: 144; IOWA CONSERVATIONIST 1941-42 [1941: 1(2): 7]; U.S. NPS 1941: v, 9; Owen 1983: 12). This identified public need became substantiated by the rise in Iowa state park visitation from 1,542,557 to 3,686,481 between 1928 and It also occurred in varying degrees at the five parks between 1936 and 1942 and most dramatically at Gull Point State Park (Iowa State Conservation Commission 1935-42 [1936; 1942]. Thus, the CCC's activity in state parks provided the necessary opportunity for recreation in the form of picnicking, nature study, bathing, and fishing. Conservation and recreation remained intimating tied in the development of Iowa state parks. development for such recreation was not to impair the natural surroundings. And, it became the state's responsibility to provide a wholesome environment in which its citizens could spend its leisure time (Crane 1933: 11; Iowa State Planning Board 1936-38 [1937: 2(3): 7-8]).This philosophy espoused early in Iowa was echoed in the federal government's study of recreation needs in 1934 and 1941 (U.S. NPS 1941: v).

Architectural Significance

The National Park Service developed the basis for park design utilized in state parks during the depression era, the philosophy of rustic architecture, beginning as early as 1917. This philosophy reached maturity by the 1930s and became obsolete by the early 1940s. With its emphasis upon landscaping and strong recognition of the need to conserve and remain sensitive to the natural environment, this design movement dovetailed with the goals of the Roosevelt era. And, because of its demand for intensive labor guided by a carefully prepared master plan for park development, "A work program intended to remedy unemployment and introduce new manual skills was suited to the construction of the architectural designs prescribed by rustic architecture" (Ahlgren 1987: 29).

Stated principles of rustic architecture emphasized that man-made resources be inconspicuous and blend with their natural environment. Design simplicity and the use of native materials, often from the park, furthered this goal. Because each region possessed a different environment, the design was specific to each

National Register of Historic Places Continuation Sheet

Section number8	Page	9
-----------------	------	---

CFN-259-1116

region if not the park. Planning in Iowa was to be sensitive to the rolling hills of prairie and woodland often resulting in low, horizontal massing of buildings and buildings and structures of Park facilities also often combined log and stone or frame. followed a single historical allusion to the areas's past so that the buildings achieved a unity of design and blended culturally. For this reason, rustic architecture did possess some ties to the In Iowa, the historical theme generally romantic movement. referred to the pioneer past through the use of log and stone or to a generalized Native American theme. Study of the natural setting prior to development and the extensive use of master plans ensured harmony within the built environment and with their natural surroundings. Each resource contributed to the whole. Development occurred in areas of concentrated use such as the custodial group, the picnic area or the bathing area rather than being scattered across the park to minimized intrusion upon nature (Good 1938: I; Ahlgren 1987: 30, 78-79; 1988; Tweed 1977: 55, 63, 77, 94, 104). This orientation dictated simplicity of stylistic theme with a limited variety of construction materials and simple ornament. Many times, rustic architecture utilized elements from the American Craftsman style (1900-1930). Detailing often included large dormers, exposed rafters and purlins as well as other exposed building members, brackets, broad overhangs, and porches in addition to its low, horizontal massing (Gottfried and Jennings 1985: 140, 186, 222-23; Ahlgren 1988: 202-03; Good 1938: I, 8).

Specific guidelines for park facilities derived from these principles stressed the minimal impact of construction upon surroundings through hand labor and the use of native materials such as stone and timbers which underwent limited refinement by hand. Modern materials such as concrete were to be covered by a veneer of natural materials. Simple frame buildings were utilized for utilitarian functions. Low, horizontal lines in rolling hills of prairies and scattered woodlands assisted blending. landscaping with native vegetation allowed the building structure's transition into its setting as did the use of rough stone foundations, battered or buttressed walls, irregular building lines, and native materials placed in their natural position. stone construction, the stone was laid in vaguely horizontal planes with larger stones toward the base but with a mix of size within general limits. Roofs were often of heavy, exposed timber supports covered with wood shingle. Thus, they blended with the surrounding tree line and the upper portions were heavy and durable like the lower portions of the building or structure (Good 1938: I; Ahlgren 1987: 5, 56; 1988; Tweed 1977: 30, 35, 54, 71, 93-94).

National Register of Historic Places Continuation Sheet

	Section numbe	r8	Page	10
--	---------------	----	------	----

CFN-259-1116

programs as the CCC, Such make-work the Works Progress Administration, and the National Youth Administration utilized this style extensively across the nation. To meet the volume of work demanded by the broad state park development, the National Park Service published a guide by Albert Good in 1935 and 1938, PARK STRUCTURES AND FACILITIES (1938) which in effect summarized rather than forecasted work in the style. This style is evident in a majority of Iowa parks in which the CCC, WPA or NYA worked. majority of the architectural designs and master plans were created at the Office of Central Design, Ames. Frank A Ray developed the plans for the Wanata picnic shelter probably in 1934 just after the state acquired the park. V.W. Flickinger prepared the master plan for Wanata State Park in January, 1934. J.R. Fitzimmons also provided the master plan for Pikes Point State Park (Iowa State Conservation Commission 1933-42a [design by Frank A. Ray, n.d.; master plan, 1/34]). No other architects from the office have been specifically identified with plans for these parks.

Northern Iowa Lakes State Park District resources represent the rustic style. Unsigned and usually undated master plans exist for all five parks except Wanata (U.S. NPS, Project Supervisor 1933-47 [1934, box 76]). However, of the four remaining parks only Gull Point is large enough to be divided into specific building groups common to planning in rustic architecture. This park contains the custodian group, boat and lodge area, picnic area, and campground (U.S. NPS, Project Supervisor 1933-47 [12/34, box 76]). Buildings and structures in all the parks use both native stone and timbers. The CCC enrolles gathered, split, and faced boulders from the lake side and fields and peeled logs for the wooden members (SIOUX CITY JOURNAL 1935 [9/8]; BEACON 1935 [4/18]; U.S. NPS, Project Supervisor 1933-47 [10/34, 12/16/34, 2/35, 4/35, box Buildings have random rubble walls with large roof timbers, materials which blend with the natural surroundings. buildings such as the picnic shelters (Gull8, 22, 24) intricate timber roof supports. Enclosed buildings display exposed purlins and rafters and log bracing, and the timber roof framing is open to view upon the interior. The low, horizontal extent of these buildings, particularly the low, rambling lodge, coupled with their use of native materials does assist their blending into the natural landscape. Company 778 also performed landscaping around The benches and steps at Pillsbury Point are essentially landscaping devices. Along with the use of roughly shaped native materials, rather massive design proportions, and the use of subdued decorative techniques, the resources also allude to the romantic aspect of the rustic style more overtly through the

National Register of Historic Places Continuation Sheet

Section number 8 Page 11

_CFN-259-1116

fixtures such as the wrought iron lighting fixtures and hickory furniture at the lodge and the massive tower of the boathouse. The Spirit Lake BEACON described the tower as possessing "a touch of the medieval." The furnishings and style of the lodge are frequently described as rustic in the contemporary popular media as well as the reports submitted to the National Park Service (SIOUX CITY JOURNAL 1935 [9/8]; Iowa DNR 1917-89; U.S. NPS, Project [12/16/34]Finally, Supervisor 1933-47 761). box ornamentation, the low, horizontal lines, the exposed timbers, intricate log work around the bay of the lodge (GUL5) and the tower of the boathouse (GUL6), the segmental arch which forms the upper portion of the picnic shelter fireplaces, and the boathouse's panels in a herring bone pattern retain the simplicity prescribed by rustic architecture.

Comparative Statement

Because of the general level of resource integrity and the typical property subtypes displayed as well as the local tie of the communities to the parks, the resources within the Northern Iowa Lakes State Park District gain significance at the local level. As noted in the descriptive statement, buildings and structures generally retain integrity of setting, location, exterior design, material, feeling, association, and workmanship. And, except for some general deterioration, all but the residence (GUL2), service building (GUL1), and boathouse (GUL6) retain a high integrity of design. Few alterations have occurred on the exterior of the residence (GUL2) and it retains its basic floor plan, but considerable remodeling, primarily the covering of surfaces, has taken place. Many of the residences in Iowa state parks have experienced such modifications to meet changing functional needs. Alteration οf the garage doors on service buildings consistently occurred with one exception as has limited remodeling of interior spaces within these buildings. Few boathouses were constructed in Iowa state parks. Both at Backbone and Gull Point have suffered modification. While the overall massing has been altered in the example at Backbone, the boathouse at Gull Point retains its sense of design. As frequently occurs with large, side-hinged doors constructed by the CCC, this element has been lost at the boathouse in Gull Point. Functional alterations have However, located adjacent to a also occurred on the interior. second CCC building of high integrity (GUL5) and suffering fewer modifications than the boathouse at Backbone, this example possesses eligibility.

National Register of Historic Places Continuation Sheet

Section number _	8	_ Page _	12
------------------	---	----------	----

CFN-259-1116

A majority of the buildings, structures, and objects within the district are relatively common to Iowa state parks which underwent development by the CCC, for example the shelters (GUL18, 22, 24), entrance portals (GUL4), benches and steps (GUL24, 19) lodge (GUL5), custodian's residence (GUL2), and the service building They are therefore locally significant. The boathouse (GUL1). would be significant at the state level. However, its integrity of design has suffered modification. While the lodge itself because of its level of integrity of design, size, and elaboration achieves significance at a state level, overall the district possesses significance at the local level. The district recognizes the contributions made by the CCC in the state parks and therefore gains significance during the period of construction, 1933 to 1935. The significant dates denote the arrival of the company 778 to the area in 1933.

Then. the Northern Iowa Lakes State Park District discontinuous district including resources in five separate parks between 1933 and 1935. This framework associates construction by the one CCC company from the same location in generally small parks with limited functions around the northern Iowa lakes region. Much of the development occurred within a short time span during 1934 to Tight district boundaries eliminate landscapes and buildings which fail to contribute to the significance of the district. As a product of the CCC, the district gains significance for its historical associations with the CCC and its contribution to the areas of GOVERNMENT/POLITICS, SOCIAL HISTORY, CONSERVATION, and RECREATION. The park is a direct product of interrelated It is through the historical movements in all these areas. combination of these threads of historical movements that CCC resources gain significance. Under the area of ARCHITECTURE, they also represent the main principles of mature rustic architecture of the 1930s. Despite the district's strong relationship to national and state movements, it possesses local significance. bureaucratic government allowed movements of national origin to affect local areas. The local communities also became engaged in the movement. The resources while following principles espoused at the national level, generally embody common resource subtypes becoming significant illustrations of CCC state park development in Iowa.

National Register of Historic Places Continuation Sheet

Section number 9 Page 1

CFN-259-1116

9. Bibliography

Ahlgren, Carol Ann

- 1987 A HUMAN AND LANDSCAPE ARCHITECTURAL LEGACY: THE INFLUENCE OF THE CIVILIAN CONSERVATION CORPS ON WISCONSIN STATE PARK DEVELOPMENT. Master's Thesis, University of Wisconsin, Madison.
- 1988 The Civilian Conservation Corps and Wisconsin State Park Development. WISCONSIN MAGAZINE OF HISTORY, 71 (3): 184-204.
- Alleger, C.N. and C.A. Alleger
 ca. CIVILIAN CONSERVATION CORPS: IOWA DISTRICT HISTORY.
 Johnson and 1935 Bordews, Inc., Rapid City.

BEACON

1935 Newspaper printed at Spirit Lake, Iowa [4/8].

- Berthoff, Rowland
 - 1971 AN UNSETTLED PEOPLE: SOCIAL ORDER AND DISORDER IN AMERICAN HISTORY. Harper & Row, New York.
- Crane, Jacob L. and George Wheeler Olcott
 - 1933 REPORT ON THE IOWA TWENTY-FIVE YEAR CONSERVATION PLAN.
 Iowa Board of Conservation and Iowa Fish and Game
 Commission, Des Moines.
- Gottfried, Herbert and Jan Jennings
- 1985 AMERICAN VERNACULAR DESIGN, 1870-1944: AN ILLUSTRATIVE GUIDE. Van Nostrand Reinhold Company, New York.
- Good, Albert
 - 1938 PARK AND RECREATION STRUCTURES (3 vols.). U.S. National Park Service, Washington, D.C.
- Grieshop, Anne
 - 1989 The CCC Museum at Backbone State Park: Research Report.
 Report submitted to the Iowa Department of National
 Resources, Des Moines.
- Hays, Samuel
- 1957 THE RESPONSE TO INDUSTRIALISM, 1885-1914. University of Chicago Press, Chicago.

United States Department of the Interior

National Park Service

National Register of Historic Places Continuation Sheet

Section number 9 Page 2

CFN-259-1116

Holland, Kenneth and F.E.Hill

1974 YOUTH IN THE CCC. American Council on Education, no place given.

Howard, Donald S.

1973 THE WPA AND THE FEDERAL RELIEF POLICY. De Capo Press, (1943) New York.

IOWA CONSERVATIONIST

1941- Publication of the Iowa State Conservation Commission.

1943 Copies at the State Historical Society of Iowa Library, Iowa City.

Iowa Department of Agriculture

1935- IOWA YEARBOOK OF AGRICULTURE. State Printing Office, Des 1937 Moines.

Iowa Department of Natural Resources

1917- Records of each Iowa state park. Mss. curated by each 1989 state park, 1989 Department of Natural Resources.

Iowa Secretary of State

1939- IOWA OFFICIAL REGISTER. State Printing Office, Des 1940 Moines.

Iowa State Conservation Commission

- 1917- State park records for each Iowa state park. Mss.,
- 1973 archives, Iowa State Historical Society, Des Moines (boxes 5-6).
- 1933- Maps and building plans drawn for the work programs of
- the Iowa CCC for state park work by the Department of Landscape Architecture, Iowa State University, Ames in cooperation with the Regional Office, Branch of Land Planning, Design, and State Cooperation, National Park Service. Mss., Iowa Department of Natural Resources, Des Moines.
- 1933- Maps and building plans drawn for the work programs of
- the Iowa CCC for state park work by the Department of Landscape Architecture, Iowa State University, Ames in cooperation with the Regional Office, Branch of Land Planning, Design; and State Cooperation, National Park Service. Mss., Department of Landscape Architecture, School of Design, Iowa State University, Ames.

United States Department of the Interior

National Park Service

National Register of Historic Places Continuation Sheet

Section number ____9 Page ____3

CFN-259-1116

- 1935- BIENNIAL REPORT OF THE STATE CONSERVATION COMMISSION.
- 1942 State of Iowa, Des Moines.
- 1937, Iowa State Parks and Preserves. Mss., Archives, State
- 1941 Historical Society of Iowa, Des Moines.

Iowa State Planning Board

- 1936- IOWA PLANNING NEWS (vols. 1-3). Copy, Iowa State
- 1938 Historical Society Library, Iowa City.

Johnson, Jack

- 1941 The Iowa Department of Social Welfare. IOWA JOURNAL OF HISTORY AND .OL19 POLITICS (April): 146-79.
- Merrill, Perry H.
 - 1981 ROOSEVELT'S FOREST ARMY: A HISTORY OF THE CIVILIAN CONSERVATION CORPS. Perry H. Merrill, Montpelier.
 - Owen, A.L. Riesch
 - 1983 CONSERVATION UNDER FDR. Praeger, New York.
- Paige, John C.
- 1985 THE CIVILIAN CONSERVATION CORPS AND THE NATIONAL PARK SERVICE, 1933-1942: AN ADMINISTRATIVE HISTORY. U.S. Department of the Interior, Washington, D.C.

REPORTER

- 1936 Newspaper published in Spencer, Iowa [6/25].
- Schlesinger, Arthur
 - 1940 THE NEW DEAL IN ACTION, 1933-1939. MacMillan, New York.
- SIOUX CITY JOURNAL
 - 1935 Newspaper published in Sioux City, Iowa [9/8].

THE NEWS

- 1933 Newspaper published in Estherville, Iowa [10/21].
- Tweed, William C.
 - 1977 National Park Service Rustic Architecture, 1916-1945.

 Ms. submitted .oll9 by the National Park Service, Western
 Office, Cultural Resource Management. Ms. available from
 Midwestern Regional Office, National Park Service, Omaha.
- U.S. Federal Emergency Administration of Public Works

National Register of Historic Places Continuation Sheet

Section	number	9	Page -	4
Je ction	Hullibel		I age -	

CFN-259-1116

- 1934 FINAL REPORT OF THE NATIONAL PLANNING BOARD. U.S. Government Printing Office, Washington, D.C.
- U.S. Federal Security Agency
 1941 THE CIVILIAN CONSERVATION CO
 - THE CIVILIAN CONSERVATION CORPS AND PUBLIC RECREATION.
 U.S. Government Printing Office, Washington, D.C.
- U.S. National Park Service (NPS)
 - 1941 A STUDY OF THE PARK AND RECREATION PROBLEM OF THE UNITED STATES. U.S. Government Printing Office, Washington, D.C.
- U.S. National Park Service (NPS), District Office
- 1933- Reports of district offices and inspectors concerning
 1937 State Park Emergency Conservation Work for the Branch of
 Land Planning, Design, and State Cooperation. Arranged
 by district (Iowa) and then chronologically. Entry 39,
 RG79, U.S. National Archives, Washington, D.C.
- U.S. National Park Service (NPS), Project Supervisor
 1933- State park file: records relating to the CCC work
 1947 projects supervised by the Branch of Land Planning,
 Design, and State Cooperation. Records derived from
 regional offices of the NPS and the states. Arranged by
 state and camp. Boxes 71-88, Entry 37, RG79, U.S.
 National Archives, Washington, D.C.
- Weibe, Robert H.
 - 1967 THE SEARCH FOR ORDER, 1877-1920. Hillard Wang, New York.
- Wirth, Conrad
 - 1980 PARKS, POLITICS, AND PEOPLE. University of Oklahoma Press, Norman.

National Register of Historic Places Continuation Sheet

Section	number	10	Page	1
26011011	Hullioti		1 490	

CFN-259-1116

10. Geographical Data

Boundary Description (see enclosed maps)

Gull Point State Park:

The boundary for area A including the lodge and boathouse (GUL5-6) begins at the intersection of the north boundary with the lake shore and runs south along the shore 500 feet and turns west southwest to the intersection of the road with the parking lot. The boundary follows the east edge of the road verging from it when going north northwest to meet the north boundary of the park at a distance of 80 feet from the shoreline.

The boundary of area B containing the portals, residence, and service building (GUL1, 2, 4) begins at the southern most extent of the park drive and STH 86 following the east edge of the road 580 feet. Here the boundary turns due east to meet the west edge of the driveway 214 feet to the east. It follows the west edge of this drive to the south of the custodian's residence to the main park road and continues along its south edge in a southwest direction to the point of beginning at its intersection with STH 86.

Pikes Point State Park:

The boundaries encompassing the picnic shelter (GUL18) in Pikes Point State Park extend 50 feet around the edge of the shelter.

Trapper's Bay State Park:

The boundaries encompassing the picnic shelter (GUL22) in Trapper's Bay State Park extend 30 feet around the edge of the shelter.

Wanata State Park:

The boundaries encompassing the picnic shelter (GUL24) in Wanata State Park extend 30 feet around the edge of the shelter.

Pillsbury Point State Park:

The area encompassing the benches and steps (GUL21) at Pillsbury State Park lies in the north leg of the park. Its boundaries match those of the district except for the east-west boundary which separates this area from the remainder of the park to the south.

National Register of Historic Places Continuation Sheet

Section	number	10	Page	2
	110111001		1 440	

CFN-259-1116

Boundary Justification:

Relatively tight boundary lines exclude post-CCC intrusions. Arbitrary boundaries for Pikes Point, Wanata, and Trapper's Bay state parks provide a limited amount of associated landscape. Those for areas A and B in Gull Point State Park follow natural and man-made edges as much as possible and include the associated lake's edge on the east side of area A as part of its landscape. Those at Pillsbury Point follow the water line along the point to include the natural setting of the landscaping features and exclude the residential section to the northwest.

The ten contributing resources in the five parks are placed within a single discontinuous district to interrelate the CCC resources constructed by the same CCC company within a short span of time, primarily between 1934 and May, 1935. It allows an overall impression of CCC work done by the company in small parks associated with the Northern Iowa Lakes District. They are generally small parks displaying limited development. Also, the Iowa Department of Natural Resources administers this group as a unit. This approach provides a workable guide for their overall park planning.

UTM References:

Gull Point State Park: Area A: A. 15-4804100-324350 Area B: B. 15-4804280-324830

Pillsbury Point State Park: C. 15-4803680-326540

Trappers Bay State Park: D. 15-4813640-311120

Pikes Point State Park: E. 15-4809070-324990

Wanata State Park F. 15-4753340-309135

National Register of Historic Places Continuation Sheet

Section number ______ Page ___

CFN-259-1116 GULL POINT LODGE Area A

First Floor, Refectory (resource GUL5)
Gull Point State Park

United States Department of the Interior

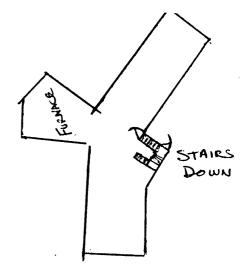
National Park Service

National Register of Historic Places Continuation Sheet

Section number ______ Page ______ 5

CFN-259-1116


LODGE BASENEURS (2)



LAKE SIDE

> LAKKISC JOHN

N |



National Register of Historic Places Continuation Sheet

Section	number	photo	Page.	1
OCCHOIL	Humber		i ago .	

CFN-259-1116

Photographic Identification

Name: Northern Iowa Lake State Park District Location: Dickenson and Clay counties, Iowa

Negative: Bureau of Historic Preservation, State Historical Society

of Iowa

Photographers: Kevin Pape and Joyce McKay Date: March 13, 1989 and May 27, 1989

Description:

- *1. View of the west side of the lodge (GUL5) at Gull Point State Park, Milford facing northeast.
- *2. View of the east side of the lodge (GUL5) at Gull Point State Park, Milford facing southwest.
- *3. View of the east side of the boathouse (GUL6) at Gull Point State Park, Milford facing west.
 - 4. View of the front facade of the custodian's residence (GUL2) at Gull Point State Park, Milford facing southwest.
 - Gull Point State Park, Milford facing southwest.

 5. View of the west and north facades of the service building (GULl) at Gull Point State Park, Milford facing northwest.
 - 6. View of the northwest entrance portal (GUL4) at Gull Point State Park, Milford facing east.
 - 7. View of the picnic shelter (GUL18) and steps (GUL19) at Pikes Point State Park, Spirit Lake facing southeast.
 - 8. View of the picnic shelter (GUL22) at Trapper's Bay State Park, Lake Park facing northwest.
 - 9. View of the picnic shelter (GUL24) at Wanata State Park, Peterson facing southeast.
- 10. View of one bench along the overlook (GUL21) at Pillsbury Point State Park, Arnolds Park facing southwest.

^{*} Only these photographs have been submitted with this nomination.

