


Form No. 10-301a (Rev. 10-74)

> UNITED STATES DEPARTMENT OF THE INTERIOR NATIONAL PARK SERVICE

NATIONAL REGISTER OF HISTORIC PLACES PROPERTY PHOTOGRAPH FORM



.


	SEE INSTRUCTIONS IN HOW TO COMPLETE NATIONAL REGISTER FORMS TYPE ALL ENTRIES ENCLOSE WITH PHOTOGRAPH						
1	NAME						
	HISTORIC Bok Kai Temple						
	AND/OR COMMON						
2	LOCATION						
	CITY, TOWN MarysvilleVICINITY OF COUNTY Yuba STATE California						
3	PHOTO REFERENCE						
	PHOTO CREDIT Appeal-Democrat DATE OF PHOTO March 1, 1975						
	NEGATIVE FILED AT Appeal-Democrat Office, Marysville, California						
4	IDENTIFICATION PROPERTY OF THE NATIONAL REDISTER						
	DESCRIBE VIEW, DIRECTION, ETC. IF DISTRICT, GIVE BUILDING NAME & STREET PHOTO NO						
	Detail of entrance of Bok Kai Temple. View looking north.						
	# 102 2 INT: 2983-75						



Form No. 10-301a (Rev. 10-74)

> UNITED STATES DEPARTMENT OF THE INTERIOR NATIONAL PARK SERVICE

NATIONAL REGISTER OF HISTORIC PLACES PROPERTY PHOTOGRAPH FORM



SEE INSTRUCTIONS IN HOW TO COMPLETE NATIONAL REGISTER FORMS TYPE ALL ENTRIES -- ENCLOSE WITH PHOTOGRAPH

1	NAME						
	HISTORIC	Bok Kai Temple					
	AND/OR COMM	AON					
2	LOCAT	ION					
	CITY, TOWN	Marysville	VICINITY OF	COUNTY	Yuba	STATE California	
3	РНОТО	REFERENCE					
	PHOTO CREDIT	Glen McDougal		DATE OF PHOTO April 1975			
	NEGATIVE FILED AT 203 Johnson Avenue, Marysville, California						
4		FICATION	PROPERTY OF	THE N	TIONAL	PHOTO NO	
	View looking northwest from levee at front of Bok Kai Temple.						
	#:	222			INT:	2983-75	



BOK KAI TEMPLE Marysville, Yuba County, CA

Ross nelson, photographer Posterior of building facing southaut

11/18/2001

"Bok Kai Old Temple"



BOK KAI TEMPLE Marysville, Yuba County, CA

Ross nelson, photo grapher West wing of building taken from central porch area facing west november 18, 2001

Chinese sign reads "Community Center" (over door)



BOK KAI TEMPLE Marysville, Yuba County, CA

Ross nelson Front of Bok Kai Simple Facing motth, taken from top of yuba River levee

nov. 18, 2001



BOK KAI TEMPLE Marysville, Yuba County CA

Ross nelson

main entrance of Bok Kai Demple (into main attan room)

Nov. 18, 2001



BORKAI TEMPLE Marysville, Yuba County CALIFORNIA

Ross nelson

West end of Bok Kai Semple facing southeast

Nov. 18, 2001



BOK KAI TEMPLE. Marysville, Yuba County, CA

Ross nelson

Bate Kai Jemple and its spatial relationship to lever, Jacing montheast


Nov 18, 2001



BOK KAI TEMPLE Marysville, Yuba County

Ross nelson, photographer kater in mural underneath eave on east side of central block's south wall

Nov 18, 2001

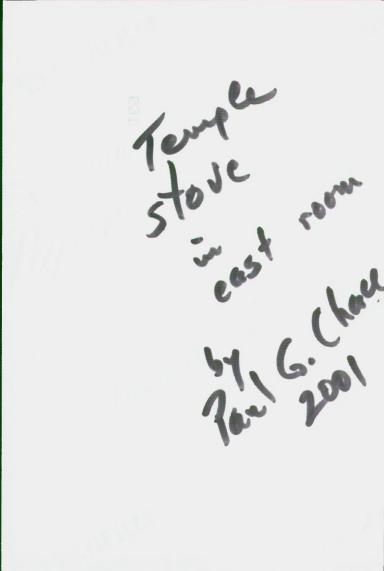


Current black and white photos of the Bok Kai Temple were not available at the time of this mailing. Photographs which meet National Register specifications have been requested from the sponsor of this application, and will be forwarded to the National Register immediately upon receipt in this office. The enclosed color photograph was taken in 1974, and has been sent for informational purposes only.



BOK KA TEMPLE YURA LOUNTY Romithioning West







BOK KAR TEV PLE HUBRE Anthony Veerkamp 5.0 N'O.



BOKKAI TEMPLE N/BA COUNTY MARYSVILLE, CA.

Paul Chare, photographer in March 4, 1995

Front of temple



FOX KELTEMATE NOCH COUNTRY LARYSMINE, CA

Al Shaquer 7-10-01 North Junice Tod building Bole Kai and there

.

14

121




BOR AT TENE

YUBE COUNTY


MARYSVILLE, CA

MURAL OVER CEMPRAL DOOKS Photographings All Shnayer, Chico, CA Date: July 2001












BOK WAI TOMPLET YUBA COUNTY MARTSVILLE, CA Al Shrayer 7/10/01 Signs! west yourn







BOR KAI TEMPLE YUBA COUNTY MARISVILLE, CA



B.K KA TENTE YUSA JUNIN EKY/SVILLE, CA

ia -

Frilip: / interior , Sed : :