
United States Department of the Interior Heritage Conservation and Recreation Service

National Register of Historic Places Inventory—Nomination Form



Kentucky

state

See instructions in *How to Complete National Register Forms*Type all entries—complete applicable sections

Type all entries	—complete applicable s	ections		
1. Nam	e			
nistoric	Rauchfuss House	28		
nd/or common	na			
2. Loca	ition			
street & number		7 847 S. Brook Street	na	not for publication
city, town	Louisyille	na vicinity of na	congressional district	3 & 4
state	Kentucky cod e	ounty	Jefferson	code 111
3. Clas	sification			
Category na district xx building(s)4 na structure na site na object	Ownership na_public xx_privatenaboth Public Acquisitionnain process na_being considered	Status na occupied na unoccupied xx work in progress Accessible xx yes: restricted na yes: unrestricted na no	Present Use na agriculture na commercial na educational na entertainment na government na industrial na military	_na_ museum _na_ parkna_private residencenareligious na scientific na transportationxx other:
4. Own	er of Prope	rty		
name	Floyd Miller			
street & number	Box 96			
city, town	Depaw	na_vicinity of na	state	Indiana 47115
5. Loca	ition of Leg	al Descriptio	n	
courthouse, regis	stry of deeds, etc.	Jefferson County Co	ourthouse	
street & number	527 W Jefferson			
city, town	Louisyille		state	Kentucky
6. Repr	esentation	in Existing S	بدي المراقعة المديدة والمستوين والمناطقة والمستوين والمستوين والمستوين والمستوين والمستوين والمستوين	
	of Historic Sites		erty been determined ele	egible? <u>na</u> yes <u>xx</u> r
date 1981	rvev records Kentuc	ky Heritage Commissi	nafederal XX state	e <u>na</u> county n <u>a</u> loc

city, tovan

Frankfort

7. Description

Condition

Check one na_unaltered

xx__ altered

Check one

na excellent

na deteriorated

xx_ original site

na good ${\mathbf{x}\mathbf{x}}$ fair

na__ moved

_na unexposed

na ruins

date _ na

\$ 4 A S 2

Describe the present and original (if known) physical appearance

The Rauchfuss houses are located to the east of Interstate 65 and the Old Louisville National Register District (1975). The buildings are across the street from Male High School (National Register, 1979) and close to the Temple Adath Jeshurum (National Register 1982).

The Rauchfuss houses are a cluster of four identical, two-and-a-half story brick, Italianate residences. These houses are the epitome of the style utilizing the major elements associated with Italianate townhouses.

Each structure has a recessed entry on the left of the facade. The doorway is set behind a small open vestibule which is entered through an opening with a classical wood surround. The jamb is surmounted by an enriched overdoor supported by ancones which rise with floral decorative motifs. A cluster of flowers takes the place of a keystone on the hood. A row of dentils also adorns the hood. Number 837 retains its original door which has a classical surround with crossettes. The entries of the other three buildings now have double doors with plain surrounds. side of each facade has two long segmentally arched windows with divided lights. The windows have extended hoods which echo the shape of the entry hood. A carved motif in the center of the hood is on alternating houses. The second floor of each house is pierced by three windows of the same design as the first floor. The attic story has three, small, arched windows with a brick stringcourse connecting the windows and forming the lintels. Each building has an extended cornice with dentils. Paired brackets are placed between the attic windows and extend to the stringcourse.

Numbers 843 and 847 have a rear brick addition which does not detract from the major features of the buildings.

8. Significance

Period	Areas of Significance—C	heck and justify below		
na prehistoric	na archeology-prehistoric	na_community planning	na landscape architecture	<u>na</u> religion
na 1400-1499	_na_ archeology-historic	na conservation	<u>na</u> law	na science
na 1500-1599	_na_ agriculture	_na_economics	_na literature	na sculpture
na1600-1699	_xx_ architecture	na_ education	na_ military	na social/
<u>na</u> 1700–1799	_na_art	_na engineering	na_ music	humanitarian
XX 1800-1899	_na_commerce	na exploration/settlement	na_ philosophy	na theater
na 1900-	na communications	na_ industry	na_ politics/government	na_ transportation
		_na invention		na other (specify)
		·		

Specific dates 1865-1876 Builder/Architect unknown

Statement of Significance (in one paragraph)

The Rauchfuss houses are one of the finest clusters of Italianate townhouses which remain in the city. These four residences are outstanding examples of the Italianate style and their visual impact is enhanced by the repeated motifs and rhythm of the identical facades. They are also interesting examples of the quality of structures built as rental housing of this period.

The Rauchfuss houses were built between 1865 and 1876 by Charles Fredrick Rauchfuss, an Illinois farmer. The properties were rented to persons of middle class occupations such as bookkeepers and clerks. These houses are among the earliest Italianate dwellings to survive in the city.

The area between Broadway and the Old Louisville National Register district where the Rauchfuss houses are located was developed as a residential area about ten years earlier than what today constitutes the Old Louisville neighborhood. Proportionally, Old Louisville has very few Italianate dwellings. This northern area no longer retains its overall residential character, but a few outstanding clusters of Victorian homes remain. The Rauchfuss houses are architecturally an exceptional example of the Italianate style executed in brick, a popular local building material. The structures portray the quality of design and craftsmanship found in the building trade of this period.

	Directory of the					ron. 1865-1885.	
	Atlas of Louisvi			20020 (222	0,01211	.2011, 2003 20031	
	rson County (KY)		ill Books	Jeffers	on County	Courthouse.	
10. Ge	ographica		·. ·				
Acreage of nominated property. 27 acres Louisville West Quadrangle name UMT References				Quadrangle scale 1:24000			
A 1 6 6 0 7 Zone Eastir	2 0 0 0 4 2 3 ng Northin	3, 3, 1, 2, 0 g	B D	Zone Eastin	ng	Northing	
			F [
Verbal boundar	ry description and otion.	justification	(See Map	2.) See (Continuat	ion Sheet for	
List all states	and counties for pr	operties overl	apping state	or county l	ooundaries		
state na		code na	county	n_a_		code n a	
na		code	county	na		na code	
11. For	m Prepar	ed Bv	<u></u>				
name/title	na Marty Poynte:		Di	rector of	Research	\$ f	
organization	Landmarks Com	mission	=	date	April 8,	, 1982	
street & number	727 W. Main			telephon	e 502	2/587–3501	
city or town L	ouisville ·			state	Kentuck	c y	
12. Sta	te Histori	c Pres	ervatio	on Offi	cer C	ertification	
The evaluated sig	nificance of this prop	erty within the	state is:				
	national	state	locai				
665), I hereby nor according to the	d State Historic Prese ninate this property fo criteria and procedure eservation Officer sign	or inclusion in these set forth by the	ne National Re	gister and ce	rtify that it h		
166	5 Mintario V	20000	Time 1	11.		2/5/-	
1	inly ittify that this property Line By ational Register	Is included in t	Entered		date date	8/12/22	


NPS Form 10-900-a (7-81)

United States Department of the Interior National Park Service

National Register of Historic Places Inventory—Nomination Form

Rauchfuss Houses - Jefferson County, Louisville, Kentucky
Continuation sheet Item number 10

OMB NO. 1024-0018 EXP. 12/31/84



Page 2

Nominated is an area 110' x 110' along S. Brook and E. Breckinridge containing the following Lots:

837 S. Brook - Block 30D - Lot 1

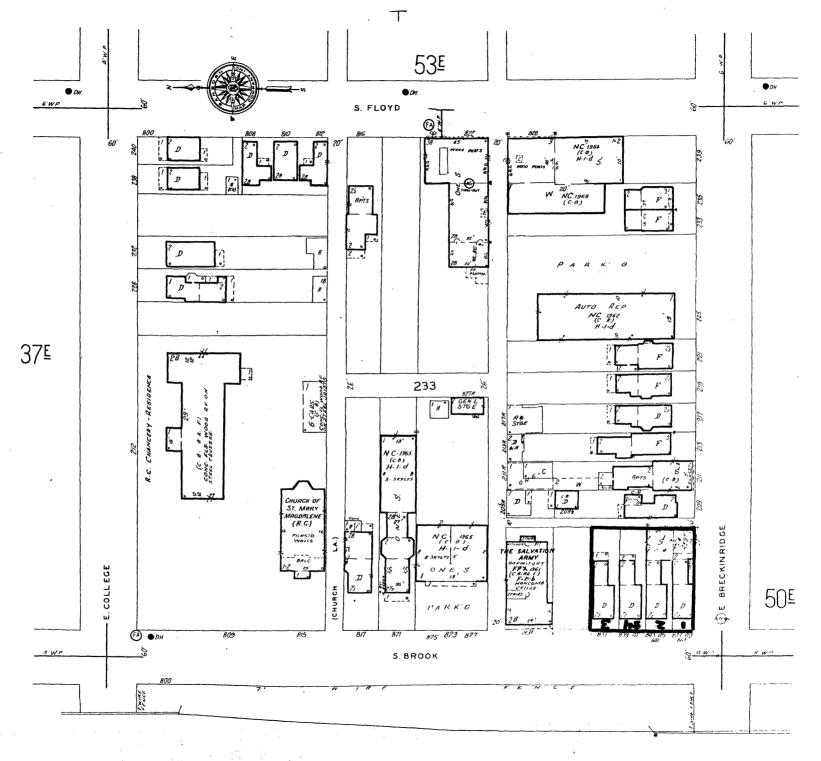
839 S. Brook - Block 30D - Lot 2

843 S. Brook - Block 30D - Lot 84

847 S. Brook - Block 30D - Lot 3

The only buildings on the lots are the main residences. Each building occupies almost the entire lot area, with a small yard at the front and rear.

49E



Rauchfuss Houses 837-847 S. Brook Louisville, Jefferson Cty., KY. Sanborn Map Co. Pelham, N. Y. c.1974

Map 2 Sanborn Map

Nominated area shown in green.