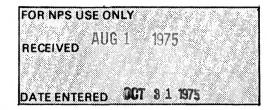


Form No. 10-301a (Rev. 10-74)

#### UNITED STATES DEPARTMENT OF THE INTERIOR NATIONAL PARK SERVICE

# NATIONAL REGISTER OF HISTORIC PLACES PROPERTY PHOTOGRAPH FORM



### SEE INSTRUCTIONS IN HOW TO COMPLETE NATIONAL REGISTER FORMS TYPE ALL ENTRIES -- IENCLOSE WITH PHOTOGRAPH

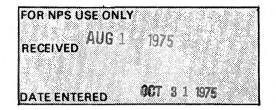
1	NAME			·	
	HISTORIC				
	AND/OR COMMON Town and County Club	······			
2	LOCATION	<b>x</b>			
	CITY, TOWN	VICINITY OF		COUNTY	STATE
	Hartford		Hart	ford	Connecticut
3	PHOTO REFERENCE				· · · ·
	PHOTO CREDIT			DATE OF PHOTO	
	S. J. Raiche		Jan.	22, 1974.	
	NEGATIVE FILED AT				
_	Connecticut Histo	rical Commission			
4	<b>IDENTIFICATION</b>				
	DESCRIBE VIEW, DIRECTION, ETC. IF DISTRICT,	ΡΗΟΤΟ ΝΟ.			
	Main elevation, Lyman H	1 1 2			



Form No. 10-301a (Rev. 10-74)

> UNITED STATES DEPARTMENT OF THE INTERIOR NATIONAL PARK SERVICE

# NATIONAL REGISTER OF HISTORIC PLACES PROPERTY PHOTOGRAPH FORM



### SEE INSTRUCTIONS IN HOW TO COMPLETE NATIONAL REGISTER FORMS TYPE ALL ENTRIES -- ENCLOSE WITH PHOTOGRAPH

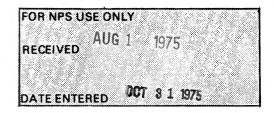
1 NAME			
HISTORIC			
AND/OR COMMON Town and Gount C			
	IUD		
2 LOCATION			
CITY, TOWN	VICINITY OF	COUNTY	STATE
Hartford		Hartford	Connecticut
<b>3. PHOTO REFERENCE</b>			
PHOTO CREDIT		DATE OF PHOTO	
S. J. Raiche		January 22, 1974.	
NEGATIVE FILED AT			
Connecticut Historic	al Commission		
<b>4</b> IDENTIFICATION			
DESCRIBE VIEW, DIRECTION, ETC. IF DISTRICT, GIV South(side) elevation. Lyman Hou	PHOTO NO.		



Form No. 10-301a (Rev. 10-74)

> UNITED STATES DEPARTMENT OF THE INTERIOR NATIONAL PARK SERVICE

# NATIONAL REGISTER OF HISTORIC PLACES PROPERTY PHOTOGRAPH FORM



### SEE INSTRUCTIONS IN HOW TO COMPLETE NATIONAL REGISTER FORMS TYPE ALL ENTRIES -- ENCLOSE WITH PHOTOGRAPH

1	NAME							
	HISTORIC							
	AND/OR COMMON Town and County Club							
<sup>₹</sup> 2	LOCATION							
	CITY. TOWN Hartford	VICINITY OF Hart	COUNTY ford	STATE Connecticut				
3	<b>PHOTO REFERENCE</b>							
	PHOTO CREDIT S.J. Raiche		DATE OF PHOTO Jan. 22, 197	24.				
	NEGATIVE FILED AT Connecticut Historical Commission							
4 IDENTIFICATION								
	DESCRIBE VIEW, DIRECTION, ETC. IF DISTRICT, GIVE BUILDING NAME & STREET PHOTO NO. rear perspective of Town and County Club Building, with rear of 3 M 2							

Lyman House at right. View southwest.

INT: 2983-75