Form	10-300 UNITED STATE	S DEPARTMENT OF THE INTERI		DATA	SHEET	٦
		TIONAL PARK SERVICE		New Mexic	20	
	NATIONAL REG	SISTER OF HISTORIC PL		Santa Fe		
	INVENTOR	RY - NOMINATION FORM		FOR NPS US	EONLY	1
	(Type all entries	s — complete applicable sect		ENTRY NUMBER		-
			<u></u>	بل	IPR 1 4 1975	
	COMMON:					3
	Fort Marcy	Ruins				4
	AND/OR HISTORIC:					1
2. 1	OCATION	۴.	MALIN			3
Ī		ove Hillside Avenu		rds northea	ast of the	7
ŀ	CITY OR TOWN:	lace of the Govern	nors.			4
	Santa Fe					
	STATE	CODE	COUNTY	······································	CODE	]
	<u>New Mexico</u>	35	Santa	<u>Fe</u>	049	
	CATEGORY	1		1	ACCESSIBLE	4
	(Check One)	OWNERSHIP		STATUS	TO THE PUBLIC	
	🗌 District 🔲 Building	🕅 Public Public Acqui		C Occupied	Yes:	
-	X Site Structure	Derivate In P	rocess Ig Considered	Unoccupied	Restricted	
- {	🗌 Object			Preservation worl		
ר נ	PRESENT USE (Check One or M	fore as Appropriate)		4	<u></u>	-
<b>&gt;</b>		overnment 🗌 Park		] Transportation	D Commente	1
د		dustrial 📋 Private Res		Other (Specify)	CITTON Y	
-	Educational Mi	ilitary 🗌 Religious useum 🦳 Scientific	<u></u> <u>R</u>	uins		
				RI RI	ECEIVED	E
	OWNER'S NAME:			in-l	1 2 1975	-8
	City of Santa F	е		FE	B191975	P
	City Hall			1 de la	- 101	131
- n	CILY HALL CITY OR TOWN:	*****	STATE:		NATIONAL REGISTER	$\mathbb{C}A$
	Santa Fe	·····	New	Mexico	- 25%	/
2200000000	LOCATION OF LEGAL DESC			<u></u> Z		
	Santa Fe County					COUNTY
ļ	STREET AND NUMBER:	01011 0 011100				NTY
	CITY OR TOWN:					"
	CITT OR TOWN:		STATE		CODE	
	Santa Fe		Ne	w Mexico	35	
	REPRESENTATION IN EXIST	ING SURVEYS	IIG			
	TITLE OF SURVEY:	inter of culture l			11	ENTRY
ł	DATE OF SURVEY: 3/1/	<u>ister of Cultural</u> 72 □ Federo	Propertie X State		Local	
-	DEPOSITORY FOR SURVEY RE	CORDS:			=	NUMB
	State Planning	Office		·		RY NUMBER
f	UNITED AND NOMBER:					<b>6</b> ] ] i
	200 W. DeVarga	S				
	200 W. DeVarga	S	STATE:		CODE	

S
m
m
z
S
刀
n
-
0
z
S

CONDITION				(Check One)		
	Excellent	Good	🗌 Fair	Deteriorated	Ruins 🕅	Unexposed
CONDITION	{	(Check Or	ne)		(Che	ock One)
	🔀 Alter	ed	Unaltered	I	Moved	🕅 Original Site

At present, the remains of Fort Marcy consist only of mounds of earth several feet high tracing the outline of the original adobe foundations. Also visible are indentations of the ditch which formed part of the defensive works. Recently, cars have driven into the center of the fort and have formed a dirt road in so doing.

Originally, the fort was constructed in an irregular star shape. The numerous adobe walls were nine feet high and five feet thick. Around these walls ran a ditch eight feet deep and enclosed an area 270 feet by 80 feet. A log building in the compound was to serve as a powder magazine and a log blockhouse was built east of the gate for additional defense.

In 1969, the City of Santa Fe purchased the Fort Marcy area from the Prince family of Santa Fe. Presently, the city plans to turn the land into a recreational area. (Warranty Deed enclosed).



11.16 2 35

2 0 0100

100 51.00 E

11 21

PERIOD (Check One or More as A	Appropriate)		
Pre-Columbian	16th Century	18th Century	20th Century
15th Century	17th Century	🔀 19th Century	
SPECIFIC DATE(S) (If Applicabl	e and Known) 1846		
AREAS OF SIGNIFICANCE (Che	ck One or More as Appropriat	e)	
Abor iginal - ,	Education 👔 👘	- Political	Urban Planning
Prehistoric	Engineering	Religion/Phi-	, 🕅 Other (Specify)
[] Historic	🔲 Industry	losophy	Ruins
			1111
	Landscape	Sculpture	· · · · · · · · · · · · · · · · · · ·
🗋 Art	Architecture	Social/Human-	
Commerce	Literature	itarian	
Communications	🔀 Military	Theater	
Conservation	Music	Transportation	

On August 19, 1846, one day after officially accepting the peaceful surrender of New Mexico from Acting Governor Juan Bautista Vigil y Alarid, Brigadier General Stephen Watts Kearny ordered Lieutenants William H. Emory and Jeremy F. Gilmer to reconnoiter the city to determine the best location for a fort. They selected the obvious location which, as Lieutenant Emory described it, was "the only point which commands the entire town and which itself is commanded by no other." On August 23 work started on the fort, and in a report to Washington, Kearny suggested that it be named for William L. Marcy, secretary of war.

S

Z

0

-

C

2

S

Z

ш

لنا

S

The fort was constructed in an irregular star shape "with adobe walls nine feet high and five feet thick." These walls were surrounded by a ditch 8 feet deep and enclosed an area 270 feet by 80 feet. A log building in the compound was to serve as a powder magazine and a log blockhouse was built east of the gate for additional defense. Barracks, corrals and other facilities were located adjacent to the PALACE OF THE GOVERNORS as they had been under Spain and Mexico.

Inspecting the military facilities of Santa Fe in 1853, Colonel J. K. F. Mansfield wrote: "This the only real fort in the territory....It is well planned and controls a city of about 1,000 population. The troops do not occupy this fort, but it can be occupied at short notice."

With U. S. authority firmly fixed in New Mexico, Fort Marcy on the hill was neglected and its name came to be applied to the military post which took shape north of the Plaza, ultimately covering the area now bounded by Federal Place and Washington, Palace, and Grant avenues. The 17 acres of land of the old Fort Marcy reservation were transferred to the Department of the Interior in 1891 and sold at public auction to L. Bradford Prince. The ruins of the fort and the land surrounding them were sold to the city of Santa Fe in 1969. The downtown Fort Marcy was abandoned by the army in 1894.

9. MAJOR BIBLIOGRAPHICAL REFERENCES	
Emory, W. H. Notes of a Milita	ry ReconnoissanceU.S. Senate,
Exec. Doc. No. 7, 30th Cong., Gilmer, Jeremy F. "Map of Sant	lst Sess., 1848.
. "Plan of Fort & Block	House constructed at Santa Fe,
New Mexico," 1846.	
The Historic Santa Fe Foundatio	on. <u>Old Santa Fe Today</u> , 1972.
The Rydal Press, 1952	New Mexico 1846-1868. Santa Fe:
L. Bradford Prince Papers, Stat	e Records Center, Santa Fe, New
Mexico. (See Continuation	Sheet)
10. GEOGRAPHICAL DATA	LATITUDE AND LONGITUDE COORDINATES
DEFINING A RECTANGLE LOCATING THE PROPERTY	O DEFINING THE CENTER POINT OF A PROPERTY OF LESS THAN TEN ACRES
CORNER LATITUDE LONGITUDE	LATITUDE LONGITUDE
NW n35°41 · 29 · W105 55 · 58 ·	Degrees Minutes Seconds   Degrees Minutes Seconds   "
NE n35° 41 · 29 · w105 55 · 40 ·	
se n35 41 19 w105 55 40	Primer C22
SW 135º 41 · 19 · 10105 55 · 58 ·	A A A A A A A A A A A A A A A A A A A
LIST ALL STATES AND COUNTIES FOR PROPERTIES OVER	
STATE: CODE	COUNTY CODE
STATE: CODE	
	EFB19191
STATE: CODE	
STATE: CODE	COUNTY: REGISTER
;	
II. FORM PREPARED BY	c
James H. Purdy, Archivist I	Ο
ORGANIZATION	
State Records Center & Archive	s   1-3-73 -
404 Montezuma Street	Z
CIT ( OR TOWN:	STATE CODE S
I2. STATE LIAISON OFFICER CERTIFICATION	New Mexico
As the designated State Liaison Officer for the Na-	All a state of the All All and a state
tional Historic Preservation Act of 1966 (Public Law	I hereby certify that this property is included in the National Register.
89-665), I hereby nominate this property for inclusion	National Register.
in the National Register and certify that it has been evaluated according to the criteria and procedures set	( A Tuperformer
forth by the National Park Service. The recommended	Chief, Office of Archeology and Historic Preservation
level of significance of this nomination is:	
National State Local	a strate 4/14/75 the second second
Think (1) Marken	Date
Name	ATTEST:
Stt 11th of the	, NIA
Title Once provide Trumme Office	1 Allhuted
	Keeper of The National Register
Date 3-3/-75	Date / NFR 10 1975

Form	10-300a
(July	1969)

## UNITED TATES DEPARTMENT OF THE INTERIOR NATIONAL PARK SERVICE

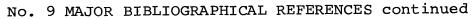
## NATIONAL REGISTER OF HISTORIC PLACES

INVENTORY - NOMINATION FORM

(Continuation Sheet)


λTE	
New Mexico	
COUNTY	
Santa Fe	
FOR NPS USE ONL	Y.
ENTRY NUMBER	DATE
	1 4 1975
0781 D.	

(Number all entries)



Santa Fe New Mexican, October 24, 1891.


Twitchell, Ralph E. The Story of the Conquest of Santa Fe and the Building of Old Fort Marcy, 1923.



No. 10 Geographical Data continued.

UTM References

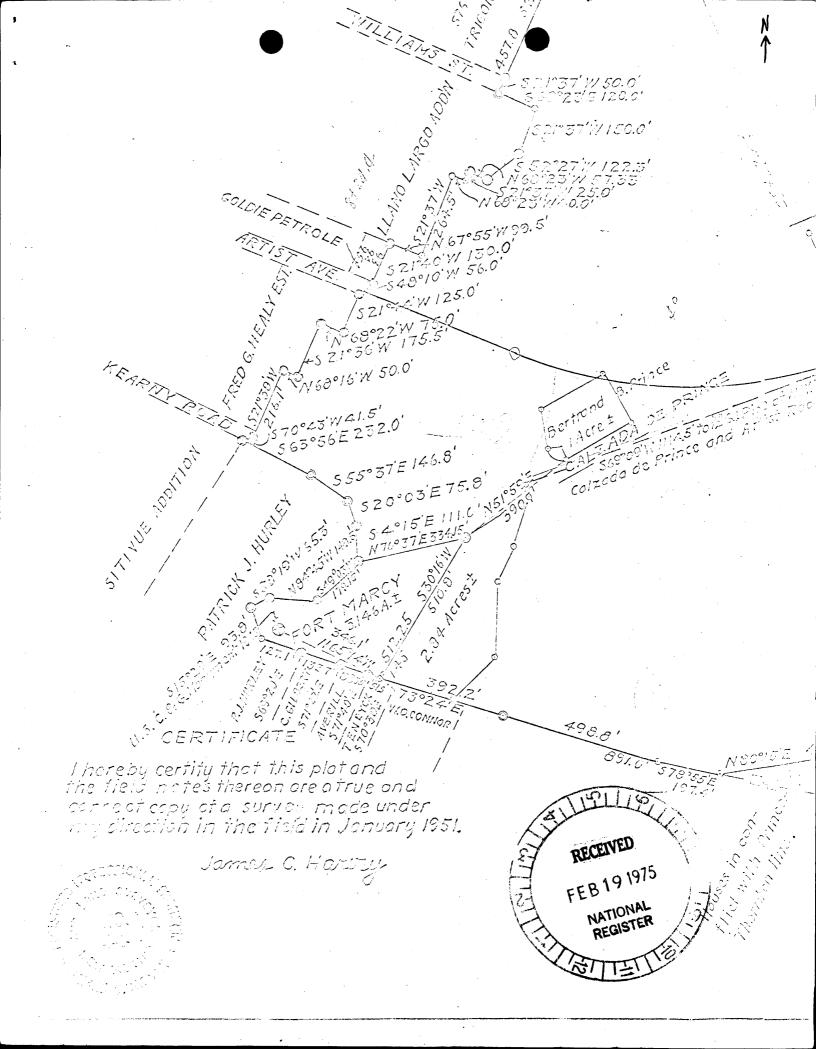
Α	1 3	4 1 5 6 3 0	3949890		4 1 6 0 9 0	3949890
	Zone	Easting	Northing	Zone	Easting	Northing
С	1 3	416090	3949600	D <u>1 3</u>	415630	3949600



Rev. 7-72	NATIONAL PARK SERVICE		New Mexico			
	NATIONAL REGISTER O	F HISTORIC PLA		COUNTY		
	PROPERTY		-	Santa Fe FOR NPS USE	<u></u>	
			Ļ	h		
	(Type all entries - attach	to or enclose with a	nap)	ENTRY NUMBER	AHR 14 197	
1. NAME						
COMMON:	Fort Marcy Ruins				······	
AND/OR H	ISTORIC:					
2. LOCATION			,			
STREET A	ND NUMBER: Above Hi	llside Avenu	ae: 600	yards NE of t	che	
	Palace o	f the Goverr	ors			
CITY OR T	OWN:					
	Santa Fe					
STATE:	Santa Fe	CODE	COUNTY:		CODE	
	New Mexico	соре 35		ta Fe	CODE 049	
3. MAP REFE	New Mexico			ta Fe		
	New Mexico	35	Sant	1111		
3. MAP REFE	New Mexico RENCE	35 e Papers, St	Sant	corde Venter	049	
3. MAP REFE	New Mexico RENCE L. Bradford Princ	35 e Papers, St	Sant	corde Venter	049	
3. MAP REFE SOURCE: SCALE: DATE:	New Mexico RENCE L. Bradford Princ Archives, 404 Mon Unknown 1903	35 e Papers, St	Sant	corde Venter	049	
3. MAP REFE SOURCE: SCALE: DATE:	New Mexico RENCE L. Bradford Princ Archives, 404 Mon Unknown 1903	35 e Papers, St	Sant	corde Venter	049	
3. MAP REFE SOURCE: SCALE: DATE: 4. REQUIREM TO BE INC	New Mexico RENCE L. Bradford Princ Archives, 404 Mon Unknown 1903 ENTS LUDED ON ALL MAPS	35 e Papers, St tezuma, Sant	Sant	corde Venter	049	
3. MAP REFE SOURCE: SCALE: DATE: 4. REQUIREM TO BE INC 1. Pri	New Mexico RENCE L. Bradford Princ Archives, 404 Mon Unknown 1903 ENTS LUDED ON ALL MAPS operty broundaries where require	35 e Papers, St tezuma, Sant	Sant	Corde Venter	049 7 20 197	
3. MAP REFE SOURCE: SCALE: DATE: 4. REQUIREM TO BE INC 1. Pri 2. No	New Mexico RENCE L. Bradford Princ Archives, 404 Mon Unknown 1903 ENTS LUDED ON ALL MAPS operty broundaries where require rth arrow.	35 e Papers, St tezuma, Sant	Sant	RECEIVE	049 7 20 19/	
3. MAP REFE SOURCE: SCALE: DATE: 4. REQUIREM TO BE INC 1. Pri 2. No	New Mexico RENCE L. Bradford Princ Archives, 404 Mon Unknown 1903 ENTS LUDED ON ALL MAPS operty broundaries where require	35 e Papers, St tezuma, Sant	Sant	Corde Venter	049 7 20 19/	

•

-



Form No. 10-301 Rev. 7-72	UNITED STATES DEPARTMENT OF NATIONAL PARK SERV		R	state New Mexico	
	NATIONAL REGISTER OF HISTORIC PLACES		COUNTY		
				Santa Fe	
	PROPERTY MAP FORM			FOR NPS USE ON	ILY
	(Type all entries - attach to or en	close with	nap)	ENTRY NUMBER	PR 1 4 1975
1. NAME					
COMMON:	Fort Marcy Ruins				
AND/OR HI	STORIC:				
2. LOCATION			,		
STREET AN	Palace of the			yards NE of th	le
CITY OR TO	······································				
	Santa Fe				
STATE:		CODE	COUNTY:		CODE
	New Mexico	35	Sa	nta Fe	049
3. MAP REFE					
SOURCE:	Capitol Buildings Imp:	rovem er	nt Comm	ission Files,	
	State Records Center				nta Fe,
SCALE:	1  inch = 300  feet			10V	
DATE:	1951				
4. REQUIREM	ENTS			RECEIVED	N N
TO BE INCI	LUDED ON ALL MAPS		13	Ruch	- Tol
1. Pro	perty broundaries where required.		+	FEB 19 1975	100
2. Nor	th arrow.			T FEB .	
3. Lat	itude and longitude reference.			NATIONAL NATIONAL	
	U.	S. GOVERNMENT	PRINTING OF	FICE : A 87 6 . 1 BECH	1
				Vm r	
				Varies V	ar i chi

Tract of LAND SURVEYED FOR W.B. Prince - 1951 STATE RECORDS CENTER SANTA FE, NEW MEX. 87501

?

Ì

