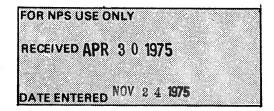


> UNITED STATES DEPARTMENT OF THE INTERIOR NATIONAL PARK SERVICE

## NATIONAL REGISTER OF HISTORIC PLACES PROPERTY PHOTOGRAPH FORM



#### SEE INSTRUCTIONS IN HOW TO COMPLETE NATIONAL REGISTER FORMS TYPE ALL ENTRIES -- ENCLOSE WITH PHOTOGRAPH

## 1 NAME

HISTORIC


Steilacoom Historic District

2	LOCATION			
	CITY, TOWNVICINITY OFVICINITY OF	county Pierce	state Washington	
3	PHOTO REFERENCE			······
	PHOTO CREDIT Lee Merrill	date of photo June 1971		
	NEGATIVE FILED AT Steilacoom Historical Museum			
.4	IDENTIFICATION			
	bescribe view, direction, etc. if district, give building name & street Barber Home View from the northwest Map key I		ΡΗΟΤΟ ΝΟ	
			INT: 2983-75	



> UNITED STATES DEPARTMENT OF THE INTERIOR NATIONAL PARK SERVICE

## NATIONAL REGISTER OF HISTORIC PLACES PROPERTY PHOTOGRAPH FORM



### SEE INSTRUCTIONS IN HOW TO COMPLETE NATIONAL REGISTER FORMS TYPE ALL ENTRIES -- ENCLOSE WITH PHOTOGRAPH

## 1 NAME

HISTORIC


Steilacoom Historic District

2 LOCATION			
CITY.TOWN Steilacoom	VICINITY OF	county Pierce	state Washington
<b>3 PHOTO REFEREN</b>	CE		
PHOTO CREDIT Lee Merrill NEGATIVE FILED AT Steilacoom His	torical Museum	DATE OF PHOTO June 1971	
<b>4</b> IDENTIFICATION			
Describe view. Direction, etc. if i Clausen Home View from the Map key II	DISTRICT, GIVE BUILDING NAME & STREET		ΡΗΟΤΟ ΝΟ
			INT: 2983-75



> UNITED STATES DEPARTMENT OF THE INTERIOR NATIONAL PARK SERVICE

## NATIONAL REGISTER OF HISTORIC PLACES PROPERTY PHOTOGRAPH FORM



### SEE INSTRUCTIONS IN HOW TO COMPLETE NATIONAL REGISTER FORMS TYPE ALL ENTRIES -- ENCLOSE WITH PHOTOGRAPH

# 1 NAME

HISTORIC

Steilacoom Historic District

-	-			
2	LOCATION			
	CITY, TOWNVICINITY OFVICINITY OF	county Pierce	state Washington	
3	PHOTO REFERENCE			
	PHOTO CREDIT Jacob Thomas NEGATIVE FILED AT Washington State Parks & Recreatio	DATE OF PHOTO March 1975		
.4	IDENTIFICATION			
	bescribe view, direction, etc. if district, give Building NAME & McCutcheon Home View from the northeast Map key III	STREET	ΡΗΟΤΟ ΝΟ	
			INT: 2983-75	



#### UNITED STATES DEPARTMENT OF THE INTERIOR NATIONAL PARK SERVICE

## NATIONAL REGISTER OF HISTORIC PLACES PROPERTY PHOTOGRAPH FORM

FOR NPS USE OF	NLY	
RECEIVERAPR 3	0 1975	
DATE ENTERED	NOV 2 4 19	75

### SEE INSTRUCTIONS IN HOW TO COMPLETE NATIONAL REGISTER FORMS TYPE ALL ENTRIES -- ENCLOSE WITH PHOTOGRAPH

Υ.

## 1 NAME

HISTORIC


Steilacoom Historic District

2	CITY, TOWNVICINITY OF Steilacoom	county Pierce	state Washington
_		110100	Mashington
3	PHOTO REFERENCE		
	PHOTO CREDIT Patricia J. Laughlin NEGATIVE FILED AT Steilacoom Historical Museum	date of photo March 1971	
.4	IDENTIFICATION		
	bescribe view, direction, etc. if district, give building NAME & STREET Captain Black Home View from the northeast Map key IV		ΡΗΟΤΟ ΝΟ



> UNITED STATES DEPARTMENT OF THE INTERIOR NATIONAL PARK SERVICE

## NATIONAL REGISTER OF HISTORIC PLACES PROPERTY PHOTOGRAPH FORM



### SEE INSTRUCTIONS IN HOW TO COMPLETE NATIONAL REGISTER FORMS TYPE ALL ENTRIES -- ENCLOSE WITH PHOTOGRAPH

ME

HISTORIC


Steilacoom Historic District

2 LOCATION				
CITY.TOWN Steilacoom		county Pierce	state Washington	
<b>3 PHOTO REFERENCE</b>				
PHOTO CREDIT Jacob Thomas NEGATIVE FILED AT Washington State Pa	arks & Recreation Commi	DATE OF PHOTO March 1975	5	
4 IDENTIFICATION				
bescribe view, direction, etc. if district Whyte House View from the west Map key V	, GIVE BUILDING NAME & STREET		ΡΗΟΤΟ ΝΟ	
			INT: 2983-75	



> UNITED STATES DEPARTMENT OF THE INTERIOR NATIONAL PARK SERVICE

## NATIONAL REGISTER OF HISTORIC PLACES PROPERTY PHOTOGRAPH FORM



#### SEE INSTRUCTIONS IN HOW TO COMPLETE NATIONAL REGISTER FORMS TYPE ALL ENTRIES -- ENCLOSE WITH PHOTOGRAPH

## 1 NAME

HISTORIC

Steilacoom Historic District

2 LOCATION				
CITY.TOWN Steilacoom	VICINITY OF	county Pierce	state Washington	
31 PHOTO REFERENCE	5			
PHOTO CREDIT Patricia J. Laughlin NEGATIVE FILED AT Steilacoom Historica		date of photo March 1971		
4 IDENTIFICATION				
bescribe view, direction, etc. if district, o Railroad Station View from the west Map key VI	GIVE BUILDING NAME & STREET		ΡΗΟΤΟ ΝΟ	
			NT: 2983-75	



#### UNITED STATES DEPARTMENT OF THE INTERIOR NATIONAL PARK SERVICE

## NATIONAL REGISTER OF HISTORIC PLACES PROPERTY PHOTOGRAPH FORM

FOR NPS USE	ONLY
RECEIVERAPR	0.0.107E
HECEIVELAPK	9 0 19/0
DATE ENTERED	NOV 2 4 1975


#### SEE INSTRUCTIONS IN HOW TO COMPLETE NATIONAL REGISTER FORMS TYPE ALL ENTRIES -- IENCLOSE WITH PHOTOGRAPH

# NAME

HISTORIC


Steilacoom Historic District

LOCATION		
CITY. TOWNVICINITY OF	county Pierce	state Washington
PHOTO REFERENCE		
PHOTO CREDIT Jacob Thomas NEGATIVE FILED AT Washington State Parks & Recreation Commi	DATE OF PHOTO March 1975	
IDENTIFICATION		
bescribe view, Direction, etc. if District, Give Building NAME & STREET Bair's Drugstore View from the southeast Map key VII		PHOTO NO



#### UNITED STATES DEPARTMENT OF THE INTERIOR NATIONAL PARK SERVICE

## NATIONAL REGISTER OF HISTORIC PLACES PROPERTY PHOTOGRAPH FORM



### SEE INSTRUCTIONS IN HOW TO COMPLETE NATIONAL REGISTER FORMS TYPE ALL ENTRIES -- ENCLOSE WITH PHOTOGRAPH

1 NAME
--------

HISTORIC

Steilacoom Historic District

AND/OR COMMON

<u> </u>	
2 LOCATION	
CITY, TOWN	VICINITY OF

Steilacoom	Pierce	Washington	
<b>3 PHOTO REFERENCE</b>			
PHOTO CREDIT	DATE OF PHOTO		
Jacob Thomas	March 197	5	

COUNTY

NEGATIVE FILED AT

Washington State Parks & Recreation Commission

# **IDENTIFICATION**

DESCRIBE VIEW, DIRECTION, ETC. IF DISTRICT, GIVE BUILDING NAME & STREET


E.R. Rogers House View from the west Map key VIII PHOTO NO

STATE



> UNITED STATES DEPARTMENT OF THE INTERIOR NATIONAL PARK SERVICE

### NATIONAL REGISTER OF HISTORIC PLACES PROPERTY PHOTOGRAPH FORM



SEE INSTRUCTIONS IN HOW TO COMPLETE NATIONAL REGISTER FORMS TYPE ALL ENTRIES -- ENCLOSE WITH PHOTOGRAPH

1	NAME
---	------

HISTORIC

Steilacoom Historic District

``
-



> UNITED STATES DEPARTMENT OF THE INTERIOR NATIONAL PARK SERVICE

### NATIONAL REGISTER OF HISTORIC PLACES PROPERTY PHOTOGRAPH FORM

FOR NP	S USE (	ONLY			
RECEIV		R 3 0	1975		
HECEIV	ED m	~ • •	101 0		
DATE E	NTEREC	) NI	OV 24	1975	

SEE INSTRUCTIONS IN HOW TO COMPLETE NATIONAL REGISTER FORMS TYPE ALL ENTRIES -- ENCLOSE WITH PHOTOGRAPH

NAMI
------

HISTORIC

Steilacoom Historic District

-			
2	LOCATION		
	CITY. TOWNVICINITY C	Pierce	state Washington
3	PHOTO REFERENCE		
	PHOTO CREDIT Jacob Thomas NEGATIVE FILED AT Washington State Parks & Recrea	DATE OF PHOTO March 1975 tion Commission	
.4	IDENTIFICATION		
	bescribe view, direction, etc. if district, give building nat Commercial Street		ΡΗΟΤΟ ΝΟ
	View to the northeast from the Map key X	intersection of Wilkes and	Commercial Streets
		1	NT: 2983-75



#### UNITED STATES DEPARTMENT OF THE INTERIOR NATIONAL PARK SERVICE

## NATIONAL REGISTER OF HISTORIC PLACES PROPERTY PHOTOGRAPH FORM

FOR NPS USE ONL	Y .	
RECEIVEDAPR 3	0 1975	
DATE ENTERED	NOV 2 4 1975	

#### SEE INSTRUCTIONS IN HOW TO COMPLETE NATIONAL REGISTER FORMS TYPE ALL ENTRIES -- ENCLOSE WITH PHOTOGRAPH

## NAME

HISTORIC

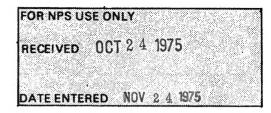
Steilacoom Historic District

2 LOCATION		
CITY, TOWNVICINITY OFVICINITY OF	COUNTY Pierce	state Washington
<b>3 PHOTO REFERENCE</b>		
PHOTO CREDIT Patricia J. Laughlin NEGATIVE FILED AT Steilacoom Historical Museum	date of photo March 1971	
4 IDENTIFICATION		
bescribe view, direction, etc. if district, give building NAME & STREET Miles West Home View from the south Map key XI		ΡΗΟΤΟ ΝΟ
	1	NT: 2983-75



> UNITED STATES DEPARTMENT OF THE INTERIOR NATIONAL PARK SERVICE

## NATIONAL REGISTER OF HISTORIC PLACES PROPERTY PHOTOGRAPH FORM



#### SEE INSTRUCTIONS IN HOW TO COMPLETE NATIONAL REGISTER FORMS TYPE ALL ENTRIES ENCLOSE WITH PHOTOGRAPH

## 1 NAME

HISTORIC

Steilacoom Historic District

2 LOCATION			
CITY, TOWN	VICINITY OF	COUNTY	STATE
Steilacoom		Pierce	Washington
<b>3 PHOTO REFERENCE</b>			
PHOTO CREDIT		DATE OF PHOTO	
Jacob Thomas		September 1975	
NEGATIVE FILED AT			
Washington State Pa	rks & Recreation Commiss	ion	
4 IDENTIFICATION			
DESCRIBE VIEW, DIRECTION, ETC. IF DISTRIC	T, GIVE BUILDING NAME & STREET		PHOTO NO.
Probably built in the 1870	's, this house is one of	several that	1 of 4
Probably built in the 1870 have been modified almost	beyond recognition.		(Supplemental)
			(Suppremental)



> UNITED STATES DEPARTMENT OF THE INTERIOR NATIONAL PARK SERVICE

## NATIONAL REGISTER OF HISTORIC PLACES PROPERTY PHOTOGRAPH FORM

FOR NPS	USE ONL	1		
	V162.00 MA			
RECEIVED	UC1 2	4 1975		
HECEIVEL	<b>,</b>			
DATE ENT	EBED MU	2419	73	

SEE INSTRUCTIONS IN HOW TO COMPLETE NATIONAL REGISTER FORMS TYPE ALL ENTRIES ENCLOSE WITH PHOTOGRAPH

## 1 NAME

HISTORIC

Steilacoom Historic District

AND/OR COMMON

2	LOC	ATI	ON
---	-----	-----	----

city, town	VICINITY OF	COUNTY	state
Steilacoom		Pierce	Washington

# **3 PHOTO REFERENCE**

PHOTO CREDIT

Jacob Thomas

DATE OF PHOTO September 1975

NEGATIVE FILED AT

Washington State Parks & Recreation Commission

# **IDENTIFICATION**

DESCRIBE VIEW, DIRECTION, ETC. IF DISTRICT, GIVE BUILDING NAME & STREET View to the southwest from the intersection of Chambers and Starling Streets. рното NO. 2 of 4 (Supplemental)



> UNITED STATES DEPARTMENT OF THE INTERIOR NATIONAL PARK SERVICE

## NATIONAL REGISTER OF HISTORIC PLACES PROPERTY PHOTOGRAPH FORM

FOR NPS USE	ONLY			
RECEIVED 0	CT 2 4	1975		
DATE ENTERE	n NO	V 2 4	1975	

#### SEE INSTRUCTIONS IN HOW TO COMPLETE NATIONAL REGISTER FORMS TYPE ALL ENTRIES ENCLOSE WITH PHOTOGRAPH

ME

HISTORIC

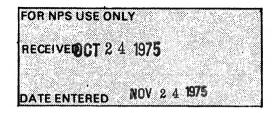
Steilacoom Historic District

2	LOCAT	ION			
	CITY, TOWN	Steilacoom		county Pierce	state Washington
3	рното	REFERENCE			
	PHOTO CREDIT	Jacob Thomas		date of рното September 1975	
	NEGATIVE FILE	DAT Washington State Pa	rks & Recreation C	ommission	
4	IDENTI	FICATION			
	DESCRIBE VIEW	V, DIRECTION, ETC. IF DISTRICT, G	IVE BUILDING NAME & STREET		PHOTO NO.
	View to Streets.	the northwest from t	he intersection of	Rainier and Puyallup	3 of 4 (Supplemental)



> UNITED STATES DEPARTMENT OF THE INTERIOR NATIONAL PARK SERVICE

## NATIONAL REGISTER OF HISTORIC PLACES PROPERTY PHOTOGRAPH FORM



#### SEE INSTRUCTIONS IN HOW TO COMPLETE NATIONAL REGISTER FORMS TYPE ALL ENTRIES ENCLOSE WITH PHOTOGRAPH

## 1 NAME

HISTORIC

Steilacoom Historic District

AND/OR COMMON

LOCAT	IUN		COUNTY	STATE
	Steilacoom		Pierce	Washington
РНОТС	<b>REFERENCE</b>			
PHOTO CREDI	<sup>r</sup> Jacob Thomas		DATE OF PHOTO September 1975	
NEGATIVE FILE		Parks & Recreation (	Commission	

DESCRIBE VIEW, DIRECTION, ETC. IF DISTRICT, GIVE BUILDING NAME & STREET "Cape Cod Cottage" typical of numerous resonably compatible residences built in the historic district since 1925. рното NO. 4 of 4 (Supplemental)