
United States Department of the Interior Heritage Conservation and Recreation Service

National Register of Historic Places Inventory—Nomination Form



Continuation sheet Riverview Terrace District Item number 8B

Page

1

Riverview Terrace

Description:

Riverview Terrace is a residential district located near the center of the area known as Northwest Davenport. The district includes 24 dwellings and a park of approximately 3 acres. It is located along the two blocks of Clay Street which extend northwest along the edge of a bluff, terminating at the southeast corner of the Marycrest College campus.

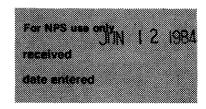
The focal point of the district is Riverview Terrace Park, a shaded expanse of grass that offers an impressive view of west and central Davenport, the Mississippi River, and Rock Island, Illinois. The district's houses are located to the west, north and east of the park, most being on the stretch of Clay west of Washington Street.

The effective "entrance" to the district is at its east end, at the intersection of Clay, 16th and Fillmore Streets. This entrance is marked by the Italian Villa-style Hoffman house (1401 Clay), which sits on its own "promontory" well above street level at the far eastern edge of the park. At this point, the north side of Clay Street is steeply-rising, heavily wooded ground known as Marquette Heights, which gradually levels off to the west. Facing the park, as one proceeds west along Clay St., are several large houses, including two Georgian Revival dwellings. Beyond the park, Clay Street retains its original brick paving, and houses here are smaller and date primarily from the early 20th century. They include large versions of the "American Foursquare" and a variety of Craftsman-style dwellings, all oriented toward Clay Street. The exception is the J.M.D Burrows House, an imposing Italianate dwelling built in 1856; it faces south, with a giant portico offering an excellent view of the city and river below.

The Riverview Terrace Park district reads as a distinguishable entity through its blufftop location and orientation around Riverview Terrace Park. Its western edge is clearly defined by the terminus of Clay Street, and its southern boundary by the bluff itself. The eastern end is defined by the steep, curving rise of Clay Street out of the rectilinear grid of the city below. North of the district, where the streets resume the grid pattern, is Marycrest College and the extensive late 19th century working class neighborhood of northwest Davenport. Two properties, the Struck (1645 W. 12th) and Max Petersen (Marycrest College) houses, are historically associated with the Riverview Terrace district, and originally were physically associated as well. They are now set apart from the district by intervening institutional structures of Marycrest College, and thus cannot

United States Department of the InteriorNational Park Service

National Register of Historic Places Inventory—Nomination Form



Continuation sheet Riverview Terrace District

Item number

88

Page 2

be included within the district's boundaries.

Significance:

The Riverview Terrace district is locally significant as one of several residential districts in Davenport that developed with public parks as their focal points around the turn of the century. Although small, Riverview Terrace contains a number of architecturally distinguished dwellings, including some of the city's finest examples of Italianate and Georgian/Federal Revival. Of additional historical interest is the fact that several residents were members of entrepreneurial families who originally lived in the Hamburg area, the address of choice for well-to-do German-Americans in the city during most of the 19th century.

The earliest development of the Riverview Terrace area is credited to merchant J.M.D. Burrows, whose "Clifton", a distinguished blend of Tuscan Italianate and Greek Revival, was built in 1856. The Burrows house remained alone on its bluff-edge site, as far as is known, until the 1880's. At that time, two Italianate residences were built nearby, each on its own imposing site. One (the Hoffman house, 1401 Clay) was designed in the Villa style, with gabled roofs and a tower in one of the re-entrant angles. The Henry Petersen House (1012 Marquette) featured a high hipped, almost mansard, roof as well as a three-stage tower, a combination popular for houses in this style at the time.

Gradually, more houses were built along the bluffs here, for families such as the Petersens, Schrickers, Muellers and Strucks. These names were prominent in Davenport's 19th century commercial and industrial development; members of these German-American families dominated such enterprises as wholesale and retail merchandising (Petersen), lumber milling (Mueller), banking (Struck), and pearl button manufacture (Schricker). Their entrepreneurial success was reflected in the new houses, designed by various local architects. A late Queen Anne style was favored by Max Petersen (Marycrest College) and Alfred Mueller. The Schrickers, building somewhat later, financed distinguished dwellings in the Georgian/Federal Revival style that was locally fashionable at the turn of the century. Most idiosyncratic of the group was Kuno Struck's house (1645 W. 12th), an enormous brick and stone structure of Jacobethan inspiration. designed by the local architectural firm of Clausen & Clausen. This firm was also responsible for the Max Petersen and Selma Schricker houses. J.C. Schricker house was designed by Gustav Hanssen, also of Davenport.

This new construction coincided with the city's acquisition in 1894 of approximately three acres east of "Clifton", which was named "Lookout

United States Department of the InteriorNational Park Service

National Register of Historic Places Inventory—Nomination Form

For NPS use only
JUN | 2 1984
Facelived

date entered

Continuation sheet Riverview Terrace District

Item number

8в

Page 3

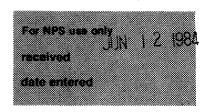
Park." It was one of two blufftop parks acquired by the city in the mid-1890's, as part of larger program of park development and city beautification begun with establishement of Central Park the previous decade. Unlike the area around Prospect Park, however, which developed almost exclusively as a district of large, fashionable residences, Lookout Park eventually included construction on a more modest scale, exemplified in the foursquare and Craftsman houses that today dominate the west end of Clay Street.

The park was renamed "Riverview Terrace" shortly after 1900.

All of the buildings in the District except for 1404 Clay, 1456 Clay and 1518 Clay are more than 50 years of age and are, therefore, rated A or B structures.

United States Department of the InteriorNational Park Service

National Register of Historic Places Inventory—Nomination Form



Continuation sheet Riverview Terrace District

Item number

Page⁴

Riverview Terrace Historic District

Verbal Boundary Description

Beginning at the north corner of W. 10th St. and Fillmore; then northwest to the 150-foot contour line which runs below Riverview Terrace and properties to the west; west along this line to a point below the southwest corner of the Clifton Hill Second Addition; north to Clay Street; east on Clay Street to southwest corner Lot 7 in the Clifton Hill Second Addition; north to alley; east along alley to Washington Street; south on Washington Street to northwest corner of property at 1446 Clay Street; then east along rear property lines of properties facing onto Clay Street from the north; east along north property line of property at 1010 Marquette, and of property at 1012 Marquette; then south along east property line of 1012 Marquette to Clay Street; then northwest along Clay Street to intersection of Fillmore and Clay Streets; then south on Fillmore to intersection with W. 10th Street (point of beginning).

UTM References:

- A 15/700720 4600280
- B 15/700860 4600160
- C 15/700720 4600110
- D 15/700420 4600150
- E 15/700440 4600260

Acreage 15.21

DAVENPORT SURVEY 1982

DISTRICT: Riverview Terrace

Street: Clay

Map # 7

Street #: 1401

Classification: A

Site# 82-10-CV-1401

Owner: Donald L. Sloat

1401 Clay St.

Davenport IA 52804

Title Holder: Same

Photo Reference: 1743-7,8

Street #: 1404

Classification: C

Site# 82-10-CV-1404

Owner: Kenneth J. Goldsberry & Wife

1404 Clay Street Davenport IA 52804

Title Holder: Same

Photo Reference: 1733-31

Street #: 1430

Classification: A

Site# 82-10-CV-1430

Owner: Diocese of Davenport

2706 Gaines St.

Davenport IA 52804

Title Holder: Same

-control objection - every at extent the source

Photo Reference: 1733-30

Street #: 1436

Classification: A

Site# 82-10-CV-1436

Owner: James G. Helfter

1436 Clay St.

Davenport IA 52804

Title Holder: Same

Photo Reference: 1665-8

DAVENPORT SURVEY 1982

DISTRICT: Riverview Terrace

Street: Clay

Map# 7

Street: 1446

Classification: A

Site# 82-10-CV-1446

Owner: G. Glenn Rotherman

1446 Clay St.

Davenport IA 52804

Title Holder: Same

Photo Reference: 1665-79

Street#: 1456

Classification: C

Site# 82-10-CV-1456

Owner: G. Glenn Rotherham

1446 Clay Street

Davenport IA 52804

Title Holder: Same

Photo Reference: 1733-29



Street #: 1502

Classification: A

Site# 82-10-CV-1502

Owner: Marycrest College, Inc.

1607 W. 12th St.

Davenport IA 52804

Title Holder: Same

Photo Reference: 1733-26

Street #: 1503

Classification: B

Site# 82-10-CV-1503

Owner: James B. Rudolph & Wife

1503 Clay Street

Davenport IA 52804

Title Holder: Same

Photo Reference: 1733-27



DAVENPORT SURVEY 1982

DISTRICT: Riverview Terrace

Street: Clay

Map # 7

Street #: 1510

Classification: B


Site# 82-10-CV-1510

Owner: Earl C. Bertram & Wife

1510 Clay Street Davenport IA 52804

Title Holder: Same

Photo Reference: 1733-25



Street #: 1511

Classification: B

Site# 82-10-CV-1511

Owner: Carl M. Fiedler & Wife

1511 Clay Street Davenport IA 52804

Title Holder: Same

Photo Reference: 1733-23



Street#: 1512

Classification: B


Site# 82-10-CV-1512

Owner: Richard G. & Margaret J. Legg

1512 Clay Street Davenport IA 52804

Title Holder: Same

Photo Reference: 1733-24



Site# 82-10-CV-1519

Street #: 1519

Owner: William A. Gaertnier & Wife

1519 Clay Street Davenport IA 52804

Title Holder: Same

Photo Reference: 1733-22



DAVENPORT SURVEY 1982

DISTRICT: Riverview Terrace

STREET: Clay

Map # 7

Street #: 1518

Classification: C

Site# 82-10-CV-1518

Owner: Ethel E. Struve

1518 Clay Street Davenport IA 52804

Title Holder: Same

Photo Reference: 1733-21



Street #: 1522

Classification: B

Site# 82-10-CV-1522

Owner: Lucille A. Mahieu

1522 Clay Street Davenport IA 52804

Title Holder: Same

Photo Reference: 1733-20



Classification: B

Classification: A

Owner: Marycrest College, Inc.

1607 W. 12th St.
Davenport IA 52804

Title Holder: Same

Street #: 1532

Photo Reference: 1733-15



Site# 82-10-CV-1533

Owner: Wilma C. Brown

1533 Clay St.

Davenport IA 52804

Title Holder: Same

Street #: 1533

Photo Reference: 1726-7; 1733-19

DAVENPORT SURVEY 1982

DISTRICT: Riverview Terrace

Street: Clay

Map #7

Street #: 1535

Classification: B

Site# 82-10-CV-1535

Owner: Arland S. Scammon & Wife

1535 Clay Street Davenport IA 52804

Title Holder: Same

Photo Reference: 1733-16



Street #: 1539

Classification:

Site# 82-10-CV-1539

Owner: Cora Hasskarl

1539 Clay Street Davenport IA 52804

Title Holder: Same

Photo Reference: 1733-14



DAVENPORT SURVEY 1982

DISTRICT: Riverview Terrace Street: Marquette Map #7

Street #: 1010

Classification: A

Site# 82-10-MU-1010

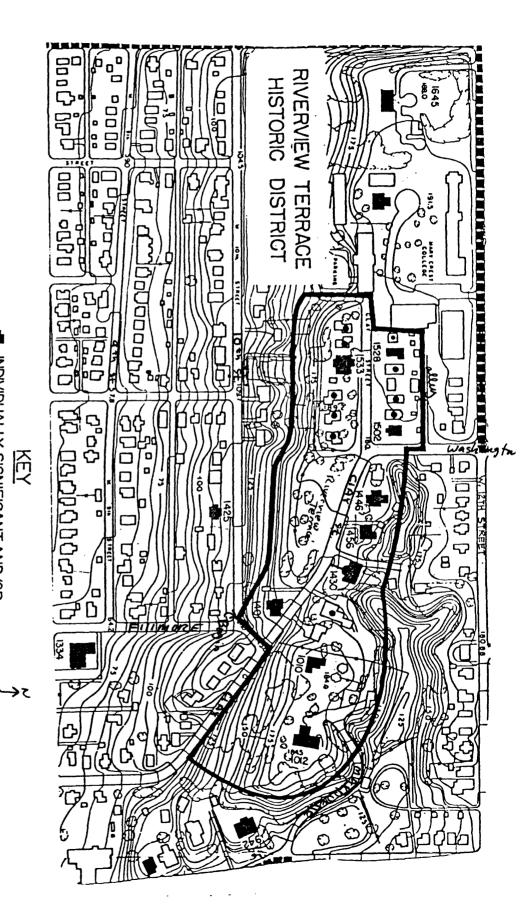
Owner: David J. & Sandra K. Sohr

1010 Marquette

Davenport IA 52804

Title Holder: Same

Photo Reference: 1733-32; 1743-11A



INDIVIDUALLY SIGNIFICANT AND/OR PIVOTAL STRUCTURE

STRUCTURE CONTRIBUTING TO THE SIGNIFICANCE OF AN HISTORIC DISTRICT

Ð

NEUTRAL OR INTRUSIVE STRUCTURE

BOUNDARY OF AREA SURVEYED

DISTRICT BOUNDARIES

Davenport Department of Community Development Iowa Office of Historic Preservation


Dennett, Muessig & Associates, Ltd.

MAP NUMBER 7 SITE #82-10- CV-1502 HISTORIC DISTRICT Riverview Terrace NAME Hugo P. Eckmann House ADDRESS 1502 Clay St.

LEGAL DESCRIPTION Clifton Hill 3rd Add., Blk. 6, Lot 1

ZONE R4D UTM 15/700530 4600260 ACREAGE <1 OWNER Marycrest College, Inc. 1607 W. 12th St. Davenport IA 52804





DESCRIPTION

ARCHITECTURAL STYLE Craftsman

DATE 1922

1-1/2 stories, side gable, roughly square plan with small rectangular bays projecting each side; gabled entrance porch with battered piers on concrete pedestals, asymmetrically placed although entrance itself is centered frame, with narrow clapboard, on rockfaced cement block foundation MATERIALS multiple vertical lights above single-light lower sash; several FENESTRATION occur as triples large triangular brackets, plain vergeboards, projecting rafter FEATURES

ends, large gabled roof dormers ALTERATIONS none of significance

SITE

flat corner lot

ARCHITECTURAL SIGNIFICANCE This house represents one of the most popular versions of the Craftsman style -- a nearly square, 1-1/2 story dwelling with expansive side-gable roof. The frontal symmetry suggested by its central entrance is offset by asymmetrical placement of a gable over the porch, which in turn is repeated in a roof dormer; these two gables thus provide the "double gable" feature so common to houses in this style. Other typical features include "battered" porch posts, use of large triangular eaves brackets, windows grouped in bands, and small, projecting bays on each side. This house is a contributing element in the Riverview Terrace District.

First occupants of this house were Hugo and Hattie HISTORICAL DATA Eckmann, in 1922. Eckmann was sales manager for the W.S. Holbrook Furniture Co.

HISTORICAL SIGNIFICANCE

Davenport City Directories, 1915 thru 1921 SOURCES

ARCHITECTURAL EVALUATION DESIGN excellent STATURE tissue LEVEL OF SIGNIFICANCE local

CONTEXT excellent FABRIC excellent DISTRICT CLASSIFICATION A

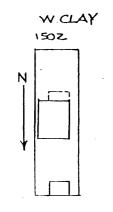
HISTORICAL EVALUATION PRIMARY THEME LEVEL OF SIGNIFICANCE

SECONDARY THEME

NATIONAL REGISTER ELIGIBLE YES

PHOTO ID 1733-26

Martha H. Bowers, Architectural Historian Marlys Svendsen, Historian



SITE #82-10-CV-1502

Page 2

FOR DIVISION OF HISTO	ORIC F	PRESERVATION USE ONLY
I DATE RECEIVED		
2 DATE OF STAFF EVALUATI	ON	
	A ARCHI	TECTURAL B HISTORICAL
ELIGIBLE FOR NAMP		
NOT ELIGIBLE FOR NRHP		
3 NRHP ACTION		
A STATE REVIEW COMM	APP	DISAPP TABLED DATE
B FEDERAL REVIEW	APP []	DISAPP TABLED DATE
4 DHP SOURCES		DET OF ELIGIBILITY
COUNTY RESOURCES		[] R B C
W SHIELD SURVEY		DAVENPORT A/H SURVEY
□ NEHP		
C SPANT		D
5 SUBJECT TRACES		6 PHOTO

SITE #82-10- MU-1010 MAP NUMBER 7
HISTORIC DISTRICT Riverview Terrace
NAME J.H. Gehrmann House
ADDRESS 1010 Marquette St.

LEGAL DESCRIPTION Pt. NE/4 SE/4 Sec.27-78-3 com at NE cor sd SE/4-S 89D40' W604.6" -S 12D 7 1/2' W213.49' to beg- S 62D9' E104'-S 14D31 N12D7 1/2' E 213.21' to beg ACREAGE ap.1 ZONE R6M UTM 15/700760 4600180 OWNER David K. & Sandra Sohr TITLE H 1010 Marquette Davenport IA 52804

DAVENPORT SURVEY 1982



DESCRIPTION

ARCHITECTURAL STYLE English Period DATE 1930 2-1/2 stories, bank construction, side jerkinhead gable roof w/flared eaves and long shed dormers each side; enclosed porch SE corner; garage NW corner MATERIALS frame w/polychrome facebrick (tan, gray, red-brown); wall shingles; "rustic" timber posts 6/1 d.h.s.; also shallow polygonal bay window N side, w/3/6 d.h.s. FENESTRATION central brick chimney with three pots; main entrance at NE corner subsumed under main roof; porch w/timber posts and braces; shingled dormers and gable ends ALTERATIONS wooded lot, sloping steeply to south; elevated well above Clay SITE St., which it overlooks from the north; access via Marquette St., and long

ARCHITECTURAL SIGNIFICANCE The Gehrmann house is one of the most interesting examples of Period Revival in Davenport. Although it draws inspiration from the Tudor Revival of the 1920's and 1930's, the house is more a throwback to the 19th century Shingle Style. Noteworthy are the straightforward use of a variety of materials and the steep roof, which dominates the composition. It covers an unusual corner entrance and is extended in a sweeping curve to encompass the two-car garage on the northwest corner. The overall impression is of a self-contained structure that blends very nicely with its wooded setting.



private drive shared with MU-1012

HISTORICAL DATA

J.H. Gehrmann was the original owner of this house, which was built in 1930 by Tunniclift Construction Co. Total cost was \$13,400 for the frame-and-brick house and garage.

HISTORICAL SIGNIFICANCE

SOURCES City of Davenport Building Permit Files

ARCHITECTURAL EVALUATION

DESIGN excellent STATURE incident

LEVEL OF SIGNIFICANCE local

CONTEXT excellent FABRIC excellent DISTRICT CLASSIFICATION A

HISTORICAL EVALUATION PRIMARY THEME LEVEL OF SIGNIFICANCE

SECONDARY THEME

NATIONAL REGISTER ELIGIBLE yes

PHOTO ID 1733-32, 1743-11A

Martha H. Bowers, Architectural Historian

Marlys Svendsen, Historian

FOR DIVISION OF HISTORIC PRESERVATION USE ONLY

z>

DATE RECEIVED ____ 2 DATE OF STAFF EVALUATION A ARCHITECTURAL 8 HISTORICAL ELIGIBLE FOR NAHP 0 NOT ELIGIBLE FOR NEHP 3 NRHP ACTION A STATE REVIEW COMM APP DISAPP TABLED DATE ___ APP [] DISAPP [] TABLED [] DATE _ B FEDERAL REVIEW 4 D HP SOURCES DET OF ELIGIBILITY COUNTY RESOURCES [] P B C ____ SAVENPORT A/H SURVEY W SHIELD SURVEY ___ C SRANT _ \Box \bot 5 SUBJECT TRACES 6 PHOTO

SITE #82-10-MU-1010

Page 2

DAVENPORT SURVEY 1982

SITE #82-10- CV-1401 MAP NUMBER THISTORIC DISTRICT Riverview Terrace
NAME Samuel Hoffman House
ADDRESS 1401 Clay St.

LEGAL DESCRIPTION Mitchell's 3rd Add., Blk. 25, Lot 5

ACREAGE <1 ZONE R4D UTM 15/700700 4600140

OWNER Donald L. Sloat & Wife TITLE H

1401 Clay Street

Davenport IA 52804

DESCRIPTION

ARCHITECTURAL STYLE Italian Villa

DATE 1881

FORM 2 story cross gable with tower in re-entrant angle; full-height polygonal bay, east side; modern frame additions south and southeast; 1 story wing on north (rear)

MATERIALS

brick on stone foundation, asbestos roofing

FENESTRATION FEATURES

1/1 d.h.s., primarily, beneath segmental arches with keystones gable-end oculi, tower bracketted, assorted colored glass in windows

ALTERATIONS

high frame additions south and SE; now multiple housing

SITE

extremely fine site well above intersection of Clay, 10th and Fillmore

ARCHITECTURAL SIGNIFICANCE Situated on a sort of promontory above the intersection of three streets, this house marks the entrance to the Riverview Terrace district. Despite several additions that hide the principal facades, the house remains a good example of the Italian Villa style in Davenport, here expressed with a gabled L-plan. In this sense it presents an interesting contrast with the more formal, cubic, Tuscan version of the Italianate style, as illustrated by the earlier (1850's) Burrows House at 1533 Clay.



Samuel Hoffmann was the first occupant of this HISTORICAL DATA house, beginning in 1881. Hoffmann was a mail carrier at the time, later becoming a mason. Before the turn of the century, the house was acquired by Thomas and Nellie Herlehy. Herlehy was an engineer for the Chicago, Rock Island and Pacific Railroad.

HISTORICAL SIGNIFICANCE

SOURCES Davenport City Directories, 1880, 1881, 1884-5, 1885-6, 1887, 1892-3, 1896-7, 1898-9, 1900-01, 1920

ARCHITECTURAL EVALUATION STATURE focus DESIGN good LEVEL OF SIGNIFICANCE local

FABRIC fair/good CONTEXT excellent DISTRICT CLASSIFICATION A

HISTORICAL EVALUATION PRIMARY THEME LEVEL OF SIGNIFICANCE

SECONDARY THEME

NATIONAL REGISTER ELIGIBLE YES

PHOTO ID 1743-7A,8A

Martha H. Bowers, Architectural Historian

FOR DIVISION OF HISTORIC PRESERVATION USE ONLY DATE RECEIVED ____ 2 DATE OF STAFF EVALUATION ___ A ARCHITECTURAL B HISTORICAL ELIGIBLE FOR NRHP NOT ELIGIBLE FOR NRHP

Marlys Svendsen, Historian

3 NRHP ACTION		
A STATE REVIEW COMM	APP	DISAPP TABLED DATE
B FEDERAL REVIEW	APP	DISAPP TABLED DATE
4 DHP SOUPCES		DET OF ELIGIBILITY
COUNTY PESOURCES		[] R B C
W SHIELD SURVEY		SAVENPORT A/H SURVEY
O NRHP		C
C SRANT		O
5 SUBJECT TRACES		6 PH010

SITE #82-10-CV-1401

Page 2

DAVENPORT

SURVEY 1982

SITE #82-10- CV-1528 MAP NUMBER 7
HISTORIC DISTRICT Riverview Terrace
NAME Henry Leemhuis House
ADDRESS 1528 Clay St.

LEGAL DESCRIPTION Clifton Hill 3rd Add., Blk. 6, Lot 6

ACREAGE <1 ZONE R4D UTM 15/700470 4600250

OWNER Bert & Susan B. Allender TITLE H

1528 Clay St.

Davenport IA 52804

DESCRIPTION

ARCHITECTURAL STYLE Craftsman Bungalow DATE 1919

FORM 1-1/2 stories, symmetrical front gables, one lower and advanced

beyond that of the main block; porches on front and east toward rear

MATERIALS exterior covered with red-brown brick, with stucco in gable ends

FENESTRATION rectangular, various shapes, 1/1 sash primarily

FEATURES stylized Palladian window in front gable; brick porch piers

with corbelled caps

ALTERATIONS none of significance

SITE narrow, flat lot, with several large shade trees

ARCHITECTURAL SIGNIFICANCE This house is an excellent example of domestic building in the Craftsman style, and a contributing element in the Riverview Terrace District. Major features include the low profile, simple rectangular plan, double front gables and straightforward use of a variety of materials: red-brown brick, stucco, and wood trim. Unpretentious, the house nonetheless conveys an air of simple comfort and harmony with its natural surroundings, both features characteristic of the Craftsman style.

Henry and Christina Leemhuis were the first HISTORICAL DATA occupants of this house, built 1919. Leemhuis was employed as a clerk for the Jewell Tea Co., a grocery firm.

HISTORICAL SIGNIFICANCE

Davenport City Directories, 1915, 1918, 1919, 1920 SOURCES

ARCHITECTURAL EVALUATION DESIGN excellent STATURE tissue CONTEXT excellent FABRIC excellent LEVEL OF SIGNIFICANCE local

DISTRICT CLASSIFICATION A

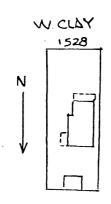
HISTORICAL EVALUATION PRIMARY THEME LEVEL OF SIGNIFICANCE

SECONDARY THEME

NATIONAL REGISTER ELIGIBLE YES

PHOTO ID 1733-17

Martha H. Bowers, Architectural Historian Marlys Svendsen, Historian



SITE #82-10-CV-1528

Page 2

DATE OF STAFF EVALUATE	·			
	A ARCHI		B HISTORICAL	
ELIGIBLE FOR NRHP				
NOT ELIGIBLE FOR NAMP			•	
NRHP ACTION				
A STATE REVIEW COMM	APP	DISAPP [TABLED DATE	
B FEDERAL REVIEW	APP 📋	DISAPP [TABLED DATE	
UMP SOURCES		D DE 1	OF ELIGIBILITY	
COUNTY RESOURCES		□ e s	С	
W SHIELD SURVEY		■ SAVE	NPGRT A/H SURVEY	
□ NR HP		<u> </u>		
C SHANT		c		
SUBJECT TRACES		6 PHO1	0	

DAVENPORT SURVEY 1982

SITE #82-10-CV-1436 MAP NUMBER 7
HISTORIC DISTRICT Riverview Terrace
NAME Alfred Mueller House
ADDRESS 1436 Clay St.

LEGAL DESCRIPTION Mitchell's 3rd, Blk 25, E 100' of W 300' of S 192'

ACREAGE <1 ZONE R4D UTM 700640 4600220

OWNER James G. Helfter TITLE H

1436 Clay St.

Davenport IA 52804

DESCRIPTION

ARCHITECTURAL STYLE Late Queen Anne DATE c. 1890 2-1/2 stories, irregular plan; main hipped roof with gabled pavilions; chamfered front corner with pentagonal bay 1st story multicolored (but mostly in tans and brown) facebrick, on MATERIALS rockfaced limestone foundation large 1/1 d.h.s. in slightly advanced brick surrounds with FENESTRATION stone or concrete corner blocks; not arched fishscale and wave-pattern shingling in pavilion gable ends; curved lower wall of front wall, with corners of flat wall above supported on large brackets; scroll pediment tops attic window in front gable end none of significance, unless there were large porches at one ALTERATIONS time raised, flat lot, with large shade trees; overlooks Riverview SITE Terrace park

ARCHITECTURAL SIGNIFICANCE This late Victorian house is a contributing feature in the Riverview Terrace district. The asymmetrical pinwheel form derives from the Queen Anne style, but the plainness of the facades and use of light-colored brick illustrates the turn-of-the-century popular trend toward simplicity and a more "monochrome" treatment of exteriors than was the case during the mid-Victorian era.

Alfred C. Mueller, a lawyer and politician of HISTORICAL DATA German descent, made his contribution to local government as alderman and mayor. His mayorship extended from 1910 to 1916, and from 1922 to 1924. His first term saw city planning introduced in the form of the Alfred Sewer Report. Work on a city building code was begun and paving and other improvements were undertaken. Mueller's most important contribution was his leadership on the Levee Improvement Commission. Mueller's second term was a caretaker Administration following the fiscal debacle of the Socialists, and was characterized by a decidedly conservative fiscal policy.

This house was the private residence of a HISTORICAL SIGNIFICANCE moderately important 20th century local political leader and elected official. Since City Hall remains extant, the value of this property is diminished.

Davenport City Council Proceedings, 1912, 1914, 1916 SOURCES Minutes and Files, Davenport Levee Improvement Commission, 1911-1932

ARCHITECTURAL EVALUATION STATURE incident DESIGN good LEVEL OF SIGNIFICANCE local

CONTEXT excellent FABRIC excellent DISTRICT CLASSIFICATION A

HISTORICAL EVALUATION PRIMARY THEME government/politics SECONDARY THEME LEVEL OF SIGNIFICANCE local

NATIONAL REGISTER ELIGIBLE YES PHOTO ID 1733-28

Martha H. Bowers, Architectural Historian Marlys Svendsen, Historian

FOR DIVISION OF HIST	-			-	
DATE RECEIVED					
DATE OF STAFF EVALUATE	ON				
	A ARCHI	TECTURAL	B HISTORICAL		
ELIGIBLE FOR NRMP	0				
NOT ELIGIBLE FOR NRHP					
NRHP ACTION					
A STATE REVIEW COMM					
B FEDERAL REVIEW	APP []	DISAPP 🗌	TABLED 🗌	DATE	
DHP SOURCES		DE 1	OF ELIGIBI	LITY	
COUNTY RESOURCES		[] R B	с		
WISHIELD SURVEY	DAVENPORT A/H SURVEY				
□ WRHP					
□ SRANT		Π			
SUBJECT TRACES		6 PHO1	0		

11130

DAVENPORT SURVEY 1982

SITE #82-10-MU-1012 MAP NUMBER 7
HISTORIC DISTRICT Riverview Terrace
NAME Henry F. Petersen House
ADDRESS 1012 Marquette


LEGAL DESCRIPTION Pt.NE/4 SE/4 Sec 27-78-3 com 477' E of NW cor of sd NE/4 SE/4-E on 1/4 sec/L 238.5' to beg.-cont E 2221.2'-SEly 172.86-S 71D 16' E 93.65'-NEly 201.97' to Marquette-S

ACREAGE ap.7 ZONE R6M UTM 15/700800 4600190

OWNER Arnis & Betty A. Grundberg TITLE H

224 Foster Dr.

Des Moines IA



(CON'T)

DESCRIPTION

ARCHITECTURAL STYLE Italian Villa

DATE c. 1888

FORM 2-1/2 stories, hipped roof w/deck and cresting, central entrance tower, full height polygonal bays south and east, irregular plan w/center hall

MATERIALS manufactured brick in stretcher bond, on limestone foundation; polychrome slate shingles on roof; limestone window hoods

FENESTRATION rectangular, or with flat arches, beneath flush stone hoods; sash 1/1; some upper sash (SE corner) with round "bull's-eye" pieces of yellow glass; scattered stained glass elsewhere

FEATURES entry in aedicular frame with fanlight and sidelights, paneled reveals; bracketted eaves, paneled frieze; small Eastlake porch SE corner; large brick chimneys with corbelled caps; iron roof cresting; terrace across SW end of front; see below

ALTERATIONS veranda NE corner removed, possibly porch at front?

SITE commanding hilltop site, with view over city and river, now obscured by high undergrowth; property heavily shaded, rough landscaping

ARCHITECTURAL SIGNIFICANCE The Italian Villa style in Davenport is represented by a rather small number of examples, and among them this house must be counted as one of the most distinguished. The style had two major versions in this city, the gabled L-plan with tower in a reentrant angle, and an Italianate-derived form featuring a rectangular plan with hipped roof, in which the tower rose above the main entrance. This house in an example of the latter type, and with its excellent state of integrity offers a fine opportunity to appreciate the richness of mid-Victorian architectural taste on a grand scale. Exterior polychromy is achieved through combination of red brick, yellow-white limestone, and multicolored slate roof shingles, with much attention paid to ornamentaton of eaves and wall openings. Equally rich are many of the main floor rooms, which feature original lighting fixtures, occasional stained glass windows, and extremely fine ornamental plasterwork on ceilings and wall friezes. The house is located on a secluded hilltop in (CON'T)

HISTORICAL DATA

Henry F. Petersen lived in this house beginning in 1888. Petersen was of German descent and active in the local German-American community. Petersen was one of the sons of John H.C. Petersen, founder of "J.H.C. Petersen & Sons," a drygoods department store. While residing here, Petersen worked with the family firm and was also vice-president of the Scott County Savings Bank. Petersen died in 1915, and his wife Clara continued at their Marquette Heights residence until c. 1920.

HISTORICAL SIGNIFICANCE

SOURCES Davenport City Directories, 1887, 1888-9, 1890-91, 1900-01, 1908, 1916, 1920

Scott County Auditor's Deed Transfer Books, 2:28, 2:78, 3:163, 3:164, 4:69, 4:153, 4:212, 6:196

ARCHITECTURAL EVALUATION
DESIGN excellent STATURE landmark
LEVEL OF SIGNIFICANCE local

CONTEXT good FABRIC excellent DISTRICT CLASSIFICATION $\boldsymbol{\mathcal{A}}$

NOT ELIGIBLE FOR NRHP

HISTORICAL EVALUATION PRIMARY THEME LEVEL OF SIGNIFICANCE

SECONDARY THEME

NATIONAL REGISTER ELIGIBLE YES

РНОТО ID 1735-3-10

Martha H. Bowers, Architectural Historian

Marlys Svendsen, Historian

FOR DIVISION OF HISTORIC PRESERVATION USE ONLY

DATE RECEIVED

2 DATE OF STAFF EVALUATION

A ARCHITECTURAL

B HISTORICAL

ELIGIBLE FOR NRHP

TO N	
1012 HAGATE	

3 NRHP ACTION

A STATE REVIEW COMM APP DISAPP TABLED DATE

B FEDERAL REVIEW APP DISAPP TABLED DATE

4 DHP SOURCES DE1 OF ELIGIBILITY

COUNTY RESOURCES CAVENDERT A/M SURVEY

NRHP

GRANT

5 SUBJECT TRACES

APP DISAPP TABLED DATE

CAVENDERT A/M SURVEY

6 PHOTO

SITE #82-10-MU-1012


Page 2

LEGAL DESCRIPTION (con't) 295.48'-SWly alg Taylo to Caly-NWly alg Clay 531.2'-NEly to beg. cont. 6.885

ARCHITECTURAL SIGNIFICANCE (con't)


northwest Davenport, its southern orientation once permitting an excellent view of the city below.
















Page 3 SITE #82-10-MU-1012

Davenport
Department of Community Development
Iowa Office of Historic Preservation

Dennett, Muessig & Associates, Ltd.

SITE #82-10- CV-1430 MAP NUMBER THISTORIC DISTRICT Riverview Terrace
NAME Selma Schricker House
ADDRESS 1430 Clay Street

LEGAL DESCRIPTION Pt E/2 SE/4 27-78-3 com N/L of SD SE/4 287'E of E/L Wash. St.-S to N/L of Clay St.-S72D E 45' alg N/L Clay St. 105'-NEly 295' to Pt in N/L of Sec. & E of beg-W to beg.

ACREAGE <1 ZONE R4D UTM 15/700680 4600200

OWNER Diocese of Davenport TITLE H
2706 Gaines St.

Davenport IA



SURVEY 1982



DESCRIPTION

SITE

ARCHITECTURAL STYLE Georgian/Federal Revival DATE 1902 2 stories, rectangular main block w/hipped roof, gabled wing west rear, sunporch east side, porte-cochere west; symmetrical three-bay front with semicircular portico and full-length terrace yellow-tan roman brick on stone foundation; wood detail MATERIALS 1/1 d.h.s., no surrounds; masonry jack arch lintels with FENESTRATION prominent keystones over front windows (grouped in threes) portico with fluted Ionic columns; main entrance w/sidelights FEATURES and transom featuring Adamesque tracery; art glass on double-door entrance above main entrance (opening onto upper level of portico); central roof dormer with Palladian window; other gabled dormers have round-arched windows; modillion, bracketted cornice; porte-cochere with Tuscan doric columns and denticular cornice; corner's of main block quoined in brick; symmetrically placed interior end chimneys are tall with corbelled caps ALTERATIONS

ARCHITECTURAL SIGNIFICANCE The Selma Schricker house, a principal element in the Riverview Terrace district, is one of Davenport's finest examples of the Georgian/Federal revival style. Designed by the major local architectural firm of Clausen & Clausen, the house derives its basic form from the colonial Georgian, but is dominated by the Federal-inspired semicircular portico. Built at the end of the Victorian era, the Schricker house also exhibits influences of its time, particularly in the large scale of the portico and oversized dormers. In general, the Selma Schricker house adheres more closely to stylistic convention than does its neighbor, the J.C Schricker house. Prominently sites, with an open view across Riverview Terrace park to the city below, the house is a notable contribution to the catalog of fine Davenport architecture

slightly raised, terraced lot; view across Riverview Terrace Park

HISTORICAL DATA

Selma Schricker was the first occupant of this house in 1902. Selma was the daughter of local lumber magnate Lorenzo Schricker and his third wife, Johanna. The Schrickers resided in the Marquette Heights area before the 1880's. This house was built for Selma after her mother's death in 1898.

HISTORICAL SIGNIFICANCE

SOURCES Davenport City Directories, 1900, 1902-3

Downer, Harry. History of Davenport and Scott County, Iowa.

Chicago: S.J. Clarke Publishing Co., 1910 (Vol. II).

ARCHITECTURAL EVALUATION
DESIGN excellent STATURE focus
LEVEL OF SIGNIFICANCE local

CONTEXT excellent FABRIC excellent DISTRICT CLASSIFICATION A

HISTORICAL EVALUATION
PRIMARY THEME
LEVEL OF SIGNIFICANCE

SECONDARY THEME

NATIONAL REGISTER ELIGIBLE yes

РНОТО ID 1733-30

Martha H. Bowers, Architectural Historian

N CLAY
M30

SITE #82-10-CV-1430 Page 2

Marlys Svendsen, Historian

FOR DIVISION OF HISTORIC PRESERVATION USE ONLY

	A ARCHITECTURAL		B HISTORICAL		
ELIGIBLE FOR NRHP					
NOT ELIGIBLE FOR NEMP			0		
3 NRHP ACTION					
A STATE REVIEW COMM	APP 🖸	DISAPP []	TABLED []	DATE	
B FEDERAL REVIEW	APP []	DISAPP [TABLED 🗆	DATE	
CHP SOURCES		□ D€ 1	OF ELIGIBI	LITY	
COUNTY RESOURCES		[] R 8	. с		
T W SHIELD SURVEY	DAVENPORT A/H SURVEY			٧	
□ ₩₩₽		o			
C GRANT		Ω			
5 SUBJECT TRACES		6 PHO	0		