NAT REG	DOM 10-300 UNITED STATES DEPARTMENT OF THE INTERIOR NATIONAL PARK SERVICE NATIONAL REGISTER OF HISTORIC PLACES INVENTORY - NOMINATION FORM	s	Iowa county: Crawford FOR NPS USE 0	
NAT			ENTRY NUMBER	DATE
REG	T. NAME		JUN 1 4 1972	
E	The Dow House			
	2. LOCATION			
	STREET AND NUMBER:	7-3 743		
	(just outside edge of town, see detai	red location	i perom)	
	Dow City			
	COBL	UNTY:		CODE
	Iowa 14	Crawford		047
	3. CLASSIFICATION CATEGORY		ACCI	ESSIBLE
S	(Check One)		STATUS I	E PUBLIC
Z	District Building Public Public Acquisition:	Occup	oied Yes:	
0	Site Structure Private In Process	Unocc		ricted 🛂
_ ⊢	Object Both Being Considere		rvation work Unre	stricted 🔲
O	PRESENT USE (Check One or More as Appropriate)			
-	Agricultural Government Park	☐ Transporta	ation Comme	nts 🔲
∝	Commercial Industrial Private Residence	Other (Sp		
-				
S				
z	4. OWNER OF PROPERTY OWNERS NAME:			
•-•	Crawford County Conservation Board			
ш	STREET AND NUMBER:			
Ш	Crawford County Court House	STATE:		CODE
S	Denison	Iowa	}	14
	5. LOCATION OF LEGAL DESCRIPTION	1		7.4
	COURTHOUSE, REGISTRY OF DEEDS, ETC:		`	
	Crawford County Court House (County County C	lerk's Offic	ce)	
				7
	CITY OR TOWN:	STATE		CODE
	Denison	Iowa		14
	APPROXIMATE ACREAGE OF NOMINATED PROPERTY: 6. REPRESENTATION IN EXISTING SURVEYS			
	TITLE OF SURVEY:			047
	DATE OF SURVEY: Federal T	State Co	unty 🗌 Local 🗀	
	DEPOSITORY FOR SURVEY RECORDS:			S
	STREET AND NUMBER:			4
				\\
	CITY OR TOWN:	STATE:		CODE

CONDITION					(Check	One)		
CONDITION	Excellent [Good	F	air 🗹	Deteriorate	ed 🗌	Ruins 🗌	Unexposed 🔲
INTEGRITY		(Che	eck One)	•			(Ch	eck One)
INTEGRITY	Altered	V	Und	altered [7	Мо	ved 🗍	Original Site


The Dow House is a two-story brick-masonry structure with nine rooms, plus halls and stairs, above ground, and with additional rooms in the full basement. The modified hip-roof originally was of shingles, with a raingutter of tarred metal extending out over the ornamental cornice. The cornice is decorated with scrollwork and pendants of wood.

The house combines an essentially colonial floorplan with decorative features popular at the time of its construction in 1872-74.

The main structure and major interior partitions are in basically original condition, except for certain well defined changes in door and window openings, and a number of partitions added in successive remodelings. The first of these was done in 1902-1910 by the second owners, who partitioned off part of the upper hallway and added some closets. They also built a large frame addition for a summer kitchen and milk house. The second remodeling came but a few years ago, in an abortive attempt to convert the structure to an apartment.

None of these alterations have seriously damaged the main structure of the buildings and the partitions can be removed easily for period restoration.

A restoration/refurnishing master plan for the property including grounds has been prepared by the firm of Harold Hoskins and Associates of Lincoln, Nebraska. This will be implemented over a period of years under the terms of an agreement between the Crawford County Conservation Board, the Crawford County Historical Society, and the Town of Dow City.



SIGNIFICANCE			
PERIOD (Check One or More	as Appropriate)		
Pre-Columbian 🗌	16th Century 🔲	18th Century 🔲	20th Century
15th Century	17th Century 🗌	19th Century 📝	
SPECIFIC DATE(S) (If Appli	cable and Known) 1872-7	74	
AREAS OF SIGNIFICANCE	Check One or More as Approprie	ate)	(7) 18
Abor iginal	Education	Political 🗹	Urban Rlanning
Prehistoric 🗌	Engineering	Religion/Phi-	Other (Speaky)
Historic [Industry 🔲	lòsophy 🔲	6 CM
Agriculture 🗘	Invention	Science	1 50 00
Art 🗆	Landscape 1 1 1 1 1 1 1 1 1 1 1 1 1 1 1 1 1 1 1	Sculpture	36%
Commerce	Architecture	Social/Human-	1
Communications [Literature	itarian 🖫	
Conservation	Military	Theater	(c) (c)
	Music	Transportation 🗌	Z COLLINY

STATEMENT OF SIGNIFICANCE (Include Personages, Dates, Events, Etc.)

The Dow House derives its primary significance through association with the family of the builder, Simeon E. Dow. Mr. Dow was prominent in the region. He came to Iowa in 1854, and to Crawford County in 1855. In that year, he secured this piece of property along with others, under a soldiers' land warrant. Near a spring on the property, he built his first cabin. Subsequently he built a larger house, and ultimately in 1872-74 the structure listed here.

Dow built a successful real estate business upon his initial trade in soldiers' land warrants. / In this he was a contemporary, and in some matters an associate of J. W. Denison.

He helped found the first school and the first Baptist Church and the cemetery in the community. He donated considerable land for public purposes.

He introduced purebred shorthorn cattle to the region in the 1850's, and continued active in stock raising.

With the coming of the Northwestern Railway in 1869, Dow helped found the town that bears his name, in collaboration with the noted promoter, John I. Blair. At various times he held office as postmaster, probate judge, and county treasurer. He was an active Democrat throughout his life

At the peak of Dow's activities in the 1870's and 1880's, he owned a number of businesses in Dow City, including a grain elevator, a cheese factory, a mill, a hardware and farm implement business. In addition, he was a major source of farm credit, and continued active in the stock trading line.

During the period of 1874-1902, the Dow House was the center of much of the economic, political, social and cultural activity in the community.

In addition to its strong historic significance the house is interesting in its combination of architectural features. It stands out in sharp contrast to the houses of contemporary period in Dow City and Denison, where most are of Gothic Revival pattern.

The structure has high potential for restoration and refurnishing as an interpretive exhibit helping visitors to visualize the life style of an entrepreneur in Iowa's formative years.

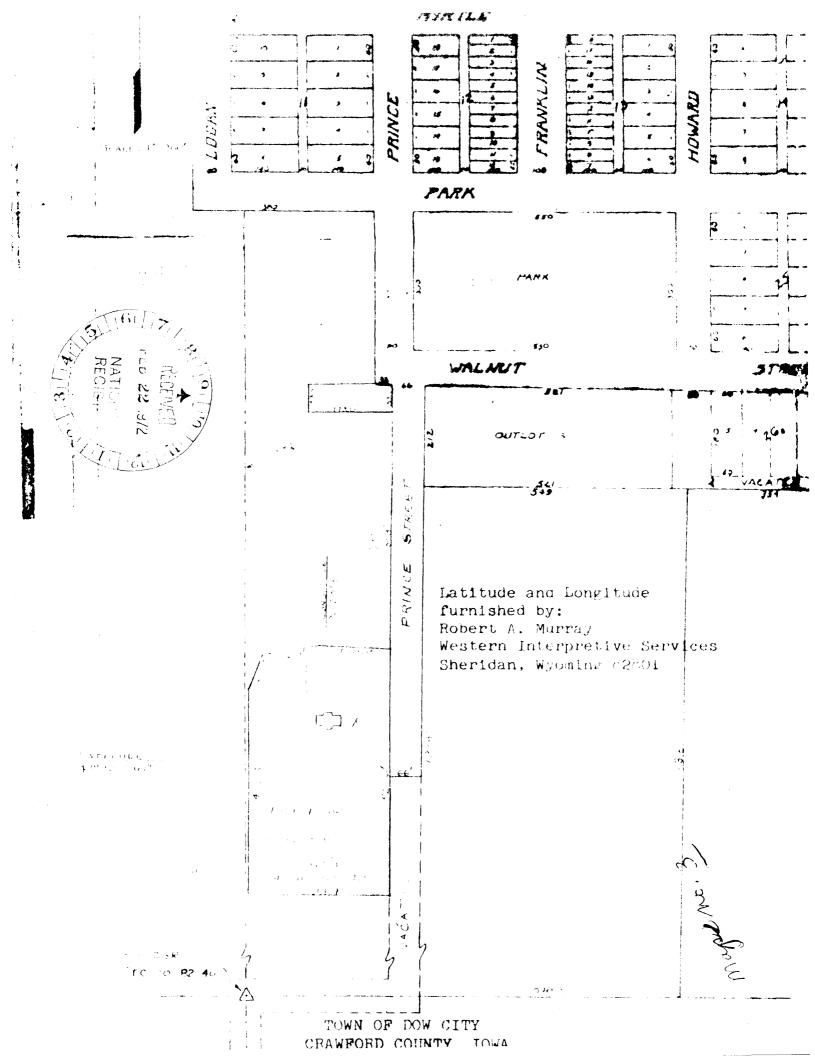
1	- 1
U	2
п	7
п	П
_	_
2	_
U	2
_	ł
Z	
	_
_	
_	
C)
Z	•
V	•

				٠										
9.	MAJOR	BIBLIOG	RAPHIC	AL R	EFERENC	ES							7,	101
- {												_	ŹΫ.	-
1		Deniso	n Revi	ew	(newspa	ner)							100	MECEIVE
					istory		rawfor	rd	County	r. Tows	1	ļ	T FE	8 22
				S	J. Cl.	arke	& Co.	<u> </u>	1911.) TOWE	<u>.</u> ,			
					• • • • • •			• •	-/			\		VATION
		Robert	A. Mu	rra	7, "Rep	ort Cit	on the	e I va,	ow Hou " n.p.	nse Pro mss.	ject,			REGIS:
		Harold	Hoski	ns 8	& Assoc	iate	s, Mas	ste	er Plan	for t	he Dow	House		(316)
10.	GEOG	RAPHICA	L DATA		(m)	ores	39, LI	Lnc	coln, N	ebrask	a, 1970) <u>.</u>		
					DE COORE			0		INING TH	E CENTER	GITUDE CO POINT OF AN ONE AC	A PROP	
-	ORNER	LA	TITUDE		LON	GITUE	E	R		ATITUDI		 	ONGITUD	
T		Degrees Mi		onds	 						Seconds	 	Minutes	
	NW	0	•		"	,	#		41°	55		1		
	NE	•	•	. •	•	•	•		41	ラ ラ	30	95°	29	50
	SE	•	•	*	. •	•						Ĩ		
_	SW	Q	•	•	•	•	•							
-		STATES	AND COU	NTIE	FOR PRO	PERTI	ES OVER	LA	PPING ST	ATE OR C	OUNTY BO	OUNDARIE	5	
5	STATE:						CODE	վ՝	COUNTY	÷				CODE
5	TATE:						CODE	†	COUNTY:					CODE
5	TATE:						CODE	+	COUNTY:					CODE
		···						1						
s	TATE:						CODE	۱٬	COUNTY:	*				CODE
	FORM	PREPARI	en av				L	1						<u> </u>
		D TITLE:	******					<u> </u>						
		Thomas	R. El	ler.	Crawfo	ord (County	A	ttorne	U"				
3	RGANIZ	ATION							0001110	<i></i>		DATE		
L												4-	29-71	
S		AND NUMB											 	
			ional	Ban	k Build	ing								
c	ITY OR	_						s	TATE					CODE
		Denisor		www.v					Io		3H2			14
* :	SIAIE	LIAISUN	UFFICE	:R Ct	RTIFICA	IUN			N	ATIONAL	. REGIST	ER VERIF	ICATION	1
					on Officer				I horoby	contifu t	hat thin mu	operty is:		
					ct of 1966							operty is	ıncıuqea	in the
1					property			1	Nationa	Registe	·. \/			
			_		ertify that				/	h//	1/1	7,		
ŀ	evaluated according to the criteria and procedures se								TAMO	Mar	Mt	lea		
	forth by the National Park Service. The recommended level of significance of this nomination is:						Chief, Office of Archeology and Historic Preservation							
				nis no tate		ocal					,		A = A	
	146	ational 🛚	<u>.</u>	late		ocai		1		()	1415	1 -	U	
	Name	Adin	<u>.</u> D	1	Leve	21			Date		14()			
		- 1	_	1		•			ATTEST	:/ .	1	.1	4	/
- 1		, (ll l		1 ,	ľi –	1/1 -	1	/

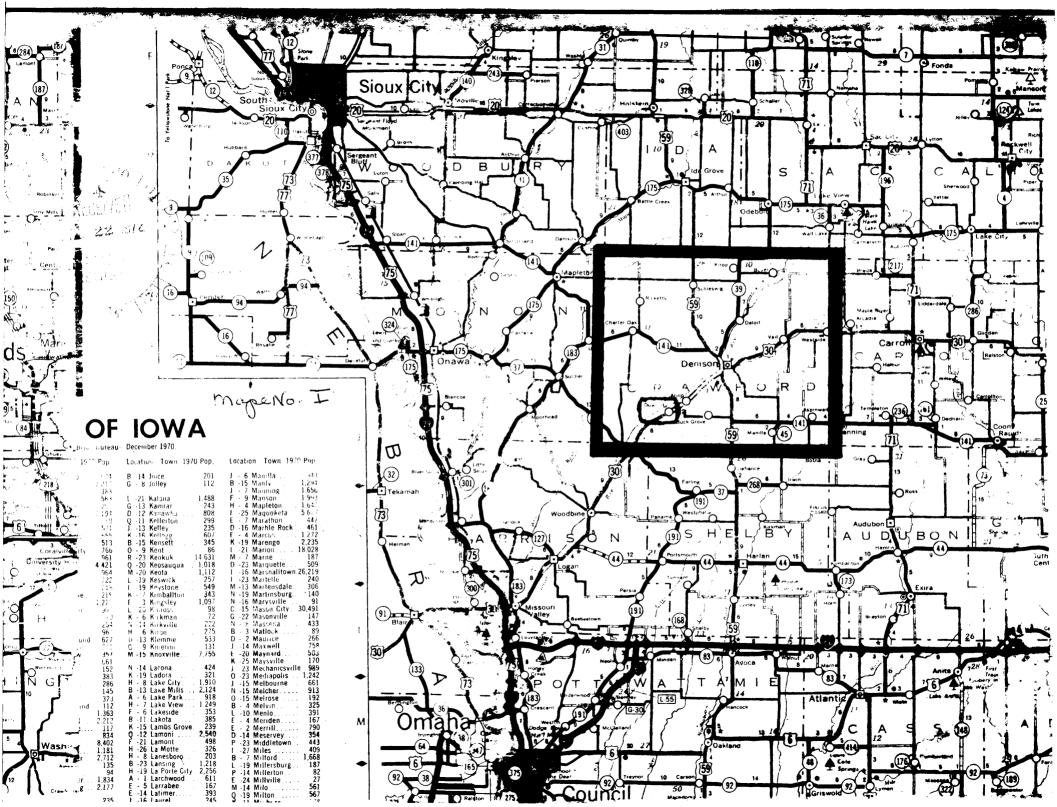
Date

Date 3 Feb. 1972

	Form 10,301 (Dec. 1468)	UNITED STATES DEPARTMENT OF NATIONAL PARK SERV) R	state Iow	a	
	NATIONALA	PROPERTY MAP F	ORM			wford 's USE ON	LY
027		(Type all entries - attach to or e	nclose with i	nap)	JUN 1		DATE
0	COMMON:	The Dow House					
-	AND/OR HIST	TORIC:					
—	2. LOCATION						
U	STREET AND	NUM BER:					
_		South End of Princ	ce Street				
\supset	CITY OR TO	NN:					
∞		Dow City					
-	STATE:		CODE	COUNTY:			CODE
S		Iowa	14		Crawford		047
Z	3. MAP REFER	ENCE					
<u></u>	SOURCE:						
		Crawford County E	ngineer's	Office	Deniso	n, Iowa	a
ш	SCALE:	1 inch = 200'					
ш	DATE:	April 1971					
~ ·	4. REQUIREME						
		JDED ON ALL MAPS Map # 3					
	· ·	erty broundaries where required.		Latitude	e and Longitud	e	
	2. North	n arrow.		0	a		
	3. Latit	rude and longitude reference.	NW	41 [°] 55'	30" 95° 29'	50''	



	Form 10-301 UNITED STATES DEPARTMENT OF THE INTERIOR (Dec. 1968) NATIONAL PARK SERVICE	state Iowa
	NATIONAL REGISTER OF HISTORIC PLACES	County
	PROPERTY MAP FORM	Crawford FOR NPS USE ONLY
S	(Type all entries - attach to or enclose with map)	ENTRY NUMBER DATE
Z	T. NAME	JUN 1 4 1972
0		7 . 9
_	2. LOCATION ででは	
ာ ၁	South end of Prince Street	<u> </u>
צ	Dow City	
- ^	STATE: CODE COUNTY:	CODE
z	3. MAP REFERENCE	ord 047
_ U	Crawford County Engineer's Office Dense Scale: No scale DATE: April 1971	ison, Iowa
L	4. REQUIREMENTS	
^	1. Property broundaries where required. 2. North arrow. 3. Latitude and longitude reference. NULL (1 55! 20!!	_
	NW 41 55' 30"	95 29' 50''



0-301 968)

S Z

 α

S Z

Ш ш S

UNITED STATES DEPARTMENT OF THE INTERIOR NATIONAL PARK SERVICE

NATIONAL REGISTER OF HISTORIC PLACES

PROPERTY MAP FORM

3. Latitude and longitude reference.

STATE	
Iowa	
COUNTY	
Crawford	
FOR NPS USE ON	LY
ENTRY NUMBER	DATE

95° 29' 50"

IIII 1 4 1072	(Type all entries - attach to or enclo	se with	map)		ENTRY NU	MBER	DATE
AND/OR HISTORIC: 2. LOCATION STREET AND NUMBER: South end of Prince Street CITY OR TOWN: Dow City STATE: CODE COUNTY: Towa 14 Crawford O47 3. MAP REFERENCE SOURCE: Crawford County Engineer's Office SCALE: ½ inch/mile DATE: April 1971 4. REQUIREMENTS	I. NAME				JUN 1	4 1972	
AND/OR HISTORIC: 2. LOCATION STREET AND NUMBER: South end of Prince Street CITY OR TOWN: Dow City STATE: CODE COUNTY: Towa 14 Crawford O47 3. MAP REFERENCE SOURCE: Crawford County Engineer's Office SCALE: ½ inch/mile DATE: April 1971 4. REQUIREMENTS		/ <u>*</u>	Chochi.	<i>)</i>	<u> </u>		
Street and number: South end of Prince Street CITY OR TOWN: Dow City STATE: CODE COUNTY: IOWA 14 Crawford O47 3. MAP REFERENCE SOURCE: Crawford County Engineer's Office Denison, Iowa SCALE: ½ inch/mile DATE: April 1971 4. REQUIREMENTS			111-11-11	312	-]		
Street and number: South end of Prince Street CITY OR TOWN: Dow City STATE: CODE COUNTY: IOWA 14 Crawford O47 3. MAP REFERENCE SOURCE: Crawford County Engineer's Office Denison, Iowa SCALE: ½ inch/mile DATE: April 1971 4. REQUIREMENTS		1	- R 26	,			
South end of Prince Street CITY OR TOWN: Dow City STATE: Towa 14 Crawford O47 3. MAP REFERENCE SOURCE: Crawford County Engineer's Office Denison, Iowa SCALE: ½ inch/mile DATE: April 1971 4. REQUIREMENTS	2. LOCATION		1 b	OBC -			
Dow City STATE: Towa Towa Towa Towa Code County: Code Code County: Code County: Code County: Code County: Code O47 April 1971 Code County: Code Denison, Iowa SCALE: Is inch/mile DATE: April 1971 April 1971 AREQUIREMENTS	STREET AND NUMBER:	1		100 K	= 		
Dow City STATE: Towa Towa Towa Towa Code County: Code Code County: Code County: Code County: Code County: Code O47 April 1971 Code County: Code Denison, Iowa SCALE: Is inch/mile DATE: April 1971 April 1971 AREQUIREMENTS		\ \	No Cit		.7		
Dow City STATE: CODE COUNTY: CODE CODE	South end of Prince Stree	t .	KEU		/		
Iowa 14 Crawford 047 3. MAP REFERENCE SOURCE: Crawford County Engineer's Office Denison, Iowa SCALE: ½ inch/mile DATE: April 1971 4. REQUIREMENTS	CITY OR TOWN:	`% \	(As.	~ 5			
Iowa 14 Crawford 047 3. MAP REFERENCE SOURCE: Crawford County Engineer's Office Denison, Iowa SCALE: ½ inch/mile DATE: April 1971 4. REQUIREMENTS	Dow City		W/771	18/			
Iowa 14 Crawford 047 3. MAP REFERENCE SOURCE: Crawford County Engineer's Office Denison, Iowa SCALE: ½ inch/mile DATE: April 1971 4. REQUIREMENTS		6005	COUNTY				
3. MAP REFERENCE SOURCE: Crawford County Engineer's Office Denison, Iowa SCALE: ½ inch/mile DATE: April 1971 4. REQUIREMENTS	T					1	CODE
Crawford County Engineer's Office Denison, Iowa SCALE: 1/2 inch/mile DATE: April 1971 4. REQUIREMENTS	1 10Wa	14		Crawfo	rd	į	047
Crawford County Engineer's Office Denison, Iowa SCALE: ½ inch/mile DATE: April 1971 4. REQUIREMENTS							
SCALE: ½ inch/mile DATE: April 1971 4. REQUIREMENTS	SOURCE:						
SCALE: ½ inch/mile DATE: April 1971 4. REQUIREMENTS	Crawford County Engineeric	0 E E 3 .	_	-			
DATE: April 1971 4. REQUIREMENTS		OIIIC	<u>e </u>	Den	<u>ison, lo</u>	wa	
4. REQUIREMENTS	2 Inch/mile						
	ADIII 19/1						
TO BE INCLUDED ON ALL MAPS MAP # 2	4. REQUIREMENTS						
1 more hold	TO BE INCLUDED ON ALL MARS MADE	<u> 24.00.400(0040-00)(0000</u>					
1. Property brounderies where we state							
1. Property broundaries where required. Latitude and Longitude	1		Latitud	e and l	Longitud	e	

NW 41° 55' 30"

