United States Department of the Interior National Park Service

National Register of Historic Places Registration Form



This form is for use in nominating or requesting determinations for individual properties and districts. See instructions in National Register Bulletin, How to Complete the National Register of Historic Places Registration Form. If any item does not apply to the property being documented, enter "N/A" for "not applicable." For functions, architectural classification, materials, and areas of significance, enter only categories and subcategories from the instructions. Place additional certification comments, entries, and narrative items on continuation sheets if needed (NPS Form 10-900a).

1. Name of Property	
historic name Meyer, Heye H. and Eva, Farmstead	
other names/site number	
2. Location	
street & number 13705 NE 50th Ave	not for publication
city or town Vancouver	vicinity
state Washington code WA county Clark	code11 zip code98686
3. State/Federal Agency Certification	
As the designated authority under the National Historic Preserva I hereby certify that this <u>X</u> nomination <u>request for determined to the National Register of Historic Place requirements set forth in 36 CFR Part 60.</u>	ination of eligibility meets the documentation standards
In my opinion, the property X meets does not meet the lbe considered significant at the following level(s) of significance:	
national statewidelocal	
Applicable National Register Criteria	
	-13-14
	ate
WASHINGTON STATE SHPO State or Federal agency/bureau or Tribal Government	
In my opinion, the property meets does not meet the National Register	criteria.
Signature of commenting official	Date
Title State or Fed	eral agency/bureau or Tribal Government
4. National Park Service Certification	
I hereby pertify that this property is:	Additional and the second second
entered in the National Register	determined eligible for the National Register
determined not eligible for the National Register	_ removed from the National Register
other (explain:) Ox Edson A. Beell	1.7-15
Charatura of the Venner	Date of Action

Heye H. and Eva Meyer Farmstead Clark County, Washington Name of Property County and State 5. Classification **Ownership of Property Category of Property Number of Resources within Property** (Check as many boxes as apply.) (Check only one box.) (Do not include previously listed resources in the count.) Noncontributing Contributing building(s) 7 private buildings public - Local district district public - State site site public - Federal structure structure object object 1 **Total** Number of contributing resources previously Name of related multiple property listing (Enter "N/A" if property is not part of a multiple property listing) listed in the National Register N/A None 6. Function or Use **Historic Functions Current Functions** (Enter categories from instructions.) (Enter categories from instructions.) Domestic – single dwelling Domestic – single dwelling Domestic – secondary structure Domestic – secondary structure Agriculture /Subsistence – processing Agriculture /Subsistence – processing Agriculture /Subsistence – agricultural Agriculture /Subsistence – agricultural outbuilding outbuilding 7. Description **Architectural Classification** Materials (Enter categories from instructions.) (Enter categories from instructions.) Late 19th and early 20th century American foundation: Concrete Movements - Bungalow/Craftsman walls: Wood - weatherboard Wood - shingle Asphalt roof: other:

(Expires 5/31/2012)

Heye H. and Eva Meyer Farmstead Name of Property

Clark County, Washington County and State

Narrative Description

(Describe the historic and current physical appearance of the property. Explain contributing and noncontributing resources if necessary. Begin with a summary paragraph that briefly describes the general characteristics of the property, such as its location, setting, size, and significant features.)

Summary Paragraph

SITE

The subject parcel is situated in unincorporated Clark County, southwest of the county center, north of Vancouver, and south of Salmon Creek. The three acres nominated are representative of the 52 acres originally owned by Heye and Eva Meyer, and contain the core of buildings associated with the couple and their myriad activities. The property is located in an area which has seen much development but retains an essentially rural character. While sizable farm operations are largely a thing of the past in Clark County, many smaller acreages producing agricultural products and livestock still exist, along with related businesses, such as plant nurseries. Generally speaking, the area to the west of the subject parcel is more intensively residential, while the area to the east is more rural. The parcel slopes slightly upward from west to east, and is accessed via a gravel road off of NE 50th. The road heads east to the barn, but also has a short drive way branch near NE 50th which goes south to provide access to the garage and a small parking area to the northwest of the house. The buildings are generally loosely grouped around a large open space containing grass, trees, and grapevines.

Contributing Buildings

The contributing buildings are: house, barn, pump house, workshop, garage, smokehouse, and storage shed. All of the contributing buildings were built or intensively used by the Meyers. With the exception of the storage shed which is clearly later, the buildings appear to have been built in the same late-teens to mid-1920s time frame. The primary material used throughout is wood. The current owner believes that much of the wood was harvested from the site as the size of the beams in some cases would have made them difficult to transport. Most of the outbuildings have the same small, square, four-light windows with medium wood frames. Much of the hardware on the property was handmade. All of the contributing buildings are strongly and thoughtfully built, have a high level of integrity, and very-well maintained. The only construction date known for certain is that of a major alteration to the house in 1925. However, the Meyers had moved to the property by 1918 and presumably began constructing the outbuildings essentially immediately. The only building newer than the house is the storage shed.

Non-Contributing Building

The chicken coop which was built by the Meyers has been altered on the south façade with large vinyl windows which affect its integrity and make it non-contributing. Additionally a wooden deck with a central fire place is attached to the east of the chicken coop. It was not present during the period of significance.

(Expires 5/31/2012)

Heye H. and Eva Meyer Farmstead Name of Property

Clark County, Washington County and State

Narrative Description

BUILDING DESCRIPTIONS

House – c. 1867; altered 1925

The house is located in the southwest corner of the property and is accessed by the driveway spur and a concrete walkway from NE 50th Avenue. The primary (west) elevation of the 1½ story rectangular, wood-frame house faces east onto NE 50th Avenue. The walls are sheathed with staggered wood shingles placed with tall rows alternating with narrow rows. The foundation is concrete over wire framing and is topped by a wide wooden water table with a half-circle cap. The normal pitch, side-gable roof has a north-south orientation and is clad with composition shingles. The extended eaves are finished on the gable ends with plain wooden barge boards with angled ends and brackets, and with exposed rafter tails on the sides. The west elevation of the roof has a central, shedroofed, wide dormer with a band of four one-over-one windows. Its extended eaves have exposed rafter tails on the north side and brackets at the corners. A stretcher bond brick chimney with a wide base rises to a narrow chimney stack which pierces the west slope of the roof on the north elevation. The broad first story section has bricks which step back on each side of the slender stack, which has a plain masonry cap. An ornamental diamond of rustic bricks which extend out from the main chimney plane is set in the center of the wide base.

The wood-frame windows are primarily one-over-one with plain wide surrounds on the sides and top set flush with the wall plane, and slightly extended sills. The lintels are topped with narrow metal hoods. The south elevation has three single first floor windows spaced essentially symmetrically. The north façade has two single windows flanking the chimney. The gable ends both have central paired windows on the upper half-story. The east (rear) elevation has a band of windows lighting the kitchen near the north end, and a single window at the southeast end which lights a bathroom.

Accessed via three concrete steps flanked by a wooden railing, the enclosed porch has a full-width, low-pitched gabled roof with central and corner brackets under medium eaves. The gable front is sheathed with the same type of wooden shingles as the main body of the house. Large picture windows flank the central front screen door, which is sheltered by a small pediment roof supported on brackets. The lower porch walls are faced with Roman bricks, which also were used to form low flanking planter boxes.

A small enclosed porch with a newer screen door at the northeast corner and large wrap-around windows provides access at the rear. The porch has a storage closet on the west wall, and a wooden door to the kitchen on the south wall.

The interior has primarily wood floors, plaster walls and ceiling, and wood-frame windows and doors. The main floor has a sunroom/enclosed porch spanning the west end. To the rear (east) of the porch is a large living room on the north side and a bedroom to the south. The large linoleum-floored kitchen, which has been remodeled at an unknown date, is at the northeast corner, and a bathroom is located at the southeast corner. The half story is accessed via a closed wooden staircase which opens from the southeast corner of the living room. The stairs take one turning to rise to a large landing on the half-story which surrounds the stairs and has a floor-to-ceiling built-in corner cupboard with

(Expires 5/31/2012)

Heye H. and Eva Meyer Farmstead

Name of Property

Clark County, Washington
County and State

open shelves above in the northwest corner. There are two bedrooms upstairs, one on the west side

and one on the north. The east side has a closet.

One major phase and one minor phase of alterations have occurred. The Meyers remodeled the original two-room, gable-roofed wooden cabin with central chimney and rear lean-to shed into the house which stands today. In 1925, the shed-roofed dormer on the west slope of the roof, the front (west) porch, and rooms to the rear and one side were added. In c. 1955, the Meyers enclosed the front porch. An historic photograph shows that the 1925 full-width, low porch was flanked by two shingled pillars topped by battered columns supporting the roof. What appear to be planter boxes raised slightly above the porch floor on slender legs were located at the front edge of the porch flanking two steps.

Barn - c. 1918

The wood-frame, Dutch gambrel-roofed hay barn is located to the northeast of the house near the present-day rear border of the nominated area.

The barn has a concrete foundation and is clad in weatherboards finished with corner boards on the east, west, and north elevations; the south is clad in shingles of varying widths. The original cedar roof is covered with corrugated metal. The east and west elevations are almost identical. Both have large, centrally-located sliding wooden doors top-hung from roller racks, and small sliding wooden doors top-hung from roller racks on the north ends. Both have rows of four-light windows on their south ends but the west façade has four windows and east five. The east elevation has a one-story, shed-roofed, open storage structure attached to the wall. The roof beams appear original, but the corrugated metal roof and wooden roof support posts were replaced at unknown dates.

The south elevation has a louvered vent in the gable peak, and two Dutch doors at ground level, one at each corner. The doors are made of vertical boards and are set flush with the wall plane. They open on strap hinges. In general, the south elevation is more weathered than the other facades but is in good repair overall except for some damage to the louver and some other minor problems.

The north elevation has a hay loft opening at the gable peak, with a roller door running on vertical tracks. Small four-light windows flank the door tracks at ground level.

The main floor interior is divided into two main spaces. The larger, to the south, occupies approximately 2/3 of the space. It has a concrete floor, and among other uses, housed livestock in the southwest and southeast corners. No stall walls still exist, but the floor is lower in these areas. The smaller space to the north is raised slightly above the concrete floor and has a wooden floor. It is subdivided into different grain storage compartments. The wall between the two spaces has a central wooden door. The loft has one large open space and is accessed via a ladder which is moved into place when needed. The large sliding doors to the exterior on the east and west elevations are strengthened with boards forming an "x."

(Expires 5/31/2012)

Heye H. and Eva Meyer Farmstead

Name of Property

Clark County, Washington
County and State

The barn has been used for many agricultural activities in addition to hay storage, including livestock housing, berry processing, and storage of equipment, grain, alfalfa, tools, and harvest supplies such as shallow wooden baskets for berry picking.

It is currently used for general storage and berry processing.

Garage - c. 1918

Located to the northwest of the house near to an entrance to the property off of NE 50th Avenue, the wood-frame, gable-roofed garage is set on a concrete foundation. The gable, like that of the house, is oriented north-south. The slightly extended eaves have exposed rafter ends on the east and west elevations. The walls are sheathed with weatherboards finished with cornerboards. Double doors made of weatherboard and outlined with a narrow wood frame open outward on the north elevation via strap hinges. There are two small, four-light wood-frame windows on the west elevation, and a wood-frame door at the southwest corner of the south elevation.

Pump House – c. 1918

The gable-roofed concrete block pump house is set on a concrete foundation and is located directly north of and close to the northeast corner of the house; the gable is oriented north-south. A concrete path leads from the enclosed back porch of the house to the pump house door. The front-gable roof has exposed rafter tails and the gable is shingled to match the house. The shingles project slightly from the plane of the concrete block walls and are finished at the base with molding.

Door access is from the south via a three-panel wood door with upper window. The door is set slightly off-center to the east, and has one concrete step leading to a wooden threshold set over a row of header bricks. The small double-hung wood-frame windows placed centrally on the north and west facades have four-over-four fixed lights and are set flush with the wall but have slightly projecting wooden sills.

The building stands over a deep well which was originally hand-dug but later drilled. The pump house was also used for milk storage. A rope-operated, wooden dumbwaiter-type device for lifting milk containers up and down from a below-ground cooling area still exists but is not in use. The interior has a wood floor and an opening to the below-ground area accessed by wooden stairs.

Workshop – c. 1918

The one-and-half story with half-basement wood-frame workshop has an east-west metal-covered gable roof with a central brick chimney and exposed rafter tails. The walls are clad with weatherboards finished with cornerboards. The foundation is brick at the east end and concrete on the west end. The east and west gable peaks each have a single light window.

The east (primary) elevation has a large, sliding wooden access door with a concrete threshold. The west façade has three sets of paired four-light square windows. The south elevation has two bands of four-light windows – one with four at the west end, and a band of three at the east end.

(Expires 5/31/2012)

Heye H. and Eva Meyer Farmstead

Name of Property

Clark County, Washington
County and State

The west end has an all-concrete half-basement that is dug into the slope. The double layers of wooden doors reflect the security needed for the storage of dynamite. Heye Meyer was a licensed purveyor of dynamite for an unknown period of time which includes 1941. The doors are topped by a small metal pent roof to shed rain.

The interior main floor is divided into roughly equal spaces. Both portions have some perimeter shelving, counter space, and a sink. Double wooden doors which have been refinished connect the spaces. The east half has a concrete floor; the west half has a wood floor. Marks on the eastern wall of the west half indicate when screen-filled tobacco drying racks once stood. The eastern portion has a staircase in the southeast corner that provides access to the half story. The stair treads are hand-mitered into the side support structure.

The building, which originally had wood stoves in each portion of the main floor, was used for tobacco drying, general shop and storage purposes, and dynamite storage.

The building is currently utilized as hobby space and storage. The former dynamite storage area is empty.

Storage Shed- c. 1935

The gable-roofed wooden storage shed is situated directly to the east of and close to the house; the gable is oriented east/west. The walls are formed by wide vertical wooden boards which are set with slight openings between them and are affixed to wooden poles. The poles on the west end appear to be re-purposed porch roof supports. The floor is dirt. The north façade has a large entrance with an arched opening located to the west which leads into a single open space. A band of three horizontal wood-frame fixed lights are set centrally in the wall above a hinged wall portion which can be unfastened on the interior to swing down to create an opening. The opening corresponds with a wooden counter on the interior. The opening and counter indicate that the building may have been used for produce sales and/or for farmworkers to turn in harvested produce and receive payment.

The building is currently used for storage.

Smokehouse – c. 1918

The smokehouse is a small, square, gable-roofed wood-frame building clad and roofed with corrugated tin. A metal door on the south elevation with iron strange hinges and clasp allows access to the smoking equipment within. The smokehouse, which is protected with a plastic tarp, is not currently in use.

Non-contributing

The wood-frame, one-story weatherboard-clad **chicken coop** with poured concrete foundation is located to the northeast of the house and dates to c. 1918. A raised wooden walkway leads from the

(Expires 5/31/2012)

Heye H. and Eva Meyer Farmstead

Name of Property

Clark County, Washington

County and State

gravel road to a wooden porch with a railing at the west end of the building. A wood door on the west elevation appears to be a re-purposed residential door. A clerestory window composed of four-light square wooden windows set into an asymmetrical roof provides light from the south. The corrugated metal roof, the ridge of which runs east-west, has exposed rafter ends. Alterations include the addition of three large vinyl-clad windows on the south elevation. The central window has a single fixed pane and is flanked by slightly larger one-over-one windows.

The chicken coop was modified into a meeting room by the previous owners. The interior has wood floors with boards running east/west, and a central wood stove set onto a rectangle of tile. The wooden walls are formed of vertical boards on the north, diagonal boards on the east. The west wooden wall has been covered with wall board and has a set of wooden floor cabinets. The south wall is primarily windows.

Heye H. and Eva Meyer Farmstead Name of Property

Clark County, Washington County and State

8. Statement of Significance	
Applicable National Register Criteria	Areas of Significance
(Mark "x" in one or more boxes for the criteria qualifying the property for National Register listing.)	(Enter categories from instructions.)
ioi ivational ixegister listing.)	Agriculture
A Property is associated with events that have made a significant contribution to the broad patterns of our history.	Politics/Government
X B Property is associated with the lives of persons significant in our past.	<u> </u>
Property embodies the distinctive characteristics of a type, period, or method of construction or represents the work of a master, or possesses high artistic values, or represents a significant and distinguishable entity whose components lack individual distinction.	Period of Significance c. 1917 - 1965
D Property has yielded, or is likely to yield, information important in prehistory or history.	Significant Dates c. 1917 1938
Criteria Considerations (Mark "x" in all the boxes that apply.)	
Property is:	Significant Person (Complete only if Criterion B is marked above.)
A Owned by a religious institution or used for religious purposes.	Meyer, Heye
	Meyer, Eva
B removed from its original location.	Cultural Affiliation
C a birthplace or grave.	
D a cemetery.	<u>-</u> .
E a reconstructed building, object, or structure.	Architect/Builder
F a commemorative property.	Unknown
G less than 50 years old or achieving significance within the past 50 years.	<u> </u>
	

OMB No. 1024-0018 (Expires 5/31/2012)

Heye H. and Eva Meyer Farmstead Name of Property

Clark County, Washington County and State

Statement of Significance Summary Paragraph

(Provide a summary paragraph that includes level of significance and applicable criteria.)

The Heye and Eva Meyer House and related buildings are significant at the local level, criteria A and B, for their associations with the Meyers, who were very active with major Clark County institutions such as the Grange, Clark Public Utilities, and the Fort Vancouver Regional Library District during critical decision-making and growth periods. At the time of his death, Clark Public Utilities District founder Heye was the longest-serving utilities commissioner in the state. When the Meyers purchased their property, agriculture was one of the top three industries in the county. Today, the house and outbuildings represent the historically prevalent but increasingly rare rural landscape of Clark County.

The period of significance dates of c. 1917 – 1965 represent the time period of ownership and residency of the property by Eva Meyer, and encompass the ownership and residency of Heye Meyer, who passed away in 1961.

Narrative Statement of Significance (Provide at least one paragraph for each area of significance.)

Historical Narrative

Born in Germany on January 22, 1885, Heye H. Meyer emigrated from Bremen to the United States in 1891, landing in Baltimore with his family on the seventh of August that year via the ship *Hermann*, where they traveled in steerage. His family at the time was formed of parents, Heinr/Heye J., age 32 and a farmer, and Mata/Meta (birth name Grussing), age 31, and three siblings, Jelde, Antje/Anna, and Marie/Mary. They were bound for Nebraska, and lived there until at least 1894, when another child, John, was born. Heye was a United States citizen by virtue of his father's naturalization. The 1900 census records all of them save Jelde living in Watonga, Oklahoma, northwest of Oklahoma City, and having had two more children, Sena/Cena, and Kretea (sp?). The 1910 census records father Heye and three children still living in Watonga. Son Heye had gone elsewhere and doesn't appear to have been documented in the 1910 census, and mother Meta had died in 1903. Heye Sr. lived until 1936. (Heye Jr. may have lived in Sherman County, Kansas during this time as he placed an ad in the Morning Oregonian in July of 1916 offering 320 acres of land there with a residence, wells, and outbuildings for sale or trade for property in Washington or Oregon.)

Heye Jr. appeared again in public records in 1914 working as a watchman for the Washington State School for the Deaf, and apparently living on campus. The Polk directory for 1916 records the same information, and he registered for the World War I draft in Clark County. He married Eva Livengood in Vancouver on May 24, 1915. (He may have had a previous marriage to Sarah Meyer, but research could not confirm that the Heye Meyer who was divorced from Sarah Meyer in Multnomah, County, Oregon in 1914 was the subject Heye Meyer.) At the time of their marriage, the Meyers lived in a Clark County that was still very rural, but also had a terminus of the Spokane, Portland, and Seattle Railroad and was on the verge of having an Interstate Bridge which would replace the ferry to

(Expires 5/31/2012)

Heye H. and Eva Meyer Farmstead

Name of Property

Clark County, Washington
County and State

Oregon and significantly improve interstate transportation. The growing modern city of Vancouver, with electric power and light, a phone system, gravity-fed water, a 100-room hospital, two newspapers, and street cars, was about to add a United States Federal Building.

Heye followed his father into farming when he and Eva purchased property together in 1917 or 1918 in an area long-known as Pleasant Valley, naming their 52-acre farm Pleasant Acres. The locale was named by Hudson's Bay Company trappers as early as the 1830s, who literally found the area pleasing. Euro American settlement in this part of the county began in the 1860s but remained sparse into the 1880s. A map from 1883 shows only a few residents in the vicinity – "Ricketts," "Clark," and "Padden," along with three mills belonging to "Marble," "Walker," and "Palmer." The most established road at that time appears to be one that follows the general course of today's St. John's Boulevard.

An 1888 map of the county shows the owner of the Meyer's property as "T. Twombly," and that the area had developed enough to have seven property owners just on Section 30. A county road roughly bisecting the section to the south of the Meyer's property connected with today's St. John's Boulevard to the east, and with a road approximating today's Salmon Creek Avenue to the west. By 1914, just prior to the Meyer's land purchase, the crossroads of today's NE 50th Avenue and 139th Street was established, with about seven residences in the vicinity. The communities of Barberton and Glenwood were nearby, to the south and north, respectively.

When they purchased the property, a two-room wooden building with interior walls sheathed with cedar planks was extant. Oral tradition passed on by Eva Meyer recounts that the interior of the building was made from cedar logs which had been cut by the Hudson's Bay Company (HBC) in 1845 and shipped to England as ballast. They were returned from England, also as ballast, after having been milled into 7-inch wide by 1 ¾ inch deep planks with sides indented about ½ inch, and used in a building at or near Fort Vancouver in the early 1850s. Research by a journalist from the local newspaper *The Columbian* and a local historian in 1965 did not reveal a direct correlation with a specific building of the HBC, but oral tradition further reports that the Twombly/Trombley family dismantled an HBC building and re-used the lumber on their property to build a two-room cabin, which included this same parcel later purchased by the Meyers. Eva Meyer shared a photograph with *The Columbian* in 1965 that showed a modest, two-room, gable-roofed wooden building which stood on the property when she and Heye purchased it from Curtis Newton. The Meyers lived in the building but subsequently added on to it in 1925 to the rear and to the south and substantially remodeled the exterior to present the Craftsman style exterior it retains today. Clark County property records indicate a date of construction of 1867.

Heye and Eva grew, among other things, hay, alfalfa, blueberries, grapes, filberts, and walnuts. They raised livestock for personal use and raised chickens commercially and sold eggs. They were known for their experimentation with planting different types of trees, including ones such as redwoods and magnolias that are not typical of this area, and grafting and growing different varieties of the same

(Expires 5/31/2012)

Heye H. and Eva Meyer Farmstead

Name of Property

Clark County, Washington
County and State

fruit. Very notably, Heye successfully raised tobacco, which was an extremely rare accomplishment in Washington. At the time they began farming together in c. 1918, agricultural production was on the rise in Clark County. In 1910, 13,144 acres were in production. By 1920, that figure had risen to 18, 818. Agricultural buildings in 1910 numbered 2,384. In 1920, there were 4,769. Crop production increased from 1,593,000 units in 1910 to 4,293,064 units in 1920.

Heye and Eva had been farming several years when they joined the Minnehaha Grange in 1925, apparently first to take advantage of the insurance offered. The county had about 15 grange chapters at that time, with about 1500 members, and membership was still growing; the Minnehaha Grange, of which the Meyers were members, alone increased from 107 members in 1925 to 200 by 1927. The Minnehaha Grange offered recreational activities such as card parties and dances in addition to agricultural education and political advocacy. The Meyers' Grange activities grew to become a major part in their lives. The national Grange movement, begun in 1867 to address challenges faced by farmers, had spread throughout the nation by 1873 to serve the social, economic, and educational needs of its members, and to represent their political aspirations. The Vancouver Grange was established on April 15, 1874, but despite growing achievements nationally, the success of the Grange movement in Washington fluctuated. In 1889, a group of Grange members from Clark County petitioned the Oregon State Grange for help with forming the same in Washington. In September, 1889, representatives of 16 Washington Territory Granges met in Camas under the tutelage of the Oregon ambassadors to create a State Grange at virtually the same time Washington became a state.

During his Grange involvement, Heye served as the Master of the Minnehaha Grange, as State Executive Committeeman, and State Grange Deputy. His directorship of the Grange Insurance Association lasted for 25 years. He was also a member of the Pomona (a county-wide level), State, and National Granges. In addition to general administrative tasks, his organizational responsibilities included ceremonial ones, such as officiating at the installation of officers at the local and state levels, and directing political advocacy activities such as the Grange movements to secure enough signatures on a petition of a blanket primary ballot initiative and rural electrification.

Heye's work with agricultural cooperation through his Grange activities seemingly led naturally to a strong belief in publicly-owned, cooperative power production. Grange members nationally were a major proponent of rural electrification, and the Washington State Grange greatly supported the act authorizing the creation of public utility districts in Washington. Public utility districts (PUDs) are formed by a vote of the citizens in a specified area; in Washington, most of them correspond with county boundaries. Basically, PUDs are overseen by non-partisan boards which create policies, set rates, and hire managers.

Public Utility District No. 1 of Clark County (later renamed Clark Public Utilities) was approved by voters on November 8, 1938 by a count of 9,629 to 7,006. Heye was elected president of the PUD Board at the organizational meeting on December 8 of that year, and subsequently served in that position for 22 years, prior to being elected as secretary. The PUD board exercised many complex and

(Expires 5/31/2012)

Heye H. and Eva Meyer Farmstead

Name of Property

Clark County, Washington
County and State

far-reaching responsibilities, ranging from ordering power poles to acquiring customers to negotiating with the Bonneville Power Administration for power supplies, including those need to supply power to a World War II era intensively-populated Vancouver.

In the early years, the Board began multi-year negotiations which were acrimonious and occasionally litigious to purchase the Clark County operations of private rivals, such as Northwestern Electric (completed in 1948), Portland General Electric (completed in 1946), Western Light and Power of Camas, and Inland Light and Power. From one customer in 1942, AIRCO, the PUD has grown to serve the entire county. In 1951, the board also took on the responsibility of operating a previously privately-owned water supply system for the Hazel Dell area. By mid-1952, the original 347 water customers had grown to more than 700, and today the water utility has grown into one of the 10 largest in the state.

Heye continued on the board until the end of his life. Injuries suffered from a fall from a tree in late 1959 at age 70 caused him to miss a couple of months of meetings, and seem to have led to him stepping down from chair of the PUD commission to serve as secretary beginning in December 1960. He died from a heart attack on August 13, 1961 at the age of 76 following a fishing trip, and was at that time the longest-serving public utility district commissioner in the state. At his death, the widely-respected Meyer was serving as the local representative to the Washington PUD Association. In 1962, the Clark County PUD Board named the then-new Heye Meyer substation south of Battle Ground in memory of him. Eva ceremoniously turned on the switch to start operations there in October of that year. Meyer also left behind a strong Grange movement in Clark County, with a column devoted to it in the local *Columbian* newspaper, and 17 chapters in addition to the county-wide Pomona Grange.

Eva's professional and volunteer activities revolved around education, agriculture, and the Grange. Records differ as to her birthplace and date, but her obituary records her birth as December 21, 1888 in Kansas as one of the 11 children of Leonard Clay and Annie Moyes Livengood. (She may have been born in Cameron, Missouri, however, in 1887). She had made her way to Clark County by 1912, when she began teaching eight grades at the one-room Pleasant Valley School. She remained a teacher at Pleasant Valley for many years, and eventually also taught in the Orchards area. After 1932, Pleasant Valley School was located at Salmon Creek Avenue and NE 50th Avenue. (Today's Pleasant Valley School, located a couple blocks north of the Meyer property, was not built until 1976). She shared Heye's farming and Grange activities. Within the latter realm, she was a member of the Minnehaha, Pomona, State, and National Granges. For Minnehaha, she served as home economics chair, was elected lecturer, and was Master from 1933-34. Well-known for her acumen as a cook, she contributed to the growth of the Clark County Fair and won many awards there for food preparation. Between 1942 and 1958, she served on the board of what became the Fort Vancouver Regional Library district (FVRL) and served as chair in at least 1956. During this era, the Vancouver library expanded to serve the huge World War II population influx; the Clark County Library System, the state's first rural library district, was formed; and in 1950 the FVRL district, the state's first inter-county rural library district, was formed. The FVRL has grown to serve more than 447,000

(Expires 5/31/2012)

Heye H. and Eva Meyer Farmstead

Name of Property

Clark County, Washington
County and State

people in four counties today. Eva was instrumental in the development of the Vancouver City library property at Mill Plain and Fort Vancouver Way in 1963, contributed books on public power to the new library, and played a major role in creating landscape plans for the grounds.

In 1965, Eva sold the farm property to Mr. and Mrs. George Philbrook and moved to the Carter Apartments in Hazel Dell. She died on March 21, 1980. Both Heye and Eva are interred in Park Hill Cemetery in Vancouver.

Current owner Gary Phillips purchased the property from John Philbrook, who inherited the property from his parents, and has owned the property for four years.

9. Major Bibliographical References

Bibliography (Cite the books, articles, and other sources used in preparing this form.)

"About FVRL." (Fort Vancouver Regional Library District)

Arneson, Kathy. "Legends, Facts Weave Vague Picture of Past In House Linked to Fort Vancouver Era." *The Columbian*. 9 August 1965.

Baltimore Passenger Lists. www.Ancestry.com

Beck, Bob. "It Still is a Pleasant Valley." *The Columbian*. Undated article in the collections of the Clark County Historical Museum.

Clark County Auditor, Marriage Records. "Heye Meyer and Eva Livengood."

http://www.digitalarchives.wa.gov/Record/View/9084C5C0768AAEA4F5900ADBA83B4EAD.

Columbian, The Staff. "Heye Meyer." The Columbian. http://www.columbian.com/history/profiles/meyer/; 1989.

"Dicker Begins for Utilities." Morning Oregonian. 29 February, 1940.

Downing, Alfred, Corps of Engineers. *A Map of the Country in the Vicinity of Vancouver Barracks, Washington Territory*. March, 1883.

"Eva Meyer." The Columbian. 23 March 1980.

"Five Divorces Granted." Morning Oregonian. 5 April 1914.

"For Sale or Trade." Morning Oregonian. 23 July 1916.

Habersham, R.A. Map of Clarke County Washington Territory. 1888.

"Heye Meyer from Germany to Nebraska in 1891." www.germanimmigrants1890s.com/index.php?id=310729

"History." Clark Public Utilities. http://www.clarkpublicutilities.com/index.cfm/aboutus/history/

"Hurt Chairman Back." Morning Oregonian. 8 January 1960.

Johns, Helen. Twenty-five Years of the Washington Library Association. Pacific Books. 1956.

http://books.google.com/books?id=8MMXAAAAIAAJ&q=%22heye+meyer%22&dq=%22heye+meyer%22&hl=en&sa=X&ei=8-xtU9D0DYiEogT6m4CgCw&ved=0CE8Q6AEwCDgU

Landerholm, Carl. Vancouver Area Chronology 1784-1958. Vancouver, Washington. 1960.

Meyer, Heye. World War I Draft Registration Card. 12 September 1915. Ancestry. Com

Meyer, Meta. http://www.findagrave.com/cgi-bin/fg.cgi?page=gr&GRid=30776896

Norwood, Gus. Washington Grangers Celebrate a Century. Seattle: Washington State Grange. 1988.

"Petition Signed by 5000." Morning Oregonian. 14 September 1934.

Phillips, Gary. Oral interviews. 3 May 2014 and 12 July 2014.

Polk's Vancouver Directory. Seattle: R.L. Polk and Company, Inc. 1914 – 1962 editions.

Public Power Council. Public Power Chronicle. Portland: Public Power Council. 2002.

Heye H. and Eva Meyer Farmstead

Name of Property

(Expires 5/31/2012)

Clark County, Washington

County and State

"PUD Opens Bids to Buy More Poles." Columbian. 15 August 1961. "PUD Pioneer Heye Meyer Dies Sunday." The Columbian. 14 August 1961. "Seven Granges Install." Morning Oregonian. 6 January 1932. Taylor, E.A. and F.R. Yoder. Rural Social Organization of Clark County. Bulletin #225. Pullman, WA: State College of Washington, Agricultural Experiment Station. April 1928. U.S. Geological Survey. Portland Quad. July, 1905 reprinted 1914. "Water System Receipts Rise." Morning Oregonian. 29 February 1952. Previous documentation on file (NPS): Primary location of additional data: preliminary determination of individual listing (36 CFR 67 has been State Historic Preservation Office Other State agency requested) Federal agency previously listed in the National Register previously determined eligible by the National Register Local government designated a National Historic Landmark University recorded by Historic American Buildings Survey # x Other Clark County Public Utilities records, SW Name of repository: WA Regional Archives, Olympia, WA recorded by Historic American Engineering Record # recorded by Historic American Landscape Survey # Historic Resources Survey Number (if assigned): 10. Geographical Data **Acreage of Property** 3 acres (Do not include previously listed resource acreage.) **UTM References** NAD 1927 or NAD 1983 (Place additional UTM references on a continuation sheet.) Zone Zone Easting Northing Easting **Northing** Zone Easting Northing Zone Easting Northing Or Latitude/Longitude Coordinates (enter coordinates to 6 decimal places) 45°43'15.69"N 122°37'12.22"W Latitude Longitude Latitude Longitude 2 Longitude Latitude Latitude Longitude

Verbal Boundary Description (Describe the boundaries of the property.)

A rectangular 3-acre southwestern portion of "86 Lot 1, Sec 30 T3NR2E WM 5.01 A" (13705 NE 50th Ave) with the north/south dimension being 335 feet and the east/west dimension being 435 ft.

Boundary Justification (Explain why the boundaries were selected.)

(Expires 5/31/2012)

Heye H. and Eva Meyer Farmstead	Clark County, Washington
Name of Property	County and State

The boundaries comprise the portion of the property originally owned by Heye and Eva Meyer that contains the residential and agricultural buildings built and/or used by them during their ownership.

11. Form Prepared By	
name/title Holly K. Chamberlain	
organization	date <u>7/14/2014</u>
street & number 2223 G St	telephone <u>360-921-5992</u>
city or town Vancouver	state WA zip code 98663
e-mail <u>mitchamb@pacifier.com</u>	

OMB No. 1024-0018 (Expires 5/31/2012)

Heye H. and Eva Meyer Farmstead

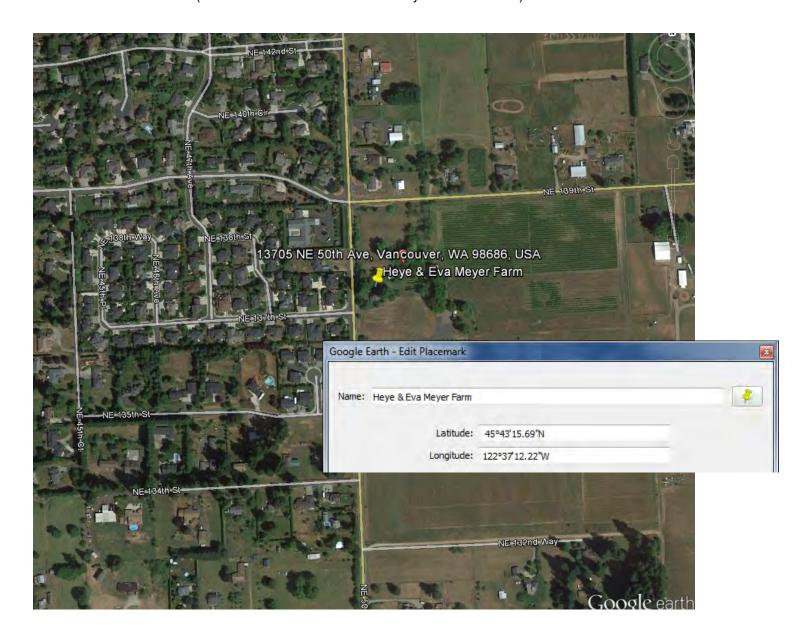
Name of Property

Clark County, Washington County and State

Additional Documentation

Submit the following items with the completed form:

- Maps:
- A **Sketch map** for historic districts and properties having large acreage or numerous resources
- **Additional items:** (Check with the SHPO or FPO for any additional items.)

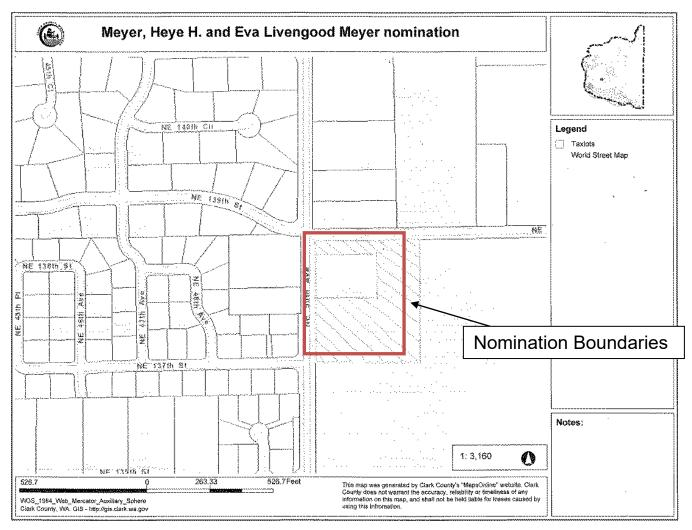


Google Earth map indicating latitude and longitude.

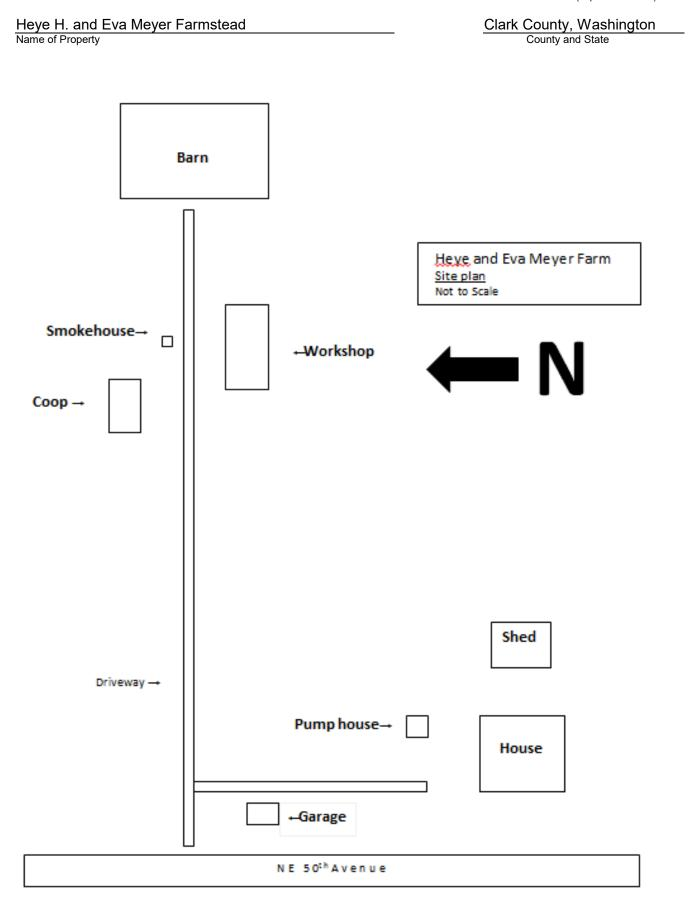
Heye H. and Eva Meyer Farmstead

Name of Property

Clark County, Washington County and State



Tax Parcel Map indicating nomination boundaries.



Site Plan indicating various resources within boundaries of nomination.

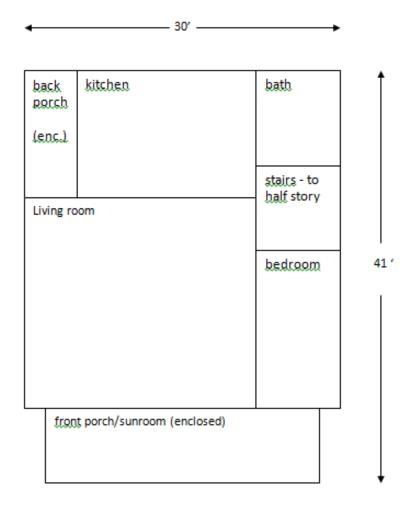
Heye H. and Eva Meyer Farmstead

Name of Property

Clark County, Washington County and State

Heye and Eva Meyer Farm Floor Plan – 1st floor Not to scale





NE 50th Avenue

Heye H. and Eva Meyer Farmstead

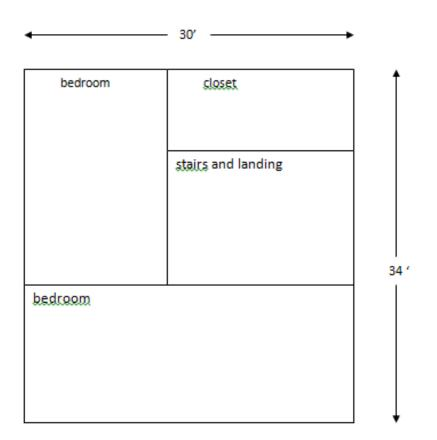
Name of Property

Clark County, Washington

County and State

Heye and Eva Meyer Farm Floor Plan - 2nd floor Not to scale





NE 50th Avenue

Heye H. and Eva Meyer Farmstead

Name of Property

Clark County, Washington
County and State



Eva L. Meyer, center (the older looking woman with the grey hair) in her role as chair of the library district board, giving Chris Stevenson, Clark County librarian, the keys to the then-new bookmobile. Photo c.1955.

(Photo courtesy of archives of the Fort Vancouver Regional Library District)

Heye H. and Eva Meyer Farmstead Name of Property

Clark County, Washington County and State



Heye H. Meyer. Photo c.1955. (Photo courtesy of archives of Clark County PUD)

Heye H. and Eva Meyer Farmstead

Name of Property

Clark County, Washington

County and State



Clark County PUD brochure.

Left to right: Joseph Ast, V.M. Cleaveland (standing), Heye H. Meyer, and L.M. Jones. Photo c.1948.

(Photo courtesy of archives of Clark County PUD)

Heye H. and Eva Meyer Farmstead

Name of Property

Clark County, Washington County and State

Photographs:

Submit clear and descriptive photographs. The size of each image must be 1600x1200 pixels at 300 ppi (pixels per inch) or larger. Key all photographs to the sketch map.

Heye and Eva Meyer House Name of Property:

Vancouver **City or Vicinity:**

County: Clark State: Washington

Photographer: Holly Chamberlain

7/12/2014 **Date Photographed:**

Description of Photograph(s) and number: west (primary) façade of house



Heye H. and Eva Meyer Farmstead

Name of Property

Clark County, Washington County and State

Heye and Eva Meyer House Name of Property:

Vancouver **City or Vicinity:**

State: Washington County: Clark

Holly Chamberlain Photographer:

7/12/2014 **Date Photographed:**

north façade of house Description of Photograph(s) and number:



Heye H. and Eva Meyer Farmstead

Name of Property

Clark County, Washington
County and State

Name of Property: Heye and Eva Meyer House

City or Vicinity: Vancouver

County: Clark State: Washington

Photographer: Holly Chamberlain

Date Photographed: 7/12/2014

Description of Photograph(s) and number: east and north façades of house



Clark County, Washington

County and State

Heye H. and Eva Meyer Farmstead

Name of Property

Name of Property: Heye and Eva Meyer House

City or Vicinity: Vancouver

County: Clark State: Washington

Photographer: Holly Chamberlain

Date Photographed: 5/3/2014

Description of Photograph(s) and number: south façade of house



OMB No. 1024-0018 (Expires 5/31/2012)

Heye H. and Eva Meyer Farmstead

Clark County, Washington County and State

Name of Property

Heye and Eva Meyer House Name of Property:

City or Vicinity: Vancouver

State: Washington Clark County:

Holly Chamberlain Photographer:

7/12/2014 **Date Photographed:**

Description of Photograph(s) and number: house, interior, living room looking east



Heye H. and Eva Meyer Farmstead

Clark County, Washington
County and State

Name of Property

Name of Property: Heye and Eva Meyer House


City or Vicinity: Vancouver

County: Clark State: Washington

Photographer: Holly Chamberlain

Date Photographed: 7/12/2014

Description of Photograph(s) and number: house, interior, detail of living room fireplace to northwest



Heye H. and Eva Meyer Farmstead

Clark County, Washington
County and State

Name of Property

Name of Property: Heye and Eva Meyer House

City or Vicinity: Vancouver

County: Clark State: Washington

Photographer: Holly Chamberlain

Date Photographed: 7/12/2014

Description of Photograph(s) and number: house, interior, stair hall on half story looking south



OMB No. 1024-0018 (Expires 5/31/2012)

Heye H. and Eva Meyer Farmstead

Clark County, Washington County and State

Name of Property

Heye and Eva Meyer House Name of Property:


City or Vicinity: Vancouver

State: Washington Clark County:

Holly Chamberlain Photographer:

7/12/2014 **Date Photographed:**

Description of Photograph(s) and number: house, interior, typical door, half story looking east



Heye H. and Eva Meyer Farmstead

Clark County, Washington County and State

Name of Property

Heye and Eva Meyer Barn Name of Property:

City or Vicinity: Vancouver

State: Washington Clark County:

Holly Chamberlain Photographer:

7/12/2014 **Date Photographed:**

barn west and south façades with grape vines in foreground **Description of Photograph(s) and number:**



Clark County, Washington

County and State

Heye H. and Eva Meyer Farmstead

Name of Property

Name of Property: Heye and Eva Meyer Barn


City or Vicinity: Vancouver

County: Clark State: Washington

Photographer: Holly Chamberlain

Date Photographed: 7/12/2014

Description of Photograph(s) and number: barn south façade



Clark County, Washington

County and State

Heye H. and Eva Meyer Farmstead

Name of Property

Name of Property: Heye and Eva Meyer Barn

City or Vicinity: Vancouver

County: Clark State: Washington

Photographer: Holly Chamberlain

Date Photographed: 7/12/2014

Description of Photograph(s) and number: barn west and south façades



Clark County, Washington

Name of Property County and State

Heye and Eva Meyer Barn Name of Property:

City or Vicinity: Vancouver

Heye H. and Eva Meyer Farmstead

State: Washington Clark County:

Holly Chamberlain Photographer:

Date Photographed: 7/12/2014

barn north façade Description of Photograph(s) and number:



3 No. 1024-0018 (Expires 5/31/2012)

Clark County, Washington

County and State

Heye H. and Eva Meyer Farmstead

Name of Property

Name of Property: Heye and Eva Meyer Barn

City or Vicinity: Vancouver

County: Clark State: Washington

Photographer: Holly Chamberlain

Date Photographed: 7/12/2014

Description of Photograph(s) and number: barn east façade



OMB No. 1024-0018 (Expires 5/31/2012)

Clark County, Washington

County and State

Heye H. and Eva Meyer Farmstead

Name of Property

Name of Property: Heye and Eva Meyer Barn

City or Vicinity: Vancouver

County: Clark State: Washington

Photographer: Holly Chamberlain

Date Photographed: 7/12/2014

Description of Photograph(s) and number: barn interior ground story looking southeast



Heye H. and Eva Meyer Farmstead Name of Property

County and State Heye and Eva Meyer Barn

Clark County, Washington

City or Vicinity: Vancouver

Name of Property:

State: Washington Clark County:

Gary Phillips Photographer:

7/12/2014 **Date Photographed:**

Description of Photograph(s) and number: barn, interior, loft looking northwest



Clark County, Washington

County and State

Heye H. and Eva Meyer Farmstead

Name of Property

Name of Property: Heye and Eva Meyer Barn

City or Vicinity: Vancouver

County: Clark State: Washington

Photographer: Holly Chamberlain

Date Photographed: 7/12/2014

Description of Photograph(s) and number: barn west façade – detail of the four-light windows typical of many buildings on the property



Heye H. and Eva Meyer Farmstead

Clark County, Washington
County and State

Name of Property

Name of Property: Heye and Eva Meyer Pump House

City or Vicinity: Vancouver

County: Clark State: Washington

Photographer: Holly Chamberlain

Date Photographed: 7/12/2014

Description of Photograph(s) and number: pump house south and east façades



Clark County, Washington

County and State

Heye H. and Eva Meyer Farmstead Name of Property

Heye and Eva Meyer Pump House Name of Property:

City or Vicinity: Vancouver

State: Washington Clark County:

Holly Chamberlain Photographer:

Date Photographed: 7/12/2014

pump house north and west façades **Description of Photograph(s) and number:**



Clark County, Washington

County and State

Heye H. and Eva Meyer Farmstead

Name of Property

Name of Property: Heye and Eva Meyer Workshop

City or Vicinity: Vancouver

County: Clark State: Washington

Photographer: Holly Chamberlain

Date Photographed: 7/12/2014

Description of Photograph(s) and number: workshop east (primary) and north façades



Heye H. and Eva Meyer Farmstead

Name of Property

Clark County, Washington County and State

Heye and Eva Meyer Workshop Name of Property:

Vancouver **City or Vicinity:**

State: Washington Clark County:

Holly Chamberlain Photographer:

7/12/2014 **Date Photographed:**

workshop south façade **Description of Photograph(s) and number:**



Heye H. and Eva Meyer Farmstead

Name of Property

Clark County, Washington County and State

Heye and Eva Meyer Workshop Name of Property:

Vancouver **City or Vicinity:**

State: Washington Clark County:

Holly Chamberlain Photographer:

7/12/2014 **Date Photographed:**

workshop west façade with entry to dynamite storage area Description of Photograph(s) and number:



Clark County, Washington

Name of Property County and State

Heye and Eva Meyer Workshop Name of Property:

Vancouver **City or Vicinity:**


Heye H. and Eva Meyer Farmstead

State: Washington Clark County:

Holly Chamberlain Photographer:

7/12/2014 **Date Photographed:**

workshop, interior, main floor, looking west **Description of Photograph(s) and number:**



Heye H. and Eva Meyer Farmstead

Name of Property

Clark County, Washington County and State

Heye and Eva Meyer storage shed Name of Property:

Vancouver **City or Vicinity:**

State: Washington Clark County:

Holly Chamberlain Photographer:

7/12/2014 **Date Photographed:**

storage shed, north (primary) and west facades Description of Photograph(s) and number:



Heye H. and Eva Meyer Farmstead

Name of Property

Clark County, Washington County and State

Heye and Eva Meyer garage Name of Property:


Vancouver **City or Vicinity:**

State: Washington Clark County:

Holly Chamberlain Photographer:

7/12/2014 **Date Photographed:**

Description of Photograph(s) and number: garage, north (primary) and east facades



Heye H. and Eva Meyer Farmstead

Name of Property

Clark County, Washington County and State

Heye and Eva Meyer garage Name of Property:

Vancouver City or Vicinity:

State: Washington Clark County:

Holly Chamberlain Photographer:

7/12/2014 **Date Photographed:**

Description of Photograph(s) and number: garage, south and east facades



Heye H. and Eva Meyer Farmstead

Name of Property

Clark County, Washington County and State

Heye and Eva Meyer smokehouse Name of Property:


Vancouver **City or Vicinity:**

State: Washington Clark County:

Holly Chamberlain Photographer:

7/12/2014 **Date Photographed:**

smokehouse, south and east facades **Description of Photograph(s) and number:**



Heye H. and Eva Meyer Farmstead

Name of Property

Clark County, Washington County and State

Heye and Eva Meyer overview of grounds Name of Property:

Vancouver **City or Vicinity:**

County: Clark State: Washington

Holly Chamberlain Photographer:

7/12/2014 **Date Photographed:**

Description of Photograph(s) and number: overview of grounds, looking southwest (left to right: storage

shed, house, pump house)



United States Department of the Interior
National Park Service / National Register of Historic Places Registration Form
NPS Form 10-900
OMB No. 1024-0018

Heye H. and I	Eva Meyer	Farmstead
---------------	-----------	-----------

Name of Property

Clark County, Washington
County and State

Property Owner: (Complete this item at the request of the SHPO or FPO.)			
name Gary W. Phillips			
street & number PO Box 87548	telephone 360-487-9109		
city or town Vancouver	state WA zip code 98687		

Paperwork Reduction Act Statement: This information is being collected for applications to the National Register of Historic Places to nominate properties for listing or determine eligibility for listing, to list properties, and to amend existing listings. Response to this request is required to obtain a benefit in accordance with the National Historic Preservation Act, as amended (16 U.S.C.460 et seq.).

Estimated Burden Statement: Public reporting burden for this form is estimated to average 18 hours per response including time for reviewing instructions, gathering and maintaining data, and completing and reviewing the form. Direct comments regarding this burden estimate or any aspect of this form to the Office of Planning and Performance Management. U.S. Dept. of the Interior, 1849 C. Street, NW, Washington, DC.
























































UNITED STATES DEPARTMENT OF THE INTERIOR NATIONAL PARK SERVICE

NATIONAL REGISTER OF HISTORIC PLACES EVALUATION/RETURN SHEET

REQUESTED ACTION: NOMINATION	
PROPERTY Meyer, Heye H. and Eva	, Farmstead
MULTIPLE NAME:	
STATE & COUNTY: WASHINGTON, Clar	k
DATE RECEIVED: 11/21/14 DATE OF 16TH DAY: DATE OF WEEKLY LIST:	DATE OF PENDING LIST: DATE OF 45TH DAY: 1/07/15
REFERENCE NUMBER: 14001142	
REASONS FOR REVIEW:	
APPEAL: N DATA PROBLEM: N LAND OTHER: N PDIL: N PERI REQUEST: N SAMPLE: N SLR	
COMMENT WAIVER: N ACCEPT RETURN REJE	CT 1 7:15 DATE
	CI TO DATE
ABSTRACT/SUMMARY COMMENTS:	
$\tilde{p}_{n'}$ (c.e.,	AND THE PERSON NAMED IN COLUMN TWO IS NOT THE PERSON NAMED IN COLUMN TWO IS NAMED IN THE PERSON
	11 (1000
RECOM./CRITERIA	
REVIEWER	DISCIPLINE
TELEPHONE	DATE
DOCUMENTATION see attached commen	ts Y/N see attached SLR Y/N
If a nomination is returned to th nomination is no longer under con	



November 17, 2014

Paul Lusignan Keeper of the National Register National Register of Historic Places 1201 "I" Street NW, 8th Floor Washington, D.C. 20005



RE: Washington State NR Nominations

Dear Paul:

Please find enclosed new National Register Nominations form for:

- Kiesow-Gentsch House Spokane County, WA
 (an all-electronic nomination!)
- Si View Park King County, WA
 (an all-electronic nomination!)
- Meyer Farmstead Clark County, WA

 (an all-electronic nomination!)

Should you have any questions regarding these nominations please contact me anytime at (360) 586-3076. I look forward to hearing your final determination on this property.

Sincerely,

Michael Houser

State Architectural Historian, DAHP

360-586-3076

E-Mail: michael.houser@dahp.wa.gov

