


UNITED STATES DEPARTMENT OF THE INTERIOR NATIONAL PARK SERVICE

NATIONAL REGISTER OF HISTORIC PLACES PROPERTY PHOTOGRAPH FORM

t

1024




SEE INSTRUCTIONS IN HOW TO COMPLETE NATIONAL REGISTER FORMS TYPE ALL ENTRIES ENCLOSE WITH PHOTOGRAPH

diversion in which the real sectors in the rea	
1	NAME
	HISTORIC FORMER NORTH DAKOTA EXECUTIVE MANSION
	AND/OR COMMON Old Governor's Mansion (or) Asa Fisher House
2	LOCATION
	CITY TOWNVICINITY OF COUNTY Burleigh STATE N.D.
3	PHOTO REFERENCE MR. FRANK Vy3RAlelc PHOTO CREDIT State Historical Society of North Dakota DATE OF PHOTO Early 20th Cent. Liberty Memorial Building NEGATIVE FILED AT State Capitol Grounds Bismarck, North Dakota 58505
4	IDENTIFICATION
	DESCRIBE VIEW, DIRECTION, ETC. IF DISTRICT, GIVE BUILDING NAME & STREET View: Towards the northwest, showing the front (south) facade and the east side of the building. PHOTO NO. 4
	#1084
	PROPERTY OF THE NATIONAL REGISTER



> UNITED STATES DEPARTMENT OF THE INTERIOR NATIONAL PARK SERVICE


NATIONAL REGISTER OF HISTORIC PLACES PROPERTY PHOTOGRAPH FORM



SEE INSTRUCTIONS IN HOW TO COMPLETE NATIONAL REGISTER FORMS TYPE ALL ENTRIES ENCLOSE WITH PHOTOGRAPH

1	NAME
	HISTORIC FORMER NORTH DAKOTA EXECUTIVE MANSION
	AND/OR COMMON Old Governor's Mansion (or) Asa Fisher House
2	LOCATION
	CITY, TOWNVICINITY OF COUNTY STATE Bismarck Burleigh N.D.
3	PHOTO REFERENCE Mr. FRANK VY BRAIELS
	PHOTO CREDIT State Historical Society of North Dakota DATE OF PHOTO March-1974 Liberty Memorial Building
	NEGATIVE FILED AT State Capitol Grounds Bismarck. North Dakota 58505
4	IDENTIFICATION
	DESCRIBE VIEW, DIRECTION, ETC. IF DISTRICT, GIVE BUILDING NAME & STREET PHOTO NO.
	View: Towards the mortheast, showing the west side and the
	front (south) facade of the building 2
	#2084
	PROPERTY OF THE NATIONAL REGISTER

#2074



> UNITED STATES DEPARTMENT OF THE INTERIOR NATIONAL PARK SERVICE

NATIONAL REGISTER OF HISTORIC PLACES PROPERTY PHOTOGRAPH FORM

FOR NPS US	EONLY			
		4075		
RECEIVED	APR J	. 1975	1	•
				
DATE ENTER	ED	400 1	Ser.	

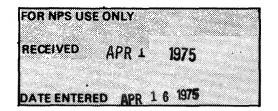
SEE INSTRUCTIONS IN HOW TO COMPLETE NATIONAL REGISTER FORMS TYPE ALL ENTRIES ENCLOSE WITH PHOTOGRAPH

-	
1	NAME
	HISTORIC
	FORMER NORTH DAKOTA EXECUTIVE MANSION
	AND/OR COMMON Old Governor's Mansion (or) Asa Fisher House
2	LOCATION
	CITY, TOWNVICINITY OF COUNTY STATE Bismarck Burleigh N.D.
3	PHOTO REFERENCE FRANK VY 3RA/elz PHOTO CREDIT State Historical Society of North Dakota DATE OF PHOTO March-1974
	NEGATIVE FILED AT Liberty Memorial Building Bismarck, North Dakota 58505
4	IDENTIFICATION
	DESCRIBE VIEW, DIRECTION, ETC. IF DISTRICT, GIVE BUILDING NAME & STREET PHOTO NO.
	View: Towards the northwest, showing the front (South) facade
	and the east side of the building
	#394
	PROPERTY OF THE NATIONAL REGISTER



UNITED STATES DEPARTMENT OF THE INTERIOR NATIONAL PARK SERVICE

NATIONAL REGISTER OF HISTORIC PLACES PROPERTY PHOTOGRAPH FORM



SEE INSTRUCTIONS IN HOW TO COMPLETE NATIONAL REGISTER FORMS TYPE ALL ENTRIES ENCLOSE WITH PHOTOGRAPH

1 NAME				
HISTORIC		7		
AND/OR COMMON	FORMER NORTH D	AKOTA EXECUTIVE MAN	SION	······································
AND/OR COMMON	Old Governor's	Mansion (or) Asa	Fisher House	•
2 LOCATIO	N			
CITY, TOWN		VICINITY OF	COUNTY	STATE
Bis	marck		Burle	eigh N.D.
NEGATIVE FILED AT	Liberty Memor State Capitol Bismarck, Nor			
4 IDENTIFI	CATION			
DESCRIBE VIEW, DI	RECTION, ETC. IF DISTRICT	I, GIVE BUILDING NAME & STREET		ΡΗΟΤΟ ΝΟ.
	rd the southwes the east side o	t, showing the rear f the building	(north) and	3
# 4	74			

PROPERTY OF THE NATIONAL REGISTER

424