UNITED STATES DEPARTMENT OF THE INTERIOR NATIONAL PARK SERVICE

## NATIONAL REGISTER OF HISTORIC PLACES INVENTORY -- NOMINATION FORM

Washington, D.C.

FOR NPS	USEONLY FEB	.,/		
RECEIVE	CER!	2 2 197A		
RECEIVE	D LFD.	· 1310		
	ITERED A		- • • • • • • • • • • • • • • • • • • •	-/~~
DATEEN	ITERED $\omega$	yer		3//X

SEE IN	STRUCTIONS IN HOW T TYPE ALL ENTRIES (			S
NAME				
HISTORIC			•	
	Portage National	Historic Site		
AND/OR COMMON	rortage National	TITOCOTTO DICC		
LOCATION		·		
STREET & NUMBER ${ m F}$	orest Preserve Di	strict, Northwes	st corner of S.	Harlem
Avenue at th	e Chicago Sanitar	ry and Ship Canal	NOT FOR PUBLICATION	
CITY, TOWN			CONGRESSIONAL DISTR	ICT
Forest V	iew	VICINITY OF	4	
STATE		CODE	COUNTY	CODE
Illinois		17	Cook	031
CLASSIFICA	TION			
CATEGORY	OWNERSHIP	STATUS	PRES	ENT USE
DISTRICT	X <sub>PUBLIC</sub>	OCCUPIED	AGRICULȚURE	MUSEUM
BUILDING(S)	PRIVATE	XUNOCCUPIED	COMMERCIAL	$\frac{\mathbf{X}}{\mathbf{PARK}}$
STRUCTURE	<u></u> вотн	WORK IN PROGRESS	EDUCATIONAL	PRIVATE RESIDEN
X.SITE	<b>PUBLIC ACQUISITION</b>	ACCESSIBLE	ENTERTAINMENT	RELIGIOUS
OBJECT	IN PROCESS	YES: RESTRICTED	GOVERNMENT	SCIENTIFIC
	BEING CONSIDERED	XYES: UNRESTRICTED	INDUSTRIAL	_TRANSPORTATION
		NO	MILITARY	_OTHER:
	PROPERTY  nty Forest Preser	:ve	Sea ,	
STREET & NUMBER 536 N. H	arlem		•	
CITY, TOWN			STATE	7
Chicago	OF LEGAL DESCR	VICINITY OF	Ļ. <del>1</del>	llinois
COURTHOUSE.	OF LEGAL DESCR	IF ITON		
REGISTRY OF DEEDS, ETC	County Buildin	ng	•	
STREET & NUMBER	118 N. Clark S	Street		
CITY, TOWN	Chicago		STATE T13	Linois
REPRESENT	ATION IN EXISTI	NG SURVEYS		111015
TITLE National	Survey of Histor	cic Sites and Bu	ildings - Theme	e V -
DATE	*			·
1958		X_FEDERALS	TATECOUNTYLOCAL	
DEPOSITORY FOR SURVEY RECORDS				
SURVET RECURDS				

CONDITION

Martin which will be

CHECK ONE

**CHECK ONE** 

\_\_EXCELLENT

\_\_GOOD

X\_FAIR

\_\_DETERIORATED

\_\_UNEXPOSED

\_\_RUINS

\_UNALTERED XALTERED

X\_ORIGINAL SITE \_\_MOVED

DATE\_

#### DESCRIBE THE PRESENT AND ORIGINAL (IF KNOWN) PHYSICAL APPEARANCE

The Chicago Portage National Historic Site consists of ninetyone wooded acres and contains the west channel of the Des Plaines River (including Laughton's and Stony Fords) and the west portion of Portage Creek. The park is kept in a natural state with a minimum of development (hiking trails, parking lots, restrooms, picnic areas) and is surrounded by residential and commercial developments.

The focal point of the park is Portage Creek. It is approached by a terraced clearing at the end of which is a commemorative boulder and a glass display case, indicating the significance of the site. A path leads from the boulder to the River.

Portage Creek was a link in the Chicago Portage Route which led from the Des Plaines River through Portage Creek to Mud Lake and from there to the south branch of the Chicago River and to Lake Michigan. Depending on the season, part or all of this route might require a In the latter part of the nineteenth century the Des Plaines River was diverted and no longer joins Portage Creek, causing Mud Lake to completely disappear and Portage Creek to become stagnant (it has also become a receptacle for litter). accompanying maps demonstrate how the diversion of the Des Plaines River and the growth of Chicago altered the portage.

The expanding urban developments have obliterated most of the evidences of the Chicago Portage. The original condition of its controlling eastern terminus at the mouth of the Chicago River, Fort Dearborn, and related historic sites, including the short portage made possible by the proximity of sources of the Great Lakes and Mississippi drainages at this point generally, has been lost. study which re-established the route of the portage and its variants in the region revealed that the important portage area at the bend of the Des Plaines retained some of its natural characteristics.

The Cook County Forest Preserve has developed plans to include this site in a larger park area and to identify and interpret its historical and natural elements.

PERIOD	, AF	REAS OF SIGNIFICANCE CH	ECK AND JUSTIFY BELOW	
PREHISTORIC	ARCHEOLOGY-PREHISTORIC	COMMUNITY PLANNING	LANDSCAPE ARCHITECTURE	RELIGION
1400-1499	ARCHEOLOGY-HISTORIC	CONSERVATION	LAW	SCIENCE
1500-1599	AGRICULTURE	ECONOMICS	LITERATURE	SCULPTURE
X1600-1699	ARCHITECTURE	EDUCATION	MILITARY	SOCIAL/HUMANITARIAN
X1700-1799	ART	ENGINEERING	MUSIC	THEATER
X1800-1899	X.commerce	X_EXPLORATION/SETTLEMENT	PHILOSOPHY	XTRANSPORTATION
1900-	COMMUNICATIONS	INDUSTRY	POLITICS/GOVERNMENT	OTHER (SPECIFY)
		INVENTION		
		· <u></u>		
<del></del>				

**SPECIFIC DATES** 

1673; 1836

BUILDER/ARCHITECT

#### STATEMENT OF SIGNIFICANCE

The Chicago Portage is significant because it was an important key that linked the St. Lawrence and Mississippi River Systems, a principal route by which the interior of the continent was made known and settled. Beginning in the seventeenth century, the portage was on the main route for exploration and trade, and, later, was on an important route over which settlers and goods moved westward. The city of Chicago grew up in the strategic location.

Having heard of the Great Mississippi, the Governor of New France, Count Frontenac, who served under Louis XIV, appointed Louis Joliet to determine into which body of water it emptied and whether it would provide a passage to the South Sea. He was accompanied by Father Jacques Marquette, who carried out missionary work among the Indians. In 1673 they took the Fox-Wisconsin route from Lake Michigan and traveled down the Mississippi as far as Arkansas. They returned, however, by way of the Illinois River to the Des Plaines and Chicago Rivers, thus being the first recorded explorers to pass through the Chicago Portage. In 1683, the explorer LaSalle passed through the Chicago Portage and when he arrived at the mouth of the Mississippi he laid claim to the river and its tributaries for France.

In an attempt to control the fur trade, the Indians took control of the Portage from the French in 1700. It was wrested from them by the British in 1730 and remained under their control until 1783. The Americans then took control and the first Fort Dearborn was constructed in 1803 and the city of Chicago was established in 1833.

When Joliet returned to Montreal, he remarked that if a canal were dug, eliminating the portage portion, boats could easily pass from Lake Erie to the Gulf of Mexico. This is indeed what finally occurred in 1836 with the construction of the Illinois and Michigan Canal. With its construction and with the passing of the fur trade and the Indian, the Portage was no longer needed and was lost to history. Settlers and goods began to pass through to the West and Chicago was established as a city.

Form No. 10-300a (Rev. 10-74)

UNITED STATES DEPARTMENT OF THE INTERIOR NATIONAL PARK SERVICE

## NATIONAL REGISTER OF HISTORIC PLACES INVENTORY -- NOMINATION FORM

FOR NPS USE ONLY
RECEIVED FEB 22 1978

DATE ENTERED

CONTINUATION SHEET

ITEM NUMBER

PAGE

1

The western terminus of the Portage, which is part of a ninety-one acre park, was placed under the protectorateship of the Cook County Forest Preserve in 1929 and purchased by them in 1950. This acreage was declared a National Historic Site in 1952 and the Cook County Forest Preserve has developed plans to incorporate this park into a larger interpretive area.

This site is significant today as the only portion of the historic portage route retaining a degree of the original ambience. The sylvan setting reminiscent of the historic environment constitutes what remains as worthy of protection.

9 MAJOR BIBLIOGRA	PHICAL REFE	RENCES		
Chicago. Chicago His Portage, 1673 - The Chicago Portage A design study portage of the forest, Illinois	1836," 1967. and Laughton T repared by Wm. e Forest Prese	rading Pos E. Rose A	t Area: "The ssociates, In	Waterway West" c., Hinsdale,
10 GEOGRAPHICAL DA	ATA			
ACREAGE OF NOMINATED PROPERTY	91.2			:
UTM REFERENCES	•			
C 116 4 312 51910	14 16   2 19   3 1 1 15	ZONE A D 16	4 3 3 3 8 0 4	6 2 19 3 1 15
The portion south the north by the raid 42-A), the south by	lroad, the eas	t by Harle	m Avenue (Ill	inois Highway
Des Plaines River. The portion north north by Joliet Road Road 336' from the De	(U.S. 66), th es Plaines Riv	e eastern er and con	boundary begi tinues south	ns at Joliet to the railroad
LIST ALL STATES AND CO	JUNITES FOR PROPERT	IES OVERLAPPIN	G STATE OR COUNTY	BOUNDARIES
STATE	CODE	COUNTY		CODE
STATE	CODE	COUNTY		CODE
ORGANIZATION	Y ry, Researcher ate University		10-14-	76
STREET & NUMBER			TELEPHONE	0.443
2739 E. Mt.	Hope Road		1-517-337 STATE	-0443
Okemos			Michigan	48864
- STATE HISTORIC P	RESERVATION	<del>VOFFICER</del>	CERTIFICAT	ION
THE EVALUA	TED SIGNIFICANCE OF	THIS PROPERTY	WITHIN THE STATE IS:	<b>1</b>
NATIONAL 🖊	STATI	E	LOCAL	•
As the designated State Historic Precherby nominate this property for inc criteria and procedures set forth by th	clusion in the National R			
FEDERAL REPRESENTATIVE	SIGNATURE	de		
TITLE Deputy Assis	tant Secretary		DATE FE	B 1 4 1978
FOR NPS USE ONLY I HEREBY CERTIFY THAT THIS PR	OPERTY IS INCLUDED I	N THE NATIONAL	L REGISTER	Motse
DIRECTOR/OFFICE OF ARCHIOLI	<u> Yterray</u>	ESERVATION	DATE W	n 8,1978
The second secon				

Form No. 10-300a (Rev. 10-74)

UNITED STATES DEPARTMENT OF THE INTERIOR NATIONAL PARK SERVICE

## NATIONAL REGISTER OF HISTORIC PLACES INVENTORY -- NOMINATION FORM

FOR NPS USE ONLY
RECEIVED FEB 221978
DATE ENTERED

**CONTINUATION SHEET** 

ITEM NUMBER

9 PAGE

Knight, Robert and Zeuch, Lucius H. "The Location of the Chicago Portage Route of the Seventeenth Century," Chicago Historical Society's Collection, Vol. 12. Evanston, Ill: Mumm Print Shop, Inc., 1928.

Thwaites, Reuben Gold (ed.). The Jesuit Relations and Allied
Documents, Vols. 58, 59. Cleveland: The Burrows Company, 1896.

Hagen, Olaf T. "A Study of the Chicago Portage." Mimeographed.
Omaha: National Park Service - Region II, January, 1949.

Form No. 10-300a (Rev. 10-74)

UNITED STATES DEPARTMENT OF THE INTERIOR NATIONAL PARK SERVICE

# NATIONAL REGISTER OF HISTORIC PLACES INVENTORY -- NOMINATION FORM

FOR N	PS USE ON					
RECEI	<sub>/ED</sub> F	EB %	2 197	'8		
DATE	NTERED					

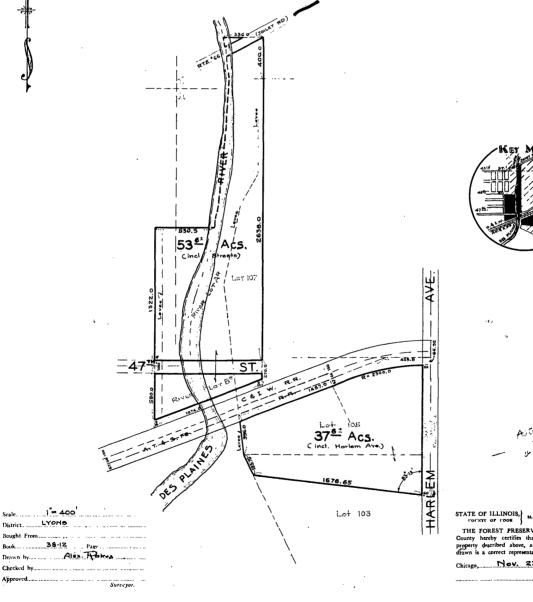
**CONTINUATION SHEET** 

ITEM NUMBER 10 PAGE 1

tracks, the southern boundary follows the railroad tracks for 1074', the western boundary begins at that point and goes north 1902', turns east until it reaches the Des Plaines River, the river completing the remainder of the western boundary.

# Forest Preserve District Cook @ County PLAT of SURVEY

Of part of Lots 103, 105, 107, River Lot AR. and River Lot BR of Sonitary District Trustees Subdivision of right of way from N. and S. center line of Section 30, T-39-N, R-14-E to Will County line, all situated in Sections 1 and 12-38-12 in Cook County, Illinois



THE FOREST PRESERVE DISTRICT of Cool county hereby certifies that it has surveyed the roperty described above, and that the plat above fawn is a correct representation of said survey

Nov. 23-4 A D. 1955

Form No.: 10-301 (Rev. 10-74)

UNITED STATES DEPARTMENT OF THE INTERIOR **NATIONAL PARK SERVICE** 

#### NATIONAL REGISTER OF HISTORIC PLACES PROPERTY MAP FORM

FOR NPS USE ONLY RECEIVED FEB 22 1978

DATE ENTERED

	•		NS IN HOW TO COMPLETE PE ALL ENTRIES ENCLOS				
1	NAME						
	HISTORIC	Chicago Portage	National Historic Site	<b>.</b>			
,	AND/OR COM	MMON					
2	LOCA'	<b>FOR</b> Forest View	VICINITY OF	COUNTY	Cook	STATE	Illinois
3	0011005	REFERENCE			Ment TAT		A7 1 ff

The Chicago Portage and Laughton Trading Post Area: "The Waterway West". A design study prepared by Wm. Rose and Associates, Inc., 1975, p. 57.

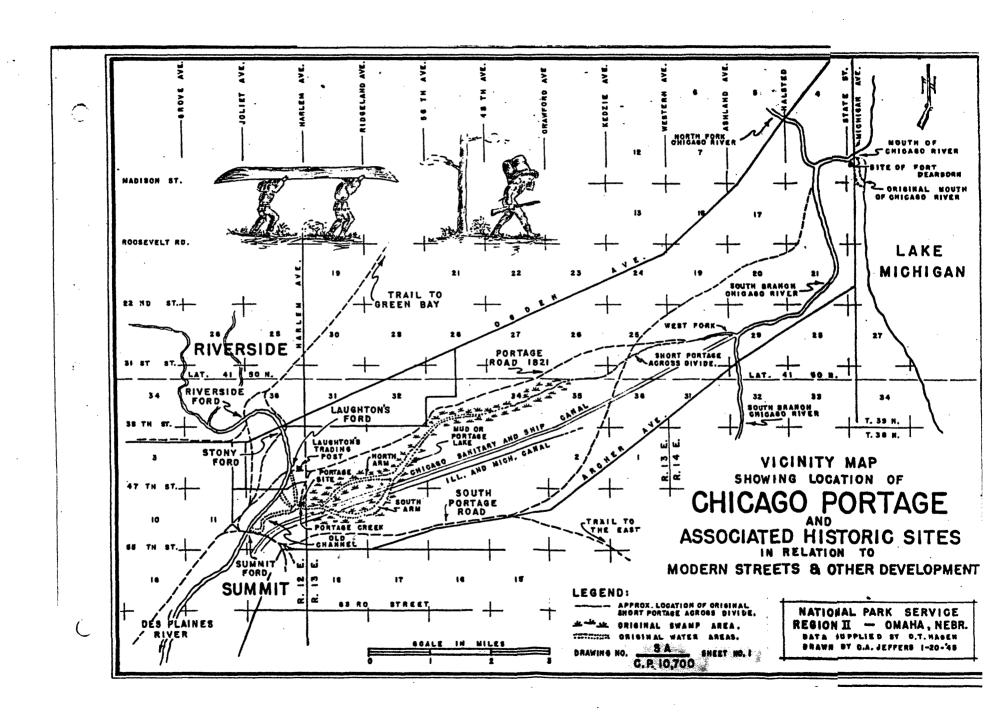
SCALE 1"=400'

1953

## 4 REQUIREMENTS

TO BE INCLUDED ON ALL MAPS

- 1. PROPERTY BOUNDARIES
- 2. NORTH ARROW
- 3. UTM REFERENCES



Form No. 10-301 (Rev. 10-74)

UNITED STATES DEPARTMENT OF THE INTERIOR NATIONAL PARK SERVICE

#### NATIONAL REGISTER OF HISTORIC PLACES PROPERTY MAP FORM

FOR NPS USE ONLY

RECEIVED FEB 22 1978

DATE ENTERED

SEE INSTRUCTIONS IN HOW TO COMPLETE NATIONAL REGISTER FORMS
TYPE ALL ENTRIES -- ENCLOSE WITH MAP

1	N	A	M	ſΕ

HISTORIC

Chicago Portage National Historic Site

AND/OR COMMON

#### 2 LOCATION

CITY, TOWN

Forest View

\_\_VICINITY OF

COUNTY

Cook

STATE Illinois

#### 3 MAP REFERENCE

SOURCE

"A Study of the Chicago Portage" by Olaf T. Hagen

SCALE

5/8"= 1 mile

DATE

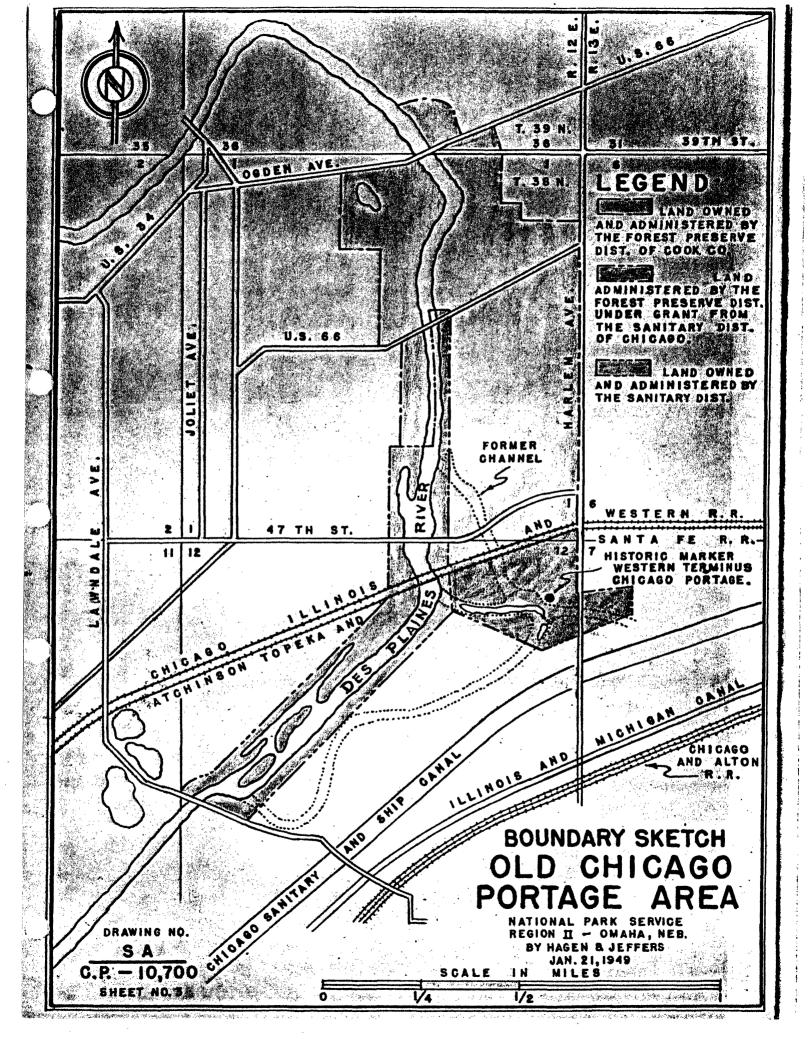
1949

## 4 REQUIREMENTS

TO BE INCLUDED ON ALL MAPS

- 1..PROPERTY BOUNDARIES
- 2. NORTH ARROW
- 3. UTM REFERENCES

INT: 2986-75



Form No. 10-301 (Rev. 10-74)

UNITED STATES DEPARTMENT OF THE INTERIOR NATIONAL PARK SERVICE

# NATIONAL REGISTER OF HISTORIC PLACES PROPERTY MAP FORM

FOR NPS USE ONLY

RECEIVED FEB 22 1978

DATE ENTERED

		`			
			IN HOW TO COMPLET ALL ENTRIES ENCLO	E NATIONAL REGISTER FO SE WITH MAP	ORMS
1	NAME HISTORIC	Chicago Portage	National Histor	ric Site	
	AND/OR COM	MON			
2	LOCAT	ION	WODEN OF	COUNTY	STATE
)	CITY, TOWN	Forest View	VICINITY OF	Cook	Illinois
3	MAPR	EFERENCE			
	SOURCE	"A Study of the	Chicago Portage	e" by Olaf T. Hagen	
	SCALE	1" = 1/4 mile	DATE 1949		

## 4 REQUIREMENTS

TO BE INCLUDED ON ALL MAPS

- 1. PROPERTY BOUNDARIES
- 2. NORTH ARROW
- 3. UTM REFERENCES

INT: 2986-75