


Form No. 10-301a (Rev. 10-74)


> UNITED STATES DEPARTMENT OF THE INTERIOR NATIONAL PARK SERVICE

NATIONAL REGISTER OF HISTORIC PLACES PROPERTY PHOTOGRAPH FORM



SEE INSTRUCTIONS IN HOW TO COMPLETE NATIONAL REGISTER FORMS TYPE ALL ENTRIES -- ENCLOSE WITH PHOTOGRAPH

-							
1	NAME HISTORIC						
	Star of the West - C.S.S. St. Philip						
	AND/OR COMMON						
2	LOCATION						
	CITY. TOWN Fort Pemberton <u>X</u> VICINITY OF COUNTY STATE Greenwood Leflore Mississippi						
3	PHOTO REFERENCEPHOTO CREDITHarper's WeeklyDATE OF PHOTO1861 sketch						
	NEGATIVE FILED AT Mississippi Department of Archives and History, Jackson, Miss.						
4	IDENTIFICATION						
	DESCRIBE VIEW, DIRECTION, ETC. IF DISTRICT, GIVE BUILDING NAME & STREET PHOTO NO						
	# 102 2 INT: 2983-75						

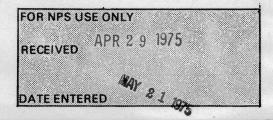


FIRING ON THE "STAR OF THE WEST" FROM THE SOUTH CAROLINA BATTERY ON MORRIS'S ISLAND, JANUARY 10, 1861.

Form No. 10-301a (Rev. 10-74)

> UNITED STATES DEPARTMENT OF THE INTERIOR NATIONAL PARK SERVICE

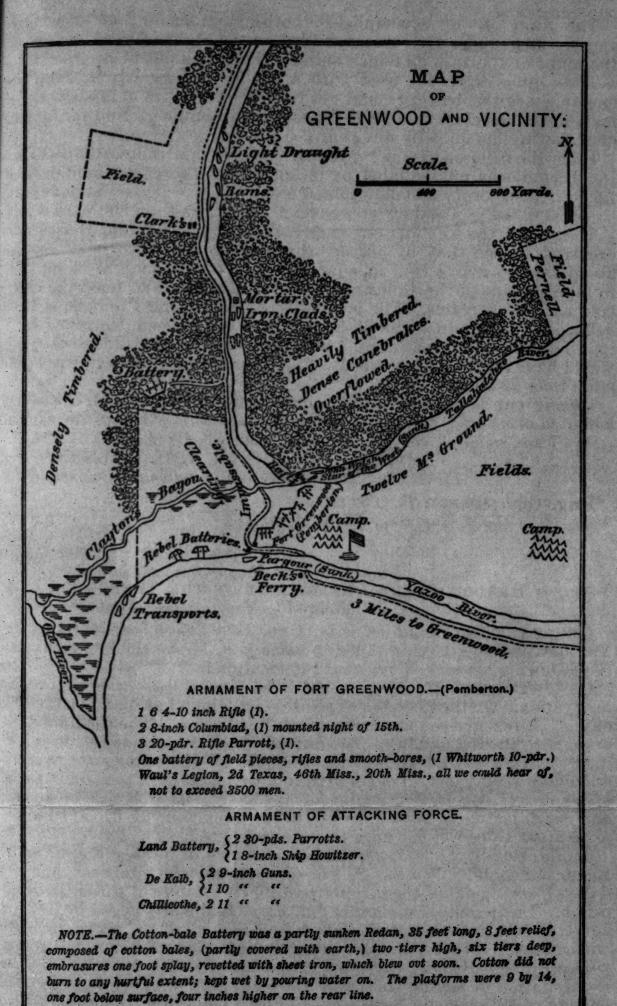
NATIONAL REGISTER OF HISTORIC PLACES PROPERTY PHOTOGRAPH FORM



SEE INSTRUCTIONS IN HOW TO COMPLETE NATIONAL REGISTER FORMS TYPE ALL ENTRIES -- ENCLOSE WITH PHOTOGRAPH

1	NAME							
	HISTORIC	Star of the West	- C.S.S. <u>St</u> . Phil	ip		Car.		
	AND/OR COMM	ion .			8			
2	LOCAT	ION				3		
	CITY, TOWN Fort	Pemberton	<u>X</u> VICINITY OF Greenwood	Leflore	STATE Mississippi			
3	PHOTO REFERENCE							
	PHOTO CREDIT	Harper's Weekly		· DATE OF PHOTO	1861 sketch			
a	NEGATIVE FILED AT Mississippi Department of Archives and History, Jackson, Miss.							
4 IDENTIFICATION								
	DESCRIBE VIEW, DIRECTION, ETC. IF DISTRICT, GIVE BUILDING NAME & STREET				ΡΗΟΤΟ ΝΟ	6		
	#	222	(Mp8)	INT: 2983-75	6		

CHAP. XXXVI.]




389

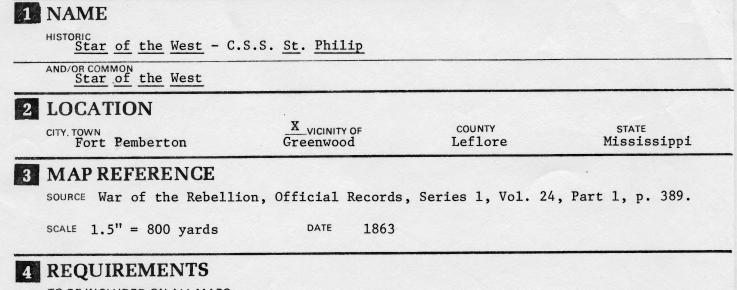
Form No. 10-301 (Rev. 10-74)

> UNITED STATES DEPARTMENT OF THE INTERIOR NATIONAL PARK SERVICE

NATIONAL REGISTER OF HISTORIC PLACES PROPERTY MAP FORM



SEE INSTRUCTIONS IN HOW TO COMPLETE NATIONAL REGISTER FORMS TYPE ALL ENTRIES -- ENCLOSE WITH MAP



TO BE INCLUDED ON ALL MAPS 1. PROPERTY BOUNDARIES 2. NORTH ARROW 3. UTM REFERENCES