

S. view of the central part of the Borough of Danbury.

1835

Figure 1 Southwest view of village common area,

1835
from Connecticut Historical Collections

from <u>Connecticut Historical Collections</u> by John Warner Barber.

cuttines only for

24 1 Elmwood Park in 1906



Figure 2 L to R: St. Peter's Roman Catholic Convent, School, Rectory, Elmwood Park in foreground, c. 1906

Postcard view.




Figure 3

Danbury National Bank (L) and old Library (R)



Photograph No. 1 L to R: Nos. 30, 34, 36, 40, 42 Main St. Main St. Historic District, Danbury, Ct. Photograph by Sue Bury, Jan., 1983

Neg. on file Ct. Historical Comm.
Southwest boundary of district, looking southwest on Main Street.



Photograph No. 2 John & Mary Rider House & John Dodd Shop (right rear) Main St. Historic District, Danbury, Ct. Photograph by Sue Bury, Jan., 1983 Neg. on file Ct. Historical Comm.

Looking east from Main Street.




Photograph No. 3 L to R: Nos. 59,57, 49, 47 Main St. Main St. Historic District, Danbury, Ct. Photograph by Sue Bury, Jan., 1983 Neg. on file Ct. Historical Comm.

Looking southeast on Main Street.



Photograph No. 4 L to R: Nos. 54, 58, 64, 68 Main St. (Old Saddle Factory) Main St. Historic District, Danbury, Ct. Photograph by Sue Bury, Jan., 1983 Neg. on file Ct. Historical Comm.

Looking southwest on Main Street.



Photograph No. 5 Courthouse Main St. Historic District, Danbury, Ct. Photograph by Sue Bury, Jan., 1983 Neg. on file Ct. Historical Comm. View from Elmwood Park looking

southeast.



Photograph No. 6 Courthouse Main St. Historic District, Danbury, Ct. Photograph by Roger Baldwin, April 1980 Neg. on file Ct. Historical Comm.

Interior, main courtroom



Photograph No. 7 Old Jail and Wooster St. Cemetery Main St. Historic District, Danbury, Ct. Photograph by Sue Bury, Jan., 1983 Neg. on file Ct. Historical Comm. View west from Elmwood Park at inter-

section of Main and Wooster Sts.



Photograph No. 8 St. Peter's Rectory Main St. Historic District, Danbury, Ct. Photograph by Roger Baldwin, April, 1980 Neg. on file Ct. Historical Comm.

View west from Elmwood Park.



Photograph No. 9 L to R: St. Peter's R.C. Church Marshall Block Nos. 109, 105 107, 101-103, 97-99, 95, 93, 89-91 Main St. Main St. Historic District, Danbury, Ct. Photograph by Sue Bury, Jan., 1983 Neg.on file Ct. Historical Comm. East side of Main St. at Elmwood Park

looking southeast from Main Street.



Photograph No. 10 L to R: Nos. 142,158, 170 Main St. and Soldiers Monument Main St. Historic District, Danbury, Ct. Photograph by Sue Bury, Jan., 1983 Neg. on file Ct. Historical Comm. Intersection of Main and West Streets

looking south.



Photograph No. 11 L to R: Nos. 38-40, 32-36, 28 Keeler St. Main St. Historic District, Danbury, Ct. Photograph by William E. Devlin

Jan. 1983. Neg. on file Ct. Historical Comm. Looking southeast from intersection of Main and Keeler Streets.



Photograph No. 12 L to R: Nos. 153-157, 149-151, 143-147, 141, 135-139, 131, 129 Main Street, St. Peter's Church Main St. Historic District, Danbury, Ct.

Photograph by Sue Bury, Jan., 1983 Nea. on file Ct. Historical Comm. View southeast from 170 Main Street.



Photograph No. 13 L to R: Nos. 181-185, 177-179, 173-175, 161-169, 153-157, 149-151, 143-147 Main St., St. Peter's Church. Main St. Historic District, Danbury, Ct. Photograph by Sue Bury, Jan., 1983 Neg. on file Ct. Historical Comm. View southeast from intersection of


Main and West Streets.



Photograph No. 14 L to R: Nos. 2-16, 18-20 (Odd Fellows Hall) 22-24 (Danbury Club) West St. Main St. Historic District, Danbury, Ct. Photograph by Sue Bury, Jan., 1983

Neg. on file Ct. Historical Comm.

Looking southeast.



Photograph No. 15 St. James Episcopal Church Main St. Historic District, Danbury, Ct. Photograph by Sue Bury, Jan., 1983 Neg. on file Ct. Historical Comm.

Looking north from West Street.



Photograph No. 16 Former SNET office and St. James Church Main St. Historic District, Danbury, Ct. Photograph by Sue Bury, Jan., 1983 Neg. on file Ct. Historical Comm. Looking northeast from western

boundary of district.



Photograph No. 17 L to R: Woolworth Bldg., Nos. 229-239 Main St., Crosby Block, Benedict Block, Nos. 215, 213, 209-211, 207, 203-205, 199-201, 195-197 Main Street, Benedict and Nichols Building. Main St. Historic District, Danbury, Ct. Photograph by Sue Bury, Jan., 1983 Neg. on file Ct. Historical Comm. Looking northeast from intersection of Main and West Street.



Photograph No. 18 L to R: Crosby Block, Benedict Block. Nos. 215, 213 Main Street. Main St. Historic District, Danbury, Ct. Photograph by William E. Devlin, Jan. 1983 Neg. on file Ct. Historical Comm.

Looking northeast from Main Street.



Photograph No. 19 L to R: Nos. 257 Main St., Crofut Block, Woolworth Building, 229-239 Main St. Main St. Historic District, Danbury, Ct.

Photograph by Sue Bury, Jan., 1983 Neg. on file Ct. Historical Comm.

Looking southeast from Main Street.



Photograph No. 20 L to R: Post Office, Nos. 261,259,257 Main St., Crofut Block. Main St. Historic District, Danbury, Ct. Photograph by Sue Bury, Jan., 1983

Neg. on file Ct. Historical Comm. Looking southeast at intersection of Main Street and Post Office Place.



Photograph No. 21 L to R: Union Hall, Nos. 42, 36-40, 32-34, 20-26, 16-18 White Street Main Street Historic District, Danbury, Ct. Photograph by Sue Bury, Jan., 1983 Neg. on file Ct. Historical Commission

Looking southeast from Main Street



Photograph No. 22 L to R: former Fire Department Headquarters, Omaha Beef Warehouse. Main St. Historic District, Danbury, Ct. Photograph by Sue Bury, Jan., 1983

Neg. on file Ct. Historical Common Looking northeast from corner of Ives Street and Post Office Place.



Photograph No. 23 L to R: No. 3 Post Office Place, Nos. 2-4, 6-10 Ives Street (Leonard Building) Main St. Historic District, Danbury, Ct. Photograph by Sue Bury, Jan., 1983 Neg. on file Ct. Historical Comm.

Looking northwest from Ives Street.



Photograph No. 24 L to R: Pershing Building, Ives Manor, Union Trust Bank Main St. Historic District, Danbury, Ct. Photograph by Sue Bury, Jan., 1983 Neg. on File Ct. Historical Comm.

Looking southwest from Main Street.



Photograph No. 25 L to R: Savings Bank of Danbury, Union Savings Bank, City Trust Bank, Nos. 238,240-242 Main Street. Main St. Historic District, Danbury, Ct. Photograph by William E. Devlin, July 1981 Neg. on file Ct. Historical Comm.

Looking northwest from Main Street.



Photograph No. 26 Savings Bank of Danbury Main St. Historic District, Danbury, Ct Photograph by William E. Devlin Jan. 1983 Neg. on file Ct. Historical Comm.

Interior, lobby



Photograph No. 27 L to R: Nos. 238, 240-242 Main Street Main Street Historic District, Danbury, Ct. Photograph by Gilles Rousseau, July, 1982

Neg. on file Ct. Historical Commission

Looking west from Main Street.



Photograph No. 28 Former Danbury National Bank (L) and old Library (R) Main St. Historic District, Danbury, CT Photograph by William Devlin, July 1981

Neg. on file Ct. Historical Comm.

Looking west from Main Street.



Photograph No. 29 L to R: Nos. 17-21 Library Place, Seifert Armory Main Street Historic District, Danbury, CT Photograph by William Devlin, Jan., 1983 Neg. on file Ct. Historical Commission

Looking north.



Photograph No. 30 L to R: former Post Office, Wildman Hall No. 264 Main St., Treadwell Block, Nos. 270, 272, 274, 276, 278 Main Street.

Main St. Historic District, Danbury, Ct. Photograph by Sue Bury, Jan., 1983

Neg. on file Ct. Historical Comm. Booking northwest from Main Street.



Photograph No. 31 Danbury News Building (with tower) Schwartz Block (to its left) Main St. Historic District, Danbury, Ct. Photograph by William Devlin, Dec., 1981 Neg. on file Ct. Historical Comm. Looking southwest from Main St. bridge.



Photograph No. 32 L to R: Hornig Block, Pratt Block, No. 30 Elm Street. Main St. Historic District, Danbury, Ct. Photograph by Sue Bury, Jan., 1983 Neg. on file Ct. Historical Comm. Northwest boundary of district looking southeast from Kennedy Drive.



Photograph No. 33 Former Americo Vespucci, American Legion Hall, No. 32-52 Elm Street. Main St. Historic District, Danbury, Ct. Photograph by Sue Bury, Jan., 1983 Neg. on file Ct. Historical Comm. Northwestern boundary of district

looking south from Kennedy Drive.



Photograph No. 34 L to R: Nos. 279-283, 275-277 Main Street Main Street Historic District, Danbury, CT Photograph by Sue Bury, Jan., 1983 Neg. on file Conn. Historical Commission Looking northeast from Main Street. Note: Representative of removeable new facade treatment applied to building during 1970s. New owner has cleaned and restored exposed brick south wall (right) and removed aggregate coating from the brick storefront on the corner. The screen-like devlice covering the upper two stories of the building is attached to the original facade by bolts and is expected to be removed in the near future by owner Joseph DaSilva.