

UNITED STATES DEPARTMENT OF THE INTERIOR NATIONAL PARK SERVICE

# NATIONAL REGISTER OF HISTORIC PLACES PROPERTY PHOTOGRAPH FORM

RECEIVED MAY 3 1976 JUL 3 0 1976 DATE ENTERED

SEE INSTRUCTIONS IN HOW TO COMPLETE NATIONAL REGISTER FORMS TYPE ALL ENTRIES **ENCLOSE WITH PHOTOGRAPH** 

## NAME

Pev. 10-7:4)

HISTORIC

Armory Park Historic Residential District

Same

AND/OR COMMON

CITY, TOWN

PHOTO CREDIT

LOCATION

Tucson

COUNTY

Pima

STATE

**PHOTO REFERENCE** 

Mr. Michael Morse

DATE OF PHOTO

FOR NPS USE ONLY

Arizona

September 2. 1975

NEGATIVE FILED AT Armory Park Neighborhood Assoc., Inc.

**IDENTIFICATION** DESCRIBE VIEW, DIRECTION, ETC. IF DISTRICT, GIVE BUILDING NAME & STREET

PHOTO NO 7

Tucson Public Library 200 S. 6th. Ave.

Front view

VICINITY OF



10-7:1 UNITED STATES DEPARTMENT OF THE INTERIOR NATIONAL PARK SERVICE NATIONAL REGISTER OF HISTORIC PLACES PROPERTY PHOTOGRAPH FORM

RECEIVED MAY 3 1976 JUL 3 0 1976 DATE ENTERED SEE INSTRUCTIONS IN HOW TO COMPLETE NATIONAL REGISTER FORMS

FOR NPS USE ONLY

# TYPE ALL ENTRIES ENCLOSE WITH PHOTOGRAPH

### NAME HISTORIC

Armory Park Historic Residential District

AND/OR COMMON

# LOCATION

Same

CITY, TOWN Tucson

\_VICINITY OF

· COUNTY

STATE Arizona

# PHOTO REFERENCE

**PHOTO CREDIT** Mr. Michael Morse NEGATIVE FILED AT Armory Park Neighborhood Assoc., Inc.

DATE OF PHOTO September 2, 1975

Pima

**IDENTIFICATION** 

DESCRIBE VIEW. DIRECTION, ETC. IF DISTRICT, GIVE BUILDING NAME & STREET PHOTO NO Freeman/Maybeck Memorial Bench view from slightly south.



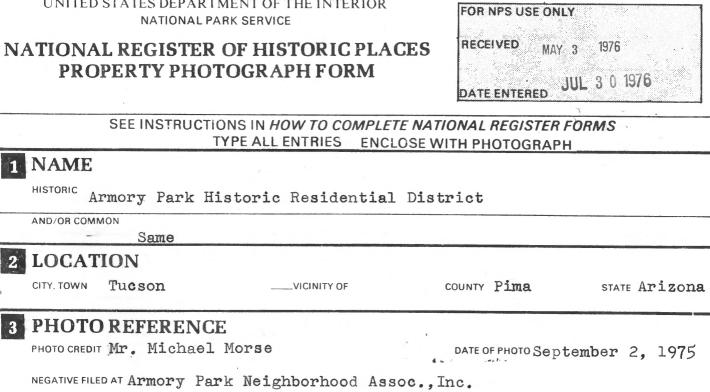


PHOTO NO

Blenman Home

**IDENTIFICATION** 

DESCRIBE VIEW, DIRECTION, ETC. IF DISTRICT, GIVE BUILDING NAME & STREET

Front view



UNITED STATES DEPARTMENT OF THE INTERIOR NATIONAL PARK SERVICE NATIONAL REGISTER OF HISTORIC PLACES PROPERTY PHOTOGRAPH FORM

RECEIVED MAY 8 1976 JUL 3 0 1976 DATE ENTERED SEE INSTRUCTIONS IN HOW TO COMPLETE NATIONAL REGISTER FORMS

FOR NPS USE ONLY

### NAME

v. 10-7 +)

HISTORIC Armory Park Historic Residential District

AND/OR COMMON Same

# LOCATION

Heelw House

Tucson CITY TOWN

TYPE ALL ENTRIES ENCLOSE WITH PHOTOGRAPH

VICINITY OF COUNTY Pima STATE Arizona

# **PHOTO REFERENCE**

NEGATIVE FILED AT Armory Park Neighborhood Assoc., Inc.

PHOTO CREDIT Mr. Michael Morse

DATE OF PHOTO September 2, 1975

# **IDENTIFICATION**

PHOTO NO.

DESCRIBE VIEW. DIRECTION, ETC. IF DISTRICT, GIVE BUILDING NAME & STREET



UNITED STATES DEPARTMENT OF THE INTERIOR FOR NPS USE ONLY NATIONAL PARK SERVICE RECEIVED MAY 3 NATIONAL REGISTER OF HISTORIC PLACES 1976 PROPERTY PHOTOGRAPH FORM DATE ENTERED JUL 3 0 1976 SEE INSTRUCTIONS IN HOW TO COMPLETE NATIONAL REGISTER FORMS TYPE ALL ENTRIES ENCLOSE WITH PHOTOGRAPH NAME Armory Park Historic Residential District HISTORIC AND/OR COMMON Same LOCATION CITY, TOWN Tucson COUNTY Pima STATE Arizona \_\_\_\_VICINITY OF PHOTO REFERENCE PHOTO CREDIT Mr. Michael Morse DATE OF PHOTO September 2, 1975 NEGATIVE FILED AT Armory Park Neighborhood Assoc., Inc. **IDENTIFICATION** 

# DESCRIBE VIEW, DIRECTION, ETC. IF DISTRICT, GIVE BUILDING NAME & STREET

The Glenwood Hotel

343 So. Scott Ave. Southwest corner view

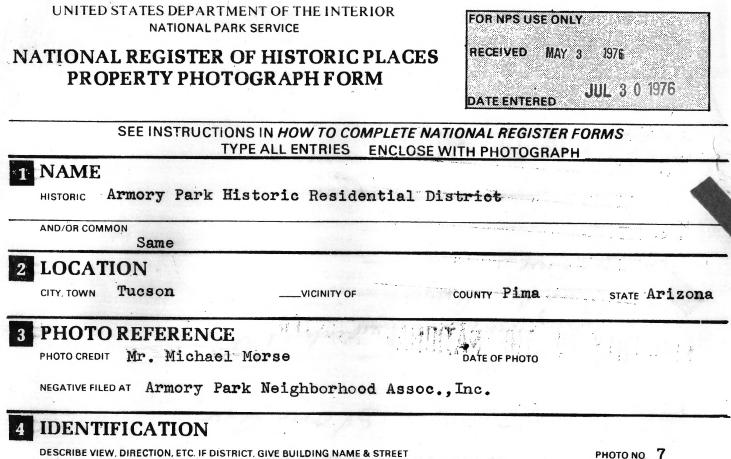
PHOTO NO



UNITED STATES DEPARTMENT OF THE INTERIOR FOR NPS USE ONLY NATIONAL PARK SERVICE RECEIVED MAY 3 1978 NATIONAL REGISTER OF HISTORIC PLACES PROPERTY PHOTOGRAPH FORM DATE ENTERED JUL 3 0 1976 SEE INSTRUCTIONS IN HOW TO COMPLETE NATIONAL REGISTER FORMS TYPE ALL ENTRIES ENCLOSE WITH PHOTOGRAPH NAME HISTORIC Armory Park Historic Residential District AND/OR COMMON Same LOCATION COUNTY Pima STATE Arizona CITY, TOWN Tucson VICINITY OF PHOTO REFERENCE PHOTO CREDIT Mr. Michael Morse DATE OF PHOTO September 2, 1975 **NEGATIVE FILED AT** Armory Park Neighborhood Assoc. . Inc.

**IDENTIFICATION** DESCRIBE VIEW, DIRECTION, ETC. IF DISTRICT, GIVE BUILDING NAME & STREET





Front view

Velasco House

471 So. Stone Ave.

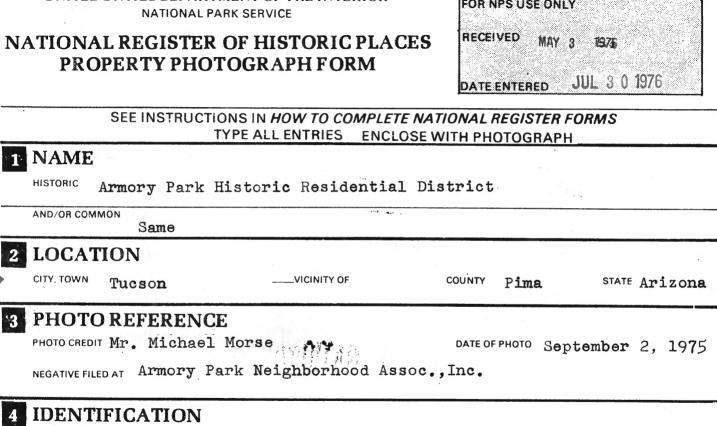


UNITED STATES DEPARTMENT OF THE INTERIOR FOR NPS USE ONLY NATIONAL PARK SERVICE RECEIVED MAY 3 NATIONAL REGISTER OF HISTORIC PLACES 1976 PROPERTY PHOTOGRAPH FORM JUL 3 0 1976 DATE ENTERED SEE INSTRUCTIONS IN HOW TO COMPLETE NATIONAL REGISTER FORMS TYPE ALL ENTRIES ENCLOSE WITH PHOTOGRAPH **NAME** HISTORIC Armory Park Historic Residential District AND/OR COMMON Same LOCATION CITY, TOWN Tucson VICINITY OF Pima COUNTY STATE Arizona **PHOTO REFERENCE** PHOTO CREDIT Mr. Michael Morse DATE OF PHOTO September 2, 1975 NEGATIVE FILED AT Armory Park Neighborhood Assoc., Inc. **IDENTIFICATION** DESCRIBE VIEW, DIRECTION, ETC. IF DISTRICT, GIVE BUILDING NAME & STREET PHOTO NO. 8

Bernard/Ybarra Home

1,28 So 2md Ama





DESCRIBE VIEW, DIRECTION, ETC. IF DISTRICT, GIVE BUILDING NAME & STREET Normart Home

PHOTO NO 2-3 A--- William Continues



10-7:4 UNITED STATES DEPARTMENT OF THE INTERIOR FOR NPS USE ONLY NATIONAL PARK SERVICE RECEIVED NATIONAL REGISTER OF HISTORIC PLACES 1975 MAY 3 PROPERTY PHOTOGRAPH FORM DATE ENTERED JUL 3 0 1976 SEE INSTRUCTIONS IN HOW TO COMPLETE NATIONAL REGISTER FORMS TYPE ALL ENTRIES ENCLOSE WITH PHOTOGRAPH NAME Armory Park Historic Residential District AND/OR COMMON Same LOCATION CITY, TOWN Tucson COUNTY Pima STATE Arizona VICINITY OF **PHOTO REFERENCE** PHOTO CREDIT Michael Morse DATE OF PHOTO September 2, 1975 NEGATIVE FILED AT Armory Park Neighborhood Assoc. . Inc.

**IDENTIFICATION** 

620 So 3rd Ave

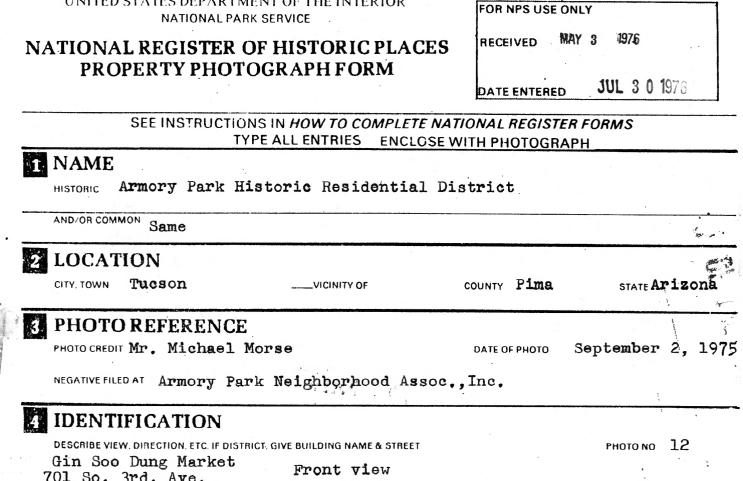
DESCRIBE VIEW. DIRECTION, ETC. IF DISTRICT, GIVE BUILDING NAME & STREET Lee/Cutler Home View from the Southwest

**PHOTO NO. 10** 



UNITED STATES DEPARTMENT OF THE INTERIOR FOR NPS USE ONLY NATIONAL PARK SERVICE RECEIVED NATIONAL REGISTER OF HISTORIC PLACES MAY 3 1976 PROPERTY PHOTOGRAPH FORM JUL 3 0 1976 DATE ENTERED SEE INSTRUCTIONS IN HOW TO COMPLETE NATIONAL REGISTER FORMS TYPE ALL ENTRIES ENCLOSE WITH PHOTOGRAPH I NAME Armory Park Historic Residential District HISTORIC AND/OR COMMON Same LOCATION COUNTY Pima STATE Arizona VICINITY OF CITY TOWN Tueson **PHOTO REFERENCE** DATE OF PHOTO PHOTO CREDIT Mr. Michael Morse Armory Park Neighborhood Assoc. . Inc. **NEGATIVE FILED AT IDENTIFICATION** PHOTO NO 11 DESCRIBE VIEW, DIRECTION, ETC. IF DISTRICT, GIVE BUILDING NAME & STREET Galloway Home Front view 630 So. 3rd. Ave.







WILL STATES DEL ANTMENT OF THE INTERIOR FOR NPS USE ONLY NATIONAL PARK SERVICE RECEIVED MAY 3 1976 NATIONAL REGISTER OF HISTORIC PLACES PROPERTY PHOTOGRAPH FORM JUL 3 0 1976 DATE ENTERED SEE INSTRUCTIONS IN HOW TO COMPLETE NATIONAL REGISTER FORMS TYPE ALL ENTRIES **ENCLOSE WITH PHOTOGRAPH** NAME Armory Park Historic Residential District AND/OR COMMON Same LOCATION CITY, TOWN Tucson VICINITY OF COUNTY Pima STATE Arizona PHOTO REFERENCE PHOTO CREDIT Mr. Michael Morse DATE OF PHOTO September 2, 1975 NEGATIVE FILED AT Armory Park Neighborhood Assoc., Inc. **IDENTIFICATION** DESCRIBE VIEW, DIRECTION, ETC. IF DISTRICT, GIVE BUILDING NAME & STREET PHOTO NO 13 Martin Home Front view



UNITED STATES DEPARTMENT ( THE INTERIOR FOR NPS USE ONLY NATIONAL PARK SERVICE RECEIVED MAY 3 NATIONAL REGISTER OF HISTORIC PLACES PROPERTY PHOTOGRAPH FORM JUL 3 0 1976 DATE ENTERED SEE INSTRUCTIONS IN HOW TO COMPLETE NATIONAL REGISTER FORMS TYPE ALL ENTRIES ENCLOSE WITH PHOTOGRAPH NAME Armory Park Historic Residential District HISTORIC AND/OR COMMON Same LOCATION STATE Arizo na COUNTY Pima Tucson CITY, TOWN **PHOTO REFERENCE** DATE OF PHOTO Nobember 2, PHOTO CREDIT Mr. Michael Morse Armory Park Neighborhood Assoc., Inc. **NEGATIVE FILED AT** DENTIFICATION рното по 14 Side view looking north Laos Home



IFOR NPS USE ONLY NATIONAL PARK SERVICE 1976 MAY 3 RECEIVED NATIONAL REGISTER OF HISTORIC PLACES PROPERTY PHOTOGRAPH FORM JUL 3 0 1976 DATE ENTERED SEE INSTRUCTIONS IN HOW TO COMPLETE NATIONAL REGISTER FORMS TYPE ALL ENTRIES **ENCLOSE WITH PHOTOGRAPH** NAME HISTORIC Armory Park Historic Residential District AND/OR COMMON Same LOCATION CITY, TOWN COUNTY Pima VICINITY OF STATE Ari zona Tucson **PHOTO REFERENCE** PHOTO CREDIT Mr. Michael Morse September 2. 1975 **DATE OF PHOTO** NEGATIVE FILED AT Armory Park Neighborhood Assoc. . Inc. **IDENTIFICATION** DESCRIBE VIEW, DIRECTION, ETC. IF DISTRICT, GIVE BUILDING NAME & STREET

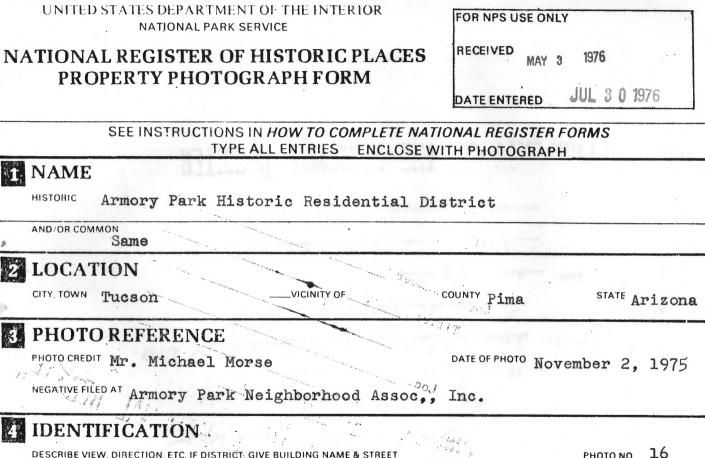
Front view looking

Weinzapfel/Brammeier Home

PHOTO NO

15





DESCRIBE VIEW, DIRECTION, ETC. IF DISTRICT, GIVE BUILDING NAME & STREET PHOTO NO Wood House Front view looking northeast 327 So. 4th. Ave.



UNITED STATES DEPARTMENT OF THE INTERIOR FOR NPS USE ONLY NATIONAL PARK SERVICE 1976 RECEIVED MAY 3 NATIONAL REGISTER OF HISTORIC PLACES PROPERTY PHOTOGRAPH FORM JUL 3 0 1976 DATE ENTERED SEE INSTRUCTIONS IN HOW TO COMPLETE NATIONAL REGISTER FORMS TYPE ALL ENTRIES ENCLOSE WITH PHOTOGRAPH NAME Armory Park Historic Residential District AND/OR COMMON Same LOCATION CITY. TOWN Tucson COUNTY Pima \_\_\_\_VICINITY OF STATE Arizona **PHOTO REFERENCE** PHOTO CREDIT Mr. Michael Morse DATE OF PHOTO September 2, 1975 Armory Park Neighborhood Assoc., Inc. **NEGATIVE FILED AT** e. . . . Y **IDENTIFICATION** 

Front view

PHOTO NO

17

DESCRIBE VIEW, DIRECTION, ETC. IF DISTRICT, GIVE BUILDING NAME & STREET

Kitt/Peterson Home

319 So. 4th. Ave.



No. 10-301a 10-74) UNITED STATES DEPARTMENT OF THE INTERIOR FOR NPS USE ONLY NATIONAL PARK SERVICE RECEIVED 1976 NATIONAL REGISTER OF HISTORIC PLACES MAY 3 PROPERTY PHOTOGRAPH FORM JUL 3 0 1976 DATE ENTERED SEE INSTRUCTIONS IN HOW TO COMPLETE NATIONAL REGISTER FORMS TYPE ALL ENTRIES -- ENCLOSE WITH PHOTOGRAPH NAME HISTORIC ARMORY PARK HISTORIC RESIDENTIAL DISTRICT AND/OR COMMON LOCATION VICINITY OF Pima STATE Arizona CITY, TOWN Tucson **PHOTO REFERENCE** DATE OF PHOTO **PHOTO CREDIT** Michael Morse NEGATIVE FILED AT Armory Park Neighborhood Assn., Inc. IDENTIFICATION PHOTO NO. DESCRIBE VIEW, DIRECTION, ETC. IF DISTRICT, GIVE BUILDING NAME & STREET Safford School

300 South 5th Avenue

18



NATIONAL PARK SERVICE FUR NPS USE ONLY NATIONAL REGISTER OF HISTORIC PLACES RECEIVED 1976 MAY 3 PROPERTY PHOTOGRAPH FORM DATE ENTERED SEE INSTRUCTIONS IN HOW TO COMPLETE NATIONAL REGISTER FORMS TYPE ALL ENTRIES **ENCLOSE WITH PHOTOGRAPH** NAME HISTORIC Armory Park Historic Residential District AND/OR COMMON Same LOCATION Tucson CITY TOWN VICINITY OF COUNTY Pima STATE Arizona **PHOTO REFERENCE** HOTO CREDIT Mr. Michael Morse

Front view

## NEGATIVE FILED AT Armory Park Neighborhood Assoc. Inc.

**IDENTIFICATION** 

DATE OF PHOTO November 2, 1975

**РНОТО NO** 19 -

Roskruge/Culin Home 378 Rost 73447 04

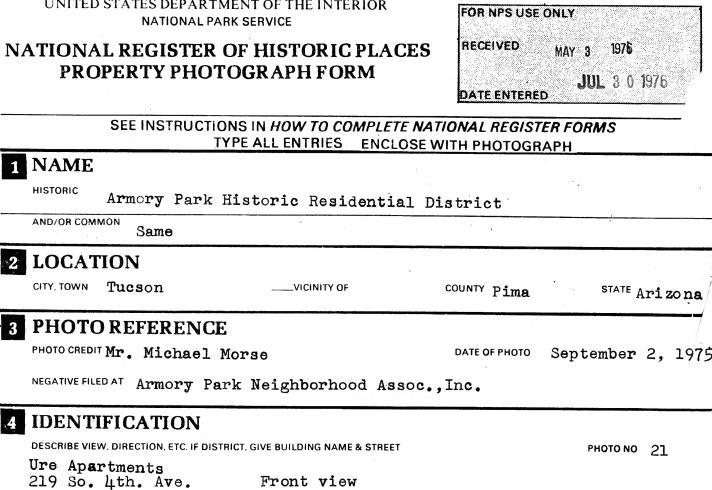


FOR NPS USE ONLY NATIONAL PARK SERVICE 1976 MAY 3 RECEIVED NATIONAL REGISTER OF HISTORIC PLACES PROPERTY PHOTOGRAPH FORM DATE ENTERED 20 JUL 3 0 1976 SEE INSTRUCTIONS IN HOW TO COMPLETE NATIONAL REGISTER FORMS TYPE ALL ENTRIES **ENCLOSE WITH PHOTOGRAPH** NAME HISTORIC Armory Park Historic Residential District AND/OR COMMON Same LOCATION CITY, TOWN VICINITY OF COUNTY Pima STATE Arizons Tucson PHOTO REFERENCE PHOTO CREDIT Mr. Michael Morse DATE OF PHOTO November 2, 1975 **NEGATIVE FILED AT** Armory Park Neighborhood Assoc. . Inc. **IDENTIFICATION** DESCRIBE VIEW, DIRECTION, ETC. IF DISTRICT, GIVE BUILDING NAME & STREET PHOTO NO 20 Halladay/Clum/Behavior Associates.

Front view

330 East 13th, St.







UNITED STATES DEPARTMENT OF THE INTERIOR FOR NPS USE ONLY NATIONAL PARK SERVICE 1976 RECEIVED MAY 8 NATIONAL REGISTER OF HISTORIC PLACES PROPERTY PHOTOGRAPH FORM JUL 3 0 1976 DATE ENTERED SEE INSTRUCTIONS IN HOW TO COMPLETE NATIONAL REGISTER FORMS TYPE ALL ENTRIES -- ENCLOSE WITH PHOTOGRAPH NAME ARMORY PARK HISTORIC RESIDENTIAL DISTRICT HISTORIC AND/OR COMMON LOCATION PimaCOUNTY Arizona CITY, TOWN Tucson **PHOTO REFERENCE** DATE OF PHOTO **PHOTO CREDIT** Michael Morse 11/2/75

## Armory Park Neighborhood Assn., Inc.

DESCRIBE VIEW, DIRECTION, ETC. IF DISTRICT, GIVE BUILDING NAME & STREET

200 Couth Eth Arronuo

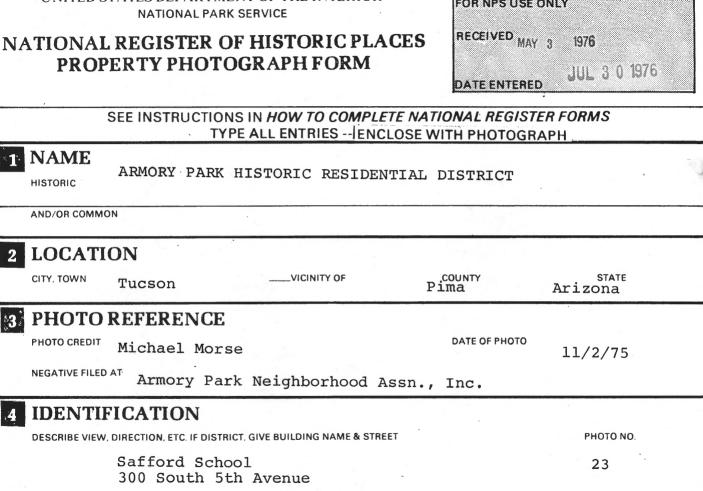
Safford School

**IDENTIFICATION** 

**NEGATIVE FILED AT** 

PHOTO NO. 22







FOR NPS USE ONLY NATIONAL PARK SERVICE NATIONAL REGISTER OF HISTORIC PLACES RECEIVED MAY 3 1976 PROPERTY PHOTOGRAPH FORM DATE ENTERED SEE INSTRUCTIONS IN HOW TO COMPLETE NATIONAL REGISTER FORMS TYPE ALL ENTRIES -- ENCLOSE WITH PHOTOGRAPH **NAME** HISTORIC ARMORY PARK HISTORIC RESIDENTIAL DISTRICT AND/OR COMMON LOCATION CITY, TOWN VICINITY OF Tucson **PHOTO REFERENCE** PHOTO CREDIT Michael Morse DATE OF PHOTO 11/2/75 NEGATIVE FILED AT Armory Park Neighborhood Assn., Inc. **IDENTIFICATION** 

PHOTO NO.

DESCRIBE VIEW, DIRECTION, ETC. IF DISTRICT, GIVE BUILDING NAME & STREET

The state of the s



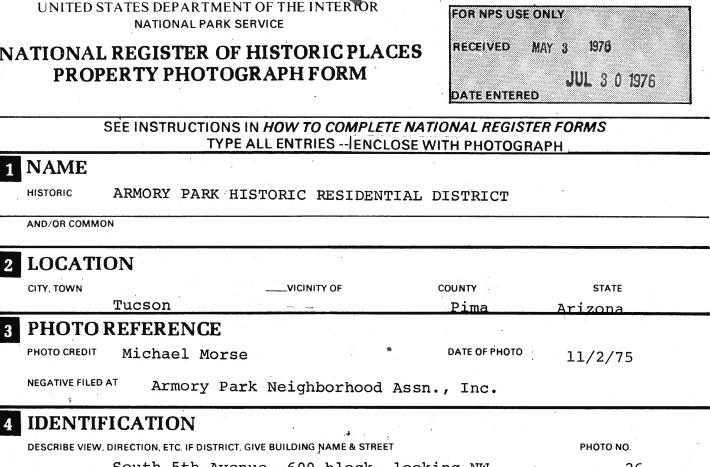
UNITED STATES DEPARTMENT OF THE INTERIOR FOR NPS USE ONLY NATIONAL PARK SERVICE RECEIVED 1976 NATIONAL REGISTER OF HISTORIC PLACES MAY 3 PROPERTY PHOTOGRAPH FORM JUL 3 0 1976 DATE ENTERED SEE INSTRUCTIONS IN HOW TO COMPLETE NATIONAL REGISTER FORMS TYPE ALL ENTRIES -- ENCLOSE WITH PHOTOGRAPH NAME HISTORIC ARMORY PARK HISTORIC RESIDENTIAL DISTRICT AND/OR COMMON **LOCATION** STATE Pima .county VICINITY OF CITY, TOWN Arizona Tucson PHOTO REFERENCE DATE OF PHOTO **PHOTO CREDIT** 11/2/75 Michael Morse **NEGATIVE FILED AT** Armory Park Neighborhood Assn., Inc.

# **IDENTIFICATION**

DESCRIBE VIEW, DIRECTION, ETC. IF DISTRICT, GIVE BUILDING NAME & STREET

PHOTO NO.





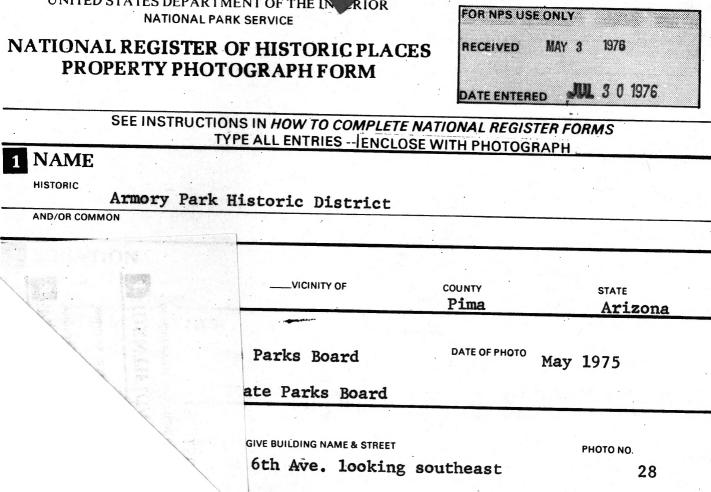


UNITED STATES DEPARTMENT OF THE INTERIOR FOR NPS USE ONLY NATIONAL PARK SERVICE RECEIVED NATIONAL REGISTER OF HISTORIC PLACES MAY 3 1976 PROPERTY PHOTOGRAPH FORM JUL 3 0 1976 DATE ENTERED SEE INSTRUCTIONS IN HOW TO COMPLETE NATIONAL REGISTER FORMS TYPE ALL ENTRIES -- IENCLOSE WITH PHOTOGRAPH NAME HISTORIC Armory Park Historic District AND/OR COMMON **LOCATION** COUNTY Pima STATE CITY, TOWN Tucson \_VICINITY OF Arizona **PHOTO REFERENCE** PHOTO CREDIT Arizona State Parks Board DATE OF PHOTO May 1975 NEGATIVE FILED AT Arizona State Parks Board **IDENTIFICATION** DESCRIBE VIEW, DIRECTION, ETC. IF DISTRICT, GIVE BUILDING NAME & STREET PHOTO NO.

looking northwest

14th and 6th Ave.

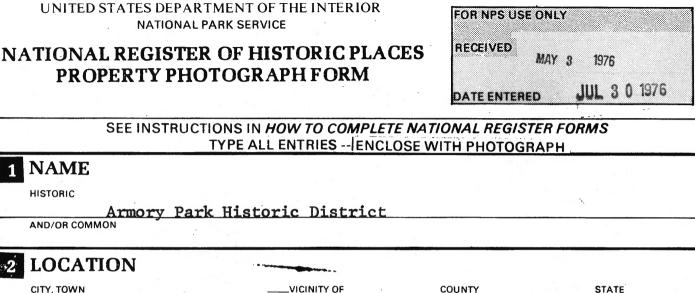






NPS Number 9-30.76 Title: among Park Historic Residentias Dist Dima Co., Ausona Loc. see below





## CITY, TOWN

PHOTO CREDIT

Tucson

Pima

STATE Arizona

PHOTO NO.

## **NEGATIVE FILED AT**

Arizona State Parks Board

**IDENTIFICATION** 

DESCRIBE VIEW, DIRECTION, ETC. IF DISTRICT, GIVE BUILDING NAME & STREET

PHOTO REFERENCE

Arizona State Parks Board

xxxxxxxxxxxx 15th and 4th Ave., looking southeast

DATE OF PHOTO

May 1975

30



UNITED STATES DEPARTMENT OF THE INTERIOR FOR NPS USE ONLY NATIONAL PARK SERVICE NATIONAL REGISTER OF HISTORIC PLACES RECEIVED MAY 3 1976 PROPERTY PHOTOGRAPH FORM JUL 3 0 1976 DATE ENTERED SEE INSTRUCTIONS IN HOW TO COMPLETE NATIONAL REGISTER FORMS TYPE ALL ENTRIES -- ENCLOSE WITH PHOTOGRAPH NAME HISTORIC Armory Park Historic District AND/OR COMMON LOCATION CITY, TOWN \_VICINITY OF COUNTY STATE Tucson Pima Arizona PHOTO REFERENCE PHOTO CREDIT Arizona State Parks Board

## **NEGATIVE FILED AT**

**IDENTIFICATION** 

Arizona State Parks Board

DESCRIBE VIEW, DIRECTION, ETC. IF DISTRICT, GIVE BUILDING NAME & STREET

13th St. & 3d Ave looking courth-root

**DATE OF PHOTO** 

May 1975

**РНОТО NO. 31** 



UNITED STATES DEPARTMENT OF THE INTERIOR FOR NES USE ONLY NATIONAL PARK SERVICE RECEIVED NATIONAL REGISTER OF HISTORIC PLACES MAY 9 1976 PROPERTY PHOTOGRAPH FORM JUL 3 0 1976 DATE ENTERED SEE INSTRUCTIONS IN HOW TO COMPLETE NATIONAL REGISTER FORMS TYPE ALL ENTRIES -- ENCLOSE WITH PHOTOGRAPH NAME HISTORIC Armory Park Historic District AND/OR COMMON LOCATION CITY TOWN VICINITY OF COUNTY STATE Pima Arizona Tucson

**PHOTO REFERENCE** 

PHOTO CREDIT

Arizona State Parks Board

DATE OF PHOTO

**NEGATIVE FILED AT** 

Arizona State Parks Board

**IDENTIFICATION** 

May 1975

DESCRIBE VIEW, DIRECTION, ETC. IF DISTRICT, GIVE BUILDING NAME & STREET PHOTO NO.



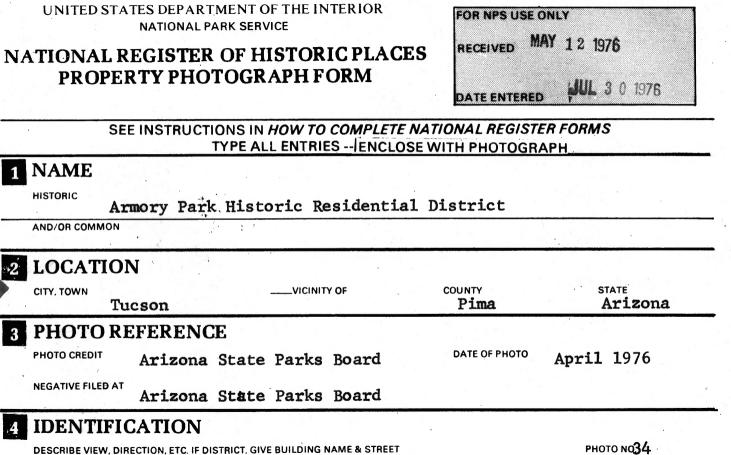
UNITED STATES DEPARTMENT OF THE INTERIOR FOR NPS USE ONLY NATIONAL PARK SERVICE RECEIVED NATIONAL REGISTER OF HISTORIC PLACES MAY 12 1976 PROPERTY PHOTOGRAPH FORM **JUL** 3 0 1976 DATE ENTERED SEE INSTRUCTIONS IN HOW TO COMPLETE NATIONAL REGISTER FORMS TYPE ALL ENTRIES -- ENCLOSE WITH PHOTOGRAPH **NAME** HISTORIC Armory Park Historic Residential District AND/OR COMMON LOCATION COUNTY STATE CITY, TOWN VICINITY OF Pima Arizona Tucson PHOTO REFERENCE DATE OF PHOTO PHOTO CREDIT Arizona State Parks Board April 1976 **NEGATIVE FILED AT** Arizona State Parks Board **IDENTIFICATION** 

# РНОТО NO. 33 DESCRIBE VIEW, DIRECTION, ETC. IF DISTRICT, GIVE BUILDING NAME & STREET

East side of 6th Ave. between 17th & 18th Sts.

intrusion







v. 10-74) UNITED STATES DEPARTMENT OF THE INTERIOR FOR NPS USE ONLY NATIONAL PARK SERVICE MAY 12 1976 RECEIVED NATIONAL REGISTER OF HISTORIC PLACES PROPERTY PHOTOGRAPH FORM III. 3 D 1976 DATE ENTERED SEE INSTRUCTIONS IN HOW TO COMPLETE NATIONAL REGISTER FORMS TYPE ALL ENTRIES -- ENCLOSE WITH PHOTOGRAPH **NAME** HISTORIC Armory Park Historic Residential District AND/OR COMMON **LOCATION** VICINITY OF COUNTY STATE CITY, TOWN Tucson Pima Arizona **PHOTO REFERENCE** PHOTO CREDIT DATE OF PHOTO Arizona State Parks Board April 1976 **NEGATIVE FILED AT** Arizona State Parks Board **IDENTIFICATION** DESCRIBE VIEW, DIRECTION, ETC. IF DISTRICT, GIVE BUILDING NAME & STREET PHOTO NO. - 35 intrusion

west side of 3d Ave. between 13th & 14th sts. looking west



UNITED STATES DEFARTMENT OF THE INTERIOR NATIONAL PARK SERVICE

### NATIONAL REGISTER OF HISTORIC PLACES PROPERTY PHOTOGRAPH FORM

MAY 12 1976 RECEIVED JUL 3 0 1976 DATE ENTERED

FOR NPS USE ONLY

SEE INSTRUCTIONS IN HOW TO COMPLETE NATIONAL REGISTER FORMS

TYPE ALL ENTRIES -- IENCLOSE WITH PHOTOGRAPH

### **NAME**

HISTORIC

AND/OR COMMON

### LOCATION

**NEGATIVE FILED AT** 

CITY, TOWN

Armory Park Historic Residential District

VICINITY OF Tucson

COUNTY

Arizona Pima

## **PHOTO REFERENCE**

PHOTO CREDIT Arizona State Parks Board

DATE OF PHOTO April 1976 36

STATE

**IDENTIFICATION** 

Arizona State Parks Board

36 PHOTO NO.

DESCRIBE VIEW, DIRECTION, ETC. IF DISTRICT, GIVE BUILDING NAME & STREET intrusion SW corner 13th St. & Scott Ave. looking we southwest