

BROOKWOOD HILLS (1) District 1 6 1979


Atlanta, Fulton County, Georgia Photographer: James R. Lockhart Negatives filed Georgia Department of Natural Resources Date: January, 1979 Photograph: Brighton Road entrance to Brookwood Hills; photographer facing east-south-NFC 21 1979 east.



BRÖOKWOOD HILLS  $(2) \neq 19$  OCT 16 1979 Atlanta, Fulton County, Georgia Photographer: James R. Lockhart Negatives filed: Georgia Department of Natural Resources Date: January, 1979 Photograph: Brighton Road, showing period houses and street trees; photographer facing northeast. DEC 21 1979



BROOKWOOD HILLS #(3) \$/19 OCT 1 6 1979 Atlanta, Fulton County, Georgia Photographer: James R. Lockhart Negatives filed: Georgia Department of Natural Resources Natural ResourcesDOCDate: January, 1979DEC 2 | 1979 Photograph: 138, 142 & 146 Brighton Road. showing period houses and street trees at the eastern edge of the Brookwood Hills Extension: photographer facing northeast.



BROOKWOOD HILLS  $(4) \frac{\partial}{\partial} \frac{\partial}{\partial}$ Atlanta, Fulton County, Georgia OCT 1 6-1979 Photographer: James R. Lockhart Negatives filed: Georgia Department of Natural Resources DEC 21 1979 Date: January, 1979 Photograph Intersection of Camden Road and Wakefield Drive; photographer facing northeast.



Historic Diestrict

BROOKWOOD HILLS \$(5) \$/ 19 OCT 1 6 1979 Atlanta, Fulton County, Georgia Photographer: James R. Lockhart Negatives filed: Georgia Department of Natural Resources DEC 21 1979 Date: January, 1979 Photograph: 18, 24, & 30 Camden Road, showing period houses; photographer facing northeast.




Historia District

BROOKWOOD HILLS (6) 9/19 OCT 1 Atlanta, Fulton County, Georgia OCT 1 6 1979 Photographer: James R. Lockhart Negatives filed: Georgia Department of Natural Resources DFC 21 1979 Date: January, 1979 Photograph: Wakefield Drive, showing period houses on left and wooded recreation area on right; photographer facing northeast.



Historia District

OCT 1 6 1979 BROOKWOOD HILLS #(7) \$/19 Atlanta, Fulton County, Georgia Photographer: James R. Lockhart Negatives filed: Georgia Department of DOF Natural Resources DEC 21 1979 Date: January, 1979 Photograph: 44 Wakefield Drive (English country manor house; Walter T. Downing, archi-tect); photographer facing north.



Historia Diestrict

OCT 1 6 1979 BROOKWOOD HILLS (8)  $\frac{9}{19}$  Atlanta, Fulton County, Georgia Photographer: James R. Lockhart Negatives filed: Georgia Department of Natural Resources DEC 2 | 1979 Date: January, 1979 Photograph: 40, 46 & 52 Montclair Drive, showing period houses; photographer facing northeast.



Historic District

BROOKWOOD HILLS (9) 9/9 OCT 16 1979 Atlanta, Fulton County, Georgia Photographer: James R. Lockhart Negatives filed: Georgia Department of ROE Natural Resources DEC 21 1979 Date: January, 1979 Photograph: 21 Montclair Drive, showing a "French chateau," unique to the subdivision; photographer facing east-southeast.



Historic District BROOKWOOD HILLS<sup>#</sup>(10) 9/9 OCT 1 6 1979 Atlanta, Fulton County, Georgia Photographer: James R. Lockhart DOE Negatives filed Ga. Dept. of Natural Resources Date: January, 1979 Photograph: Palisades Road entrance to Brookwood Hills, an original entrance to the subdivision, relandscaped in the 1960s by a neighbor hood garden club. Commercial development along Peachtree Road can be seen at either side. Photographer facing east.



Historic District BROOKWOOD HILLS<sup>#</sup>(11)9/19 OCT 16 1979 Atlanta, Fulton County, Georgia Photographer: James R. Lockhart Negatives filed: Georgia Department of Natural Resources DEC 2 | 1979 Date: January, 1979 Photograph: 10 Palisades Road, showing the first (1922) A.C. Burdette home. Burdette was one of the developers of Brookwood Hills, and his house was the first to be built in the new subdivision; photographer facing north.



Historic District

BROOKWOOD HILLS  $#(12) \frac{9}{7}/9$  OCT 16 1979 Atlanta, Fulton County, Georgia Photographer: James R. Lockhart Negatives filed: Georgia Department of Natural Resources DEC 21 1979 Date: January, 1979 Photograph: 14 Palisades Road (Georgia Revival house, 1922; Neel Reid, architect); photographer facing north-northeast.



Historic Ristrict

BROOKWOOD HILLS (13) q/9Atlanta, Fulton County, Georgia OCT 1 6 1979 Photographer: James R. Lockhart Negatives filed: Georgia Department of Natural Resources DEC 2 | 1979 Date: January, 1979 Photograph: 70 Palisades Road, showing the second (1924-25) A.C. Burdette home; photographer facing north.



Historia District

BROOKWOOD HILLS  $^{\text{#}}(14)$  9/19 OC Atlanta, Fulton County, Georgia OCT 1 6 1979 Photographer: James R. Lockhart Negatives filed: Georgia Department of Natural Resources Date: January, 1979 Photograph: 30 Woodcrest Avenue, showing an unusual Italianate house; photographer facing west.




Historia District

BROOKWOOD HILLS (15) 9/19 OCT 1 6 1979 Atlanta, Fulton County, Georgia Photographer: James R. Lockhart Negatives filed: Georgia Department of DOE. Natural Resources DEC 2 | 1979 Date: January, 1979 Photograph: 50 Huntington Road, showing eclectic house; photographer facing north.



Historic District BROOKWOOD HILLS# (16)  $\mathcal{G}/\mathcal{G}$  OCT 1 6 1979 Atlanta, Fulton County, Georgia Photographer: James R. Lockhart Negatives filed: Ga. Dept. of Natural Resources Date: January, 1979 DEC 21 979 Photograph: 70,76,80,82 Huntington Rd., showing bungalows and street trees. No. 70 (far left), built by L.W. Rogers Realty & Trust Co., was advertised in the local <u>City Builder</u> (v. 8, no. 4, 1923), with this caption: "Realize Your 'Castle in Spain.'" Photographer facing northeast.



Historic District

BROOKWOOD HILLS  $(17) \frac{9}{19}$  OCT 1 6 1979 Atlanta, Fulton County, Georgia Photographer: James R. Lockhart Negatives filed: Georgia Department of DOE Natural Resources DEC 2 | 1979 Date: January, 1979 Photograph: 125 Huntington Road, showing an eclectic house with medieval and classical design motifs; photographer facing southeast.



Historic District

BROOKWOOD HILLS  $^{#}(18)$   $^{#}/9$  OCT 1 6 1979 Atlanta, Fulton County, Georgia Photographer: James R. Lockhart Negatives filed: Georgia Department of DEC 2 | 1979 Date: January, 1979 Photograph: 129,133,137,141 Huntington Road, showing bungalows, front yards and street trees. Note ranch house, no. 147 - an intrusion - in the background. Photographer facing northeast.



BROOKWOOD HILLSF (19) of 19 Atlanta, Fulton County, Georgia OCT 16 1979 Photographer: James R. Lockhart Negatives filed Ga. Dept. of Natural Resources Date: January, 1979 Photograph: Recreation area and pool, part of a larger recreation area including tennis courts, swimming pool and clubhouse in a heavily wooded glen set aside for these purposes by the original developers of Brookwood Hills. Photo-grapher facing southeast.