### National Register of Historic Places Registration Form

FEB 13 (01)

NATIONAL

This form is for use in nominating or requesting determinations for individual properties and districts. See instructions in How to Complete the National Register of Historic Places Registration Form (National Register Bulletin 16A). Complete each item by marking "x" in the appropriate box or by entering the information requested. If an item does not apply to the property being documented, enter "NA" for "not applicable." For functions, architectural classification, materials, and areas of significance, enter only categories and subcategories from the instructions. Place additional entries and narrative items on continuation sheets (NPS Form 10-900a). Use a typewriter, word processor, or computer, to complete all items.

	number none		st Beaver Cree	k Abandoned Seg	ment	
Location	Leon Frantz					
······································						
et & number_						
	approximate		st of Grand Ju	nction	□ not for p	ublication
or town	Grand Junct	ion			⊠ vicinit	v
		code <u>IA</u> cou		code _		•
Ctota/Factoral	Agency Certificat					<del></del>
State Hi State of Federal In my opinion, th	istorical Soci agency and bureau  ne property  meets			teria. ( See continuati	on sheet for addition	al
Signature of cert	tifying official/Title		Date			
State or Federal	agency and bureau					
Vational Park	Service Certificati	ion		intered 1	n the	
eov certify that the entered in the I	· · · · · · · · · · · · · · · · · · ·	0	Signature of the Ke	seper wational	HOLLE	ate of Action
	ible for the	-				
National Regi						
National Regi ☐ See col ☐ determined not	ntinuation sheet.					
	ntinuation sheet. eligible for the ster.					
National Region See cold See cold See cold determined not National Regional removed from the second	ntinuation sheet. eligible for the ster. he National					

Name of Property		С	ounty and	State	
5. Classification					<del></del>
Ownership of Property (Check as many boxes as apply)	Category of Property (Check only one box)	Numbe (Do not i	er of Re	sources within Property evicusly listed resources in the	count.)
	☐ building(s) ☑ district	Contrib	uting	Noncontributing	
☐ public-State ☐ public-Federal	☐ site	1			buildings
	☐ structure ☐ object	2	<del> </del>		sites
	_ 15,155				structure:
		3			objects
No. of salahada a salah d		<del></del>			Total
Name of related multiple pr (Enter "N/A" if property is not part of	operty listing of a multiple property listing.)			ntributing resources prev I Register	iously listed
The Lincoln Highway in	n Greene County, Iowa	0			
6. Function or Use					
Historic Functions (Enter categories from instructions)		Current Fo		s instructions)	
Transportation/highway		Transp	ortati	on/highway	
		,			
		<del></del>			
		-			
	<del></del>	****			
	· · · · · · · · · · · · · · · · · · ·				
7. Description					
Architectural Classification Enter categories from instructions)		Materials (Enter catego	ries from	instructions)	
Other/Lincoln Highway		foundation	n/a		
		walls	n/a		
		roof	n/a		
	•	other	dirt	road	
			conc	rete bridge	

Greene County, Iowa

Narrative Description (Describe the historic and current condition of the property on one or more continuation sheets.)

Lincoln Highway: West Beaver Creek

<u>Lincoln Highway, West Be</u> aver Creek Name of Property	Greene County, Iowa County and State
8. Statement of Significance	
Applicable National Register Criteria (Mark "x" in one or more boxes for the criteria qualifying the property for National Register listing.)	'Areas of Significance (Enter categories from instructions) Transportation
☑ A Property is associated with events that have made a significant contribution to the broad patterns of our history.	
☐ B Property is associated with the lives of persons significant in our past.	
☐ C Property embodies the distinctive characteristics of a type, period, or method of construction or represents the work of a master, or possesses high artistic values, or represents a significant and distinguishable entity whose components lack individual distinction.	Period of Significance 1913-1922
☐ D Property has yielded, or is likely to yield, information important in prehistory or history.	
Criteria Considerations (Mark "x" in all the boxes that apply.)	Significant Dates
Property is:	
☐ A owned by a religious institution or used for religious purposes.	
☐ B removed from its original location.	Significant Person (Complete if Criterion B is marked above) $n/a$
☐ C a birthplace or grave.	***************************************
☐ D a cemetery.	Cultural Affiliation  n/a
☐ E a reconstructed building, object, or structure.	
☐ F a commemorative property.	
☐ G less than 50 years of age or achieved significance	Architect/Builder
within the past 50 years.	Greene County
•	Iowa Bridge Co.
Narrative Statement of Significance Explain the significance of the property on one or more continuation shee	rts.)
. Major Bibliographical References	
Bibliography Site the peaking stilled and other sources used in amounting this form on	cane or more continuation charts \
Cite the books, articles, and other sources used in preparing this form on	
Previous documentation on file (NPS):	Primary location of additional data:  ☐ State Historic Preservation Office
☐ preliminary determination of individual listing (36 CFR 67) has been requested	☐ Other State agency
previously listed in the National Register	☐ Federal agency
previously determined eligible by the National	☐ Local government
Register	☐ University
☐ designated a National Historic Landmark ☐ recorded by Historic American Buildings Survey	☑ Other Name of repository:
ık.	Croops County Lincoln Highway Drogometion

☐ recorded by Historic American Engineering

Record # \_\_

Greene County Lincoln Highway Preservation

Group, Inc.

June 30, 1992
See continuation sheet
See continuation sheet
See continuation sheet
June 30, 1992
00010 307 2332
ne 712/657-3347
zip code <u>51450</u>
n.
or numerous resources.
· ·
18

Greene County, Iowa

Lincoln Highway, West Beaver Creek

Paperwork Reduction Act Statement: This information is being collected for applications to the National Register of Historic Places to nominate properties for listing or determine eligibility for listing, to list properties, and to amend existing listings. Response to this request is required to obtain a benefit in accordance with the National Historic Preservation Act, as amended (16 U.S.C. 470 et seq.).

Estimated Burden Statement: Public reporting burden for this form is estimated to average 18.1 hours per response including time for reviewing instructions, gathering and maintaining data, and completing and reviewing the form. Direct comments regarding this burden estimate or any aspect of this form to the Chief, Administrative Services Division, National Park Service, P.O. Box 37127, Washington, DC 20013-7127; and the Office of Management and Budget, Paperwork Reductions Projects (1024-0018), Washington, DC 20503.

# National Register of Historic Places Continuation Sheet

Section number7	Page1	
-----------------	-------	--

West Beaver Creek Abandoned Segment, Lincoln Highway, Greene County, Iowa

#### Physical Description

The West Beaver Creek Abandoned Segment is located east of Grand Junction approximately one mile. It lies north of the traveled West Beaver Creek bridge and immediately north of the Chicago and North Western Railroad tracks, running parallel to them. This segment contains .1 mile of abandoned dirt road with a 66' right-of-way, a concrete slab bridge constructed in 1915, and one partially buried concrete driveway culvert.

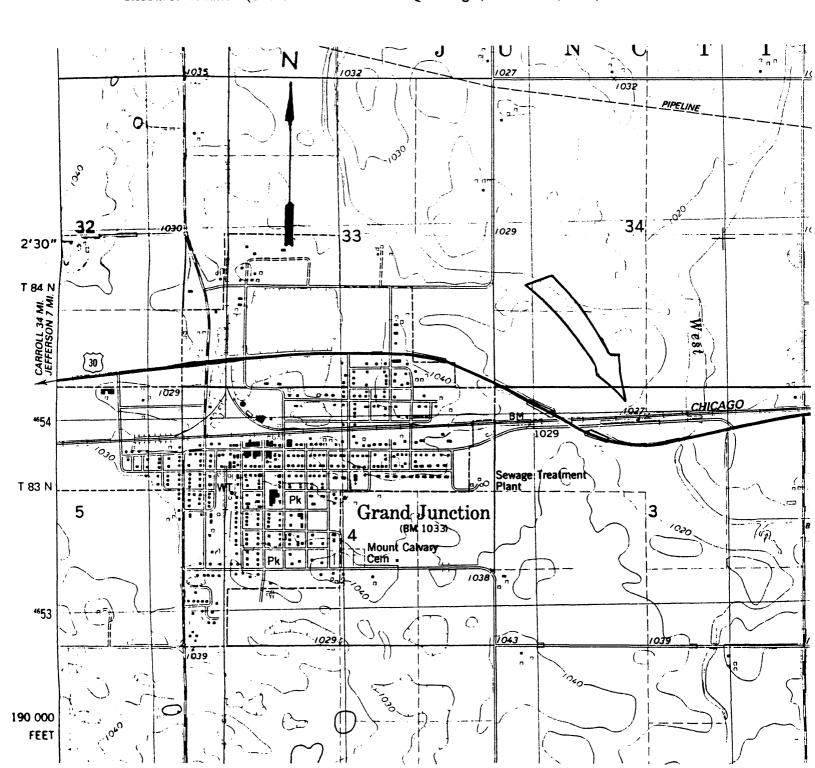
The old road grade and fill slopes are clearly visible, and the road is still in use as a farm lane. At one time it would have been graveled, but there is little or no evidence of surfacing material left. The bridge measures 18'x24' and it has a concrete balustered guardrail. The balusters on the guardrail are beginning to spall, but the deck still carries farm machinery and equipment. Greene County Board of Supervisors' minutes show that on March 22, 1915, Iowa Bridge Company was awarded the contract for constructing the bridge at an estimated cost of \$1,339. Wooden pilings still visible in the creek just south of the 1915 bridge indicate that it replaced a wooden bridge of some type. The partially buried concrete driveway culvert has 6' angled headwalls, similar to other driveway culverts found along the historic highway. It is located on the north side of the abandoned segment, within the right-of-way, near the eastern end. A few inches of each headwall are visible above the ground surface.

Greene County Board of Supervisors' Minute Book I:128, 22 March 1915.

# **National Register of Historic Places Continuation Sheet**

Section number	·	Page	2
----------------	---	------	---

West Beaver Creek Abandoned Segment, Lincoln Highway, Greene County, Iowa Resource Location (U.S.G.S. Grand Junction Quadrangle, 7.5 Minute, 1982)



## National Register of Historic Places Continuation Sheet

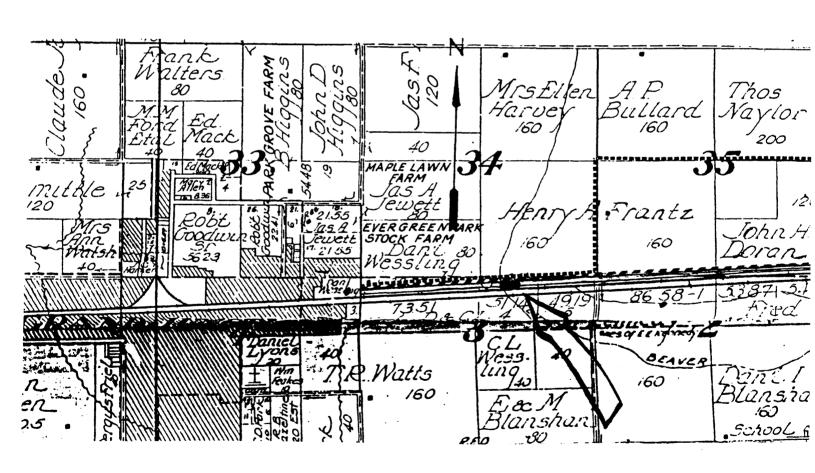
Section number $\underline{7}$ Page $\underline{3}$	Section num	ber/	_ Page	3
-----------------------------------------------------	-------------	------	--------	---

West Beaver Creek Abandoned Segment, Lincoln Highway, Greene County, Iowa Lincoln Highway Route Prior to 1922 (Standard Atlas of Greene County, 1917, Junction Township)

Original 1913 route

Adjusted route 1914-1922

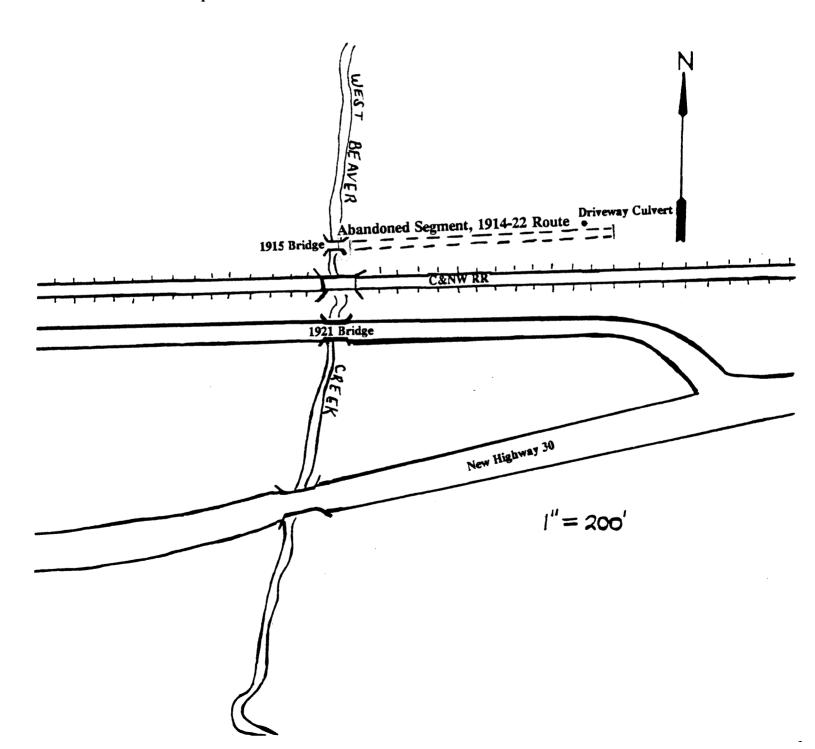
Abandoned Segment



## National Register of Historic Places Continuation Sheet

Section number \_\_7 Page \_4\_\_\_

West Beaver Creek Abandoned Segment, Lincoln Highway, Greene County, Iowa Sketch Map



### National Register of Historic Places Continuation Sheet

ection number 8	Page1	
-----------------	-------	--

West Beaver Creek Abandoned Segment, Lincoln Highway, Greene County, Iowa Statement of Significance

The West Beaver Creek Abandoned Segment is significant under NRHP criterion A as a surviving remnant of the original Lincoln Highway route through east Greene County; this segment was in service from 1913 through 1922. Prior to 1920, the road east from Grand Junction to Beaver paralleled the Chicago and North Western Railroad tracks on the north side. When the Lincoln Highway route was announced in 1913, it therefore followed this road, since it was the most direct route between the two towns.2 The route was not perfectly direct, however. West of Beaver, the road jogged south and crossed the railroad tracks twice before continuing west into Grand Junction. Inside the city limits of Grand Junction, the road then crossed the tracks a third time in order to link up with Main Street, located on the south side of the tracks.

In 1914, the eastern two miles of the Lincoln Highway route through east Greene County were shifted to the north so that the Greene and Boone county routes would meet squarely at the county line.<sup>3</sup> This left the town of Beaver off the route, but eliminated two railroad crossings. Grand Junction remained on the route, which meant that the road still had to come south at some point. Consequently, the route for the first mile east of Grand Junction remained unchanged. It is on this mile that the abandoned segment is located.

Steadily increasing vehicle traffic on all roads and highways caused railroad companies considerable concern because motorists did not automatically adopt the habit of stopping — or even slowing down — at rail crossings. A rash of fatalities finally prompted railroad companies to enlist the support of newspapers to remind motorists to "Stop, Look, and Listen." In October 1916 the Illinois Central Railroad issued a letter to the public through local newspapers alerting people to the fact that in a three-month period eighteen people had been killed, 36 injured, at rail crossings in Iowa and Illinois. Calculating that it would cost the company in excess of \$215 million dollars to separate the grade at its 8000 crossings on the system, "nearly twice the capital stock of the company," Illinois Central urged the motoring public to exercise

<sup>2 1909</sup> Atlas of Greene County; 1913 Official Map of Greene County; 1917 Standard Atlas of Greene County.

<sup>3</sup> Bee, 25 February 1914

# National Register of Historic Places Continuation Sheet

Section	number	8	Page	2
••••			. ~5~	

West Beaver Creek Abandoned Segment, Lincoln Highway, Greene County, Iowa

caution before passing over any railway crossing and especially to heed crossing gates, warning bells, and engine signals.<sup>4</sup>

After "a large number of Grand Junction residents" petitioned to have the route changed in 1920, supervisors agreed to route the highway south of the railroad tracks all the way from Grand Junction to the county line. A year later, supervisors from both Greene and Boone counties agreed to route the highway on the south side of the tracks all the way from Grand Junction east to Boone. These actions, which meant construction of a new road, incorporated all of Grand Junction's main street into the Lincoln Highway and, equally important, eliminated the remaining railroad crossing in Grand Junction. After 1921, only one rail crossing was left in all of Greene County, at Scranton. During 1921 and 1922, the new road south of the railroad tracks was constructed. The road north of the tracks was formally abandoned by action of the Greene County Board of Supervisors on October 23, 1922 and returned to the township road system. At some undetermined date after that, Junction Township abandoned the road to the owners of Frantz farm.

This West Beaver Creek Abandoned Segment is associated with the original Lincoln Highway through Greene County. Its existence serves as a reminder that the roads which made up the original Lincoln Highway route frequently followed railroad lines, and that, as an amalgam of existing roads, the highway was pieced together with little thought of the inherent danger of frequent railroad crossings.

<sup>4 &</sup>quot;Notice to Motorists," Bee, 4 October 1916.

A Lincolnway Change, Bee, 1 September 1920; New Route to Boone, Bee, 5 January 1921; Greene County Board of Supervisors Minute Book I:16, 23 September 1920.

<sup>6</sup> Greene County Board of Supervisors Minute Book I:332, 23 October 1922.

## National Register of Historic Places Continuation Sheet

Section number	9	Page1	

West Beaver Creek Abandoned Segment, Lincoln Highway, Greene County, Iowa Bibliographical References

See footnotes for sources cited in this nomination. Refer to Section I of the Multiple Property Documentation Form for complete bibliography and source location information.

### National Register of Historic Places Continuation Sheet

Section number10	Page1_	

West Beaver Creek Abandoned Segment, Lincoln Highway, Greene County, Iowa Boundary Description

From the west edge of the West Beaver Creek bridge, the boundaries of the district extend .1 mile east along a 66' corridor, measuring 33' on either side of the approximate centerline.

#### **Boundary Justification**

The boundaries represent the legal right-of-way during the time the road was in service as a part of the Lincoln Highway and the distance for which the abandoned road is clearly discernible.