


> UNITED STATES DEPARTMENT OF THE INTERIOR NATIONAL PARK SERVICE

NATIONAL REGISTER OF HISTORIC PLACES PROPERTY PHOTOGRAPH FORM




SEE INSTRUCTIONS IN HOW TO COMPLETE NATIONAL REGISTER FORMS TYPE ALL ENTRIES -- IENCLOSE WITH PHOTOGRAPH

1	NAME			#			
-	HISTORIC W	ebb	House				
	AND/OR COMMO		House				
2	LOCATIO	DN					
	CITY.TOWN Wethersfiel	d		VICINITY OF	COUNTY Hartford	STATE Connecticut	
3	PHOTO REFERENCE PHOTO CREDIT Charles W. Snell, NPS			DATE OF PHOTO	1967(verified	1974)	
	NEGATIVE FILED A			ites Survey, NPS reet, N.W., Washington	, D.C.		
4	IDENTIF	IC/	ATION				
	DESCRIBE VIEW, D	IREC	TION, ETC. IF DIST	RICT. GIVE BUILDING NAME & STREET		PHOTO NO.	
	East	(fr	ont) elevat	ion			
						INT: 2983-75	



> UNITED STATES DEPARTMENT OF THE INTERIOR NATIONAL PARK SERVICE

NATIONAL REGISTER OF HISTORIC PLACES PROPERTY PHOTOGRAPH FORM




SEE INSTRUCTIONS IN HOW TO COMPLETE NATIONAL REGISTER FORMS TYPE ALL ENTRIES -- IENCLOSE WITH PHOTOGRAPH

1	NAME				
	HISTORIC Web	b House			
	AND/OR COMMON	Webb House			
Ż	LOCATION	N			· · · · · · · · · · · · · · · · · · ·
	CITY.TOWN Wethersfield		VICINITY OF	COUNTY Hartford	STATE Connecticut
3	PHOTO RE	EFERENCE			
	PHOTO CREDIT	Blanche Higgins	Schroer, NPS	DATE OF PHOTO	August 1974
	NEGATIVE FILED AT	Historic Sites S 1100 L. Street,	Survey, NPS N.W., Washington,	D.C.	
4	IDENTIFIC	CATION			
	Describe view, direction, etc. if district, give building name & street Rear (west) facade				ΡΗΟΤΟ ΝΟ.



> UNITED STATES DEPARTMENT OF THE INTERIOR NATIONAL PARK SERVICE

NATIONAL REGISTER OF HISTORIC PLACES PROPERTY PHOTOGRAPH FORM




SEE INSTRUCTIONS IN HOW TO COMPLETE NATIONAL REGISTER FORMS TYPE ALL ENTRIES --IENCLOSE WITH PHOTOGRAPH

1	NAME					
	HISTORIC	Webb House				
	AND/OR COMMO	N				
-		Webb House				
2	LOCATI	ON				
	CITY, TOWN		VICINITY OF	COUNTY	STATE	
	Wethe	ersfield		Hartford	Connecticut	
3	PHOTOREFERENCE					
	PHOTO CREDIT	Blanche Higgins	Schroer, NPS	DATE OF PHOTO	1974	
	NEGATIVE FILED	AT Historic Sites	Survey, NPS			
	1100 L. Street, N.W., Washington, D.C.					
4	IDENTIF	ICATION				
	DESCRIBE VIEW,	DIRECTION, ETC. IF DISTRICT,	GIVE BUILDING NAME & STREE	r	ΡΗΟΤΟ ΝΟ.	
	eight	ceenth century out	house			



> UNITED STATES DEPARTMENT OF THE INTERIOR NATIONAL PARK SERVICE

NATIONAL REGISTER OF HISTORIC PLACES PROPERTY PHOTOGRAPH FORM



SEE INSTRUCTIONS IN HOW TO COMPLETE NATIONAL REGISTER FORMS TYPE ALL ENTRIES -- IENCLOSE WITH PHOTOGRAPH

1	NAME			
	HISTORIC Webb House			
	AND/OR COMMON Webb House			
2	LOCATION			
	CITY.TOWN Wethersfield	VICINITY OF	COUNTY Hartford	STATE Connecticut
3	PHOTO CREDIT Blanche Higg	E gins Schroer, NPS	DATE OF PHOT	ro August 1974
		Sites Survey, NPS reet, N.W. Washingtor	, D.C.	
4	IDENTIFICATION			
	bescribe view, direction, etc. if dis barn (date unknown	TRICT. GIVE BUILDING NAME & STREE		PHOTO NO.
			, succi II	om the southeast

INT: 2983-75



> UNITED STATES DEPARTMENT OF THE INTERIOR NATIONAL PARK SERVICE

NATIONAL REGISTER OF HISTORIC PLACES PROPERTY PHOTOGRAPH FORM



SEE INSTRUCTIONS IN HOW TO COMPLETE NATIONAL REGISTER FORMS TYPE ALL ENTRIES -- IENCLOSE WITH PHOTOGRAPH

NAME			
HISTORIC Webb House			
AND/OR COMMON			
Webb House			
LOCATION			
CITY, TOWN Wethersfield	VICINITY OF	COUNTY Hartford	STATE Connecticut
BUOTO DEFEDENCE			
PHOTO REFERENCE			
PHOTO CREDIT Webb House Staff		DATE OF PHOTO	o 1974
NEGATIVE FILED AT Webb House			
IDENTIFICATION			
IDENTIFICATION			
DESCRIBE VIEW, DIRECTION, ETC. IF DISTRICT, GIV	VE BUILDING NAME & STRI	ET	PHOTO NO.
George Washington Bedro			

INT: 2983-75