

Location: McDonough, Delaware

Photographer: Staff, B/ASHP

Date: 1978


Location of Negative: Div. of Historical & Cultural Affairs,

B/ASHP, Hall of Records, Dover, Delaware 19901

Description: Facade from east

Photograph Number: 1

11:1- 1: 3.



Location: McDonough, Delaware

Photographer: Staff, B/A&HP

Date: 1978

Location of Negative: Div. of Historical & Cultural Affairs,

B/AGHP, Hall of Records, Dover, Delaware 19901 Description: North end wall showing raised roof

Photograph Number: 2



Location: McDonough, Delaware

Photographer: Staff, B/A&HP

Date: 1978

Location of Negative: Div. of Historical & Cultural Affairs,

B/AGHP, Hall of Records, Dover, Delaware 19901

Description: Rear of House from west showing additions

Photograph Number:

Jun 2 0 1978



Location: McDonough, Delaware

Photographer: Staff, B/AGHP

Date: 1978

Location of Negative: Div. of Historical & Cultural Affairs, B/A&HP, Hall of Records, Dover, Delaware 19901

Description: Rear facade, brick portion. Note belt course, water table and segmentally arched windows.

Photograph Number:

JUN 3 U 1978



Location: McDonough, Delaware

Photographer: Staff, B/AGHP

Date: 1978

Location of Negative: Div. of Historical & Cultural Affairs,

B/A&HP, Hall of Records, Dover, Delaware 19901

Description: Interior view of the north room on the second floor in the brick section showing the central field of the panelled end wall.

Photograph Number:

JUN 3010-0



Location: McDonough, Delaware

Photographer:Staff, B/AGHP

Date: 1978

Location of Negative: Div. of Historical & Cultural Affairs, B/A&HP, Hall of Records, Dover, Delaware 19901

Description: Interior view (etc. as above) showing the

right field of the panelled end wall.

Photograph Number:



Location: McDonough, Delaware

Photographer: Staff, B/AGHP

Date: 1978

Location of Negative: Div. of Historical & Cultural Affairs, B/A&HP, Hall of Records, Dover, Delaware 19901

Description: Detail of cupboard over fireplace with

butterfly shelves.

Photograph Number:

JUN 3 0 1978

DEC 1 2 1978



Localisman: McDonough, Delaware

MacDonough House (N-424)

Photographer: Staff of B/ASHP

Date: 1978

Name:

Location of Negative: Div. of Historical & Cultural Affairs, B/A&HP, Hall of Records, Dover, Delaware 19901

Description: Detail of window skirt in north room, first floor of brick section.

Photograph Number:



Name: MacDonough House (N-424)
Location: McDonough, Delaware

Photographer: Staff, B/ASHP

Date: 1978

Location of Negative: Div. of Historical & Cultural Affairs, B/A&HP, Hall of Records, Dover, Delaware 19901
Description: Detail of mantel in north room on first floor

Photograph Number: 9

of brick section.

JUN 0 0 1978



MacDonough House (N-424) Name:

Location: McDonough, Delaware


Photographer: B/AGHP

Date: 1978

Location of Negative: Div. of Historical & Cultural Affairs, B/A&HP, Hall of Records, Dover, Delaware 19901

Description: Detail of mantel in first floor room. frame section.

Photograph Number: 10



Name: MacDonough House (N-424) Location: McDonough, Delaware

Photographer: Staff, B/ASHP

Date: 1978

Location of Negative: Div. of Historical & Cultural Affairs,

B/A&HP, Hall of Records, Dover, Delaware 19901 Description: South side of outbuildings behind MacDonough

House

Photograph Number:

11



Name: MacDonough House (N-424)
Location: McDonough, Delaware

Photographer: Staff, B/AGHP

Date: 1978

Location of Negative: Div. of Historical & Cultural Affairs, B/A&HP, Hall of Records, Dover, Delaware 19901

Description: West end of Root Cellar

Photograph Number: 12


graphor:

JUN 301978

lon of No. C 12 1978-











Commodore Thomas MacDonough House

Location: McDonough, New Castle Co., Delaware

Photographer: Staff, B/AHP

Date: November, 1978 Location of Negative:

Location of Negative: Division of Historical &

Cultural Affairs, Hall of Records, Dover.
Description: Outbuildings behind MacDonough

Scription: Outbuildings behind MacDonough House as described below and numbered on sketch map.

Photograph Numbers

- 1. Looking west from farm lane at barns and pole shed, from left #8,7,6,5 as shown on sketch map.
- 2. Looking west at barns #13 and 12.
- Looking east at root cellar (#3), at right is barn (#13).
- 4. Looking east down lane between barns, to left barn (#6) and animal shed (#5) and in foreground root cellar and shed (#2,3).
- 5. Looking west down farm lane between barns.