


Photographer: Robert O. Jones Date: December 1981 Negative filed at: Rhode Island Historical Preservation Commission 150 Benefit Street Providence, RI 02903

View facing southeast from the Ashton Viaduct (George Washington Highway, State Route 116) showing the Ashton Mill on the right, the Lonsdale Company workers' housing in the "Lower village" in the center, and, in the left background (left to right) the houses at 7-9-11 and 1-3 Old Angell Roads and the John M. Ryan Block, 1403-1407 Mendon Road. St. Joseph's Church (an individual National Register property) is visible in the distance at the center.

Photo #1.



Photographer: Robert O. Jones Date: February 1982 Negative filed at: Rhode Island Historical Preservation Commission 150 Benefit Street Providence, RI 02903

View of the "Lower village" facing northwesterly from a point off Mendon Road, showing the tower of the Ashton Mill on the left and the Ashton Viaduct (George Washington Highway, State Route 116) in the background.

Photo #2.



ASHTON MILL ASHTON HISTORIC DISTRICT Cumberland, Rhode Island

Photographer: Walter A. Nebiker Date: September 1975 Negative filed at: Rhode Island Historical Preservation Commission 150 Benefit Street Providence, RI 02903

View of the facade facing south.

Photo #3.



Photographer: Robert O. Jones Date: February 1982 Negative filed at: Rhode Island Historical

Preservation Commission 150 Benefit Street Providence, RI 02903

View facing northeasterly of Lonsdale Company workers' housing on Front Street, illustrating Type A and Type B structures as defined in the Inventory introduction. The house on the right (number 17-18 Front Street) is a Type A dwelling; those to the left (numbers 31-32, 33-34, and part of 35-36) are Type B dwellings.

Photo #4.




LONSDALE COMPANY TENEMENT ASHTON HISTORIC DISTRICT Cumberland, Rhode Island

Photographer: Robert O. Jones Date: February 1982 Negative filed at: Rhode Island Historical Preservation Commission 150 Benefit Street Providence, RI 02903

View of the facade of 78-80-84 Middle Street, facing northeasterly.

Photo #5.



Photographer: Robert O. Jones Date: February 1982 Negative filed at: Rhode Island Historical

Rhode Island Historical Preservation Commission 150 Benefit Street Providence, RI 02903

View of Mendon Road facing northwesterly, showing the John Barnes Block, 1349-1357 Mendon Road, on the right and the Lonsdale Company Double Houses in the distance on the left.

Photo #6.




LONSDALE COMPANY DOUBLE HOUSES ASHTON HISTORIC DISTRICT Cumberland, Rhode Island

Photographer: Robert O. Jones Date: February 1982 Negative filed at: Rhode Island Historical Preservation Commission 150 Benefit Street Providence, RI 02903

View showing (left to right) 1378-1380, 1394-1396, and 1408 Mendon Road, facing northwesterly.

Photo #7.



JOHN M. RYAN BLOCK ASHTON HISTORIC DISTRICT Cumberland, Rhode Island

Photographer: Robert O. Jones Date: February 1982 Negative filed at: Rhode Island Historical Preservation Commission 150 Benefit Street Providence, RI 02903

View of the exterior facing northeast, showing the house at 1-3 Old Angell Road in the background on the left, and 1393 Mendon Road on the right.

Photo #8.



Photographer: Robert O. Jones Date: February 1982 Negative filed at: Rhode Island Historical Preservation Commission 150 Benefit Street Providence, RI 02903

View of Mendon Road facing westerly, showing St. John's Episcopal Church on the left and the former District 14 Schoolhouse on the right.

Photo #9.



Photographer: Walter A. Nebiker Date: July 1979 Negative filed at: Rhode Island Historical Preservation Commission 150 Benefit Street Providence, R1 02903

View of Mendon Road facing easterly from George Washington Highway, showing number 1547 on the left and number 1541-43 in the center.


Photo #10.



Photographer: Walter A. Nebiker Date: July 1979 Negative filed at: Rhode Island Historical Preservation Commission 150 Benefit Street Providence, RI 02903

View of Mendon Road facing northeasterly, showing number 1571 on the right, nubmer 1575 in the center, and number 1613 to the far left.

Photo #11.



Photographer: Robert O. Jones Date: February 1982 Negative filed at: Rhode Island Historical Preservation Commission 150 Benefit Street Providence, RI 02903

View of Mendon Road facing northwesterly, showing numbers 1614-16 and 1626 on the left, number 1640 in the distance at the center, and number 1613 on the right.

Photo #12.



SAMUEL WEATHERHEAD HOUSE ASHTON HISTORIC DISTRICT Cumberland, Rhode Island

Photographer: Robert O. Jones Date: February 1982 Negative filed at: Rhode Island Historical Preservation Commission 150 Benefit Street Providence, RI 02903

Exterior view facing northeasterly.

Photo #13.



Photographer: Robert O. Jones Date: February 1982 Negative filed at: Rhode Island Historical Preservation Commission 150 Benefit Street Providence, RI 0290

View of Scott Road facing northerly, showing, from left to right, numbers 6-8, 11, 18, (20), and (22).

Photo #14.



Photographer: Robert O. Jones Date: February 1982 Negative filed at: Rhode Island Historical Preservation Commission 150 Benefit Street Providence, RI 02903

View of Scott Road facing northeasterly, showing number 21-23 in the center and number 25 to the left.

Photo #15.



W. HOLDEN HOUSE ASHTON HISTORIC DISTRICT Cumberland, Rhode Island

Photographer: Robert O. Jones Date: December 1981 Negative filed at: Rhode Island Historical Preservation Commission 150 Benefit Street Providence, R1 02903

Exterior view of 27 Scott Road facing southeasterly.

Photo #16.