United	States	Department	of	the	Interior
Nationa	al Park	Service			

National Register of Historic Places Registration Form

This form is for use in nominating or requesting determinations of eligibility for individual properties or districts. See instructions in *Guidelines* for *Completing National Register Forms* (National Register Bulletin 16). Complete each item by marking "x" in the appropriate box or by entering the requested information. If an item does not apply to the property being documented, enter "N/A" for "not applicable." For functions, styles, materials, and areas of significance, enter only the categories and subcategories listed in the instructions. For additional space use continuation sheets (Form 10-900a). Type all entries.

NATED SAL

52070
52070
52070
52070
52070
52070
ously
in the t 60.
192

Signature of the Keeper

18-No. 1024-0018

5. Function or Use			
Historic Functions (enter categories from instructions) DOMESTIC/Single Dwelling	Current Functions (enter categories from instructions) DOMESTIC/Single Dwelling		
7. Description Architectural Classification enter categories from instructions)	Materials (enter categories from instructions)		
	foundation Limestone		
Mid-19th Century	wallsLimestone		
Vernacular	roof Composition shingles		

Describe present and historic physical appearance.

The John S. Dominy house is a one and one-half story rectangle measuring 28' x 17', with a single story wing to the rear measuring 28' x 20'. The house is located on the east side of Pearl Street very close to the front of the lot, one block west of the Mississippi River. It is of limestone construction with a gable roof. It features a symmetrical three bay facade on the eave side. The entry is not framed by a transom and sidelights. Windows on the first floor and gable end are 6/6 double hung sash, many with what appears to be the original panes. The half windows on the upper level of the facade contain four lights each. A wooden cornice is located just below on the eaves, and the main block features cornice returns on the north and south elevations. Limestone interior end chimneys are found on the main block, with two brick chimneys in the rear wing. The stonework on this house consists of roughly cut blocks of varying sizes and shapes laid in courses. The blocks range from 6-9" in height, and from 18-32" in width. At the corners the blocks measure 10" deep. The rear wing is of more varied stones, but not rubble. Dressed stone lintels and sills are used throughout. There is clearly a line between the front and rear wing which probably indicates different construction dates. However, no information has been located on this, and the house appears in its present form on the earliest (1886) Sanborn map.

The rear (east) elevation has been covered with the simulated stone asphalt covering and has windows and a door which are not consistent with the rest of the house. On the south elevation a one car brick garage with entry door has been attached. This garage does not create integrity problems because it is set back from the facade approximately 15'.

Although interiors were not addressed in the limestone architecture survey, in some cases the owners have provided information. The Dominy house reflects the symmetry of the exterior on the interior as well. There is a central hall with stairs, flanked by a single room on each side. The rear wing varies slightly with the south room being somewhat wider and much deeper than the north.

Despite the addition of the brick garage, and the treatment of the rear elevation, this small house retains a high level of integrity.

8. Statement of Significance			
Certifying official has considered the significant n		erty in relation to other p statewide X loca	• •
Applicable National Register Criteria	🗆 в 🗶 с	D	
Criterla Considerations (Exceptions)	🗆 в 🔲 с	D DE F	G
Areas of Significance (enter categories from in Architecture	-	Period of Signific <u>c</u> ,1850-60	icance Significant Dates <u>c.1850-60</u>
		Cultural Affiliatio	on
Significant Person		Architect/Builder Unknown	ır .

State significance of property, and justify criteria, criteria considerations, and areas and periods of significance noted above.

The John S. Dominy house is significant under Criterion C as a good example of a vernacular limestone dwelling from the mid-19th century in Jackson County.

This is one of 217 limestone buildings recorded in Jackson County, and is one of 101 houses identified. Of these, 89 featured a gable roof, and 76 of these had the main entrance on the eave side. This house is representative of the most common type, a one and one-half story house with symmetrical three bay facade on the eave side. It is a very simple design with half windows at the upper level, and an entrance without transom and sidelights. The only decorative element is the use of cornice returns. The stonework here is similar to that on many houses and buildings in the county, being of coursed cut stones of varying sizes and shapes. Dressed stone is used for sills and lintels.

As a river town it would seem that Sabula would have many examples of limestone architecture, just as Bellevue does. This did not prove to be the case. There are only five extant stone buildings in Sabula, one commercial, and four houses. One of the houses, the Jeremiah Wood house, is already listed on the National Register. Sabula was platted in 1837. No information has been located on exactly when John S. Dominy arrived, but it is known that he built the first blacksmith shop in Sabula at the lower end of town. In 1880 Dr. J.G. Sugg wrote an article called "Thirty-seven Years Ago" (that would be 1843) detailing the history of Sabula and describing the location of early houses and buildings. In his discussion of Pearl Street he said ".....south of this and on the east side of the street stood a one story frame building owned and occupied by J.S. Dominy, who some years later moved it to the rear and erected a stone residence in front of it "Although no firm construction date can be established, the house appears to have been built prior to 1860. The 1856 and 1860 census each lists two stone masons residing in Sabula but no buildings can be directly attributed to any of the four.

See continuation sheet

9. Major Bibliographical References

Atlas & Plat Book of Jackson County, Iowa. History of Jackson County, Iowa. 1879, pp Sabula Gazette, 31 July 1880. Article by Dr Sanborn Fire Insurance Maps, 1886, 1893, 189	563 & 577. r. J.G. Sugg.
•	
Previous documentation on file (NPS):	See continuation sheet
preliminary determination of individual listing (36 CFR 67)	Primary location of additional data:
has been requested	State historic preservation office
previously listed in the National Register	Other State agency Federal agency
designated a National Historic Landmark	X Local government
recorded by Historic American Buildings	
Survey #	Other
recorded by Historic American Engineering	Specify repository:
Record #	
10. Geographical Data	
Acreage of propertyLess than one acre.	
UTM References A 115 734970 4661210 B Zone Easting Northing C 1 D	Zone Easting Northing
Verbal Boundary Description	
City of Sabula, Block 3, Lot 11, Original P	lat.
	. See continuation sheet
Boundary Justification	· · · · · · · · · · · · · · · · · · ·
This is the area historically associated wi	th this resource.
	See continuation sheet
11. Form Prepared By Molly Myers Naumann, Consultan	t (515) 682-2743

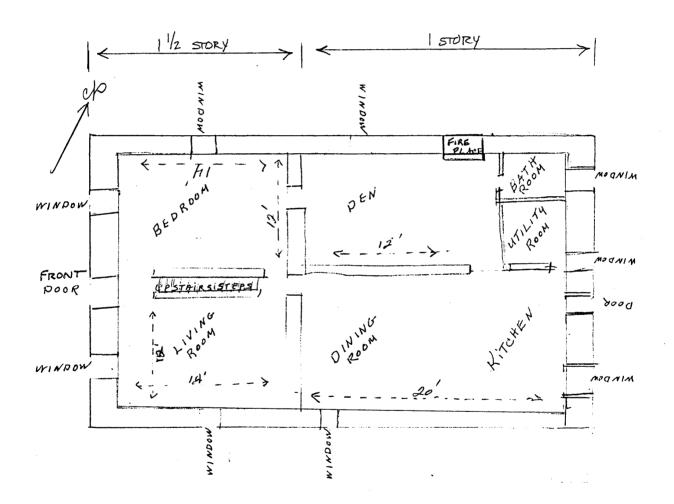
name/title	Molly Myers Naumann, Consultant	(515) 682-2743
organization	Jackson County H.P.C.	date May 1992
	J.C. Courthouse, 201 W. Platt	telephone (319) 652-3181
city or town		_ stateIAzip code _52060

United States Department of the Interior National Park Service

National Register of Historic Places Continuation Sheet

Section number <u>7</u> Page <u>2</u>

CFN-259-1116



Plan of John S. Dominy House, 605 Pearl, Sabula. (Courtesy of owner.)

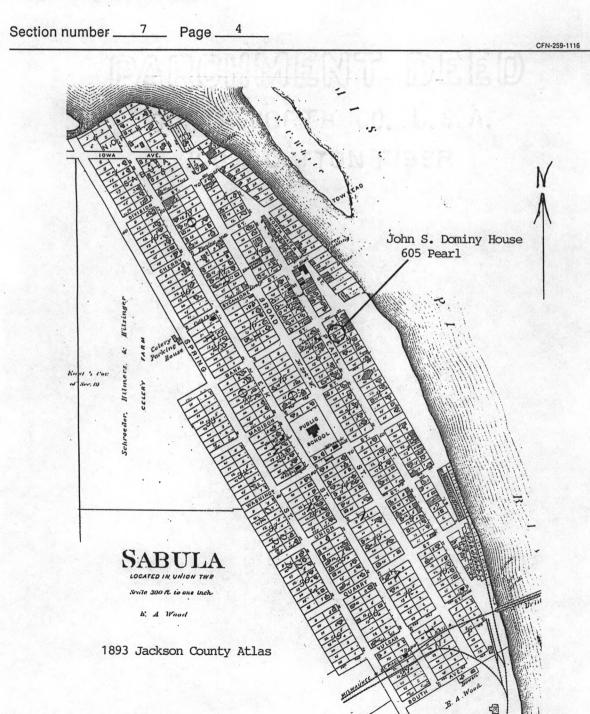
United States Department of the Interior National Park Service

National Register of Historic Places Continuation Sheet

Section number <u>7</u> Page <u>3</u> CFN-259-1116 River. 3 Mississippi MAY 1899 SABULA LEVEE OR PUBLIC LANDING ĨĀ. 50 h N.WATER 14 03 s)' X, 16 PEARI • an 55 BANK - - «««». 6 MADISON μ,----00 . 12 BROAD <u>* 1</u> 4323----John S. Dominy House, 605 Pearl St., Sabula 1899 Sanborn Fire Insurance Map

United States Department of the Interior National Park Service

National Register of Historic Places Continuation Sheet

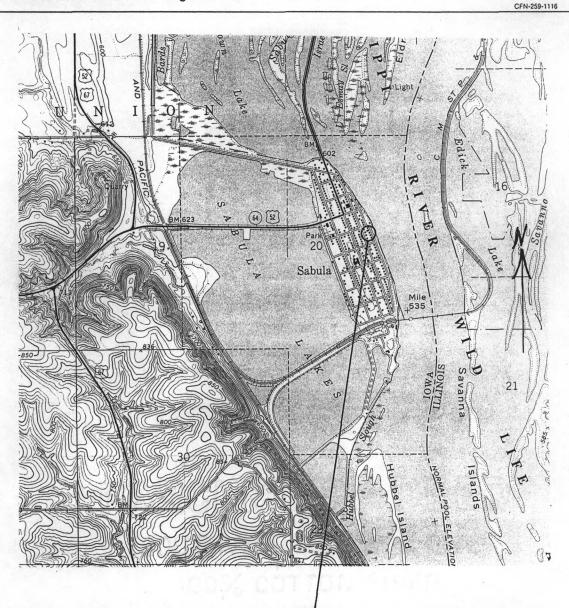


NPS Form 10-900-a (8-86)

United States Department of the Interior National Park Service

National Register of Historic Places Continuation Sheet

Section number ____7 Page __5



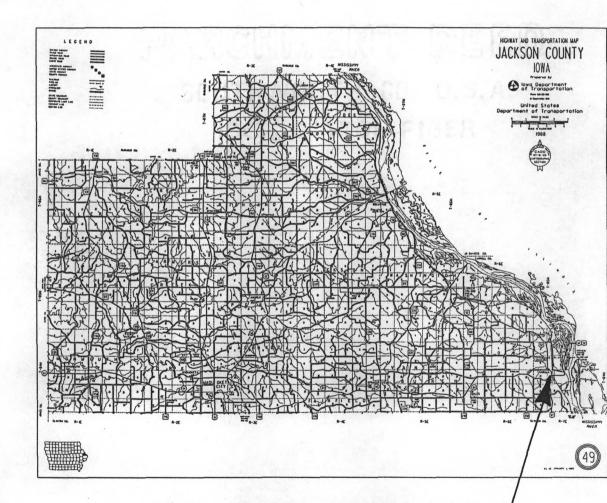
U.S.G.S. map of Sabula showing location of John S. Dominy House.

CFN-259-1116

United States Department of the Interior National Park Service

National Register of Historic Places Continuation Sheet

Section number ____7 Page ___6



Location of John S. Dominy House, Sabula, Union Twp.