

Form No. 10-301a (Pev. 10-7.)

UNITED STATES DEPARTMENT OF THE INTERIOR
NATIONAL PARK SERVICE

### NATIONAL REGISTER OF HISTORIC PLACES PROPERTY PHOTOGRAPH FORM

FOR NPS USE ONLY

RECEIVED AUG 2 5 1975

DATE ENTERED MAY 1 2 1976

SEE INSTRUCTIONS IN HOW TO COMPLETE NATIONAL REGISTER FORMS

TYPE ALL ENTRIES ENCLOSE WITH PHOTOGRAPH

1 NAME

HISTORIC Pumping Station No. 2, San Francisco Fire Department Auxiliary Water Supply System

AND/OR COMMON

2 LOCATION

CITY, TOWN

\_\_\_VICINITY OF

COUNTY

STATE

San Francisco

San Francisco

California

3 PHOTO REFERENCE

PHOTO CREDIT National Park Service photo by Gordon Chappell

DATE OF PHOTO April 4, 1975

NEGATIVE FILED AT National Park Service, Western Region Office, 450 Golden Gate Avenue,
San Francisco. California 94102

4 IDENTIFICATION

DESCRIBE VIEW, DIRECTION, ETC. IF DISTRICT, GIVE BUILDING NAME & STREET

East (left) and north sides of salt water Pumping Station No. 2,
view towards southwest, from pier at Aquatic Park

PHOTO NO 1 0/6



Form No. 10-301a (Pev. 10-7.)

UNITED STATES DEPARTMENT OF THE INTERIOR
NATIONAL PARK SERVICE

### NATIONAL REGISTER OF HISTORIC PLACES PROPERTY PHOTOGRAPH FORM

RECEIVEDAUG 2 5 1975

DATE ENTERED MAY 1 2 1976

SEE INSTRUCTIONS IN HOW TO COMPLETE NATIONAL REGISTER FORMS

TYPE ALL ENTRIES ENCLOSE WITH PHOTOGRAPH

1 NAME

HISTORIC Pumping Station No. 2, San Francisco Fire Department Auxiliary Water Supply System

AND/OR COMMON

2 LOCATION

San Francisco

VICINITY OF

COUNTY San Francisco STATE California

3 PHOTO REFERENCE

PHOTO CREDIT National Park Service photo by Gordon Chappell

DATE OF PHOTO April 4, 1975

NEGATIVE FILED AT National Park Service, Western Region Office, 450 Golden Gate Avenue, San Francisco, California 94102

4 IDENTIFICATION

DESCRIBE VIEW, DIRECTION, ETC. IF DISTRICT, GIVE BUILDING NAME & STREET

PHOTO NO 20/6

South (left) and east sides of salt water Pumping Station No. 2, view towards northwest, near foot of Van Ness Avenue on San Francisco Bay



Form No. 10-301a (Pev. 10-7.4)

UNITED STATES DEPARTMENT OF THE INTERIOR NATIONAL PARK SERVICE

#### NATIONAL REGISTER OF HISTORIC PLACES PROPERTY PHOTOGRAPH FORM

FOR NPS USE ONLY

RECEIVED AUG 2 5 1975

DATE ENTERED MAY 1 9 1976

SEE INSTRUCTIONS IN HOW TO COMPLETE NATIONAL REGISTER FORMS

TYPE ALL ENTRIES \_\_ENCLOSE WITH PHOTOGRAPH \_\_\_\_\_

**NAME** 

HISTORIC Pumping Station No. 2, San Francisco Fire Department Auxiliary Water Supply System

AND/OR COMMON

LOCATION

San Francisco

\_\_VICINITY OF

COUNTY

STATE

San Francisco

California

3 PHOTO REFERENCE


PHOTO CREDIT National Park Service photo by Gordon Chappell

DATE OF PHOTO April 4, 1975

NEGATIVE FILED AT National Park Service, Western Region Office, 450 Golden Gate Avenue, San Francisco, California 94102

4 IDENTIFICATION

North side of salt water Pumping Station No. 2, looking south, showing main entrance door and smokestack, from Aquatic Park pier at foot of Van Ness Avenue (to the left of the building) on San Francisco Bay. Fort Mason on the hill to the right and behind the pumping plant.



Form No. 10-301a

UNITED STATES DEPARTMENT OF THE INTERIOR
NATIONAL PARK SERVICE

## NATIONAL REGISTER OF HISTORIC PLACES PROPERTY PHOTOGRAPH FORM

FOR NPS USE ONLY
RECEIVED AUG 2 5 1975

DATE ENTERED MAY 1 2 1976

SEE INSTRUCTIONS IN HOW TO COMPLETE NATIONAL REGISTER FORMS

TYPE ALL ENTRIES ENCLOSE WITH PHOTOGRAPH

1 NAME

HISTORIC

Pumping Station No. 2, San Francisco Fire Department Auxiliary Water Supply System

AND/OR COMMON

2 LOCATION

CITY, TOWN

\_\_VICINITY OF

COUNTY

STATE

San Francisco

San Francisco

California

3 PHOTO REFERENCE

PHOTO CREDIT National Park Service photo by Gordon Chappell

DATE OF PHOTO

April 4, 1975

NEGATIVE FILED AT


National Park Service, Western Region Office, 450 Golden Gate Avenue, San Francisco, California 94102

4 IDENTIFICATION

DESCRIBE VIEW, DIRECTION, ETC. IF DISTRICT, GIVE BUILDING NAME & STREET

Iron brackets and copper soffit detail on east side of station.

PHOTO NO 4 \$6



Form No. 10-301a (Rev. 10-7)

UNITED STATES DEPARTMENT OF THE INTERIOR
NATIONAL PARK SERVICE

### NATIONAL REGISTER OF HISTORIC PLACES PROPERTY PHOTOGRAPH FORM

FOR NPS USE ONLY
RECEIVED AUG 2 5 1975

DATE ENTERED

MAY 1 2 1976

### SEE INSTRUCTIONS IN HOW TO COMPLETE NATIONAL REGISTER FORMS TYPE ALL ENTRIES ENCLOSE WITH PHOTOGRAPH \_\_\_\_\_

#### 1 NAME

HISTORIC

Pumping Station No. 2, San Francisco Fire Department Auxiliary Water Supply System

AND/OR COMMON

#### 2 LOCATION

CITY, TOWN

\_VICINITY OF

COUNTY

STATE

San Francisco

California

#### 3 PHOTO REFERENCE

San Francisco

PHOTO CREDIT National Park Service photo by Gordon Chappell

DATE OF PHOTO April 4, 1975


NEGATIVE FILED AT National Park Service, Western Region Office, 450 Golden Gate Avenue, San Francisco, California 94102

#### 4 IDENTIFICATION

Stirling Boiler No. 2 and its fireboxes; note pressure showing on steam gauge--boiler is operational and under pressure at time of this photograph

PHOTO NO





Form No. 10-301a (Pev. 10-7.)

UNITED STATES DEPARTMENT OF THE INTERIOR
NATIONAL PARK SERVICE

# NATIONAL REGISTER OF HISTORIC PLACES PROPERTY PHOTOGRAPH FORM

RECEIVED AUG 2 5 1975

SEE INSTRUCTIONS IN HOW TO COMPLETE NATIONAL REGISTER FORMS

TYPE ALL ENTRIES ENCLOSE WITH PHOTOGRAPH

1 NAME

HISTORIC

Pumping Station No. 2, San Francisco Fire Department Auxiliary Water Supply System

AND/OR COMMON

2 LOCATION

CITY, TOWN

\_\_VICINITY OF

COUNTY

STATE

San Francisco

San Francisco

California

3 PHOTO REFERENCE

PHOTO CREDIT National Park Service photo by Gordon Chappell

DATE OF PHOTO April 11, 1975

NEGATIVE FILED AT National Park Service, Western Region Office, 450 Golden Gate Avenue, San Francisco. California 94102

4) IDENTIFICATION

DESCRIBE VIEW, DIRECTION, ETC. IF DISTRICT, GIVE BUILDING NAME & STREET

1912-vintage electrical switchboard, with mostly General Electric meters, switches and other equipment mounted in a panel of imported Italian marble, along east wall of building

РНОТО НО

646