


FORM 10-301 A (6/72)


## UNITED STATES DEPARTMENT OF THE INTERIOR NATIONAL PARK SERVICE NATIONAL REGISTER OF HISTORIC PLACES PROPERTY PHOTOGRAPH FORM

(Type all entries - attach to or enclose with photograph)



DESCRIBE VIEW, DIRECTION, ETC.

VIEW WEST, taken from an airplane. Photograph number P-5072 Morris Swett Collection, Fort Sill Museum.



FORM 10-301 A (6/72)

## UNITED STATES DEPARTMENT OF THE INTERIOR NATIONAL PARK SERVICE NATIONAL REGISTER OF HISTORIC PLACES PROPERTY PHOTOGRAPH FORM

(Type all entries - attach to or enclose with photograph)

1. NAME		
COMMON	AND/OR HISTORIC	NUMERIC CODE (Assigned by NPS)
Blockhouse on Signal Mountain		NOV D 2 1979
2. LOCATION		
STATE	COUNTY	TOWN
Oklahoma	Comanche	Fort Sill
STREET AND NUMBER		
West Range	· · · · · · · · · · · · · · · · · · ·	
3. PHOTO REFERENCE		
PHOTO CREDIT	DATE	NEGATIVE FILED AT
Fort Sill Museum Photo P5072	Aug 73	Fort Sill Museum
		CIAI 150
4. IDENTIFICATION	·	
DESCRIBE VIEW, DIRECTION, ETC.		RECEIVED
View west.		AUG 2 6 1974
		REGISTER 20
		6

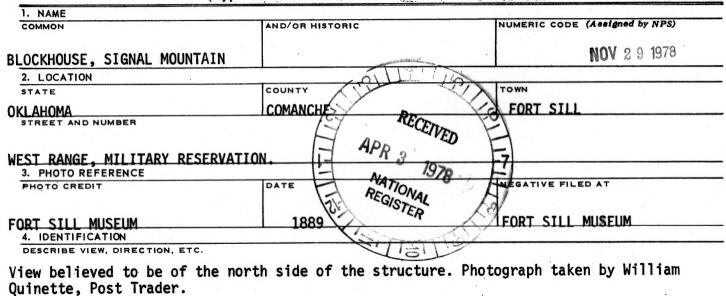
.



FORM 10-301 A (6/72)

## UNITED STATES DEPARTMENT OF THE INTERIOR NATIONAL PARK SERVICE NATIONAL REGISTER OF HISTORIC PLACES PROPERTY PHOTOGRAPH FORM

(Type all entries - attach to or enclose with photograph)



Photograph number P-3101 Fort Sill Museum Collection.