
## National Register of Historic Places Registration Form



**NATIONAL REGISTER** 

This form is for use in nominating or requesting determinations of eligibility for individual properties or districts. See instructions in *Guidelines* for Completing National Register Forms (National Register Bulletin 18). Complete each item by marking "x" in the appropriate box or by entering the requested information. If an item does not apply to the property being documented, enter "N/A" for "not applicable." For functions, styles, materials, and areas of significance, enter only the categories and subcategories listed in the instructions. For additional space use continuation sheets (Form 10-900a). Type all entries.

Name of Property orlc name United			
ork name United			
	States Housing Co	orporation Historic Distr	ict
r names/site number	Project #157 (v	ase for publication)	
ocation			
ot & number Roughly	y bounded by Colma	an,Fuller,West Pleasant	not for publication
town New London	Streets a	and Jefferson Avenue 🔲	vicinity
Connecticut	code CT coun	ty New London code 011	zip code 063
Classification			
nership of Property	Category of Prope	erty Number of Resource	s within Property
private	<pre>building(s)</pre>		ioncontributing
public-local	X district	115	9 buildings
public-State	site		sites
public-Federal	structure	2	structures
	object object	1	objects
	-	118	9 Total
ne of related multiple pro	perty listing:	Number of contributi	ing resources previous
N/A	· · ·	listed in the National	• • •
State/Federal Agency			
n my opinion, the propert	ty ∟∆i meets ∟_i does not meet	ithe National Register criteria. 🔲 See cont	orth in 36 CFR Part 60 Inuation sheet.
also	on the	unast	Inuation sheet. 3/13/90
also	on the		inuation sheet.
Signature of certifying official	John W. Shannahan, S	tate Historic Preservation	Inuation sheet. 3/13/90
Signature of certifying official	John W. Shannahan, S	tate Historic Preservation Officer	Inuation sheet. _3/13/90
signature of certifying official state or Federal agency and in my opinion, the property	John W. Shannahan, S bureau ty meets does not meet	tate Historic Preservation Officer	3/13/90   Date
itate or Federal agency and my opinion, the properting agency of commenting or a signature of commenting or a signature of commenting or a signature.	JJohn W. Shannahan, S bureau  ty meets does not meet other official	tate Historic Preservation Officer	inuation sheet3/13/90 Date  Inuation sheet.
Signature of certifying official state or Federal agency and in my opinion, the propertion of commenting or state or Federal agency and	John W. Shannahan, S bureau  ty meets does not meet other official bureau	tate Historic Preservation Officer  t the National Register criteria. See conti	Inuation sheet.  3/13/90  Date  Inuation sheet.  Date
Signature of certifying official state or Federal agency and in my opinion, the propertion of commenting or state or Federal agency and National Park Service	John W. Shannahan, S bureau  ty meets does not meet other official bureau  Certification	tate Historic Preservation Officer  t the National Register criteria. See conti	Inuation sheet.  3/13/90  Date  Inuation sheet.  Date
Signature of certifying official state or Federal agency and in my opinion, the propertion of signature of commenting or state or Federal agency and National Park Service preby, certify that this propertion of the properties of the signature of	John W. Shannahan, S bureau  ty meets does not meet other official bureau  Certification operty is:	tate Historic Preservation Officer  t the National Register criteria. See conti	Inuation sheet.  3/13/90  Date  Inuation sheet.  Date
Signature of certifying official state or Federal agency and in my opinion, the propertion of signature of commenting or state or Federal agency and state or Federal agency agen	John W. Shannahan, S bureau  ty meets does not meet other official bureau  Certification operty is:	tate Historic Preservation Officer  t the National Register criteria. See conti	Inuation sheet.  3/13/90  Date  Inuation sheet.  Date
Signature of certifying official state or Federal agency and in my opinion, the propertion of signature of commenting or state or Federal agency and state or Federal agency agen	bureau  ty meets does not meet  other official  bureau  Certification  operty is:  legister.	tate Historic Preservation Officer  t the National Register criteria. See conti	Inuation sheet.  3/13/90  Date  Inuation sheet.  Date
Signature of certifying official state or Federal agency and in my opinion, the propertion of Signature of commenting or State or Federal agency and National Park Service ereby, certify that this properties of the National Research of the National Research of the See continuation sheet.	bureau  ty meets does not meet  other official  bureau  Certification  operty is: legister.	tate Historic Preservation Officer  t the National Register criteria. See conti	Inuation sheet.  3/13/90  Date  Inuation sheet.  Date
Signature of certifying official state or Federal agency and in my opinion, the propertion of the signature of commenting or state or Federal agency and state or Federal agency	bureau  Certification  Deperty is:  degister.  e National  tion sheet.	tate Historic Preservation Officer  t the National Register criteria. See conti	Inuation sheet.  3/13/90  Date  Inuation sheet.  Date
Signature of certifying official state or Federal agency and in my opinion, the propertion of the properties of the prop	bureau  Certification  Deperty is:  degister.  e National  tion sheet.	tate Historic Preservation Officer  t the National Register criteria. See conti	Inuation sheet.  3/13/90  Date  Inuation sheet.  Date
Signature of certifying official state or Federal agency and in my opinion, the propertion of Signature of commenting or State or Federal agency and National Park Service ereby, certify that this properties of the National Research of the National Research of the See continuation sheet.	bureau  Certification  Deperty is:  degister.  e National  tion sheet.	tate Historic Preservation Officer  t the National Register criteria. See conti	Inuation sheet.  3/13/90  Date  Inuation sheet.  Date
Signature of certifying official state or Federal agency and in my opinion, the propertion of Signature of commenting or state or Federal agency and state or Federal agen	bureau  ty meets does not meet other official bureau  Certification operty is: legister. le National tion sheet.	tate Historic Preservation Officer  t the National Register criteria. See conti	Inuation sheet.  3/13/90 Date  Inuation sheet.  Date
ignature of certifying official tate or Federal agency and many opinion, the propertion of tate or Federal agency and tate or Federal agency and tate or Federal agency and National Park Service or by, certify that this properties of the National Register. See continuate determined eligible for the Register. See continuate determined not eligible for National Register.	bureau  ty meets does not meet other official bureau  Certification operty is: legister.  e National tion sheet. or the	tate Historic Preservation Officer  t the National Register criteria. See conti	Inuation sheet.  3/13/90 Date  Inuation sheet.  Date
ignature of certifying official tate or Federal agency and many opinion, the propertion of tate or Federal agency and tate or Federal agency and tate or Federal agency and National Park Service or by, certify that this properties of the National Register. See continuate determined eligible for the Register. See continuate determined not eligible for National Register.	bureau  ty meets does not meet other official bureau  Certification operty is: legister.  e National tion sheet. or the	tate Historic Preservation Officer  t the National Register criteria. See conti	Inuation sheet.  3/13/90 Date  Inuation sheet.  Date
Signature of certifying official state or Federal agency and in my opinion, the propertion of the properties of the prop	bureau  ty meets does not meet other official bureau  Certification operty is: legister.  e National tion sheet. or the	tate Historic Preservation Officer  t the National Register criteria. See conti	Inuation sheet.  3/13/90 Date  Inuation sheet.  Date

6. Function or Use	
Historic Functions (enter categories from instructions)	Current Functions (enter categories from instructions)
Domestic/single dwelling	Domestic/single dwelling
pomestic/multiple dwelling	Domestic/multiple dwelling
pomestic/secondary structure	Domestic/secondary structure
7. Descriptiot(茅澤谷	
Architectural Classification (enter categories from instructions)	Materials (enter categories from instructions)
	foundation
Tata Wigtorian: Oucon Anno	walls Granite Weatherboard
Late Victorian: Queen Anne Late 19th and 20th Century Revivals:	Shingle
Colonial Revival	roof Slate
	other Porches: Wood

Describe present and historic physical appearance.

The United States Housing Corporation Historic District is located approximately one mile due west of the Thames River parallel with the downtown section of New London on roughly twenty acres along the western edge of the city. There are 90 principal buildings in the district, including 84 contributing buildings, and 34 outbuildings, of which 31 contribute to the themes of the district. The Colonial Revival style is predominant in the district, with the majority of the houses sharing similar design features.

Jefferson Avenue creates the eastern boundary. The land rises sharply to the west, increasing the elevation as much as 25 feet within a 250 foot distance. The first stories of houses on Colver Street, paralleling Jefferson Avenue, are often above the roofs of the Jefferson Avenue buildings. The western edge of the district is bordered by Bates Woods, a city-owned arboretum. The property lines of the houses along Fuller and West Pleasant Streets define the northern and southern boundaries, respectively. Lincoln Avenue bisects the district in an east-west orientation and Colver Street runs perpendicular to Lincoln Avenue in north-south orientation (See Figure #1).

Landscape features and street patterns provide definition to the district. Rounded fieldstone retaining walls run along the entire eastern edge of the district on Jefferson Avenue, curving in where Lincoln Avenue crosses Jefferson Avenue (Photograph #1). From the point it crosses Jefferson, Lincoln Avenue is divided by an island and paved in brick (Photograph #2). It sweeps around a small central park, interrupting Colver Street before continuing west to intersect with Colman Street (Photograph #3). Both Fuller and West Pleasant Streets are entered from Colman Street and curve into Colver Street instead of connecting through to Jefferson Avenue. Private drives run behind the houses on the east side of Colver Street, providing common access to the garages for both the Colver Street and Jefferson Avenue houses. Houses are sited diagonally around the park and also at the intersection of Coleman Street and Lincoln Avenue (Photograph #4). A walkway, consisting primarily of series of concrete and fieldstone steps, runs up the hillside from Jefferson Avenue to Colver Street, providing a pedestrian connection between West Pleasant Street and Jefferson Avenue (Photograph #5). Mature oak trees line both sides of West Pleasant Street (Photograph #6).

The overall architectural style of the buildings in the district is Colonial Revival. Most of the homes were built between 1919 and 1920 using standard patterns. Three houses predate this construction: an 1889 Queen Anne at 1 Fuller Street, a modest Folk dwelling moved to 13 Fuller Street in 1924, and a vernacular farm dwelling at 232 Jeffeson Avenue (Photographs #7, 8 & 9). The homes on Fuller Street, Marshall Place, and Colman Street which were built within a decade after the main development, were designed using the Colonial Revival motif established by the United States

X See continuation sheet

8. Statement of Significance	, , , , , , , , , , , , , , , , , , , ,	
Certifying official has considered the significance of this property in an antionally and an antionally an antionally and an antionally an antionally an antionally and an antionally an antionally and an antionally an antionally and an antionally an antionally an antionally and an antionally and an antionally an antionally and an antionally an antionally an antional anti		
Applicable National Register Criteria XA BXC D		
Criteria Considerations (Exceptions)	□E □F □G	
Areas of Significance (enter categories from instructions)	Period of Significance	Significant Dates
Community Planning and Development	1918-1921	1919-1920
Architecture	1889-1939	
Landscape Architecture	1918-1930	
Social History		
	Cultural Affiliation	
Significant Person	Architect/Builder	
N/A	Hoppin, Francis V.	
·	Koen, Terence A.	

State significance of property, and justify criteria, criteria considerations, and areas and periods of significance noted above. The United States Housing Corporation Historic District is historically significant as a well-preserved example of the first federally sponsored housing program in the United States. It was built by the United States Housing Corporation, an agency created in 1918 expressly to build and manage housing developments for workers in strategic manufacturing centers throughout the country. Frederick Law Olmsted, Jr., was the manager of the Town Planning Division of the United States Housing Corporation and had responsibility for this project. The district is architecturally significant as a colonial Revival residential development project designed by Francis V. Hoppin and Terence A. Koen, architects trained in the office of McKim, Mead & White. It embodies features promoted in early 20th-century planned residential community theories, incorporating uniform building design, siting, and landscaping into the overall plan. Additional architectural significance is gained from the involvement of three local builders, Italian immigrant bothers-in-law, who purchased surplus building lots form the Housing Corporation and built thirteen houses within the district between 1924 and 1930.

#### Historical Significance

The United States Housing Corporation was created on July 9, 1918, as part of the Department of Labor's Bureau of Industrial Housing and Transportation. The Housing Corporation provided a vehicle for planning and funding family-oriented housing in industrial communities throughout the country. World War I compounded what was already considered a severe housing shortage in urban areas. Expanding manufactories meant large workforces that required adequate housing. Lack of such housing was often cited by companies as constributing to high labor turnover and the consequent inability of firms to meet production quotas. Frederick Law Olmsted, Jr., manager of the Town Planning Division of the Housing Corporation, claimed, "The strength of American industrial life...these men(workers) demand...decent and comfortable living conditions, schooling and play opportunities for their children, and all essentials of civilized life..."(1)

Although the impetus for the Housing Corporation was wartime housing and construction, the goal of the Housing Corporation was to improve the overall housing conditions throughout the country through the construction of planned permanent housing projects.(2) After the cessation of hositlities following the signing of the Armistice on November 11, 1918 the United States Housing Corporation stopped work on

9. Major Bibliographical References
American Review of Reviews, Vol. 60, pp. 212-213, August 1919, "National Housing Problems."
Devoe, Patricia Cyr, and Smith, Diane K. New London Completion Survey, 1984-1985, New London Landmarks, Union Railroad Station Trust, Inc. Survey on file at Connecticut Historical Commission, 59 South Prospect Street, Hartford, Connecticut.
Report of the United States Housing Corporation, Vol. II Washington, D.C.: Government Printing Office, 1919.
Roth, Leland M. McKim, Mead & White, Architects. New York, 1983
The Survey, Vol. 42, pp. 407-408, June7, 1919, "Housing and Home Loans."
See continuation sheet
Previous documentation on file (NPS):  preliminary determination of individual listing (36 CFR 67) has been requested previously listed in the National Register previously determined eligible by the National Register designated a National Historic Landmark precorded by Historic American Buildings Survey #
Survey # Other  recorded by Historic American Engineering Specify repository:
Record #
10. Geographical Data
Acreage of property 20 approximately
UTM References         A 1/9 Zone       7/4/1 2/8/0       4/5/8/1 9/8/0       B 1/9 Zone       7/4/1 5/0/0       4/5/8/2 1/2/0         Easting       Northing       Zone       Easting       Northing         C 1/9 7/4/1 6/6/0       4/5/8/1 9/2/0       D 1/9 7/4/1 4/0/0       7/4/1 4/0/0       4/5/8/1 7/6/0
See continuation sheet
Verbal Boundary Description
The boundaries of this district are those of the Untied States Housing Corporation Project # 157.
See Figures #1, #2 (maps)
See continuation sheet
Davindami Livatification
Boundary Justification
X See continuation sheet
11. Form Prepared By
name/title Sharon Churchill, Executive Director, Reviewed by John Herzan, National Registe
organization New London Landmarks, Inc. date June 1989 Coordinator
street & number P. O. Box 1134 telephone (203) 442-0003

## National Register of Historic Places Continuation Sheet

United States Housing Corporation Historic District, New London County
Section number 2 Page 1 New London, Connecticut

Colman Street: 203, 215-217, 222, 225, 226, 229-231, 230-232, 234-236, 235 (with 198 Lincoln Avenue), 238-240, 244-246, 245 (with 197 Lincoln Avenue), 251, 248-250, 258, 264-266

Colver Street: 1-3, 7-9, 11-13, 12 (with 7 West Pleasant Street), 14-16, 15-17, 19-21, 20-22, 23 (with 158 Lincoln Avenue), 24, (with 166 Lincoln Street), 51 (with 157 Lincoln Avenue), 52 (with 165 Lincoln Avenue), 55-57

Fuller Street: 1, 9, 10, 13, 19, 21-23, 22, 24, 25-27, 26, 35, 37, 49-51

Jefferson Avenue: 192, 194-196, 198, 204, 206-208, 210-212, 216, 220-222, 224-226, 228, 232, 250-252, 254-256, 260

Lincoln Avenue: 151, 152, 153-155, 154, 157 (with 51 Colver Street), 158 (with 24 Colver Street), 165 (with 52 Colver Street), 166, 167-169, 168-170, 171, 172, 175-177, 176-178, 179-181, 185-187, 186-188, 189-191, 190-192, 197 (with 245 Colman Street), 198 (with 235 Colman Street)

Marshall Place: 1-3, 2-4, 7, 14, 21-23, 24

West Pleasant Street: 2-4, 7 (with 12 Colver Street), 8-10, 13-15, 14-16, 18-20, 24-26, 28-30, 32-34, 33-35, 36-38, 40-42

## National Register of Historic Places Continuation Sheet

United States Housi	ng Corporation H	Historic District	, New	London	County
Section number	Page <u>1</u>	•	New	London,	Connecticut

houses include Dutch Colonial Revival duplexes, Bungalows, and American Foursquare houses (photographs #10 & 11).

Eight basic architectural plans were used by the United States Housing Corporation for its development of 64 houses. An additional 25 buildings were contemplated for the project but never constructed due to the cessation of hostilities in November 1918. All of the houses use similar design features, including clapboard siding, slate roofs, semi-circular attic vents and lattice-work porches.

The three single-family house patters, classified within this nomination as Building Types A, B and C, are modest, small-scale homes only one or two bays wide. Thirteen of the United States Housing Corporation houses are single-Family dwellings. Building Type A is the smallest dwelling in the district, one bay wide by two bays deep, gable-end-to-street with a shed-roofed porch over the entrance in the end bay. 228 Jefferson Avenue is a variation of this type, two bays wide with a side porch for secondary access (Photograph 13). Building Type C has a sweeping roofline over the front porch and gabled dormers reminiscent of the Bungalow style. This building has a front facade two bays wide, ridge paralled to the street (Photograph #14).

The duplex styles are distinguished from each other by massing, porch placement, and roof treatments (Photographs #15, 16). Building Type D has a cross-gabled 4-bay facade with a 2 bay center block and recessed wings with side porches with shed roofs (Photograph #17). Building Type E has a 4-bay facade, with ridge running parallel to street with 2-bay center block with recessed wings with shed-roofed side porches on each side of the projecting central bay (Photograph #18). Building Type F has 4-bay facade, ridge running parallel to the street with a center cross-gable, jerkinhead gables, and shed-roofed porches on the end bays (Photograph #19). Building Type G, always located on a street corner, consists of two distinct sections which front the intersecting streets. Cross gables define the two sections of this building. The first section has a 2-bay facade with its ridge parallel to the street and a one-bay shed-roofed porch over the entrance located in bay at the end of the facade. The second section has a 2-bay facade with ridge parallel to the cross street and a full one-story shed-roofed porch across the facade (Photograph #20). Building Type H, the simplest of the duplex types, has a 4-bay facade, ridge parallel to the street, with gable-end porches over the entrances located in the end-bays (Photograph #15).

Within the Housing Corporation development there is one house which is distringuished from the others. 203 Colman Street (1919) may have been the frist house built in the development. Unlike the other houses with clapboard siding and slate roofs, this house is composed of a stucco first story with clapboard on th upper half-story and full shed dormers. The house is larger than any of the other single-family houses in the development, three bays wide by three bays deep. A one story shed-roofed latticework porch extends across the front facade (Photograph #21).

## National Register of Historic Places Continuation Sheet

United State	s Housing	Corporation	Historic	District,			
Section numb	er <u>7</u>	Page2			New	London,	. Connecticut

Most of the houses built in the district which post-date the United States Housing Corporation development take their basic stylistic impetus from the Housing Corporation buildings. 264-266 Colman Street was built in 1927 but is nearly identical to Building Type F. 225 Colman Street, built in 1924, is a single-family Colonial Revival Dwelling with a slate roof which complements the slate roofs of the Housing Corporation buildings (Photograph #10). A 1926 duplex with Bungalow style influence at 21-23 Marhsall Place retains the scale of the Housing Corporation development. The design of the three Dutch Colonial Revival style duplexes on Fuller Street was dictated partially by the contract requirements of the Housing Corporation when the land was sold to the builder (Photograph #11). Thirteen of the 15 contributing houses which post-date the United States Housing Corporation project were built by three Italian immigrant brothers-in-law between 1924 and 1930. These houses have granite block foundations with distinguishing "macaroni" bead mortar(1). The remaining contributing buildings are modest Folk houses with a Colonial Revival motif.

The overall appearance of the district remains intact despite the application of later sidings on a number of buildings. The landscape design of the district is fundamentally unchanged from the original plan except for the loss of a few mature oak trees in a 1985 hurricane. It is this distinguishing feature, in conjunction with the common building elements, such as slate roofs and lattice-work porches, through which the district retains its integrity.

#### Endnotes

1. This beaded mortar joint was characteristic of local Italian masonry, popularly referred to as "macaroni" joint.

## National Register of Historic Places Continuation Sheet

United States Housing Corporation Historic District, New London County Section number 7 Page 3 New London, Connecticut

#### **INVENTORY**

Address Contributing (C) Style, Use, Date, Builder/Architect (if known) Non-Contributing (NC)

1401.	r-concr ibuc	ing (Ne)
Colman Stre	et	
203	С	Colonial Revival dwelling, variant of Building Type B, 1919, Hopping & Koen, arhitects (Photograph #21)
215-217	С	Colonial Revival duplex, Building Type D, 1919-20 Hopping & Koen, architects Cross-gable 4-bay facade with 2-bay center block, recessed wings with side porches with shed roofs,
222-224	С	Colonial Revival dwelling, 1924: John B. Leary, builder: garage (C)
225	С	Colonaial Revival dwelling, 1924: John Mondelci, builder: garage (C) (Photograph #10)
226	NC	Ranch-style dwelling, 1941 (Photograph #16)
229-231	C	Colonial Revival duples, Building Type H, 1919-20 Hoppin & Koen, architects 4-bay facade, ridge parallel to street with gable-
		roofed porches on end bays
230-232	С	Colonial Revival duplex, Building Type F, 1919-20, Hoppin & Koen, archhitects; garage (C) (Photograph #16) 4-bay facade, ridge parallel to street with center cross-gable, jerkinhead gables, shed-roofed porches on end bays
234-236	С	Colonial Revival duplex, Building Type E, 1919-20 Hoppin & Koen, architects 4-bay facade, ridge parallel to street with 2-bay center block, recessed wings with shed-roofed side porches (Photograph #16)
238-240	С	Colonial Revival duplex, Building Type F, 1919-20, Hopping & Koen, architects; garage (C)
244-246	С	Colonial Revival duplex, Building Type D, 1919-20, Hoppin & Koen, architects; garage (C)
248-250	С	Colonial Revival duplex, Building Type D, 1919-20, Hoppin & Koen, architects
251	С	Colonial Revival dwelling, Building type A, 1919-20, Hopping & Koen, architects 1 bay gable-end to street with shed-roofed porch
258	NC	Ranch-style dwelling, 1952
264-266	C	Colonial Revival duplex, Building Type F, 1919-20; garage (C) John Mondelci, builder, 1927
Colver Stre	<u>eet</u>	
1-3	С	Colonial Revival duplex, Building Type D, 1919-20, Hoppin & Koen, architects; garage (C)

### National Register of Historic Piaces Continuation Sheet

United States Housing Corporation Historic District, New London County Section number  $\frac{7}{2}$  Page  $\frac{4}{2}$  New London, Connecticut

#### <u>Colver Street (Cont.)</u>

7-9 C & Koen, architects	Colonial Revival duplex, Building Type D, 1919-20, Hoppin
12 C	Colonial Revival duplex, Building Type G, 1919-20,
(with 7 West	Hoppin & Koen, architects
Pleasant Street)	Cross gables define two sections of building. 12 Colver
	Street has 2-bay facade with ridge parallel to street
	and one-bay at end of facade. 7 West Plesant Street has
•	2-bay facade with ridge parallel to street and full
11.12	one-story shed-roofed porch across facade
11-13 C	Colonial Revival duplex, Building Type F, 1919-20, Hoppin & Koen, architects; garage (C) (Photograph #19)
14-16 C	Colonial Revival duplex, Building Type H, 1919-20,
14-10	Hoppin & Koen, architects; garage (C) (Photograph #15)
15-17 C	Colonial Revival duplex, Building Type F, 1919-20,
20 2.	Hopping & Koen, architects (Photograph #19)
19-21 C	Colonial Revival duplex, Building Type F, 1919-20,
	Hoppin & Koen, architects; garage (C)
20 <b>-</b> 22 C	Colonial Revival duplex, Building Type H, 1919-20,
	Hoppin & Koen, architects
23 C	Colonial Revival duplex, Building type G, 1919-20,
(with 158 Lincoln	Hoppin & Koen, architects; garage (NC)
Avenue) 24 C	Colonial Revival duplex, Building Type G, 1919-20,
24 C (with 166 Lincoln	Hoppin & Koen, architects
Avenue)	noppin a Roch, aloniceets
51 C	Colonial Revival duplex, Building Type G, 1919-20,
(with 157 Lincoln	Hoppin & Koen, architects; garage (C) (Photograph #20)
Àvenue)	
52 C	Colonial Revival duplex, Building Type G, 1919-20,
(with 165 Lincoln	Hoppin & Koen, architects
Avenue)	Galandal Bardon Lawley Budlating many B. 4040 00
55-57 C	Colonial Revival duplex, Building Type F, 1919-20, Hopping & Koen, architects
	hopping a koen, architects
Fuller Street	
1 C	Queen anne dwelling, c.1889; enclosed site porch added;
	garage (NC) (Photograph #7
9 C	American Foursquare dwelling, 1925, Vito Bellucci,
10	builder; garage (C)
10 C	Colonial Revival dwelling, Building Type C, 1919-20 side
	addition, Hopping & Koen, architects; garage (C) 2-bay facade, ridge parallel to stret with two gable-roofed
	dormers. Gable slope overhangs porch across entire
	facade.
13 C	Folk dwelling, c.1890, moved to site 1924, Vito
_	Bellucci, builder for move; garage (C) (Photograph #8)

## National Register of Historic Places Continuation Sheet

United States Housing Corporation Historic District, New London County
Section number 7 Page 5 New London, Connecticut

Fuller Str	et (cont.)	
UIIUI DUI	100	<b>_</b>
19	C	Bungalow dwelling, 1927; John Mondelci, builder; garage (C)
21-23	С	Dutch Colonial Revival duplex, 1928, John Mondelci, builder; garage (C) (Photograph #11)
22	C	Colonial Revival dwelling, 1939; garage (C)
24	C	Colonial Revival dwelling, 1930; garage (C)
25-27	С	Dutch Colonial Revival duplex, 1930, John Mondelci, builder; garage (C)
26	NC	Colonial Revival dwelling, 1941
35	С	American Foursquare dwelling, 1927; John Mondelci, builder; garage (C)
37	С	Bungalow dwelling, 1925, Paris Carnaroli, builder
36-42?	NC	Brick ranch-style studio apartment building, 1971
49-51	C	Dutch Colonial Revival duplex, 1928, John Mondelci, builder
Jefferson 1	Avenue	
192	С	Colonial Revival dwelling, Building Type A, 1919-20, Hopping & Koen, architects
194-196	C	Colonial Revival duplex, Building Type F, 1919-20, Hoppin & Koen, architects
198	С	Colonial Revival dwelling, Building Type B, 1919-20, 3-bay facade, ridge parallel to street with shed-roofed porch over entrance in end bay
204	С	Colonial Revival dwelling, Building Type B, 1919-20
206-208	C	Colonial Revival Duplex, Building Type H, 1919-20
210-212	Ċ	Colonial Revival duplex, Building Type F, 1919-20; garage, (C)
216	C	Colonial Revival dwelling, Building Type G, 1919-20
220-222	С	Colonial Revival duplex, building Type F, 1919-20; garage, (C) (Photograph #1)
224-226	С	Colonial Revival duplex, Building Type H, 1919-20; (Photograph #1)
228	С	Colonial Revival dwelling, Building Type B, 1919-20 (Photograph #13)
232	С	19th-century vernacular dwelling, c.1851, porches added
250-252	С	siding (Photograph #9) Colonial Revival duplex, Building Type D, 1919-20
260	С	Dutch Colonial Revival dwelling, 1929, Vito Bellucci, builder
Lincoln 2	Avenue	
151	С	Colonial Revival dwelling, Building Type C, 1919-20,
152	С	(Photograph #14) Colonial Revival dwelling, Building Type C, 1919-20,

### National Register of Historic Piaces Continuation Sheet

United States Housing Corporation Historic District, New London County
Section number 7 Page 6 New London, Connecticut

Timesle les		
Lincoln Ave	nue (cont.	1
153-155	С	Colonial Revival duplex, Building Type D, 1919-20 garage
154	С	(C) (Photograph #4) Colonial Revival dwelling, Building Type D, 1919-20;
167 160		garage (C) (Photograph #12)
167-169	С	Colonial Revival duplex, Building Type D, 1919-20; garage (C)
168-170	С	Colonial Revival duplex, Building Type D, 1919-20
171	С	Colonial Revival dwelling, Building Type B, 1919-20, side addition
172	С	Colonial Revival dwelling, Building Type B, 1919020
176-178	С	Colonial Revival duplex, Building Type E, 1919-20 (Photograph #18)
175-177	С	Colonial Revival suplex. Building Type E. 1919-20
179-181	С	Colonial Revival duplex, Building Type D, 1919-20;
		garage (C) (Photograph #17)
185-187	C	Colonial Revival duplex, Building Type E, 1919-20
186-188	C	Colonial Revival duplex, Building Type E, 1919-20
189-190	С	Colonial Revival duplex, Building Type F, 1919-20
190-192	С	Colonial Revival duplex, Building Type F, 1919-20
197	С	Colonial Revival duplex, Building Type E, 1910-20;
(with 245 C	olman	garage (C)
Street)		
198 <sup>°</sup>	С	Colonial Revival duplex, Building Type E, 1919-20
(with 235 C Street)	olman	
unnumbered	С	Fieldstone wall around west side of oval park
unnumbered	С	Flagpole
unnumbered		Brick pavement on Lincoln Avenue and Colver Street
		<del>-</del>
Marshall Pl	ace	
1-3	С	Colonial Revival duplex, Building Type D, 1919-20; garage (C)
2-4	С	Colonial Revival duplex, Building Type D, 1919-20; garage (C)
7	С	Folk Victorian dwelling, 1925, Henry R. Griswold, builder
14	NC	Ranch-style dwelling, 1941; garage (NC)
21-23	C	Bungaloid duplex, 1926; John B. Leary and Vito Bellucci, builders
24	NC	Ranch-style dwelling, 1952
West Pleasa	nt Street	
2-4	С	Colonial Revival duples, Building Type F, 1919-20
8-10	č	Colonial Revival duplex, Building Type D, 1919-20
13-15	č	Colonial Revival duplex, Building Type D, 1919-20
	•	

### National Register of Historic Piaces Continuation Sheet

United States Housing Corporation Historic District, New London County
Section number 7 Page 7 New London, Connecticut

West	Pleas	<u>sant</u>	<u>Street</u>	(cont.)						
14-	-16	С		garage	(C)		Building		•	
18-	-20	С		Colonial	Revival	duplex,	Building	Type	Η,	1919-20
24-	-26	С		Colonial	Revival	duplex,	Building	Type	F,	1919-20
28-	-30	С		Colonial garage	Revival	duplex,	Building	Type	н,	1919-20;
32-	-34	С		Colonial	Revival	duplex,	Building	Type	F,	1919-20
33-	-35	С		Colonial	Revival	duplex,	Building	Type	D,	1919-20
36-	-38	С		Colonial	Revival raph #6)	duplex,	Building	Type	F,	1919-20
40-	-42	С		Coloniaí	Revival	duplex,	Building	Type	D,	1919-20

## National Register of Historic Piaces Continuation Sheet

United States Hous:	.ng Corporatior	n Historic			
Section number8	Page <u>1</u>		New	London,	Connecticut

developments where houses were not nearing completion or there was no great need for additional dwellings. Olmsted identified the need for providing favorable mortgages for both home builders and individuals. The formation of a national mortgage program may have resulted from his advocacy of this program.

On August 16, 1918, the United States Housing Coproration made an agreement with the City of New London to purchase and develop a tract of land for housing for workers "...engaged in activities connected with the prosecution of the war against the Imperial German government."(3) New London was selected because the region had a quantity of industries involved in wartime production employing at least ten percent of the population, most of whom resided in New London. the city had an acute housing shortage. Between October 1918 and February 1919, the Housing Corporation had purchased four tracts totalling 20 acres on the western edge of New London. The development of the district, designated as Project #157 by the United States Housing Corporation, called for the construction of 64 houses on 163 building lots; each building was either to be a single-family or a seim-detached, or duplex, dwelling (Figure #2). Approval for the permits was granted by the city just five days before the Armnistice.

Despite the Armistice, plans and work on Project #157 continued. By the time the Treaty of Versailles was signed in June 1919, the first houses were built. Construction of 25 additional buildings contemplated by the Housing Corporation never proceeded. The end of the war undermined the urgency of the project, though not its usefulness. The houses were quickly tenanted by predominately middle- and working-class families. The houses were originally targeted for employees of the Groton Iron Works and New London Ship and Engine Company, now Electric Boat Division of General Dynamics. Other residents of the district were employed by the railroads, Brainerd and Armstong Silk Mills, and Sheffield Dentrifice. By 1921, most of the buildings had been sold. The majority of the mortgages involved were held by the United States. In a period of five days in the fall of 1921, 73 mortgage transactions were recorded for the district which were held by the federal government through the United States Department of Labor. The morgages typiclly were in amounts ranging from \$2500 to \$6000 at 6% interest. The last of the government lots was sold in 1926.

In 1923, John Mondelci bought 13 building lots, including one house, from the Housing Corporation, with a mortgage held by the United States to cover the transaction. With his brother Giuseppe, Mondelci built seven single-family and duplex dwellings on the lots (Photographs #10, 11). He sold one lot to his brother-in-law, Paris Carnaroli, a carpenter, who built a bungalow at 37 Fuller Street. His other brother-in-law, Vito Bellucci, purchased the adjacent Fuller property in 1924, moved a small house or outbuilding onto the property, and remodeled it as 13 Fuller Street; he also built 90 Fuller Street and 260 Jefferson Avenue (Photograph #8). Bellucci, together with another carpenter, John B. Leary, built 222 Colman Street in 1924 and the Bungalow duplex at 21-23 Marshall Place in 1920.

## National Register of Historic Places Continuation Sheet

United States Housing Corporation Historic District, New London County
Section number 8 Page 2 New London, Connecticut

#### Architectural Significance

The United States Housing Corporation Historic District contains a cohesive grouping of modest Colonial Revival dwellings in a planned setting which is visually and stylistically unique in New London. The houses in the district were based upon eight basic plans which were modified in siting and landscaping to provide a harmonious development while avoiding a monotonous, institutional appearance. The contributing infill buildings are well-preserved and take stylistic cues from the Housing Corporation designs to create a cohesive streetscape of early 20th-century dwellings.

A slump in the building industry during the war made architectural and planning talents available to the Housing Corporation. The architectural, enginnering, and planning team members who designed the new London project were selected by the appropriate divisions of the Housing Corporation for their professional qualifications for this particular development. The architectural firm of Hoppin & Koen worked with Charles N. Lowrie, town planner, and Tribus & Massa, engineers.

Francis V. Hoppin and Terence A. Koen worked as draftsmen and designers with the renowned architectural firm of McKim, Mead, & White for a number of years before establishing their own firm in New York City (1894-1923). In partnership, Hoppin & Koen are noted for their design of the New York City Police Headquarters (1909) and a number of stations for that department, as well as fire stations, and the Albany (New York) County Courthouse, Their experience in a firm noted for promoting the Colonial Revival style in American building design may have influenced their choice of this style for the New London project. (5) The extensive use of the Colonial Revival style in Housing Corporation projects established the style as a prototype for later public housing developments, such as Radburn, New Jersey (1929), which is strikingly similar to the New London project. (6)

The form used is simple and met the standards established by the Housing Corporation. Building material choices were based upon considerations of cost, design, and ease of procurement under wartime conditions. The use of slate roofs and brick paving may be related to the scarcity of petroleum-based products. Interior layouts were designed to provide functional living quarters, just as exterior siting was considered to create a pleasing appearance. The tediousness of the modest Colonial Revival theme is broken by varying the massing, rooflines, and setbacks of the houses in the development (Photographs #1, 4). The eight basic house styles are tied together through uniform use of building materials and decorative features, in particular clapboard siding, slate roofs, and open latticework porches (Photograph #19). Additional continuity is gained through the use of landscape design, such as common alleys, walkways, and open spaces, retaining walls, embankments, hedges, and plantings (Photographs #2, 3, 5, 6). The house at 1 Fuller Street(c.1889), with its abundance of Queen Anne detail, serves as a foil for its simpler neighbors and with 232 Jefferson Avenue, is a reminder of the agricultural origins of the project property (Photographs #7, 9).

Landscape design was an important aspect of the New London project. Deed

## National Register of Historic Places Continuation Sheet

United States Housin	g Corporation	Historic	District,	New	London	County
Section number8	Page3_			New	London,	, Connecticut

restrictions placed by th Housing Coproration prohibited the alteration of the embankments or the placement or considerations of the pedestrian character of the project. Alleys served as common driveways. Attractive vistas were created by varied setbacks, siting arrangements, visual termination points, exteansive planting, and an oval parklet and center island on Lincoln Avenue (Figure #2). Lots facing Jefferson Avenue were terraced to provide level surfaces for building and garden areas. Slopes were planted in honeysuckle for ease of maintenance.

Guiseppe and John Mondelci, carpenters and builders, were in partnership together as Mondeici Brothers. Together and also independently, they built a number of houses in New London. John Mondelci later became a contractor for larger public works projects, building a wing on Chapman Technical High School in New London, Westerly High School in Rhode Island, and in partnership with Frank and Fred Benvenuti, buildings on the grounds of Norwich State Hospital. When work was slow, John Mondelci would get financing to build houses on the lots he had purchased from the Housing Corporation in 1923. Between 1927 and 1930, he built one duplex in the district each year. 264-266 Colman street is patterned after the Housing Corporation design for Building Type F, excepting the lack of jerkinhead gables. The three Dutch Colonial Revival duplexes on Fuller Street are distinguished from each other by variations in design details, such as common vestibules with gabled roofs for 25-27 and 49-51 Fuller Street and leaded glass windows in 21-23 Fuller Street (Photograph #11). All of the Mondelci houses and those built by his brother-in-law, Vito Bellucci and Paris Carnaroli, use traditional American building designs, with certain building techniques reflecting their Italian heritage, in particular, use of a beaded "macaroni" mortar joint.

The later houses generally have larger lots and are slightly larger than the Housing Corporation buildings. Careful attention is paid to landscaping and siting, requirements dictated by deed restrictions from the Housing Corporation. Setbacks were determined by the Housing Corporation buildings. Following the pattern used by the Housing Corporation, 21-23 and 25-27 Fuller Street share a common driveway which leads to their respective garages. Shade trees line Fuller Street in similar fashion to the trees lining Colman and West Pleasant Streets (Photographs #6, 16).

#### Endnotes:

1. Frederick Law Olmsted, Jr., "Lessons From Developments of the United States Housing Corporation", Monthly Labor Review, Vol. 8 No. 5 (May 1919): 1257
2. A table of Housing Corporation projects lists 99 projects across the country, including thirteen in Connecticut\* in the following cities: Bridgeport, Groton, New London, Stamford, and Waterbury. (Report of the United States Housing Corporation, Vol.II, Washington, D.C.: Government Printing Office, 1919) pp. 397-398
\*The large number of USHC projects in CT may be indicative of the States'

\*The large number of USAC projects in CT may be indicative of the States importance in munitions production.

3. City Council Minutes, Vol. 4, p.176

### National Register of Historic Places Continuation Sheet

United States	Housing	Corporation	Historic	District,			
Section number	8	Page4			New	London	. Connecticut

Endnotes (cont.)

- 4. Francis L.V. Hoppin (1867-1941) worked for McKim, Mead and White for eight years (1886-1894) as a draftsman who specialized in making presentation perspectives. Little is known about Terence Koen (1858-1923), (who met Hoppin while working as a draftsman and designer at McKim, Mead and White except that he was connected for many years with that firm. A renderer at McKim, Mead & White, Jules Crow, worked with Hoppin & Koen on several Housing Corporation projects, including the New London project. It is not known at this time whether Crow worked in their firm.
- 5. Frederick Law Olmsted, Jr., "Lessons From Developments of the United States Housing Corporation", Monthly Labor Review, Vol.8 No.5 (May 1919): 36-3...36-4 6. Gwendolyn Wright, Building The Dream. A Social History of Housing in America, (Cambridge: MIT Press. 1983) P.207

## National Register of Historic Places Continuation Sheet

United	States	Housing	Corporation	Historic	District,	New	London	County
			Page1		·			, Connecticut

Major Bibliographical References, (cont.)

#### National Cyclopedia of American Biography, Vol.31

New London City Council Minues, 1918-1929

New London City Directories, 1915-1976

New London Land Records, New London City Clerk

New London Tax Abstracts, 1984-1925

"Obituaries." New York Times, 17 May 1923, and 10 September, 1941

Olmsted, Frederick Law. <u>Monthly Labor Review</u>, Vol. 8, No.5, pp. 1253-1264, May 1919, "Lessons from Housing Developments of the United States Housing Corporation."

Withey, Henry F. <u>Biographical Dictionary of American Architects</u> (Deceased) Los Angeles: Hennesey & Ingalls, Inc., 1970

Wright, Gwendolyn. <u>Building the Dream. A Social History of Housing in America</u> Cambridge: MIT Press. 1983

#### Maps:

Daboll and Crandall, Civil Engineers. "Map of Property of the U.S. Housing Corp. " New London, Connecticut, 1918.

Daboll and Crandall, Civil Engineers. "Map of Property of the New London Real Estate Improvement Corporation, 1903."

Sanborn-Perris Map Company. "Sanborn Map of New London, 1921."
\_\_\_\_\_\_. "Sanborn Map of New London, 1954."

#### Interviews:

Mondelci, Pia, June 7, 1989, by Nancy Gruskin.

## National Register of Historic Places Continuation Sheet

United State	s Housing	Corporation	Historic	District,	New	London	County
Section numb	er <u>10</u>	Page1			New	London,	Connecticut

#### Boundary Justification

The United States Housing Corporation Historic District is located within a clearly defined neighborhood of New London outlined by the boundaries of the original land purchased by the United States Housing Corporation in 1918 (Figures #1, #2). Distinctive architectural features, including overall building design, slate roofs, and lattice screened porches, identify the houses associated with the United States Housing Corporation development. Landscape fearures, such as fieldstone retaining walls, embankments, flowering trees and brick-paved streets, add cohesiveness and definition to the district. Later contributing houses within the district maintain setbacks and design characteristics of the Housing Corporation dwellings. The structures outside the southern edge of the district are late-19th and early-20th century buildings. The western edge of the district is bordered by a city-owned wooded area, while the northern and eastern edges are bounded by other 20th-centry construction.

1 58

#### United States Department of the Interior National Park Service

# National Register of Historic Places Continuation Sheet

	tates Housing	Corporation	Historic	District,	New	London,	Connecticut	
Section N	umber	Page _1_	<del></del>	•				
	Photogr	aphs						

The following information is the same for all the photographs listed.

UNITED STATES HOUSING CORPORATION HISTORIC DISTRICT New London, Connecticut

New London Landmarks Photo, 4/88 Negative on file with Connecticut Historical Commission, Hartford

Photograph #1
Jefferson Avenue, looking south

Photograph #2 Lincoln Avenue entrance to district looking west

Photograph #3
Colver Street with Lincoln Oval
looking south

Photograph #4
151, 153-155, 157 Lincoln Avenue, looking north

Photograph #5
198 and 204 Jefferson Avenue with West Pleasant
Street walkway, looking west

Photograph #6 West Pleasant Street, looking east

Photograph #7
1 Fuller Street, looking north

Photograph #8
13 Fuller Street, looking north

Photograph #9
232 Jefferson Avenue, looking northwest

Photograph #10 225 Colman Street, looking north

Photograph #11 21-23 Fuller Street, looking northwest

Photograph #12 154 Lincoln Avenue, looking east

111

### United States Department of the Interior National Park Service

## National Register of Historic Places Continuation Sheet

United States Housing	Corporation	Historic	District,	New London,	Connecticut
Section number	_ Page <u>_2</u>				
Photogra	phs				·

The following information is the same for all the photographs listed.

UNITED STATES HOUSING CORPORATION HISTORIC DISTRICT New London. Connecticut

New London Landmarks Photo, 4/88 Negative on file with Connecticut Historical Commission, Hartford

Photograph #13
228 Jefferson Avenue, looking west

Photograph #14
151 Lincoln Avenue, looking northeast

Photograph #15
14-16 Colver Street, looking southwest

Photograph #16
Colman Street, looking northwest

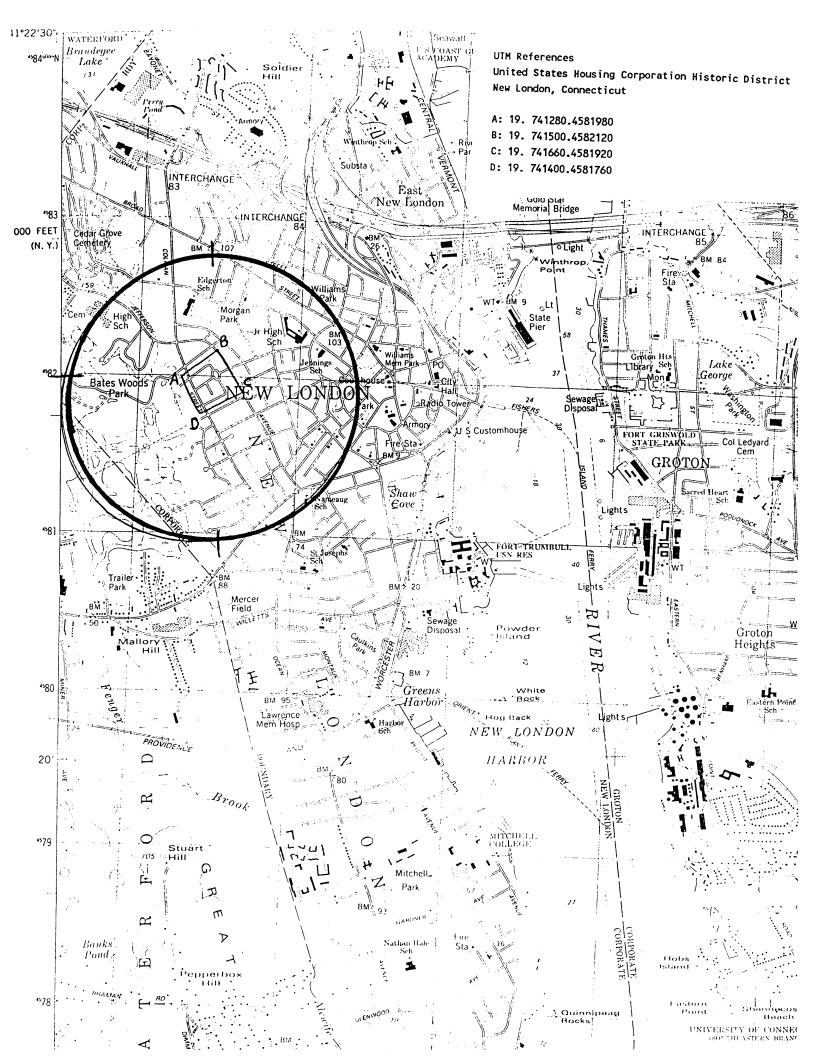
Photograph #17 179-181 Lincoln Avenue, looking northwest

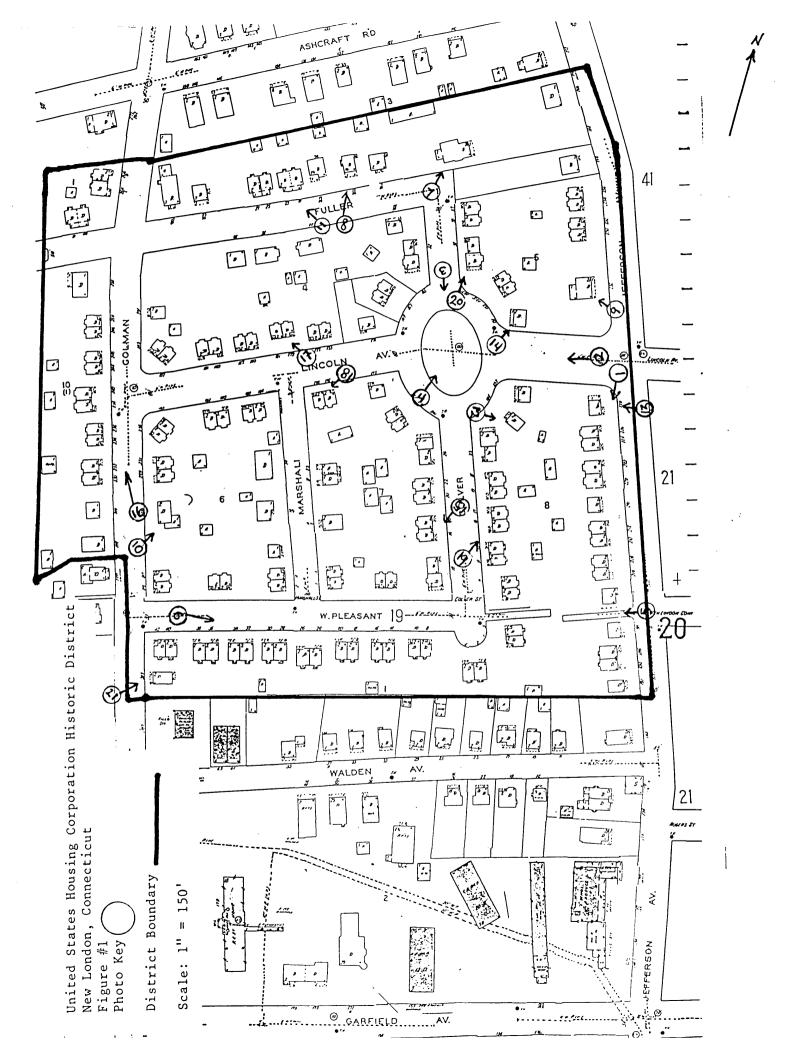
Photograph #18 176-178 Lincoln Avenue, looking southwest

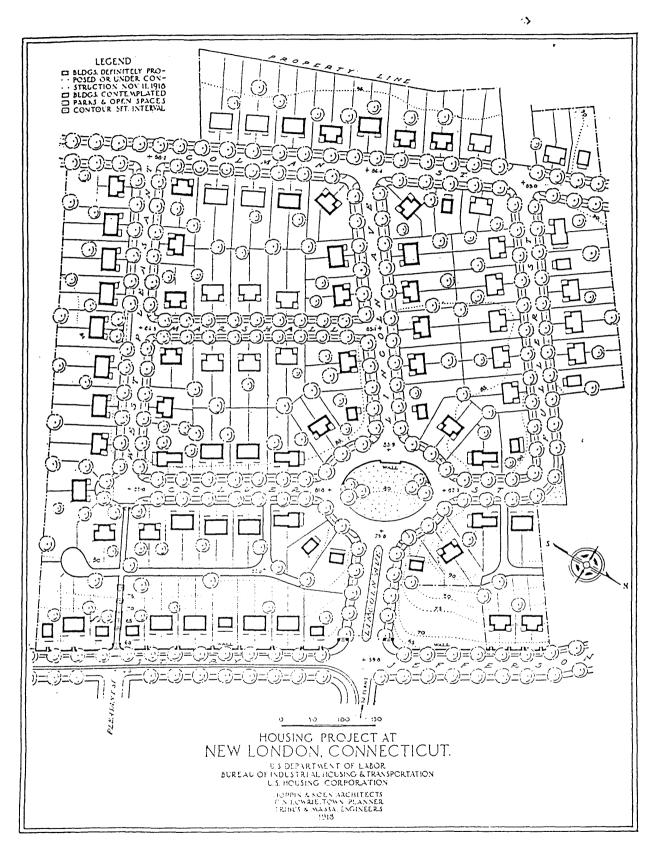
Photograph #19
11-13 and 15-17 Colver Street, looking northeast

Photograph #20 157 Lincoln Avenue and 51 Colver Street, looking northeast

Photograph #21
203 Colman Street, looking northeast







United States Housing Corporation Historic District New London, Connecticut

Figure #2