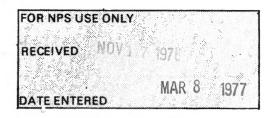


Form No. 10-301a (Pev. 10-7.)


> UNITED STATES DEPARTMENT OF THE INTERIOR NATIONAL PARK SERVICE

NATIONAL REGISTER OF HISTORIC PLACES PROPERTY PHOTOGRAPH FORM



SEE INSTRUCTIONS IN HOW TO COMPLETE NATIONAL REGISTER FORMS TYPE ALL ENTRIES ENCLOSE WITH PHOTOGRAPH

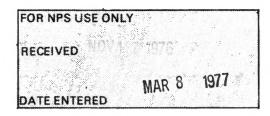
1 NAME HISTORIC Squatter's Cabin		-43-
AND/OR COMMON Squatter's Cabin		
2 LOCATION		
CITY, TOWNVICINITY OF	COUNTY	STATE
Not Applicable - (Sequoia National Park)	Tulare	CA
3 PHOTO REFERENCE		
PHOTO CREDIT NPS Photo by Gordon Chappell	DATE OF PHOTO July	1975
NEGATIVE FILED AT National Park Service, Western Reg: 450 Golden Gate Ave., San Francisco		63,
4 IDENTIFICATION		
DESCRIBE VIEW, DIRECTION, ETC. IF DISTRICT, GIVE BUILDING NAME & STREET		ΡΗΟΤΟ ΝΟ
View of cabin from northwest showing chimney		1



Form No. 10-301a (Pev. 10-7.)

> UNITED STATES DEPARTMENT OF THE INTERIOR NATIONAL PARK SERVICE

NATIONAL REGISTER OF HISTORIC PLACES PROPERTY PHOTOGRAPH FORM



SEE INSTRUCTIONS IN HOW TO COMPLETE NATIONAL REGISTER FORMS TYPE ALL ENTRIES ENCLOSE WITH PHOTOGRAPH

NAME			
HISTORIC	Squatter's Cabin		
AND/OR COMMO	N		
	Squatter's Cabin		
LOCATI	ON		
CITY, TOWN	VICINITY OF	COUNTY	STATE
Not applicat	ole - (Sequoia National Park)	Tulare	CA
PHOTO	REFERENCE		
PHOTO CREDIT	IPS Photo by Gordon Chappell	DATE OF PHOTO July 1975	
NEGATIVE FILED	^{AT} National Park Service, Western Reg 450 Golden Gate Ave., San Francisco		263
IDENTIF	ICATION		
DESCRIBE VIEW,	DIRECTION, ETC. IF DISTRICT, GIVE BUILDING NAME & STREET	ΡΗΟΤΟ ΝΟ	
South wall (front) of cabin		2