
NPS Form 10-900 (Rev. 10-90)

### United States Department of the Interior

National Park Service

# NATIONAL REGISTER OF HISTORIC PLACES REGISTRATION FORM



This form is for use in nominating or requesting determinations for individual properties and districts. See instructions in How to Complete the National Register of Historic Places Registration Form (National Register Bulletin 16A). Complete each item by marking "x" in the appropriate box or by entering the information requested. If any item does not apply to the property being documented, enter "N/A" for "not applicable." For functions, architectural classification, materials, and areas of significance, enter only categories and subcategories from the instructions. Place additional entries and narrative items on continuation sheets (NPS Form 10-900a). Use a typewriter, word processor, or computer, to complete all items.

from the instructions. Place ad processor, or computer, to com-	plete all items.	ve items on con	itinuation shee	ts (NPS Form	10-900a). Use	a typewriter, word
1. Name of Property  nistoric name other names/site number	Ashland Place His Ashland Place Sul	bdivision				
2. Location Generally eastreet & number city,town Phoenix state Arizona	st of Central Avenue	and west of	3rd Street; Maricopa	Oak Street	to north side not for pu vicinity_ zip code	of Vernon Ave
As the designated authority that this nomination registering properties in requirements set forth in National Register Criteria School (1988).	ty under the National to the National Register 36 CFR Part 60. In I recommend that the Intinuation sheet for a second continuation sheet for a second continua	ermination o of Historic n my opinion is property b dditional cor	of eligibility Places and n, the propose considere mments.)	meets the meets the erty XX m	documentatio procedural a neets doc	on standards for and professional es not meet the
Signature of certifying official	Willem .	To Mile	·)		/// /, r	7/7 Date
API CAWA STA- State or Federal agency and bur	tt PARKS.		<del></del>			
In my opinion, the proper sheet for additional comm		not meet th	e National	Register cr	iteria. ( S	ee continuation
Signature of commenting or oth	er official					Date

4. National Park Service Certification I, hereby certify that this property is:		
entered in the National Register  See continuation sheet.  determined eligible for the National Register  See continuation sheet.  determined not eligible for the National Register  removed from the National Register	Autorileott (leec	12/21/94
other (explain):		
Signature of Keeper		Date of Action
5. Classification  Ownership of Property (Check as many boxes as apply)  X private public-local public-State public-Federal		
Category of Property (Check only one box)  building(s)  district site structure object		
Number of Resources within Property  Contributing Noncontributing		

Name of related multiple property listing (Enter "N/A" if property is not part of a multiple property listing "Residential Subdivisions and Architecture in Phoenix"

6. Function or Use	
•	er categories from instructions)
	stic: single-family dwellings Sub:
Domes	tic: multi-family dwellings
Current Functions (Ent	er categories from instructions)
,	stic: single-family dwellings Sub:
	Care: medical business/office
	Care. medical business/office
7. Description	
	tion (Enter categories from instructions)
<u>Bung</u>	alow
Missi	ion Revival
Spani	ish Colonial
Pueb	
	erey
	r Revival
Perio	d Revival
Materials (Enter categor	ries from instructions)
foundation	<u>concrete</u>
roof	composition shingle
	wood shingle
	built-up roofing
	tile
walls	
wans	<u>brick</u>
	stucco
other	
Narrative Description (	Describe the historic and current condition of the property on one or more continuation sheets [7-1 thru 7-3])
========	
8. Statement of Sig	emificance and the second seco
	gister Criteria (Mark "x" in one or more boxes for the criteria qualifying the property for National Register listing)
The business of the state of th	poor Critician (i.v. in one or more controlled and critician quantification property) and controlled and critician and controlled and critician quantification property.
V A	Property is associated with events that have made a significant contribution to the broad
<u>X</u> A	• •
	patterns of our history.
B	Property is associated with the lives of persons significant in our past.
<u>X</u> C	Property embodies the distinctive characteristics of a type, period, or method of
	construction or represents the work of a master, or possesses high artistic values, or
ח	Property has yielded, or is likely to yield information important in prehistory or history.
	represents a significant and distinguishable entity whose components lack individual distinction.
D	Property has yielded, or is likely to yield information important in prehistory or history.

Criteria Considerations (Mark "X" in all the boxes that apply)				
A	owned by a religious institution or used for religious purposes.			
E	B removed from its original location.			
(	a birthplace or a grave.			
[	a cemetery.			
F	a reconstructed building, object, or structure.			
F	a commemorative property.			
(	less than 50 years of age or achieved significance within the past 50 years.			
Areas of Significan	Architecture  Community Planning and Development			
Period of Significa	nce 1920 - 1931			
Significant Dates	1920 - Ashland Place Subdivision			
Significant Person	(Complete if Criterion B is marked above)			
Cultural Affiliation	1			
Architect/Builder Home Builders, Inc. (Builder); C. Lewis Kelley (Architect)				
Narrative Statemen	nt of Significance (Explain the significance of the property on one or more continuation sheets [8-1])			
9. Major Bibliographical References Bibliography (Cite the books, articles, and other sources used in preparing this form on one or more continuation sheets)  X See continuation sheet				
Previous documentation on file (NPS)  preliminary determination of individual listing (36 CFR 67) has been requested.  previously listed in the National Register  previously determined eligible by the National Register  designated a National Historic Landmark  recorded by Historic American Buildings Survey #  recorded by Historic American Engineering Record #				

Primary Location of Additional Data  X State Historic Preservation Office  Other State agency Federal agency X Local government University Other  Name of repository: City of Phoenix Historic Preservation Office				
10. Geographical Data				
Acreage of Property 14.60 acres				
UTM References (Place additional UTM references on a continuation sheet)				
Zone         Easting         Northing         Zone         Easting         Northing           A         12         400700         3704240         C         12         400360         3704050           B         12         400700         3704050         D         12         400370         3704240				
Verbal Boundary Description (Describe the boundaries of the property on a continuation sheet) (see accompanying map)				
Boundary Justification (Explain why the boundaries were selected on a continuation sheet [10-1])				
11. Form Prepared By name/title Deborah Edge Abele, Historic Preservation Officer; Roger Brevoort, Historic Preservation Planner; Bill Jacobson, Historic Preservation Planner; Vicki Vanhoy, Secretary II				
organization City of Phoenix Historic Preservation Office				
street & number 200 West Washington Street, Fourth Floor				
city or town Phoenix state Arizona zip code 85003				
Additional Documentation Submit the following items with the completed form: Continuation Sheets				
Maps  A USGS map (7.5 or 15 minute series) indicating the property's location.  A sketch map for historic districts and properties having large acreage or numerous resources.				

Additional items (Check with the SHPO or FPO for any additional items)

Representative black and white photographs of the property.

**Photographs** 

USDI/NPS NRHP Registration Form				
Ashland Place Historic District				
Maricopa County, Arizona				
Page 6				

### **Property Owner**

(Complete this item at the request of the SHPO or FPO)

Various private property owners

NPS Form 10-900-a (8-86)

**United States Department of the Interior National Park Service** 

NATIONAL REGISTER OF HISTORIC PLACES CONTINUATION SHEET

Section \_ 7 Page \_ 1

RECEIVED 4			
	NOV 1 5 1994		
INTERAGENCY RESOURCES DIVISION  Ashland Place Historic District			
Maricopa County, Arizona			

#### NARRATIVE DESCRIPTION

The Ashland Place Historic District is located in central Phoenix, Arizona, north of the downtown. It is composed of 58 properties along both sides of East Vernon Avenue and East Hoover Street, between North Central Avenue and Third Street. The district boundaries roughly coincide with the original Ashland Place Subdivision plat. The original plat was recorded in 1920 and contained 76 lots, including eight lots fronting on Central Avenue. These Central Avenue lots, as well as eight adjoining lots, have not been included in the district as they no longer contain historic structures.

The district is composed primarily of small single-family homes. A two-story historic apartment building is located at the district's eastern border on Third Street. Interspersed among the single-family homes are three historic duplexes similar in scale and styling as the surrounding homes. The houses are uniformly placed along narrow 60-foot lots with shallow front lawns and little variation in the building setbacks. Detached garages with styling similar to the main house sit to the rear of the lots. Mature ash trees and other vegetation with traditionally landscaped yards create a picturesque setting for the district which is enhanced by the original historic street lighting fixtures that are found at regular intervals in the tree lawn. The presence of these small, fluted concrete fixtures is rare in Phoenix and contributes to Ashland Place's pedestrian scale. Although the houses are architecturally diverse, their shared physical characteristics combine with the subdivision's distinctive setting to create a unified district character and identity of unusual strength for such a small area.

Ashland Place was one of the earliest and largest of the subdivisions to be built on speculation in Phoenix. Developed by Home Builders, Inc., the homes were compact and designed to be economical to construct. Common shapes include square or rectangular composition, with the long axis extending behind the front of the house. Although almost all of the buildings are one-story, the form and massing were often manipulated to make the houses appear larger. A number of the houses in the district were designed by "Home Artist," C. Lewis Kelley, one of the most active designers of Period Revival style houses in Phoenix. Kelley and others used a wide array of architectural treatments associated with the Period Revival stylistic traditions to give the houses individualized appearances.

The homes of Ashland Place were constructed almost entirely in the 1920s. Their architecture is reflective of the two most popular architectural traditions of this era: the Bungalow and the Period Revival styles. Bungalows are one-story of brick construction, over half with stucco exteriors. Roofs are gabled, with both front and side orientation. Windows are wood double-hung and wood casement. Facade variation is achieved through employment of a wide array of porch forms. Porches most typically project from the front facade at a variety of locations, although some span the entire width of the house front. Porch forms and roofs frequently repeat the form and roof of the main house. Jerkinhead roofs, exposed rafters, stick and lattice work, classic columns, brick and stucco piers and a myriad of other elements are combined to create a diverse assortment of Bungalow variations.

## NATIONAL REGISTER OF HISTORIC PLACES CONTINUATION SHEET

Ashland Place Historic District Maricopa County, Arizona

### NARRATIVE DESCRIPTION (cont'd)

The Period Revival cottages of the district fall into two main categories. The largest consists of the eclectic mix of Spanish Colonial, Mission, Monterey and Pueblo Revival styles known locally as the Southwest style. Constructed by builders throughout Phoenix, this simple one-story house is almost always stucco with a flat roof. Occasionally gabled or hipped roofs are used but are always covered with red clay tiles. Clay tiles also are used for porch roofs and as detailing along the flat roofs. In the district, windows are almost uniformly wood casement, divided into four to 12 lights. Porches are typically incorporated into the main buildings as vestibules or arcades. Low walls and wingwalls create courtyard-like spaces. Vigas, curvilinear parapets, canales and plaster ornamentation animate the exteriors.

The remaining structures in the district are primarily constructed in the English-influenced Period Revival styles with some examples of American Colonial and French Revival cottages. These builder versions of Tudor Revival architecture are recognized by their distinctive high pitched gable roofs and irregular massing. In Ashland Place, almost all buildings in this category have stucco exteriors with projecting entry vestibules. Windows are wood, both double-hung and casement. Detailing is sparse, limited primarily to cornice molding or exposed rafters.

The integrity of the district is high, as few modifications have been made to the houses and most retain their original garages. Of the 58 residential structures, only three are considered non-contributing. One of these is a modern house similar in size and scale to the historic homes. The other two properties have been determined altered due to a later addition and the installation of aluminum siding. Little has changed the setting and, as noted, even the original light fixtures remain. The collective integrity of location, setting, design, materials and workmanship is among the best of the early twentieth century neighborhoods of Phoenix. This intact condition, coupled with associative qualities of the well-maintained homes and yards contributes to a notable feeling of time and place.

# NATIONAL REGISTER OF HISTORIC PLACES CONTINUATION SHEET

Section 7 Page 3

Ashland Place Historic District Maricopa County, Arizona

### LIST OF CONTRIBUTING PROPERTIES

Date of Construction	Address	Date of Construction	Address
1926	19 East Hoover		
1926	23 East Hoover	1930	2320 North Third Street
1925	24 East Hoover	1926	24 East Vernon
1926	27 East Hoover	1927-31	27 East Vernon
1924	28 East Hoover	1923-27	28 East Vernon
1926-31	31 East Hoover	1928	30 East Vernon
1923-26	32 East Hoover	1928	31 East Vernon
1926-31	35 East Hoover	1928	34 East Vernon
1927	39 East Hoover	1923-27	35 East Vernon
1924	40 East Hoover	1927	38 East Vernon
1927	43 East Hoover	1927-31	39-41 East Vernon
1924	44 East Hoover	1923-27	43 East Vernon
1926-31	47-49 East Hoover	1927	44 East Vernon
1927	48 East Hoover	1925	47 East Vernon
1925	51 East Hoover	1925	48 East Vernon
1923-26	52 East Hoover	1926	51 East Vernon
1924	55 East Hoover	1926	52 East Vernon
1926-28	56 East Hoover	1924-26	55 East Vernon
1923-26	59 East Hoover	1923-27	59 East Vernon
1926-28	60 East Hoover	1926	60 East Vernon
1927	63 East Hoover	1923-27	63 East Vernon
1924	64 East Hoover	1926	64 East Vernon
1926-31	67 East Hoover	1927-31	67-69 East Vernon
1923-27	68 East Hoover	1923-27	71 East Vernon
1923-27	71 East Hoover	1923-27	72 East Vernon
1926	72 East Hoover	1927-27	75 East Vernon
1926-31	75 East Hoover	1928	76 East Vernon
1921	2302 North Third Street	1931	78 East Vernon

### LIST OF NON-CONTRIBUTING PROPERTIES

Date of Construction	<u>Address</u>
c.1980	36 East Hoover
1923-27	56 East Vernon
1927-31	66 East Vernon

### NATIONAL REGISTER OF HISTORIC PLACES CONTINUATION SHEET

Section _	8_	Page _	1	Ashland Place Historic District
				Maricopa County, Arizona

#### STATEMENT OF SIGNIFICANCE

The Ashland Place Historic District is considered significant under Criteria "A" and "C" because it is an excellent representation of the historic and architectural influences which shaped the development of the community and neighborhoods of Phoenix in the 1920s. The district depicts the residential subdivision practices, the popular architectural styles and building technologies that characterized development in Phoenix and throughout the West during this period. The collective integrity of the buildings and their setting gives Ashland Place a distinctive character and identity with a notable feeling of time and place.

The decade following World War I saw the transformation of Phoenix from a small agricultural town to a metropolitan city and a major distribution center of the Southwest. Immediately after the War, Phoenix declined, brought on, in part, by national economic trends and locally by a dramatic slump in cotton and other agricultural product prices. However, the economy stabilized in the early 1920s and, until the 1930s, Phoenix enjoyed new commercial, institutional and public building construction, subdivision expansion, increased city services and a large population increase. Ashland Place was developed and built up during this period making it an excellent example of the influences at work.

Ashland Place was one of the most successful of the subdivisions that expanded the city's boundaries during the 1920s. While most of the other historic residential areas were built by multiple developers, contractors or private investors, Ashland Place was almost totally the product of Home Builders, Inc., one of the largest and most prolific residential development companies in Phoenix in the early twentieth century. Home Builders, Inc. was organized in February 1910 under the management of R.H. Greene and in association with the real estate firm of Greene and Griffin. The company was responsible for the construction and marketing of over 800 homes in central and north central Phoenix before its liquidation in 1939. A key to their success was the use of an affordable, time payment plan for the purchase of residential lots and the construction of homes. This was a fairly innovative concept for the time. It brought national exposure to Home Builders, Inc. when a cover story of the *National Real Estate Journal* was published in 1924 about the company's development, construction and financing methods.

### NATIONAL REGISTER OF HISTORIC PLACES CONTINUATION SHEET

Section	_8_	Page <u>2</u>	Ashland Place Historic District
			Maricopa County, Arizona

#### STATEMENT OF SIGNIFICANCE

Ashland Place was platted in 1920. By 1926, 47 homes were built on a speculative basis. Like the other subdivisions undertaken by Home Builders, Inc. at that time, the initial construction was Bungalow style houses. In 1924, the company retained C. Lewis Kelley, an architect from Hollywood, and their construction began to diversify into other architectural styles. Fourteen homes were added to the subdivision over the next two years, primarily picturesque Tudor Revival and Spanish Eclectic cottages, styles popularized by Kelley. The tract was heavily promoted by Home Builders, Inc. as part of their "Specialty of building for folks of moderate means." The early residents of Ashland Place reflect this emphasis with occupations generally of the middle-class: salesman, bank teller, pharmacists, teacher, bookkeeper, tailor and engineer. The promotion of the area was successful. By 1931, there only remained four vacant lots.

Today Ashland Place remains an intact example of this period of prosperity and residential expansion of the city. Although somewhat small and modest in appointments, the houses are excellent examples of the efforts early builders made to individualize even speculative homes utilizing the popular architectural traditions of this period.

The significance of the Ashland Place Historic District and its excellent representation of historic themes and architectural influences important to the development of Phoenix was formally recognized in May 1992 with the local designation of the district on the Phoenix Historic Property Register.

### NATIONAL REGISTER OF HISTORIC PLACES CONTINUATION SHEET

CONTI	NUATION SIL	EC I	
Section	_9_	Page <u>1</u>	Ashland Place Historic District  Maricopa County, Arizona
			BIBLIOGRAPHY
Clark, L	loyd, <u>Clark Bic</u>	ographical Reference, R	Rocky Mountain Press, Phoenix, Arizona, c1962.
Clayton,	Roberton Flake	e, Pioneer Men of Ariz	cona, c1974, n.d.
Connors	, Jo, <u>Legislativ</u>	e Bluebook of Arizona,	Phoenix, Arizona, 1912.
Davis, K	Cenneth Sydney	, FDR, the New Deal	Years, 1933-1937, Random House, New York, 1979.
Daws, A	. George, Wha	at Made Arizona-Its Me	en, Daws Publishing Co., Phoenix, Arizona, c1920.
•	John Cushman, 30, June 1935.	"How the Government	t Backs the Homeowner," <u>House and Garden</u> , Vol. 67, pp. 45, 72,
Frank, J	ohn P., <u>Lewis</u>	and Roca, a Firm Histo	ory, 1950-1984, Phoenix, Arizona, 1984.
Goff, Jo	hn S., <u>Arizona</u>	Biographical Dictionar	y, Black Mountain Press, Cave Creek, Arizona, c1983.
,	George W.P.	Hunt and His Arizona,	SocioTechnical Publications, Pasadena, California, c1913.
Housing	Urban America	a, Aldine Publishing Co	o., Chicago, 1973.
McClinto	ock, <u>Arizona; P</u>	rehistoric-Aboriginal-P	ioneer-Modern, Vol. 1, S.J. Clark Publishing Co., Chicago, c1916
,	Arizona; Preh	istoric-Aboriginal-Pion	eer-Modern, Vol. 2, S.J. Clark Publishing Co., Chicago, c1916.
Men and	Women of Ari	izona; Past and Present	, Pioneer Publishing Co., Phoenix, Arizona, c1940.
Murdock	x, John Roberts,	, Arizona Characters in	Silhouette, Arizona State Teacher College, Tempe, Arizona, c1933
,	Arizona Chara	acters in Silhouette, Fra	y Marcos Edition, c1939.
Pollock,	Paul W., Arizo	ona's Men of Achieven	nent, Vol. 1, Paul W. Pollock Publisher, Phoenix, Arizona, c1958.
,	Arizona's Men	n of Achievement, Vol.	2, Paul W. Pollock Publisher, Phoenix, Arizona, c1958.

Portrait and Biographical Record of Arizona, Chapman Publishing Co., Chicago, c1901.

Saal, Theodore, Arizona's Legislative Bluebook: 1915, Theodore Saal Publisher, Phoenix, Arizona, 1915.

-----, Profiles of Prominent Personalities (AZ Ed.), Paul W. Pollock Publisher, Phoenix, Arizona, c1977.

### NATIONAL REGISTER OF HISTORIC PLACES CONTINUATION SHEET

Section 9

Page \_2\_

Ashland Place Historic District Maricopa County, Arizona

#### BIBLIOGRAPHY (cont'd)

Salt River Project, The Taming of the Salt, Editors of Current News, n.d.

Sloan, Richard E., History of Arizona; Biographical, Vol. 3, Record Publishing Co., Phoenix, Arizona, c1930.

-----, History of Arizona; Biographical, Vol. 4, Record Publishing Co., Phoenix, Arizona, c1930.

"Uncle Sam Backs Home Building," Popular Mechanics, 62:850-2, December 1934.

"United State of America - The New Deal," Encyclopedia Brittanica, 29:256-8, 1988.

Wector, Dixon, The Age of the Great Depression, 1929-1941, Macmillan Co., New York, 1948.

Wendt, Paul F., <u>Housing Policy - The Search for Solutions</u>, University of California Press, Berkeley and Los Angeles, 1962.

Who's Who in Arizona, Edited by John M. Moore, Phoenix, Arizona, 1958.

Who's Who in Arizona, 1938-40; In Business, Professions and Arts, Arizona Survey Publishing Co., Phoenix, Arizona, c1938.

Who's Who in Arizona, 1951-1952; Combined with Arizona Today, R.O. Norman Publisher, Portland, Oregon, c1952.

Who's Who in Arizona, 1984-85, Edited by Richard R. Reidy, Success Publishing Co., Scottsdale, Arizona, c1984.

Works Project Administration, Arizona Writers Project, Manuscripts; "Biographical Sketches Index."

## NATIONAL REGISTER OF HISTORIC PLACES CONTINUATION SHEET

Section 10	Page <u>1</u>	Ashland Place Historic District
		Maricopa County, Arizona

#### GEOGRAPHIC DATA

### **Boundary Justification**

The boundaries of the Ashland Place Historic District have been drawn to coincide with the boundaries of the original Ashland Place subdivision along the north, east and south boundaries. To the west, modern development, including high-rise buildings, have replaced earlier structures on Central Avenue. This redevelopment has extended back into the Ashland Place neighborhood on eight lots located on Hoover Street and Vernon Avenue.

Redeveloped lots on Central Avenue, Hoover and Vernon have been deleted from the National Register district.

### ASHLAND PLACE HISTORIC DISTRICT

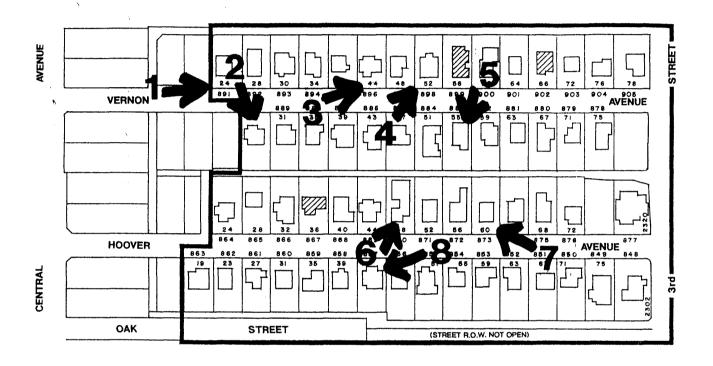
### Phoenix, Maricopa County, Arizona

All photographs are by Bill Jacobson, Preservation Planner, City of Phoenix Historic Preservation Office. Taken during June 1994.

Negatives are on file at the Neighborhood Services Department, Historic Preservation Office, 200 West Washington Street, Fourth Floor, Phoenix, Arizona.

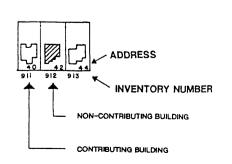
Photo No.	Description and Location
1	Streetscape view looking east. 24 through 30 East Vernon Avenue
2	Tudor Revival. Main facade looking southeast.  27 East Vernon Avenue
3	Tudor Revival and Spanish Mission. Streetscape view looking northeast. 44 and 48 East Vernon Avenue
4	Streetscape view looking northeast. 48 and 52 East Vernon Avenue
5	Spanish Mission. Main facade looking south. 51 East Vernon Avenue
6	Spanish Mission. Main facade looking northeast. 48 and 52 East Hoover Avenue
7	Bungalow. Streetscape view looking northwest. 60 and 64 East Hoover Avenue
8	Tudor Revival. Streetscape view looking southwest. 43 East Hoover Avenue

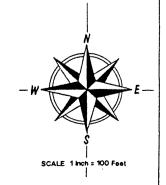
# **PHOTO INDEX**

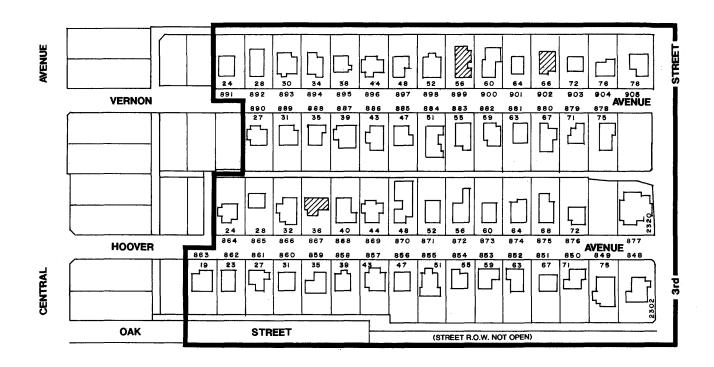


# ASHLAND PLACE HISTORIC DISTRICT National Register of Historic Places

HISTORIC DISTRICT BOUNDARY

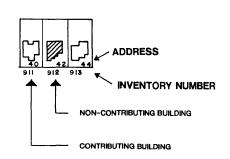


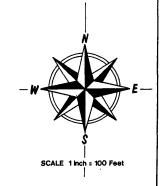




# ASHLAND PLACE HISTORIC DISTRICT National Register of Historic Places

HISTORIC DISTRICT BOUNDARY





### UNITED STATES DEPARTMENT OF THE INTERIOR NATIONAL PARK SERVICE

### NATIONAL REGISTER OF HISTORIC PLACES EVALUATION/RETURN SHEET

			,				
REQUESTED	ACTION:	ADDITIONA	L DOCUMENTA	TIOI	1		
PROPERTY NAME:	Ashland	Place His	storic Distr	ict			
MULTIPLE NAME:	Resident	cial Subdi	visions and	Arc	chitecture	in Phoenix	MPS
STATE & CO	UNTY: AF	RIZONA, Ma	ricopa				
DATE RECEI DATE OF 16 DATE OF WE	VED: TH DAY: EKLY LIST	1/17/97 F:	DATE	OF OF	PENDING LI 45TH DAY:	ST: 3/03/	97
REFERENCE	NUMBER:	94001486					
NOMINATOR:	STATE						
REASONS FO	R REVIEW:	:					
APPEAL: N OTHER: N REQUEST: N	DATA PR PDIL: SAMPLE:	ROBLEM: N N	LANDSCAPE: PERIOD: SLR DRAFT:	N N N	LESS THAN PROGRAM UN NATIONAL:	50 YEARS: APPROVED:	N N N
COMMENT WA	IVER: N						
ACCEPT	RET	TURN	_reject _2	1/2	2.97 DATE		
ABSTRACT/S	UMMARY CO	OMMENTS:					
		<b>A</b> dditional I	Occumentation Acc	epted			
		$\Lambda$					
RECOM./CRI	TERIA CL	gept	- 		M.A.	/	

DOCUMENTATION see attached comments Y/N see attached SLR Y/N

DATE

TELEPHONE

# NATIONAL REGISTER OF HISTORIC PLACES REGISTRATION FORM

This form is for use in nominating or requesting determinations for individual properties and districts. See instructions in How to Complete the National Register of Historic Places Registration Form (National Register Bulletin 16A). Complete each item by marking "x" in the appropriate box or by entering the information requested. If any item does not apply to the property being documented, enter "N/A" for "not applicable." For functions, architectural classification, materials, and areas of significance, enter only categories and subcategories from the instructions. Place additional entries and narrative items on continuation sheets (NPS Form 10-900a). Use a typewriter, word processor, or computer, to complete all items.

	=======================================
1. Name of Property	=======================================
historic name Amendment to the Ashland Place Historic District	
other names/site numberHouse at 66 East Vernon	
======================================	=======================================
	=======================================
street & number66 East Vernon	not for publication
city or town Phoenix state Arizona code AZ county Maricopa	code <u>013</u> zip code <u>85004</u>
======================================	
	=======================================
As the designated authority under the National Historic Preservation Act of 198	6, as amended, I hereby certify
that this nomination request for determination of eligibility meets t	he documentation standards
for registering properties in the National Register of Historic Places and meets	
professional requirements set forth in 36 CFR Part 60. In my opinion, the proj	
not meet the National Register Criteria. I recommend that this property be co	
nationally statewide locally. ( See continuation sheet for addition	
Signature of certifying official Date	
ARFJONA STATE PARKS	
State or Federal agency and bureau	
In my opinion, the property meets does not meet the National R	egister criteria ( See
continuation sheet for additional comments.)	<u> </u>
Signature of commenting or other official Date	
State or Federal agency and bureau	

NPS Form 10-900-a (8-86)

OMB No. 1024-0018

United States Department of the Interior National Park Service

## NATIONAL REGISTER OF HISTORIC PLACES CONTINUATION SHEET

Section Amendment	Page1	House at 66 East Vernon	
		name of property	
		Maricopa, AZ	
		county and State	
		Ashland Place Historic District	
		name of multiple property listing	
		=======================================	======

Amendment to the Ashland Place Historic District, listed on the National Register of Historic Places on December 21, 1994.

#### CONTRIBUTING PROPERTY

ADDRESS SURVEY SITE NO.

66 East Vernon 904

This property referenced above was listed as a noncontributor to the Ashland Place Historic District, Phoenix, Maricopa County, Arizona. This designation was due to non-historic aluminum siding which obscurred the property's ability to visually convey its historic character. This siding was removed in 1996 and the Arizona State Historic Preservation Officer has determined that the property now does convey its historic character. This house should now be considered historically and architecturally significant as defined by the contexts of the 1994 nomination.

The Arizona SHPO staff requests the Keeper to add the property listed above to the "contributor" list in the nomination, as it does in fact contribute to the historic fabric of the Ashland Place Neighborhood.