


Form No. 10-301a (Rev. 10-74)

> UNITED STATES DEPARTMENT OF THE INTERIOR NATIONAL PARK SERVICE

NATIONAL REGISTER OF HISTORIC PLACES PROPERTY PHOTOGRAPH FORM



SEE INSTRUCTIONS IN HOW TO COMPLETE NATIONAL REGISTER FORMS TYPE ALL ENTRIES -- ENCLOSE WITH PHOTOGRAPH


1	NAME			
	HISTORIC Fort Worden			
	AND/OR COMMON Fort Worden Historic Dis	trict		
2	LOCATION			
	CITY. TOWN Port Townsend	VICINITY OF	STATE Washi	ngton Jefferson
3	PHOTO REFERENCE			······································
	PHOTO CREDIT George R. Adams, AASLH NEGATIVE FILED AT		DATE OF PHOTO	October 1975
	Historic Sites Survey, N	PS		
4	IDENTIFICATION			
	DESCRIBE VIEW. DIRECTION. ETC. IF DISTRICT. GIVE Fort Worden barracks (ce: (background). View to s	nter), parade, and	officers'	рното NO. l quarters



Form No. 10-301a (Rev. 10-74)

> UNITED STATES DEPARTMENT OF THE INTERIOR NATIONAL PARK SERVICE

NATIONAL REGISTER OF HISTORIC PLACES PROPERTY PHOTOGRAPH FORM



SEE INSTRUCTIONS IN HOW TO COMPLETE NATIONAL REGISTER FORMS TYPE ALL ENTRIES -- ENCLOSE WITH PHOTOGRAPH

1 NAME	NAME				
HISTORIC Fort Worden					
AND/OR COMMON Fort Worden Historic Distr	ict				
2 LOCATION	and a second	No. of Street, or other			
CITY. TOWN Port Townsend		STATE Washing	ton Jefferson		
3 PHOTO REFERENCE					
PHOTO CREDIT George R. Adams, AASLH NEGATIVE FILED AT		DATE OF PHOTO	October 1975		
Historic Sites Survey, NPS					
4 IDENTIFICATION			2		

DESCRIBE VIEW, DIRECTION, ETC. IF DISTRICT, GIVE BUILDING NAME & STREET PHOTO NO. 2 Battery Kinzie (building #598). View to north, showing south facade.



Fort Worden, Battery Tolles, Port Townsend, Washington October 1975 Photo: AASLH




Fort Worden, Armament Emplacement, Port Townsend, Washington October 1975 Photo: AASLH



Form No. 10-301a (Rev. 10-74)

> UNITED STATES DEPARTMENT OF THE INTERIOR NATIONAL PARK SERVICE

NATIONAL REGISTER OF HISTORIC PLACES PROPERTY PHOTOGRAPH FORM



SEE INSTRUCTIONS IN HOW TO COMPLETE NATIONAL REGISTER FORMS TYPE ALL ENTRIES -- ENCLOSE WITH PHOTOGRAPH

1	NAME HISTORIC Fort Worden					
	AND/OR COMMON Fort Worden Historic District	i sugal in				
2	LOCATION					
	CITY, TOWNVICINITY OF Port Townsend	STATE Washington	COUNTY Jefferson			
3	PHOTO REFERENCE	Street Status				
	PHOTO CREDIT George R. Adams, AASLH NEGATIVE FILED AT	DATE OF PHOTO	October 1975			
4	Historic Sites Survey, NPS IDENTIFICATION					
	DESCRIBE VIEW, DIRECTION, ETC. IF DISTRICT, GIVE BUILDING NAME Officers' Quarters (buildings #9		photo no. 7 to			

west, showing east sides and north (front) facades.

GPO 892-454