

Benicia Assenal, Benicia Barracks 11.7.76 Solano Co., California

Barracks, Bldg 45, toward NW

Aaron Gallup july 1975



UNITED STATES DEPARTMENT OF THE INTERIOR
NATIONAL PARK SERVICE

# NATIONAL REGISTER OF HISTORIC PLACES PROPERTY PHOTOGRAPH FORM

RECIEVED NOV 1 3 1975

DATE ENTERED NOV 7 1976

SEE INSTRUCTIONS IN HOW TO COMPLETE NATIONAL REGISTER FORMS

TYPE ALL ENTRIES -- ENCLOSE WITH PHOTOGRAPH

# 1 NAME

HISTORIC

Benicia Arsenal, Benicia Barracks

AND/OR COMMON

Benicia Arsenal

### 2 LOCATION

CITY, TOWN

Benicia

\_VICINITY OF

STATE California

county Solano

# 3 PHOTO REFERENCE

рното сперіт Aaron A. Gallup

DATE OF PHOTO July 1975

NEGATIVE FILED AT 715 - 28th Street, Sacramento, California 95816

# 4 IDENTIFICATION

DESCRIBE VIEW, DIRECTION, ETC. IF DISTRICT, GIVE BUILDING NAME & STREET

Headquarters Building, Building 47 View looking east.

РНОТО NO.



> UNITED STATES DEPARTMENT OF THE INTERIOR NATIONAL PARK SERVICE

# NATIONAL REGISTER OF HISTORIC PLACES PROPERTY PHOTOGRAPH FORM

FOR NPS USE ONLY NOV 1 3 1975 NOV 7 1976

SEE INSTRUCTIONS IN HOW TO COMPLETE NATIONAL REGISTER FORMS TYPE ALL ENTRIES -- ENCLOSE WITH PHOTOGRAPH

### **NAME**

HISTORIC

Benicia Arsenal, Benicia Barracks

AND/OR COMMON Benicia Arsenal

#### **LOCATION**

CITY, TOWN

VICINITY OF Benicia

STATE California

DATE OF PHOTO

July 1975

COUNTY

Solano

### **PHOTO REFERENCE** PHOTO CREDIT Aaron A. Gallup

NEGATIVE FILED AT 715 - 28th Street, Sacramento, California 95816

#### IDENTIFICATION

DESCRIBE VIEW, DIRECTION, ETC. IF DISTRICT, GIVE BUILDING NAME & STREET

PHOTO NO.

Clocktower Building, Building 29 View looking east.

#3

GPO 892-454



UNITED STATES DEPARTMENT OF THE INTERIOR
NATIONAL PARK SERVICE

# NATIONAL REGISTER OF HISTORIC PLACES PROPERTY PHOTOGRAPH FORM

FOR NPS USE ONLY

RECIEVED NOV 1 3 1975

DATE ENTERED NOV 7 1976

SEE INSTRUCTIONS IN HOW TO COMPLETE NATIONAL REGISTER FORMS
TYPE ALL ENTRIES -- ENCLOSE WITH PHOTOGRAPH

1 NAME

HISTORIC

Benicia Arsenal, Benicia Barracks

AND/OR COMMON

Benicia Arsenal

2 LOCATION

CITY, TOWN

Benicia

\_\_VICINITY OF

STATE California

COUNTY Solano

3 PHOTO REFERENCE

PHOTO CREDIT Aaron A. Gallup

DATE OF PHOTO July 1975

NEGATIVE FILED AT 715 - 28th Street, Sacramento, California 95816

4 IDENTIFICATION

DESCRIBE VIEW DIRECTION ETC. IF DISTRICT. GIVE BUILDING NAME & STREET

Commanding Officer's Quarters, Building 28

View looking north

PHOTO NO.



UNITED STATES DEPARTMENT OF THE INTERIOR NATIONAL PARK SERVICE

# NATIONAL REGISTER OF HISTORIC PLACES PROPERTY PHOTOGRAPH FORM

FOR NPS USE ONLY
RECIEVED NOV 1 3 1975

DATE ENTERED NOV 7 1976

SEE INSTRUCTIONS IN HOW TO COMPLETE NATIONAL REGISTER FORMS

TYPE ALL ENTRIES -- ENCLOSE WITH PHOTOGRAPH

1 NAME

HISTORIC

Benicia Arsenal, Benicia Barracks

AND/OR COMMON

Benicia Arsenal

2 LOCATION

CITY, TOWN

Benicia

\_\_\_\_VICINITY OF

STATE California COUNTY Solano

3 PHOTO REFERENCE

PHOTO CREDIT Aaron A. Gallup

DATE OF PHOTO July 1975

NEGATIVE FILED AT 715 - 28th Street, Sacramento, California 95816

4 IDENTIFICATION

DESCRIBE VIEW, DIRECTION, ETC. IF DISTRICT, GIVE BUILDING NAME & STREET Powder Magazine, Building 10

View looking southeast.

PHOTO NO.



UNITED STATES DEPARTMENT OF THE INTERIOR NATIONAL PARK SERVICE

#### NATIONAL REGISTER OF HISTORIC PLACES PROPERTY PHOTOGRAPH FORM

FOR NPS USE ONLY NOV 1 3 1975 RECIEVED MOV 2 DATE ENTERED

SEE INSTRUCTIONS IN HOW TO COMPLETE NATIONAL REGISTER FORMS TYPE ALL ENTRIES -- ENCLOSE WITH PHOTOGRAPH

# **NAME**

HISTORIC

Benicia Arsenal, Benicia Barracks AND/OR COMMON

Benicia Arsenal

#### **LOCATION**

CITY, TOWN

\_VICINITY OF Benicia

STATE California

DATE OF PHOTO

Solano

COUNTY

#### **PHOTO REFERENCE**

PHOTO CREDIT Aaron A. Gallup

NEGATIVE FILED AT 715 - 28th Street, Sacramento, California 95816

### IDENTIFICATION


DESCRIBE VIEW, DIRECTION, ETC. IF DISTRICT, GIVE BUILDING NAME & STREET Powder Magazine, Building 10

Detail of entrance. View looking south.

РНОТО NO.

*#*7

July 1975



> UNITED STATES DEPARTMENT OF THE INTERIOR NATIONAL PARK SERVICE

# NATIONAL REGISTER OF HISTORIC PLACES PROPERTY PHOTOGRAPH FORM

FOR NPS USE ONLY NOV 1 3 1975 RECIEVED 1976 NOV 7 DATE ENTERED

SEE INSTRUCTIONS IN HOW TO COMPLETE NATIONAL REGISTER FORMS TYPE ALL ENTRIES -- ENCLOSE WITH PHOTOGRAPH

#### **NAME**

HISTORIC

Benicia Arsenal, Benicia Barracks

AND/OR COMMON Benicia Arsenal

# **LOCATION**

CITY, TOWN

Benicia

VICINITY OF

COUNTY Solano

#### **PHOTO REFERENCE**

PHOTO CREDIT Aaron A. Gallup

DATE OF PHOTO July 1975

**NEGATIVE FILED AT** 715 - 28th Street, Sacramento, California 95816

# **IDENTIFICATION**

DESCRIBE VIEW, DIRECTION, ETC. IF DISTRICT, GIVE BUILDING NAME & STREET

Camel Barn, Building 7 View looking northeast.

PHOTO NO



UNITED STATES DEPARTMENT OF THE INTERIOR
NATIONAL PARK SERVICE

# NATIONAL REGISTER OF HISTORIC PLACES PROPERTY PHOTOGRAPH FORM

FOR NPS USE ONLY
RECIEVED NOV 1 3 1975

NOV 7 1976

SEE INSTRUCTIONS IN HOW TO COMPLETE NATIONAL REGISTER FORMS

TYPE ALL ENTRIES -- ENCLOSE WITH PHOTOGRAPH

1 NAME

HISTORIC

Benicia Arsenal, Benicia Barracks

AND/OR COMMON

Benicia Arsenal

2 LOCATION

CITY, TOWN

\_\_\_VICINITY OF

STATE California

DATE OF PHOTO

county Solano

July 1975

3 PHOTO REFERENCE

рното сперіт Aaron A. Gallup

Benicia

NEGATIVE FILED AT 715 - 28th Street, Sacramento, California 95816

4 IDENTIFICATION

DESCRIBE VIEW, DIRECTION, ETC. IF DISTRICT, GIVE BUILDING NAME & STREET

IG NAME & STREET

Officer's Quarters, Building 24 View looking northeast.

РНОТО NO.

GPO 892-454



Form No. 10-301a (Rev 10-74) UNITED STATES DEPARTMENT OF THE INTERIOR

NATIONAL PARK SERVICE NATIONAL REGISTER OF HISTORIC PLACES

PROPERTY PHOTOGRAPH FORM

RECIEVEDNOV 1 3 1975 NOV 7

FOR NPS USE ONLY

DATE ENTERED

1976

SEE INSTRUCTIONS IN HOW TO COMPLETE NATIONAL REGISTER FORMS TYPE ALL ENTRIES -- ENCLOSE WITH PHOTOGRAPH

# **NAME**

HISTORIC

CITY, TOWN

AND/OR COMMON

Benicia Arsenal, Benicia Barracks

Benicia Arsenal

**LOCATION** 

Benicia

\_VICINITY OF

STATE California

DATE OF PHOTO

July 1975

PHOTO NO.

Solano

COUNTY

# **PHOTO REFERENCE**

PHOTO CREDIT Aaron A. Gallup

IDENTIFICATION

**NEGATIVE FILED AT** 

DESCRIBE VIEW, DIRECTION, ETC. IF DISTRICT, GIVE BUILDING NAME & STREET

View looking north.

Hospital, Building 1

715 - 28th Street, Sacramento, California 95816



> UNITED STATES DEPARTMENT OF THE INTERIOR NATIONAL PARK SERVICE

## NATIONAL REGISTER OF HISTORIC PLACES PROPERTY PHOTOGRAPH FORM

FOR NPS USE ONLY RECIEVED NOV 1 3 1975 May DATE ENTERED

SEE INSTRUCTIONS IN HOW TO COMPLETE NATIONAL REGISTER FORMS TYPE ALL ENTRIES -- ENCLOSE WITH PHOTOGRAPH

# **NAME**

HISTORIC

Benicia Arsenal, Benicia Barracks

AND/OR COMMON

Benicia Arsenal

#### **LOCATION**

CITY, TOWN

Benicia

VICINITY OF

STATE California COUNTY Solano

#### **PHOTO REFERENCE**

PHOTO CREDIT Aaron A. Gallup

DATE OF PHOTO

July 1975


NEGATIVE FILED AT 715 - 28th Street, Sacramento, California 95816

#### IDENTIFICATION

DESCRIBE VIEW, DIRECTION, ETC. IF DISTRICT, GIVE BUILDING NAME & STREET

Arsenal Shops, Buildings 55, 56, 57. View looking south.

PHOTO NO.



BENICIA ARSENAL (General Environment)
Benicia, California Solano Co.

Photo by
Aaron A. Gallup
May 3, 1976

View looking northeast. Rear of buildings

715 - 28th Street, Sacramento, CA 95816

55, 56, 57 at left, Building 45 in center, Building 39 at right. Photo shows present industrial park uses in lower part of Arsenal.

Photo S-1



Benicia, California Lalano Photo by Aaron A. Gallup 715 - 28th Street, Sacramento, CA 95816 May 3, 1976

BENICIA ARSENAL (Building 55)

Photo S-2

View looking north toward Building 55 showing present industrial uses and buildings of modern construction.

SEP 7 1976



BENICIA ARSENAL (Buildings 55, 56) Benicia, California Lolano eo

Photo by SEP 7 1976

Aaron A. Gallup
715 - 28th Street, Sacramento, CA 95816

May 3, 1976

View looking northwest toward buildings

55 and 56 in right rear center of photo, showing modern addition built across rear of buildings, along with World War II era buildings now converted to industrial uses.

Photo S-3



Photo by Aaron A. Gallup SEP 7
715 - 28th Street, Sacramento, CA
May 3, 1976

View looking northwest. Building 39 is at left side of photo, looking toward relatively modern fire station complex.

Photo S-4

BENICIA ARSENAL (Building 39)




BENICIA ARSENAL (Building 48)
Benicia, California Lolano CoSEP 7 1976
Photo by
Aaron A. Gallup

715 - 28th Street, Sacramento, CA 95816 May 3, 1976

Photo S-5

View looking southeast, roof of Building 48 in center of photo with more modern arsenal buildings in foreground. Silos at rear are Port of Benicia facilities.



BENICIA ARSENAL (Building 47) Benicia, California Lolsno Co Photo by Aaron A. Gallup 715 - 28th Street, Sacramento, CA 95816 View looking south at Building 47

showing remains of adjacent buildings which have been demolished.

Photo S-6

cro 7 1976



BENICIA ARSENAL (FIREHOUSE) Benicia, California Lolano Co. Photo by Aaron A. Gallup 715 - 28th Street, Sacramento, CA 95816 May 3, 1976 View looking west at present firehouse. This building of relatively modern construction is an intrusive element in the vicinity of Building 39 and Buildings 25, 26 and 27. Photo S-7




BENICIA ARSENAL (intrusions into setting) Benicia, California Polano Co-SEP 7 1976 Photo by Aaron A. Gallup

715 - 28th Street, Sacramento, CA 95816 May 3, 1976

View looking southwest. These buildings of relatively modern construction are intrusions near buildings 25 and 26. Photo S-8

NOV 7 1976



BENICIA ARSENAL (general environment)
Benicia, California Lolano Con

Aaron A. Gallup 715-28th Street, Sacramento, CA 95816 May 3, 1976

Photo by

View looking southwest showing relatively modern arsenal buildings which are now being used for industrial purposes.



BENICIA ARSENAL (Building 57)
Benicia, California Lolano Co-

Photo By

Photo S-10

Aaron A. Gallup 715 - 28th Street, Sacramento, CA 95816 May 3, 1976

View looking southwest toward Building 57, showing more modern arsenal buildings which have now been converted to industrial uses.

SEP 7 1976



Benicia, California Solano Con Photo by Aaron A. Gallup 715 - 28th Street, Sacramento, CA 95816 May 3, 1976

BENICIA ARSENAL (Buildings 55 and 56)

View looking south toward buildings 55 and 56 showing demolished arsenal building in foreground, and other more modern structures in vicinity.

Photo S-11 SEP 7 1976 NOV 7 1976



```
BENICIA ARSENAL (Building 51)
Benicia, California Lolano Co.
Photo by
```


Aaron A. Gallup 715 - 28th Street, Sacramento, CA 95816 May 3, 1976

View looking southeast to Building 51.

Photo S-12 SEP 7 1976



BENICIA ARSENAL (Building 39) Benicia, California Solano Co. 1976 Photo by Aaron A. Gallup 715 - 28th Street, Sacramento, CA 95816 May 3, 1976 View looking east toward building 39 across area of demolished buildings.



BENICIA ARSENAL (Dulle Benicia, California Solano Cor.

Photo by SEP 7 1976

Aaron A. Gallup
715 - 28th Street, Sacramento, CA 95816

View looking east toward Building 39 showing foundations of demolished buildings in foreground.

Photo S-14

May 3, 1976



BENICIA ARSENAL (INTRUSION)
Benicia, California folso Cop
Photo by Aaron A. Gallup

715-28th Street, Sacramento, CA
May 3, 1976


CFP 7 1976

View looking west toward relatively modern arsenal building which constitutes an intrusion between Buildings 24 and 25.



Benicia, California Lolano Co. Photo by Aaron A. Gallup 715-28th Street, Sacramento, CA 95816 May 3, 1976 View looking southwest toward administration building built in 1941. View taken from vicinity of Building 24. Photo S-16

BENICIA ARSENAL (administration building)



BENICIA ARSENAL (Buildings 51, 55, 56, 57)
Benicia, California Lolano Co.

Photo by
Aaron A. Gallup
715 - 28th Street, Sacramento, CA 95816
May 3, 1976

SFP 7 1976

View looking south across industrial area to building 51 in center of photo, and buildings 55, 56 and 57 in distance. Administration Building (1941) is at right edge of photo.



BENICIA ARSENAL (General setting) Benicia, California Polano Co. Photo by Aaron A. Gallup 715 - 28th Street, Sacramento, CA 95816 May 3, 1976 View looking southeast. Building 45 is barely visable in center of photo behind truck. Other buildings shown are of relatively modern construction and are being used for industrial

purposes.
Photo S-18



Benicia, California Solemo eo SEP 7 1976

Photo by
Aaron A. Gallup
715 - 28th Street, Sacramento, CA 95816

May 3, 1976

BENICIA ARSENAL (General setting)

View looking southwest across industrial area. Buildings 56 and 57 are barely visible in distance at center of photo.



BENICTA ARSENAL (Buildings 56 and 57) Benicia, California Lolano Co. Photo by Aaron A. Gallup 715 - 28th Street, Sacramento, CA 95816 May 3, 1976 SEP 7 1976 View looking south from vicinity of building 34 toward buildings 56 and 57 in distance. Administration Building. built in 1941, is shown in left half of photo. Photo S-20



```
715 - 28th Street, Sacramento, CA 95816
May 3, 1976
View looking north showing general setting
of Building 1. (Photos S-21, S-22, S-23,
S-24 and S-25 form a panorama)
```


BENICIA ARSENAL (BUILDING 1)

Photo by

Aaron A. Gallup

Photo S-21

Benicia, California Lolano Co. SEP 7



BENICIA AKSENALI (SEP 7)
Benicia, California Loleno CoSEP 7 BENICIA ARSENAL (general setting) Aaron A. Gallup 715 - 28th Street. Sacramento, CA 95816 May 3, 1976 View looking northeast toward World War II arsenal buildings now used for industrial purposes. (Photos S-21, S-22, S-23, S-24 and S-25 form a panorama). Photo S-22



BENICIA ARSENAL (general setting) Benicia, California Lolano Co. Photo by Aaron A. Gallup SEP 7 1976 715 - 28th Street Sacramento, CA 95816 May 3, 1976 View looking east toward several arsenal buildings constructed in the 1930's: these have now been converted to industrial use. (Photos S-21, S-22, S-23, S-24 and S-25 form a panorama) Photo S-23



BENICIA ARSENAL (general environment) Benicia, California Lolare Co

Photo by
Aaron A. Gallup
715 - 28th Street
Sacramento, CA 95816
May 3, 1976

Photo S-24

View looking southeast toward relatively modern buildings constructed for arsenal and industrial purposes. Modern reservoir and freeway appear at left of photo. (Photos S-21, S-22, S-23, S-24 and S-25 form a panorama)



BENICIA ARSENAL (general environment)
Benicia, California folano Co.

Photo by
Aaron A. Gallup
715 - 28th Street, Sacramento, CA 95816


715 - 20th Street, Sacramento, CA 95010
May 3, 1976

View looking south from vicinity of Building 1, showing reservoir and freeway. Photos S-21, S-22, S-23, S-24 and S-25

Photos S-21, S-22, S-23, S-24 and S-25 form a panorama.

Photo S-25

1976 NOV 7 1976




BENICIA ARSENAL (Building 1 setting)
Benicia, California Solano- Co

Photo by
Aaron A. Gallup
715 - 28th Street, Sacramento, CA 95816

May 3, 1976

View looking northwest toward Building l.
World War II buildings converted to
industrial uses appear in front of Building

1.




BENICIA ARSENAL (1930's arsenal buildings)
Benicia, California Loleno to

Photo by
Aaron A. Gallup
715 - 28 Street, Sacramento, CA 95816

May 3, 1976

Wiew looking north toward arsenal building

View looking north toward arsenal buildings constructed in the 1930's. They are now housing industrial functions.



BENICIA ARSENAL (freeway) BENICIA, CA Lolano Co. Photo by Aaron A. Gallup 715 - 28th Street, Sacramento, CA 95816 May 3, 1976 View looking north toward freeway overpass in central part of arsenal. Cluster of World War II arsenal buildings, now modified for industrial uses, appears at left of photo beyond freeway. Photo S-28



BENICIA ARSENAL (general environment)
Benicia, California Lolano Cor

Photo by
Aaron A. Gallup
715 - 28th Street, Sacramento, CA 95816

May 3, 1976

Photo S-29

View looking east showing freeway bridge and auto storage lots in central part of arsenal.



BENICIA ARSENAL (general environment) Benicia, California Solaw Co. Photo by Aaron A. Gallup 715 - 28th Street, Sacramento, CA 95816

May 3, 1976

Photo S-30

View looking southeast toward wooded hill which is location of Clock Tower building. Automobile storage lots in foreground; freeway bridge in distance.

NOV 7 19


SEP 7 1976



Benicia, California Soleno Co Photo by Aaron A. Gallup 715 - 28th Street, Sacramento, CA 95816 May 3, 1976 SEP 7 1976 View looking north across freeway and reservoir toward Building 1. Building 1 can be seen in upper center of photo. Photo S-31

BENICIA ARSENAL (general environment)

1976



BENICIA ARSENAL (general environment) Benicia, California Lolano Co. Photo by

Aaron A. Gallup 715 - 28th Street, Sacramento, CA 95816 May 3, 1976

View looking northeast across freeway and reservoir toward camel barns, the roofs of which are barely visible at center of photo beyond reservoir. SEP 7 1976



BENICIA ARSENAL (cemetery)
Benicia, Callifornia Lolano Co.
Photo by

Aaron A. Gallup

Photo S-33

715 - 28th Street, Sacramento, CA 95816

May 3, 1976

SEP 7 1976

View looking southwest toward cemetery, which is located within the grove of trees in the center of the photo. Freeway runs behind the cemetery; new pipeline can be seen in front of cemetery.



BENICIA ARSENAL (Cemetery)
Benicia, California Lolano- Co.
Photo by

Aaron A. Gallup 715 - 28th Street, Sacramento, CA 95816 May 3, 1976 CFP 7 1976

View looking southwest toward cemetery. New pipeline crosses over entrance to cemetery.



```
Benicia, California Solano Co
Photo by
  Aaron A. Gallup
  715 - 28th Street, Sacramento, CA 95816
May 3, 1976
View looking north within cemetery.
                            SEP 7 1976
Photo S-35
```

BENICIA ARSENAL (Cemetery)



Photo by Aaron A. Gallup 715 - 28th Street, Sacramento, CA 95816 May 3, 1976 SEP 7 1976 View looking southwest showing cemetery in

BENICIA ARSENAL (cemetery)

Benicia, California Solano Co

center, freeway at rear, and structure supporting pipeline in foreground.





BENICIA ARSENAL (general environment)
Benicia, California Lolano: Co

Photo by

Aaron A. Gallup

715 - 28th Street, Sacramento, CA 95816 May 3, 1976 NOV 7 1976

View looking west from vicinity of Building 45, showing World War II buildings which have been modified for present industrial purposes. Edge of Building 45 can be seen at left.



BENICIA ARSENAL (Buildings 56 and 57) Benicia, California Islano Co. SEP 7 1976 Photo by Aaron A. Gallup 715 - 28th Street, Sacramento, CA 95816 May 3, 1976 View looking southeast showing general environment of Buildings 55, 56 and 57. Buildings 56 and 57 can be seen at right of photo; World War II arsenal buildings converted to present industrial uses can be seen at left. Photo S-38



BENICIA ARSENAL (Buildings 47 and 63) Benicia, California Solano Co.

Photo by
Aaron A. Gallup
715 - 28th Street, Sacramento, CA 95816
May 3, 1976

SEP 7 1976

View looking northwest showing Building 47 at upper center of photo. Building 63, constructed in 1917, is shown at right of photo. Other buildings shown are relatively modern arsenal buildings which have been recently converted to industrial uses.

Photo S-39



```
BENICIA ARSENAL (Buildings 48 and 63)
Benicia, California Lolano Po
Photo by
  Aaron A. Gallup
  715 - 28th Street, Sacramento, CA 95816
May 3, 1976
   View looking north showing Building 63 (1917)
   at left and Building 48 (1911) at right.
   Photo S-40
                               SEP 7 1976
                                NOV 7 1976
```