RET 1024 0018 VED 2280 10%

NOV 29 2013

National Register of Historic Places Registration Form

This form is for use in nominating or requesting determinations for individual properties and districts. See instructions in National Register Bulletin, How to Complete the National Register of Historic Places Registration Form. If any item does not apply to the property being documented, enter "N/A" for "not applicable." For functions, architectural classification, materials, and areas of significance, enter only categories and subcategories from the instructions. Place additional certification comments, entries, and narrative items on continuation sheets if needed (NPS Form 10-900a).

instructions. Place additional certification comments, entries, and narrative	items on continuation sneets if he	eeded (NP	5 Form 10-900aj.
1. Name of Property			
Historic name Norman School			
Other names/site number N/A			-
Name of related Multiple Property Listing Historic Resources of	the Kansas City, Missouri Sc	chool Dis	trict Pre-1970
2. Location			
Street & number 3514 Jefferson Street (3521 Summit Street)		N/A	not for publication
City or town Kansas City		N/A	vicinity
State Missouri Code MO County Jackson	Code 095	Zip co	de <u>64111</u>
3. State/Federal Agency Certification			
As the designated authority under the National Historic Preserv	ation Act as amended		a a
I hereby certify that this X nomination request for determined registering properties in the National Register of Historic Plance	mination of eligibility meets the		
requirements set forth in 36 CFR Part 60.			
In my opinion, the property X meets does not meet the property be considered significant at the following level(s) of s		recomm	end that this
national statewideX_local			
Applicable National Register Criteria: A B	<u>x</u> c <u>_</u> D		
Marka Mile	Nov 25, 201.	3	
Signature of certifying official/Title Mark A. Miles, Deputy SHPO	Date		
Missouri Department of Natural Resources State or Federal agency/bureau or Tribal Government			
P-1-172	autodo		
In my opinion, the property meets does not meet the National Register	criteria.		
Signature of commenting official	Date		
Title State or Fede	eral agency/bureau or Tribal Government	nent	
4. National Park Service Certification			
I hereby certify that this property is:			
entered in the National Register	determined eligible for the N	ational Boo	nictor
entered in the National Register	determined eligible for the N		jistei
determined not eligible for the National Register	removed from the National	Register	
other (explain:) Replace of the replain of the replace of the rep	1.15.14	Į.	
Signature of the Keeper	Date of Action		
37			

National Park Service / National Register of Historic Places Registration Form OMB No. 1024-0018

Norman School Name of Property		Jackson Co County a	ounty, Missouri and State	
5. Classification				
Ownership of Property (Check as many boxes as apply.)	Category of Property (Check only one box.)	Number of Res (Do not include prev	ources within Prope	erty he count.)
x private public - Local public - State public - Federal	X building(s) district site structure object	1 Number of conflisted in the Na	Noncontributing 0 0 tributing resources tional Register	buildings sites structures objects Total
			N/A	
6. Function or Use				
Historic Functions (Enter categories from instructions.)		Current Function (Enter categories from		
EDUCATION: School		VACANT/ NOT	N USE	4
		34 /		
8	8			
7. Description				
Architectural Classification (Enter categories from instructions.)		Materials (Enter categories fro	m instructions.)	
LATE 19 TH AND 20 TH CENTUR	RY REVIVALS:			
Jacobethan Revival		foundation: S	TONE	-
		walls: STONE		
		roof: ASPHAL	т.	
		other:		
		×		-

NARRATIVE DESCRIPTION ON CONTINUTATION PAGES

United States Department of the Interior NPS Form 10-900

National Park Service / National Register of Historic Places Registration Form OMB No. 1024-0018

Norman School Jackson County, Missouri Name of Property County and State 8. Statement of Significance Applicable National Register Criteria Areas of Significance (Mark "x" in one or more boxes for the criteria qualifying the property for National Register listing.) ARCHITECTURE Property is associated with events that have made a significant contribution to the broad patterns of our history. Property is associated with the lives of persons significant in our past. Property embodies the distinctive characteristics **Period of Significance** of a type, period, or method of construction or represents the work of a master, or possesses high 1906 artistic values, or represents a significant and distinguishable entity whose components lack 1911 individual distinction. Property has yielded, or is likely to yield, information Significant Dates important in prehistory or history. 1906 Criteria Considerations 1911 (Mark "x" in all the boxes that apply.) Property is: Significant Person (Complete only if Criterion B is marked above.) Owned by a religious institution or used for religious purposes. N/A **Cultural Affiliation** removed from its original location. N/A C a birthplace or grave. Architect/Builder D a cemetery. Smith, Charles A. (Architect) a reconstructed building, object, or structure. a commemorative property. less than 50 years old or achieving significance within the past 50 years. X STATEMENT OF SIGNIFICANCE ON CONTINUTATION PAGES 9. Major Bibliographical References Bibliography (Cite the books, articles, and other sources used in preparing this form.) Previous documentation on file (NPS): Primary location of additional data:

preliminary determination of individual listing (36 CFR 67 has been requested)

previously listed in the National Register

previously determined eligible by the National Register designated a National Historic Landmark

recorded by Historic American Buildings Survey #

recorded by Historic American Engineering Record # recorded by Historic American Landscape Survey #

Historic Resources Survey Number (if assigned):

X State Historic Preservation Office

Other State agency

Federal agency

Local government

University

Other Name of repository:

Missouri Valley Special Collections,

Kansas City Public Library

United States Department of the Interior NPS Form 10-900

National Park Service / National Register of Historic Places Registration Form OMB No. 1024-0018

Norman School Name of Property			2	Jackson County, N County and State	
10. Geographical [Data				
Acreage of Propert	y <u>1.6</u>				
Latitude/Longitude Datum if other than \((enter coordinates to	NGS84:				
1 39.063893	-94.594363	3			
Latitude:	Longitude:		Latitude:	Longitude:	
2		4		<u> </u>	
Latitude:	Longitude:		Latitude:	Longitude:	
Place additional UTM refNAD 1927 1Zone Easting	or NAD 1		3 Zone	Easting	Northing
	Horamig			Labing	Trotuing
Zone Easting	Northing		4 Zone	Easting	Northing
ant territoria en esperante de la companya de la c	escription (On continuation sh		et)		
name/title Elizabe	th Rosin, Principal; Laur	en Rieke	e, Historic Preserv	ration Specialist	· · · · · · · · · · · · · · · · · · ·
organization Rosin	Preservation			date Septemb	per 2013

Additional Documentation

city or town Kansas City

Submit the following items with the completed form:

lauren@rosinpreservation.com

street & number 215 W. 18th Street #150

· Maps:

e-mail

- A USGS map (7.5 or 15 minute series) indicating the property's location.
- A Sketch map for historic districts and properties having large acreage or numerous resources. Key all photographs to this map.

telephone 816-472-4950

MO

zip code 64108

- Continuation Sheets
- Photographs
- Owner Name and Contact Information
- Additional items: (Check with the SHPO or FPO for any additional items.)

Paperwork Reduction Act Statement: This information is being collected for applications to the National Register of Historic Places to nominate properties for listing or determine eligibility for listing, to list properties, and to amend existing listings. Response to this request is required to obtain a benefit in accordance with the National Historic Preservation Act, as amended (16 U.S.C.460 et seq.).

Estimated Burden Statement: Public reporting burden for this form is estimated to average 18 hours per response including time for reviewing instructions, gathering and maintaining data, and completing and reviewing the form. Direct comments regarding this burden estimate or any aspect of this form to the Office of Planning and Performance Management. U.S. Dept. of the Interior, 1849 C. Street, NW, Washington, DC.

United States Department of the	Interior
NPS Form 10-900	

Norman School

Name of Property

National Park Service / National Register of Historic Places Registration Form OMB No. 1024-0018

Jackson County, Missouri County and State

Photographs

Submit clear and descriptive photographs. The size of each image must be 1600x1200 pixels (minimum), 3000x2000 preferred, at 300 ppi (pixels per inch) or larger. Key all photographs to the sketch map. Each photograph must be numbered and that number must correspond to the photograph number on the photo log. For simplicity, the name of the photographer, photo date, etc. may be listed once on the photograph log and doesn't need to be labeled on every photograph.

Photo Log:

Name of Property:	Norman School
City or Vicinity:	Kansas City
County: Jackson	State: MO
Photographer:	Brad Finch, F-Stop Photography
Date Photographed:	July 7, 2013

Description of Photograph(s) and number, include description of view indicating direction of camera:

- 1 of 12: Southeast corner; view northwest.
- 2 of 12: East elevation; view west.
- 3 of 12: Rear (north) elevation; view south.
- 4 of 12: West elevation; view southeast.
- 5 of 12: Norman school and property from Summit Street; view northeast.
- 6 of 12: Former playground in front of school; view northeast.
- 7 of 12: Main entrance on south elevation; view north.
- 8 of 12: Detail of historic windows on east elevation; view west.
- 9 of 12: Main stair from basement to first floor; view northeast.
- 10 of 12: Typical classroom; first floor, view southwest.
- 11 of 12: Typical cloakroom; second floor, view south.
- 12 of 12: Detail of door frame; second floor, view northwest.

Norman School

Name of Property

Jackson County, Missouri

County and State

Figure Log:

Include figures on continuation pages at the end of the nomination.

- Figure 1. Site Map, ArcGIS 2013
- Figure 2. Contextual Map, ArcGIS 2013
- Figure 3. Photo Map of current floor plan (Exterior).
- Figure 4. Photo Map current floor plan (First Floor).
- Figure 5. Photo Map current floor plan (Second Floor).
- Figure 6. Historic Plans- 1st and 2nd floors of 1906 west wing. Source: Kansas City Public School Archives.
- Figure 7. Historic Plans- North elevation of 1906 west wing. Source: Kansas City Public School Archives.
- Figure 8. Historic Plans- West and East Elevation of 1906 west wing. Source: Kansas City Public School Archives.
- Figure 9. Historic Plans- Site plan, 1926. Source: Kansas City Public School Archives.
- Figure 10. Historic Plans- Basement plan with 1911 addition. Source: Kansas City Public School Archives.
- Figure 11. Historic Plans- Plan of 1911 addition. Source: Kansas City Public School Archives.
- Figure 12. Historic Plans- South and north elevations of 1911 addition. Source: Kansas City Public School Archives.
- Figure 13. Photograph, original school with only center and west wings, c. 1906. Source: Missouri Valley Special Collections, Kansas City Public Library, Kansas City, Missouri.
- Figure 14. Photograph, main elevation of Norman School, 1915. Source: Missouri Valley Special Collections, Kansas City Public Library, Kansas City, Missouri.
- Figure 15. Postcard of Norman School, n.d. Source: Missouri Valley Special Collections, Kansas City Public Library, Kansas City, Missouri.

National Register of Historic Places Continuation Sheet

Section	number	7	Page _	1
			. ~9~ _	

Norman School	
Name of Property	***************************************
Jackson County, Missouri County and State	
	Kansas City, Missouri School
District Pre-1970	***
Name of multiple listing (if	applicable)

OMB No. 1024-001

SUMMARY

The Norman School is located at 3514 Jefferson Street on a slight hill in the residential Valentine neighborhood, in the heart of Midtown, Kansas City, Jackson County, Missouri. The building stands at the north end of the 1.6 acre property, facing south toward a large semi-circular paved playground. It was constructed in two phases in 1906 and 1911. The two-story building has a rectangular plan with a onestory block extending from the north elevation. Projecting pavilions at the center and end bays of the building create the symmetrical five-part plan characteristic of the Elementary School sub-type of Early Twentieth Century/ Progressive Era School property type outlined in the Multiple Property Documentation Form (MPDF) "Historic Resources of the Kansas City, Missouri School District Pre 1970." The building stands on a limestone foundation and is capped with a flat roof. It features rusticated limestone cladding, accented by dressed limestone. The standardized form of the building is enhanced by applied Jacobethen Revival elements, including masonry cladding, shaped gables, strapwork ornament, and crenelated parapets. Stone details consist of quoining around the window openings, dentils below the projecting cornice at the parapet, and curvilinear carved limestone ornamentation at the parapet. The interiors retain the original layout and features designed to improve ventilation and safety in public schools, including wide corridors, mechanical ventilation systems, and large open transoms above the doors.

ELABORATION

Setting

The Norman School is located at 3514 Jefferson Street in Kansas City, Missouri. The 1.6 acre property encompasses two lots, listed as 3514 Jefferson Street and 3521 Summit Street. The lots are bounded by Jefferson Street on the east, 36th Street on the south, Summit Street (Southwest Trafficway) on the west, and single-family residences on the north. The surrounding neighborhood is comprised of single family homes with a commercial area along Broadway three blocks east of the property.

The property sits on a slight hill, enhancing its prominence over the surrounding Valentine neighborhood. A limestone retaining wall extends the length of the west and north boundaries of the property. Public sidewalks span the east, west, and south boundaries and a gravel alley runs along the north side. Concrete stairs with historic limestone cheek walls are located at the southeast, southwest, and northwest corners (*Photo 5*). Similar concrete stairs along the east side of the school access concrete sidewalks that lead to each of the entrances.

A semicircular concrete retaining wall in front of the building arcs north from the southwest to the southeast corners of the lot, defining the playground area, which is paved with asphalt (*Photo 6*). Concrete sidewalks lined with mature trees curve around this area and lead to the main entrance. The ground immediately surrounding the building is paved with brick and asphalt. Additional trees line the south boundary and the west and north sides of the school.

National Register of Historic Places Continuation Sheet

Section number 7 Page 2

Norman School	
Name of Property	
Jackson County, Missou	ri
County and State	
	Kansas City, Missouri School
District Pre-1970	
Name of multiple listing (if applicable)

OMB No. 1024-001

Exterior

The two story building faces south and has a rectangular plan with bilateral symmetry (*Photo 1*). It was constructed in two planned phases, in 1906 and 1911. The phases have nearly identical form, materials and details, creating one unified building. Projecting pavilions are located at the center and end blocks, creating a five-part plan characteristic of Progressive Era schools. The three west blocks comprise the 1906 building and the two east blocks comprise the 1911 addition (*Figure 3*). A small one-story wing with a raised basement constructed in 1906 protrudes north from the center of the rear (north) elevation (*Photo 3*). The building stands on a limestone foundation with a raised basement and is capped with a flat asphalt roof. The primary cladding is rusticated limestone blocks of varying sizes, with dressed limestone accents. Two beige brick chimneys centrally located near the back of the building rise approximately two stories above the flat roof. Both feature simple limestone molding and the west chimney has a gable roof cap of corrugated metal.

The south elevation is divided into five blocks. The first, westernmost block (1906) projects slightly from the main façade. It has three bays in the raised basement level, two bays in the upper two stories, and terminates in a shaped gabled parapet. An oculus window set in a stone surround pierces the gable. Wood muntins form a hexagram in the window. See below for further description of the basement and upper-story windows that are typical throughout the building. The second block from the west (1906) has four bays filled with single openings. A straight parapet ornamented with stone strapwork caps this block. Below the parapet is a slightly projecting cornice with dentil molding. The center, third block (1906) projects slightly from the main façade (*Photo 7*). It contains three bays with the main entrance at the center. The central bay has tripartite windows at each story and terminates in a shaped gable parapet. A short tripartite window adorned with curvilinear ornament pierces the gable. The outer bays project slightly and have a single opening at each story. They terminate in a stepped gable parapet pierced with a small rectangular window.

The main entrance is located in a two-story projection in this block (1906). The first story is clad in bands of rusticated limestone alternating with bands of dressed limestone. The dressed bands connect to the dressed limestone frame of the main entrance. A stone segmental arch hood with decorative brackets frames the paired wood panel doors with six-light windows, sidelights, and arched transoms. The second story of this projection features a tripartite window with historic one-over-one wood windows. The single opening on either side of the window contains a steel grid originally designed as a vent but now infilled with plywood. A small cornice with dentil molding runs below the base of the windows, while another small cornice with curved brackets runs above. A small parapet mimics the larger one above, with the same shaped gable and curvilinear ornament.

Similar to the second block, the fourth block (1911) has four bays filled with single openings. A straight parapet ornamented with stone strapwork caps this block. Below the parapet is a slightly projecting cornice with dentil molding. Like the first block, the fifth block (1911) projects slightly from the main façade. It has two bays and terminates in a shaped gabled parapet. It features the same oculus window and hexagram muntins. A stringcourse located at the top of the second floor windows and a water table above the basement windows, both of dressed limestone, continues across the entire south elevation.

National Register of Historic Places Continuation Sheet

Cochon nambor _1 ragec	Section num	ber _7_	Page_	3
------------------------	-------------	---------	-------	---

Norman School	
Name of Property Jackson County, Missouri	
County and State Historic Resources of the Kansas Ci District Pre-1970	ty, Missouri School

OMB No. 1024-001

The west elevation (1906) (*Photo 4*) and east elevation (1911) (*Photo 2*) are identical. They have bilateral symmetry and are divided into three blocks. The north and south blocks contain four bays with a single opening in each. A straight parapet ornamented with stone strapwork caps each block. Below the parapet is a slightly projecting cornice with dentil molding. The center block projects slightly from the main façade. It has one bay with an entrance at the first story and paired openings above. It terminates in a shaped gable parapet with dressed limestone ornament. Dressed limestone quoins surround the recessed entrance. Paired wood doors between the glazed sidelights match those on the front of the building. "Norman School" is inscribed in the lintel above the entrance.

The north elevation is divided into five blocks (*Photo 3*). Fenestration, ornament and massing are identical to the south elevation with the exception of the center block. The center block connects to a one story wing with a flat roof and a crenellated parapet. The wing connects to the basement and first story of the main building. The raised basement contains the sunken boiler room. The wide rectangular wing has walls that angle inward to connect back to the main building. Single bays with narrow windows at each story of the main building flank the connector. Three windows pierce the east elevation of the wing. A plywood-covered entrance and window at the basement level provide access to the boiler room. The metal door of the historic coal chute is extant. The west elevation has two windows and an entrance at the upper story. Although the entrance is covered with plywood, it is accessed via a metal staircase with metal rail. Rusticated stone fills two window-sized openings in the basement level. The third opening contains a metal vent. The north elevation of the wing contains no openings.

Fenestration throughout the building consists of tall, narrow single openings on the first and second floors (*Photo 8*). Openings have dressed limestone frames with large lintels and quoins. Historic double-hung wood windows have a unique configuration of lights that give the appearance of three separate sashes. Three lights with vertical muntins divide the upper third of the top sash, while the lower two-thirds and bottom sash each have a single light. Newer wood sashes with six-lights replaced some of the lower sashes. Several windows have removable air conditioning units. Basement openings are shorter, single openings but still have dressed stone quoins and sills. The dressed stone water table serves as the lintel for the basement windows. They have historic three-over-three wood windows. Some basement openings are covered with plywood or infilled with rusticated limestone or louvered vents.

Interior

The 1906 and 1911 sections connect seamlessly on the interior as well as the exterior. Interior finishes and the configuration of corridors and classrooms are identical in each section. The building has eight classrooms on each floor arranged around a double loaded corridor that runs east-west through the center of the building. Doors and arched openings along the corridor access classrooms and adjacent cloakrooms. The exterior entrances on the south, east, and west open into vestibules in the raised basement. The vestibules have glazed brick walls and terrazzo floors with a Greek key or geometric pattern in the tile along the perimeter. Paired openings lead from the vestibules to stair halls. Historic wood frames with wide sidelights (east and west vestibules) and transoms (south vestibule) contain the dark wood panel doors with glazing.

OMB No. 1024-001

National Register of Historic Places Continuation Sheet Name of Property Jackson County, Missouri

County and State

Norman School

Historic Resources of the Kansas City, Missouri School District Pre-1970

Name of multiple listing (if applicable)

Section number 7 Page 4

The building contains three historic staircases. A straight staircase at the center of the south elevation rises from the basement to the first floor and remains open (*Photo 9*). U-shaped stairs at the east and west ends of the corridor rise from the basement to the second floor. The steel frame staircases have decorative newel posts, spindle balusters, and wood railing caps. Non-historic metal-framed partially glazed partitions with paired doors separate the stair halls at the east and west ends from the corridor for fire-safety purposes. The classroom doors within the stair halls were replaced with metal fire doors as well.

A short staircase rises from the first-story corridor at the center stair to a small office above the main entrance. The office has large interior windows that overlook the corridor and a wood panel door with a single light and a transom. Located across from the main office, a wood and glass partition with paired doors leads to the assembly room on the upper story of the north wing. The room features two built-in cabinets on either side of the short hallway that leads from the entrance to where the walls angle outwards and the room widens. Large windows line two walls of the assembly room.

The corridors have wood floors, plaster walls, and acoustical tile adhered to the ceiling between the beams. The corridors feature simple wood base, chair rail, and, occasionally, painted crown molding. Pilasters with egg-and-dart capitals project slightly from the walls below the beams. Classroom and cloakroom entrances retain their historic wood casings, wood paneled and glazed doors, and operable glazed transoms. Arched openings at the east and west ends of the second-story corridors lead to small nooks containing two doors. One door accesses the classroom while the other door accesses the cloakroom.

Most classrooms and offices have wood floors with simple wood base trim. Cloakrooms and some classrooms have non-historic VCT or asbestos tile floors. Walls and ceilings are plaster, though most spaces have dropped ceilings with a grid of lay-in acoustical tiles. Wood casework lines the wall under the windows in the classrooms. Built-in cabinets are recessed into the wall. Wood-framed chalkboards cover most of the walls in the classrooms (*Photo 10*). The wood chair rail continues around the room at the level of the wood chalk rail at the chalkboard. Cloakrooms adjacent to each of the classrooms have dark wood wainscoting (*Photo 11*). The building retains many of the historic five-panel wood doors between classrooms and cloakrooms.

Windows have simple wood frames and deep sills. Wood panel doors with a single light and large transom access classrooms, the assembly room, and office, while wood panel doors access the cloakrooms. All are framed with simple wood trim (*Photo 12*). The majority of the lighting is non-historic pendant and fluorescent fixtures, through some historic pendants with opaque glass shades are extant. Some rooms have historic wall-mounted porcelain sinks, and one room features a more decorative marble sink with turned metal legs.

Basement rooms are partially unfinished, with concrete floors, painted brick or limestone walls, and plaster or acoustical tile ceilings. The basement also contains the original large lavatories. These rooms have concrete floors, glazed brick wainscot, and wood partitions between the fixtures.

National Register of Historic Places Continuation Sheet

Section number 7 Page 5

Norman So	hool
Name of Pr	pperty
	unty, Missouri
County and	State
	ources of the Kansas City, Missouri School
District Pre-	
Name of mu	Itiple listing (if applicable)

OMB No. 1024-001

INTEGRITY

The Norman School retains most of its character-defining features and displays excellent integrity in accordance with the registration requirements of the MPDF. It retains its original form, massing, and exterior materials; contains an interior assembly room and original configuration of classrooms and corridors; and features original fenestration patterns. Still in its original location and setting atop a small hill in the residential Valentine neighborhood, the school stands before a wide, open playground representative of the era. The materials, workmanship and design of the original five-part plan with native limestone exterior, historic wood windows, and paired doors are extant. Following basic tenets of the Jacobethan Revival style, the school features contrasting dressed and rusticated stone, strapwork ornament at the parapet, and shaped gables. It retains interior finishes and the original plan reflective of Progressive Era schools, including the mechanical ventilation systems, wide, double-loaded corridor, and wood doors with large, operable transoms. The building has endured very few alterations and updates in its one-hundred-year history. The only alterations are the inclusion of small bathrooms on the upper floors, the installation of metal fire break walls near the staircases, and updates to some classroom finishes and MEP systems. The bathroom fixtures in the basement were removed at an unknown date. The school retains the feeling of and association with the educational philosophies that defined the architecture of the Progressive Era of the Kansas City School District.

NPS Form 10-900
United States Department of the Interior
National Park Service

Section number 8 Page 6

Norman School	
Name of Property	
Jackson County, Missouri	
County and State	
Historic Resources of the Kansas City, Missouri Sc	hool
District Pre-1970	
Name of multiple listing (if applicable)	***************************************

OMB No. 1024-001

STATEMENT OF SIGNIFICANCE

The Norman School is locally significant under National Register Criterion C for the area of ARCHITECTURE. It is an intact example of the Elementary School sub-type of the Early Twentieth Century/ Progressive Era School property type as outlined in the MPDF "Historic Resources of the Kansas City Missouri School District Pre-1970" (MPDF). Construction of the two-story building occurred in two planned phases, beginning with the center, west, and north wings in 1906 and ending with the east wing in 1911, Charles A. Smith, architect for the Kansas City School Board from 1898 to 1936, utilized his standard five-part plan for the building that exemplified the newest technologies and safety concerns highlighted during the Progressive Era. Typical of Progressive Era schools, a dense residential community surrounds the property; the primary elevation faces the playground on the large, open lot; and the building displays distinctive Jacobethan Revival details, fenestration, and materials as applied to the standardized building form. The Norman School retains its original five-part form, limestone exterior; fenestration patterns with tall, narrow openings; and interior configuration. The overall plan of the school, with wide, double-loaded corridors, specific classrooms spaces and assembly room, and mechanical ventilation systems, addressed the safety and health concerns that shaped school buildings during the Progressive Era. The Norman School retains nearly all of its historic interior and exterior features, clearly representing its historic function and property type as a public grade school built in the early twentieth century. The unique features of the Norman School, compared with similar schools in the district, include the earliest exclusive use of local limestone as an exterior cladding and the retention of the building's original five-part plan without the construction of a later gymnasium and auditorium addition. The period of significance for this property is 1906 and 1911, the dates of construction for the two building campaigns, as dictated by the MPDF.

ELABORATION

The Kansas City Missouri School District (District) formed in 1867. It guickly expanded with the city limits. The District had constructed or annexed approximately fifty school buildings by 1906, the date of the first phase of Norman School. The city as a whole grew rapidly in the early 1900s with the annexation of Westport and other areas south and east of the original boundaries. These once-rural areas quickly became new residential neighborhoods in need of educational facilities.² The school district likewise grew and experienced its greatest expansion from 1900 to 1932. By 1911, the construction date of the second phase of the building, the District had built approximately twenty-five more schools.³

Paralleling this development of the District was a transition in the educational system, itself, that marked other reforms characteristic of the Progressive Era. New ideas emphasized experiential learning over strict memorization; they introduced new subjects such as art and music, and they encouraged personal interest and individuality among students. The quality of instruction likewise grew, as the District sought to hire teachers who specialized in each of these new areas.4 Children spent a growing number of hours attending school, and consequently, the introduction of several new features into school buildings focused on mounting health and safety concerns.5 Indoor bathing facilities addressed new standards in hygiene

¹ The Paseo Alliance, A History of Paseo High School and the Kansas City Missouri School District, no date, http://paseohighschool.org/paseohighschool/PDF/PaseoHistory.pdf (accessed November 8, 2011).

Elizabeth Rosin and Rachel Nugent, National Register of Historic Places Multiple Property Documentation Form, "Historic Resources of the Kansas City Missouri School District Pre-1970," Kansas City, 2012, E-15.

³ The Paseo Alliance.

⁴ Rosin and Nugent, E-16.

⁵ Ibid, E-17,

NPS Form 10-900)
United States	Department of the Interior
National Park	Service

0 - 4'		•		-
Section	number	8	Page	- /

Norman School	
Name of Property Jackson County, Missouri	
County and State Historic Resources of the Kansas City, Missouri District Pre-1970	School
Name of multiple listing (if applicable)	

OMB No. 1024-001

and sanitation. Improvements in technology encouraged adequate ventilation and fresh air throughout school buildings. Large open playgrounds enriched the overall well-being of the students. Architects of the Kansas City School District studied these ideals and sought ways to incorporate them into new plans for school buildings in the rapidly growing district.

Charles A. Smith, notable architect for the Kansas City School District from 1898 until his retirement in 1936, designed the Norman School. His buildings became a hallmark of the District with their distinct five-part form and characteristic features such as classically inspired details. Over the course of his career as School Board Architect, Smith designed approximately eighty new schools and school additions for the District, using the most modern technologies such as mechanical ventilation systems and reinforced concrete construction. Additionally, the plans could be easily adapted and expanded according to the changing philosophies in education reform. During his employment with the District, Smith utilized variations on a single basic plan, to which he would apply various styles and materials, such as the Jacobethan Revival style at the Norman School.⁶

Early Twentieth Century/Progressive Era Elementary Schools

The Norman School stands as an excellent example of the Elementary School sub-type of the Early Twentieth Century/ Progressive Era School property type as described in the registration requirements in the MPDF. It clearly illustrates the features architect Charles Smith designed specifically to address health and safety issues that were important during the Progressive Era. As distinguished by the MPDF, the Norman School stands as an early, intact example of architect Charles Smith's five-part plan with a symmetrical façade and projecting center entry. The linear plan arranges rooms around a double loaded corridor, while a north wing contains the assembly room and mechanical equipment. As at the Norman School, construction of the standard plan could occur in phases, utilizing the same exterior ornament and materials at each stage to create a single unified building. Smith used this form and floorplan for at least eleven other elementary schools between 1903 and 1913, two of which, Greenwood School at 3711 East 27th Street and Morse School at Charlotte and East 22nd Street, were also constructed in 1906. Norman is the only school of this plan with a stone façade. All of the other schools are primarily brick with stone or terra cotta ornament.

Similar to other schools of the period, the building sits on a small hill overlooking the surrounding residential neighborhood. In front of the building is an open, semi-circular playground that encompasses nearly half of the block. Characteristic of Progressive Era Schools, this area allowed students adequate space for recreation, thus improving the overall health and well-being of the children. Norman's rustic walls of native Kansas City limestone made it unique among Kansas City, Missouri school buildings at the time, as the other schools are clad in wood or brick. Furthermore, the use of heavy stone construction contributes to the school's sense of permanence and stability in the community, another basic tenet of the era. Ornament is primarily reserved for the entrances and parapet. 11

⁶ Rosin and Nugent, E-35.

⁷ Rosin and Nugent, F-48.

⁸ Rosin and Nugent, F-48.

Rosin and Nugent, E-22. The Greenwood School is extant. The Morse School was demolished at an unknown date.

¹⁰ Rosin and Nugent, F-43.

¹¹ Rosin and Nugent, E-28.

NPS Form 10-900	19
United States Departme	ent of the Interior
National Park Service	

Section number 8 Page 8

Norman School	
Name of Property Jackson County, Missouri	
County and State Historic Resources of the Kansas City, Missouri So District Pre-1970	chool
Name of multiple listing (if applicable)	

OMB No. 1024-001

The Norman School's interior contains many of the identifying features of a Progressive Era elementary school that emphasized safety, cleanliness, and ventilation. The historic ventilation system is extant and includes two vertical fresh air plenums that flank the front entrance, as well as vents at the floor level in the classrooms. Wood doors with large, operable transoms line the wide double-loaded corridor on each floor improving the function of the mechanical ventilation system. The corridor doors access classrooms and adjacent narrow cloakrooms. The large open classrooms could accommodate growing enrollment in the developing neighborhood. Tall, narrow windows pierce the perimeter walls in the classrooms to admit abundant light and ventilation. Bathrooms for the student body occupied large rooms in the basement, although the fixtures are no longer extant. The corridor of a Progressive Era elementary school and the fixtures are no longer extant. The identification is provided in the classroom of the mechanical ventilation of the mechanical ventilation system. The corridor doors access classrooms and adjacent narrow cloakrooms. The large open classrooms could accommodate growing enrollment in the developing neighborhood. Tall, narrow windows pierce the perimeter walls in the classrooms to admit abundant light and ventilation. Bathrooms for the student body occupied large rooms in the basement, although the fixtures are no longer extant.

The school also retains many features intended to improve fire safety. The limestone exterior is entirely fireproof; wide open corridors allow for easier evacuation during a fire; and the restrained application of wood trim on the interior minimizes flammable materials. The presence of steel I-beams, iron staircases, and wood floors in the corridors illustrate how earlier construction methods, the height of fire-safety technology at the time, were used in Smith's new building form, prior to the widespread use of reinforced concrete that began just a few years later. These specially designed measures to improve safety, cleanliness, illumination, and ventilation address issues central to the Progressive Era of the Kansas City School District.

As the district continued to expand with the growing city throughout the 1920s, overcrowding became a major issue in Kansas City schools, as it was in public schools throughout the country. To accommodate growing enrollment and recreational activities, Smith began to design many new schools with a stacked gymnasium and auditorium. If this was not feasible, he constructed these facilities as additions to existing schools. Thus, many of the earlier schools in the District, especially those that have floorplans similar to the Norman School, have large additions. The Norman School, however, never received such an addition, and is one of the few schools in the District that still stands with its original 1906-1911 five-part plan that includes only the assembly room on the north elevation.

Jacobethan Revival

The Norman School is an example of restrained Jacobethan Revival architecture as applied to the standardized form of a Kansas City public school. The Jacobethan Revival style is not a true revival; rather, it combines elements from the English architecture of the Jacobean and Elizabethan periods. It developed from the English architectural style of the early 17th century and formed in England around 1830. The style was prevalent in the United States from approximately 1890 to 1915, emerging at a time when revival style architecture was growing in popularity. Pattern books by authors such as Andrew Jackson Downing promoted Jacobethan Revival as an appropriate style for country houses. Houses most often exhibit the style, though architects also used it extensively for educational facilities, as can be seen at the campus at the University of Pennsylvania (1895). The style is not a true revival; rather than th

¹² Rosin and Nugent, E-30.

¹³ Ibid, E-29.

¹⁴ Ibid, E-29.

¹⁵ Ibid, F-44-45.

¹⁶ Marcus Whiffen, American Architecture Since 1780: Guide to the Styles, (Cambridge, Mass: M.I.T. Press, 1969), 179.

¹⁷ Ibid, 181.

National Register of Historic Places Continuation Sheet

Section number	8	Page_	9
		~9~ _	

Norman School

Name of Property
Jackson County, Missouri

County and State
Historic Resources of the Kansas City, Missouri School
District Pre-1970

Name of multiple listing (if applicable)

OMB No. 1024-001

Windows, gables and chimneys define much of the exterior ornament in the Jacobethan Revival Style. The large rectangular windows had multiple lights and transoms. Distinct curved or straight gables rise above the flat or gabled roofline. Tall chimneys with individual shafts for each flue are typically grouped or placed in a line. The primary cladding is usually brick, with details such as window frames, quoins, and parapets distinguished by stone. Tabernacle frames surround entrances, though other classic details are rarely employed. Strapwork, a specific type of ornament that consists of flat scrollwork similar to leather straps, is a unique feature of the style.¹⁸

The character-defining features of the style exhibited at Norman School include gables which rise above roofline, Flemish style or crenellated parapets, and round-arched doorways. Although native limestone is the only material used at the Norman School, as opposed to stone and brick, a combination of rusticated stone and dressed stone achieves the distinction between overall cladding and ornament. Strapwork adorns the parapet, while a variation of the pattern ornaments the gables. Although the building expresses the Jacobethan Revival Style, as in all of Smith's designs, the overall form and function of the building took precedent over its applied style. The restrained version of the style utilized at Norman School reflects the utility and efficiency of design characteristic of other District schools.

Charles Smith designed at least eight other buildings in the Kansas City School District in the Jacobethan Revival style, including Greenwood School at 3711 E. 27th Street (1906) and Faxon School at 3710 Paseo (1911). However, several elements distinguish Norman School from these other buildings. The unique application of limestone cladding was the first of its kind in the District; dressed stone surrounds each window opening; a distinct sash configuration divides the original windows; hexagram glazing fills the openings beneath the gables; and ornamental strapwork, characteristic of the Jacobethan Revival style adorns the parapet. These elements are exclusive to Norman School. They enhance the overall significance of the building as a representation of the Elementary School sub-type of the Early Twentieth Century/ Progressive Era School property type as described in the MPDF.

Property History

Located near the newly platted Valentine Neighborhood, Norman School opened in November of 1901 at Jefferson Street between 35th and 36th Streets. The District named the school for the Superintendent at the time, Joseph Lafayette Norman. He had previously worked as a teacher and served on the Kansas City Board of Education from 1887 to 1904. It initially served first and second grade students, who had previously attended school nearly seventeen blocks away. It was part of the Westport District of the Kansas City School District, annexed on May 12, 1899, that extended from approximately Woodland Avenue to State Line Road, east to west, and 27th Street to 55th Street, north to south.

As with many of the early public schools in Kansas City, the Norman School was constructed in two planned phases. It subsequently expanded as need dictated and funding became available for new classroom space. The 1901 school was a small wood-frame building on the site of the present school. As Kansas City expanded to the southwest and the surrounding Valentine neighborhood developed, enrollment at the school outgrew the existing facilities. Thus, the District authorized construction of a new school building. Beginning in early 1906, while children attended classes in the frame building, the west

¹⁸ Ibid, 178-179.

Section number 8 Page 10

Norman School	
Name of Property Jackson County, Missouri	· ·
County and State Historic Resources of the Kansas City, Missou District Pre-1970	ıri School
Name of multiple listing (if applicable)	

and center wings of the current stone building was completed. 19 (Figures 6-7, 13, 15). The Santa Fe Construction Company constructed the original building for \$54,883.20 On November 5, 1906 the building opened with partial occupancy, but by January of 1907, it operated at full capacity. 21 The new building contained the center entry and the west and north wings for a total of ten classrooms that could hold approximately fifty students in each, plus an office, mechanical room, and boys and girls bathrooms. It was also one of the first school buildings in the city constructed using Missouri limestone. 22

Five years later in 1911, construction of the east wing completed the intended symmetry of the five-part plan.²³ (Figures 10-12, 14). The O. Lea construction company built the eighty-six foot by seventy-two foot addition for a cost of \$30,000.24 It added approximately twelve new rooms, including a domestic science classroom. The new plans also converted some rooms in the original building new uses, including a manual training room and boys' and girls' playrooms.

Like many Kansas City school buildings at this time, Norman School served as more than an elementary school, but as a social center of the community. Such places developed to create a unified community in the increasingly urbanizing city and likewise became the focus of the social life of Kanas Citians. 25 Events included a variety of activities including meetings, lectures, debates and even election booths. At Norman School, teachers and "patrons" organized the events. During the 1912-1913 school year a total of five hundred visitors to the school attended seven meetings that addressed current civic affairs in the city. issues with school enrollment, illustrated lectures, and parent-teacher conferences.²⁶

In addition to their academic work, students of Norman School participated in extra-curricular activities both within the school and around Kansas City, including the Drum Corps and cooking classes. Graduates of Norman School moved on to higher education, and many became leaders in the community. Additionally, 114 former students served the United States during World War I.²⁷

By 1926, enrollment at the Norman School had reached 434, the average size for the Kansas City School District ward schools at the time.²⁸ On the 1909 and 1951 Sanborn maps, a small rectangular two-story dwelling is located at the northeast corner of the property. Historic plans identify this as a janitor's house. A permit from 1959 authorized its demolition.²⁹ The Norman School closed after nearly one-hundred years of services as a result of dwindling student population, but housed offices for the District-sponsored

^{19 &}quot;Norman School History," "Schools - Public - Kansas City - Norman" vertical file, Missouri Valley Special Collections, Kansas City Public Library, Kansas City, Missouri.

[&]quot;Of Rubble and Stone in Part," Kansas City Star, March 18, 2006.

²¹ Title unknown, Kansas City Journal, December 28, 1906, mounted newspaper clippings, "Schools, Public- Norman," Missouri Valley Special Collections, Kansas City Public Library, Kansas City, Missouri.

[&]quot;Of Rubble and Stone in Part," Kansas City Star, March 18, 2006.

²³ City of Kansas City, Historic Preservation Office, Building Permit #10334 (9/11/1911)

²⁵ Kansas City, Missouri Board of Public Welfare, The Social Center in Kansas City, Missouri, (Kansas City, MO: Cline Printing Company, 1913), 3,

Ibid, 11. ²⁷ "Norman School History," "Schools - Public - Kansas City - Norman" vertical file, Missouri Valley Special Collections, Kansas City Public Library, Kansas City, Missouri.

[&]quot;Schools, Public Enrollment, First Day, 1890-1926," Kansas City Times, September 9, 1926, Clippings file, Missouri Valley Special Collections, Kansas City Public Library, Kansas City, Missouri.

City of Kansas City, Historic Preservation Office, Building Permit #60459 (8/7/1959).

NPS Form 10-900	
United States Department of the I	nterior
National Park Service	

Section number 8 Page 11

Norman School	
Name of Property	
Jackson County, Missouri	
County and State	
Historic Resources of the Kansas City, M	issouri School
District Pre-1970	
Name of multiple listing (if applicable)	

OMB No. 1024-001

CONCLUSION

The Norman School is an excellent, intact representation of an Early Twentieth Century/ Progressive Era Elementary school in the Kansas City, Missouri School District. Designed by District architect Charles Smith and constructed in two planned phases in 1906 and 1911, the building illustrates the educational philosophies that characterized school buildings during this period. Specific classroom spaces and original assembly room on the interior, and an open playground on the exterior ensured the overall health and well-being of the students. Wide, double-loaded corridors, mechanical ventilation systems and large expanses of windows addressed concerns for fire safety and proper ventilation. The standard five-part plan has a unique limestone exterior with applied Jacobethan Revival style details. Overall, the Norman School stands much as it did during the initial phases of construction, further enhancing its significance as an Early Twentieth Century/ Progressive Era Elementary school in Kansas City.

[&]quot;Parents as Teachers" program until 2006. A private developer purchased the property in 2009, but it remains vacant.

National Register of Historia Places

National Register of Historic Places Continuation Sheet

Section number 9 and 10 Page 12

Norman School

Name of Property
Jackson County, Missouri

County and State
Historic Resources of the Kansas City, Missouri School
District Pre-1970

Name of multiple listing (if applicable)

OMB No. 1024-001

Bibliography

City of Kansas City, Historic Preservation Office. Building Permit #10334 (9/11/1911)

City of Kansas City, Historic Preservation Office. Building Permit #60459 (8/7/1959).

- Collison, Kevin. "Plan envisions a Norman conquest." Kansas City Star April 3, 2009. "Schools Public Kansas City Norman" vertical file. Missouri Valley Special Collections, Kansas City Public Library, Kansas City, Missouri.
- Kansas City Public School Survey. Landmarks Commission City Development Department, Kansas City, Missouri. October 1989.
- "Norman School History." "Schools Public Kansas City Norman" vertical file. Missouri Valley Special Collections, Kansas City Public Library, Kansas City, Missouri.
- "Of Rubble and Stone in Part," Kansas City Star, March 18, 2006.
- The Paseo Alliance, A History of Paseo High School and the Kansas City Missouri School District, no date, http://paseohighschool.org/paseohighschool/PDF/PaseoHistory.pdf (accessed November 8, 2011).
- (Title unknown), Kansas City Journal, December 28, 1906, mounted newspaper clippings, "Schools, Public-Norman," Missouri Valley Special Collections, Kansas City Public Library, Kansas City, Missouri.
- Kansas City, Missouri Board of Public Welfare. *The Social Center in Kansas City, Missouri*. Kansas City, MO: Cline Printing Company, 1913.
- Rosin, Elizabeth and Rachel Nugent. National Register of Historic Places Multiple Property
 Documentation Form, "Historic Resources of the Kansas City Missouri School District Pre-1970."
 Kansas City, Missouri, 2012.
- Sanborn Map and Publishing Company, Ltd. Sanborn Fire Insurance Map of Kansas City, Missouri. New York: Sanborn Map Company, 1909. Kansas City (Missouri) Library website, http://sanborn.umi.com.proxy.kclibrary.org/cgi-bin/auth.cgi?command=AccessOK&CCSI=121n (accessed November 7, 2011).
- Sanborn Map and Publishing Company, Ltd. Sanborn Fire Insurance Map of Kansas City, Missouri. New York: Sanborn Map Company, 1951. Kansas City (Missouri) Library website, http://sanborn.umi.com.proxy.kclibrary.org/cgi-bin/auth.cgi?command=AccessOK&CCSI=121n (accessed November 7, 2011).
- "Schools, Public Enrollment, First Day, 1890-1926." Kansas City Times, September 9, 1926. Clippings file. Missouri Valley Special Collections, Kansas City Public Library, Kansas City, Missouri.
- Smith, Charles A., Plans for Norman School, 1906. Kansas City Public School Archives.
- Smith, Charles A., Plans for Norman Addition, 1911. Kansas City Public School Archives.

NPS Form 10-900	
United States Dep	partment of the Interior
National Park Ser	vice

Section number 9 and 10 Page 13

Norman School	*
Name of Property Jackson County, Missouri	
County and State Historic Resources of the Kansas City, N District Pre-1970	lissouri School
Name of multiple listing (if applicable)	

OMB No. 1024-001

Whiffen, Marcus. American Architecture Since 1780: Guide to the Styles. Cambridge, Mass: M.I.T. Press, 1969.

Verbal Boundary Description

The Norman School is located in two tracts at 3514 Jefferson Street and 3521 Summit Street (Southwest Trafficway). Tract one is in Section 19, Township 49, Range 33 of the part defined as follows: beginning on the west line of Jefferson Street at the north line of said section, thence two hundred ninety-seven feet thence west to the east line at Summit Street thence north to the north line of said section then east to the point of beginning. Tract two is in Section 18, Township 49, Range 33 in the southeast quarter of the southeast quarter in the west half of south two acres east of Summit Street and West of Jefferson Street.

Boundary Justification

The boundary of the nomination includes the parcel of land historically associated with the resource.

Section number Figures Page 14

Norman School

Name of Property Jackson County, Missouri

County and State

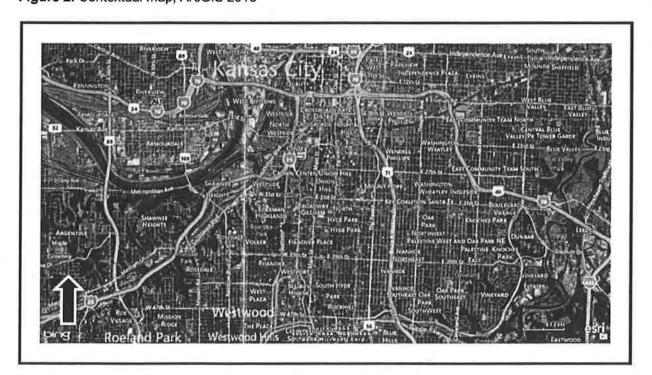
Historic Resources of the Kansas City, Missouri School District Pre-1970

Name of multiple listing (if applicable)

Figure 1. Site map, ArcGIS 2013

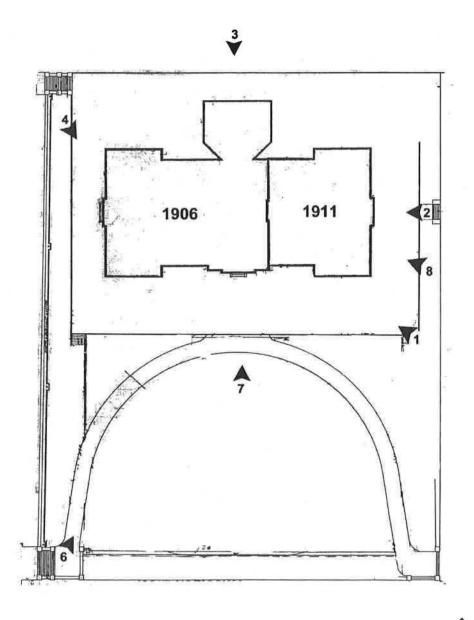


Figure 2. Contextual map, ArcGIS 2013



Norman School	
Name of Property Jackson County, Missouri	
County and State Historic Resources of the Kansa District Pre-1970	s City, Missouri School
Name of multiple listing (if applic	able)

Figure 3. Photo Map (Exterior). Historic plans identical to current plans.







Norman School
Name of Property
lackson County, Missouri
County and State
Historic Resources of the Kansas City, Missouri School
District Pre-1970
Name of multiple listing (if applicable)

Figure 4. Photo Map (First Floor). Historic plans identical to current plans.

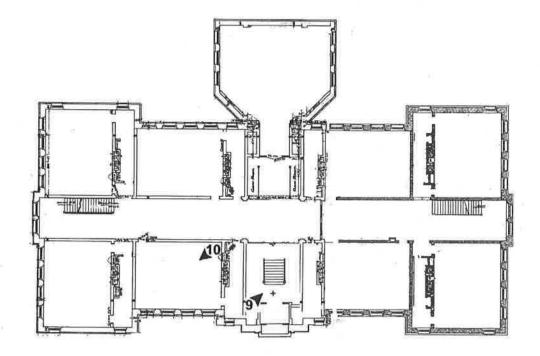
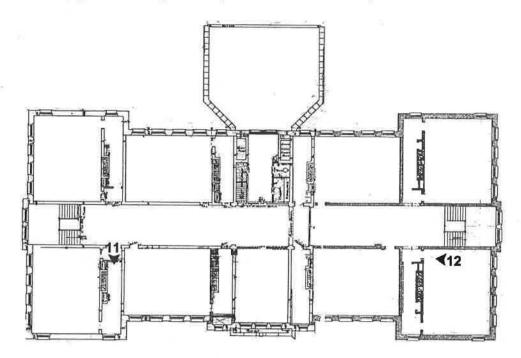


Figure 5. Photo Map (Second Floor). Historic plans identical to current plans.



Norman School	
Name of Property Jackson County, Miss	ouri
County and State Historic Resources of District Pre-1970	the Kansas City, Missouri School
Name of multiple listing	g (if applicable)

Figure 6. Historic Plans- 1st and 2nd floors of 1906 west wing. Source: Kansas City Public School Archives.

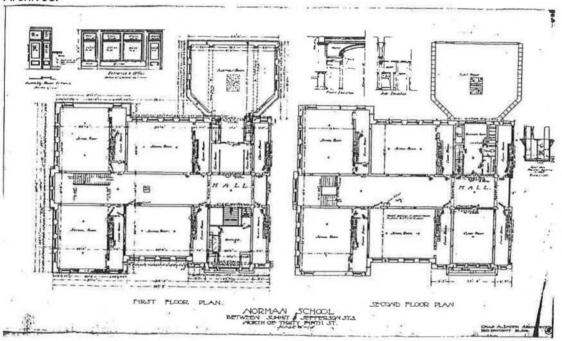



Figure 7. Historic Plans- North elevation of 1906 west wing. Source: Kansas City Public School Archives.



Section number <u>Figures</u> Page <u>18</u>

N	orman School
	ame of Property
-	ackson County, Missouri
	ounty and State istoric Resources of the Kansas City, Missouri School
	istrict Pre-1970
N	ame of multiple listing (if applicable)

Figure 8. Historic Plans- West and East Elevation of 1906 west wing. Source: Kansas City Public School Archives.

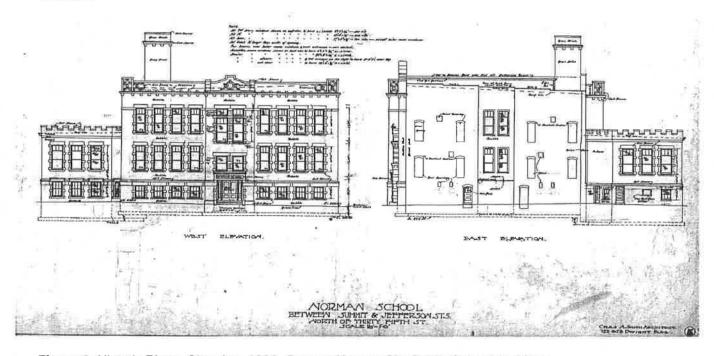
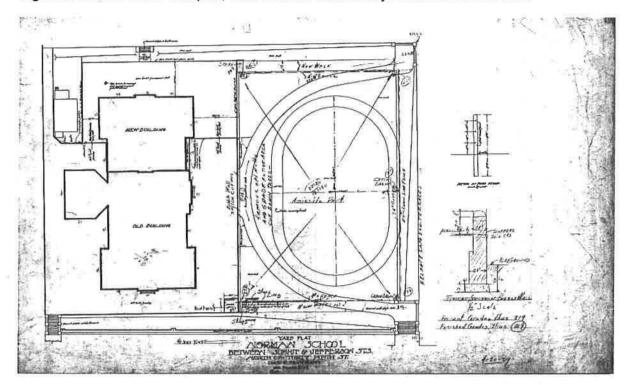


Figure 9. Historic Plans- Site plan, 1926. Source: Kansas City Public School Archives.



Section number Figures Page 19

Norman School
Name of Property
Jackson County, Missouri
County and State
Historic Resources of the Kansas City, Missouri School
District Pre-1970
Name of multiple listing (if applicable)

Figure 10. Historic Plans- Basement plan with 1911 addition. Source: Kansas City Public School Archives.

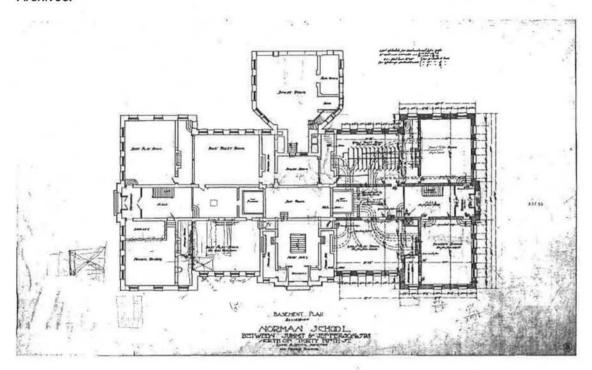
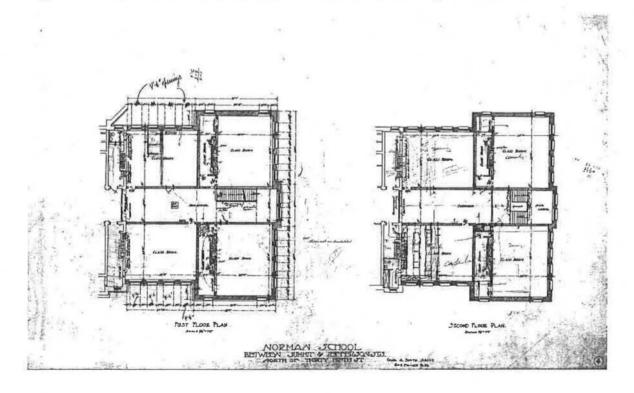


Figure 11. Historic Plans- Plan of 1911 addition. Source: Kansas City Public School Archives.



National Register of Historic Places Continuation Sheet

Section number Figures Page 20

Norman School

Name of Property Jackson County, Missouri

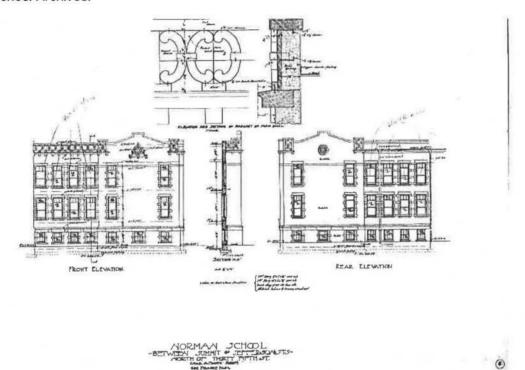
County and State

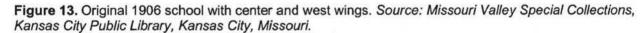
Historic Resources of the Kansas City, Missouri School


District Pre-1970

Name of multiple listing (if applicable)

Figure 12. Historic Plans- South and north elevations of 1911 addition. Source: Kansas City Public School Archives.







Norman School	
Name of Property	
Jackson County, Missouri	
County and State	
Historic Resources of the Kansas City, Missouri School	
District Pre-1970	
Name of multiple listing (if applicable)	

Figure 14. Norman School, 1915, main elevation from Summit Street. Source: Missouri Valley Special Collections, Kansas City Public Library, Kansas City, Missouri.





Figure 15. Postcard of Norman School, n.d. Source: Missouri Valley Special Collections, Kansas City Public Library, Kansas City, Missouri.



























UNITED STATES DEPARTMENT OF THE INTERIOR NATIONAL PARK SERVICE

NATIONAL REGISTER OF HISTORIC PLACES EVALUATION/RETURN SHEET

REQUESTED ACTION: NOMINATION
PROPERTY Norman School NAME:
MULTIPLE Kansas City, Missouri School District Pre-1970 MPS NAME:
STATE & COUNTY: MISSOURI, Jackson
DATE RECEIVED: 11/29/13 DATE OF PENDING LIST: DATE OF 16TH DAY: DATE OF 45TH DAY: 1/15/14 DATE OF WEEKLY LIST:
REFERENCE NUMBER: 13001087
REASONS FOR REVIEW:
APPEAL: N DATA PROBLEM: N LANDSCAPE: N LESS THAN 50 YEARS: N OTHER: N PDIL: N PERIOD: N PROGRAM UNAPPROVED: N REQUEST: N SAMPLE: N SLR DRAFT: N NATIONAL: N
COMMENT WAIVER: N
ACCEPT RETURN REJECT 1.15-14 DATE
ABSTRACT/SUMMARY COMMENTS:
Entered in The National Register of Historic Places
RECOM./CRITERIA
REVIEWERDISCIPLINE
TELEPHONE DATE
DOCUMENTATION see attached comments Y/N see attached SLR Y/N
If a nomination is returned to the nominating authority, the nomination is no longer under consideration by the NPS.



City Planning and Development Department Citywide Planning Division Historic Preservation Office

16th Floor, City Hall 414 East 12th Street Kansas City, Missouri 64106-2795 kchp@kcmo.org

(816) 513-2902 Fax (816) 513-2899

August 29, 2013

Mark Miles Missouri State Historic Preservation Officer and Director, Department of Natural Resources P.O. Box 176 Jefferson City, MO 65102-0176

Re: National Register Nomination for the Norman School

Dear Mr. Miles:

As a Historic Preservation Planner for the Historic Preservation Commission of the City of Kansas City, Missouri, a Certified Local Government, I am pleased to inform you that the Commission has reviewed the nomination to the **National Register of Historic Places** for the *Norman School* located at 3514 Jefferson St, Kansas City, Missouri. At the August 23, 2013 hearing of the nomination, the Historic Preservation Commission made a motion to recommend approval of the nomination of the *Norman School*.

A public notice was printed in the *Daily Record* on August 9, 2013. The City Historic Preservation Office received no letters or calls in opposition to the nomination. Preservation staff recommended approval of the nomination. If you have any questions, please call me at 816-513-2901.

Sincerely,

Bradley Wolf

City Historic Preservation Officer

cc:

Mayor Sly James

Troy Schulte, City Manager

Robert Langenkamp, AICP Director of the City Development Department

Rosin Preservation, LLC, Nomination Preparer





Jeremiah W. (Jay) Nixon, Governor • Sara Parker Pauland Piresponstant of HISTORIC PLACES

OF NATURAL RESO

www.dnr.mo.gov

Memorandum

n	-	-	

November 21, 2013

Please find enclosed the following documentation:

To:

Keeper, National Register of Historic Places

From:

Mark A. Miles, Deputy SHPO and Director, Missouri State Historic Preservation Office MAM

Subject:

Norman School, Kansas City, Jackson County, Missouri, National Register Nomination,

Historic Resources of the Kansas City, Missouri School District Pre-1970

Our state review board, the Missouri Advisory Council on Historic Preservation, approved the above nomination on November 8th, 2013. All owners and appropriate elected public officials were notified and provided at least thirty (30) days to comment on the above nomination in accordance with Section 36CFR60.6, interim regulations, using the exact notification format recommended by the National Register.

	** (17 to 14) - 18 10 10 10 10 10 10 10 10 10 10 10 10 10
1_	Original National Register of Historic Places registration form
	_ Multiple Property Documentation Form
12	_ Photographs
2	_ CD with electronic images and nomination materials
_	_ Original USGS map(s)
	_Sketch map(s)/figures(s)/exhibits not on continuation sheets
2	_Piece(s) of correspondence (including cover letter)
	_Other:
Comn	nents:
	_ Please insure that this nomination is reviewed
-	_ The enclosed owner objection(s) do do not constitute a majority of property owners.
	Other





City Planning and Development Department Citywide Planning Division Historic Preservation Office

16th Floor, City Hall 414 East 12th Street Kansas City, Missouri 64106-2795 kchp@kcmo.org

(816) 513-2902 Fax (816) 513-2899

August 29, 2013

Mark Miles Missouri State Historic Preservation Officer and Director, Department of Natural Resources P.O. Box 176 Jefferson City, MO 65102-0176

Re: National Register Nomination for the Norman School

Dear Mr. Miles:

As a Historic Preservation Planner for the Historic Preservation Commission of the City of Kansas City, Missouri, a Certified Local Government, I am pleased to inform you that the Commission has reviewed the nomination to the **National Register of Historic Places** for the *Norman School* located at 3514 Jefferson St, Kansas City, Missouri. At the August 23, 2013 hearing of the nomination, the Historic Preservation Commission made a motion to recommend **approval** of the nomination of the *Norman School*.

A public notice was printed in the *Daily Record* on August 9, 2013. The City Historic Preservation Office received no letters or calls in opposition to the nomination. Preservation staff recommended approval of the nomination. If you have any questions, please call me at 816-513-2901.

Sincerely

Bradley Wolf

City Historic Preservation Officer

cc: Mayor Sly James

Troy Schulte, City Manager

Robert Langenkamp, AICP Director of the City Development Department

Rosin Preservation, LLC, Nomination Preparer