

UNITED STATES DEPARTMENT OF THE INTERIOR NATIONAL PARK SERVICE

NATIONAL REGISTER OF HISTORIC PLACES PROPERTY PHOTOGRAPH FORM

FOR NPS USE ONLY

RECEIVED MAY 5 1975

JUN 2 0 1975

DATE ENTERED

SEE INSTRUCTIONS IN HOW TO COMPLETE NATIONAL REGISTER FORMS
TYPE ALL ENTRIES ENGLOSE WITH PHOTOGRAPH

1 NAME

HISTORIC

Strawbery Banke Historic District

AND/OR COMMON

Strawbery Banke Historic District

2 LOCATION

CITY. TOWN Portsmouth

___VICINITY OF

COUNTY Rockingham New Hampshire

PHOTO REFERENCE

PHOTO CREDIT

Douglas Armsden

DATE OF PHOTO

1971

NEGATIVE FILED AT Douglas Armsden, Pepperrell Road, Kittery Point, Maine

IDENTIFICATION

DESCRIBE VIEW DIRECTION ETC. IF DISTRICT GIVE BUILDING NAME & STREET

Dinsmore Blacksmith Shop, c. 1800, south (front) and west elevations, taken from a point southwest of the building, looking northeast.

#10012

Drawbery Banke Historic District
Portsmouth NH PROPERTY OF THE NATIONAL REGISTER
By: Douglas Armsden, 1971

#10012



UNITED STATES DEPARTMENT OF THE INTERIOR NATIONAL PARK SERVICE

NATIONAL REGISTER OF HISTORIC PLACES PROPERTY PHOTOGRAPH FORM

DATE ENTERED

SEE INSTRUCTIONS IN HOW TO COM	MPLETE NATIONAL REGISTER I	FORMS
TYPE ALL ENTRIES	ENCLOSE WITH PHOTOGRAPH	4

1 NAME

HISTORIC

Strawbery Banke Historic District

AND/OR COMMON

Strawbery Banke Historic District

2 LOCATION

CITY. TOWN Portsmouth __VICINITY OF

COUNTY Rockingham

New Hampshire

3 PHOTO REFERENCE

PHOTO CREDIT Douglas Armsden

DATE OF PHOTO

1971

NEGATIVE FILED AT Douglas Armsden, Pepperrell Road, Kittery Point, Maine

1 IDENTIFICATION

Daniel Webster House, c. 1785, east (front) and north elevations, taken from a point to the northeast of the house, looking southwest.

(3-)

Strawbery Banke Historic District
Portsmouth NH PRODUCTY OF THE NATIONAL REGISTER
By: Douglas Armsden, 1971



UNITED STATES DEPARTMENT OF THE INTERIOR NATIONAL PARK SERVICE

NATIONAL REGISTER OF HISTORIC PLACES PROPERTY PHOTOGRAPH FORM

FOR NPS USE ONLY

RECEIVED MAY 5 1975

DATE ENTERED JUN 2 0 1975

SEE INSTRUCTIONS IN HOW TO CO	MPLETE NATIONAL REGISTER FORMS
	ENCLOSE WITH PHOTOGRAPH

NAME
T AN YTAKET

HISTORIC

Strawbery Banke Historic District

AND/OR COMMON

Strawbery Banke Historic District

2 LOCATION

CITY, TOWN
Portsmouth

__VICINITY OF

COUNTY Rockingham STATE

New Hampshire

3 PHOTO REFERENCE

PHOTO CREDIT Douglas Armsden

DATE OF PHOTO 1970

NEGATIVE FILED AT

Douglas Armsden, Pepperrell Road, Kittery Point, Maine

4 IDENTIFICATION

DESCRIBE VIEW DIRECTION ETC IF DISTRICT. GIVE BUILDING NAME & STREET

Governor Ichabod Goodwin Mansion, circa 1811, south and east elevations, taken from a point southeast of the house, looking northwest.

3

By: Douglas Armsden, 1970

boudedly de the muturis decisted



UNITED STATES DEPARTMENT OF THE INTERIOR NATIONAL PARK SERVICE

NATIONAL REGISTER OF HISTORIC PLACES PROPERTY PHOTOGRAPH FORM

FOR NPS USE ONLY

MAY 5 1975

RECEIVED MAY 5 2 0 1975

SEE INSTRUCTIONS IN HOW TO COMPLETE NATIONAL REGISTER FORMS

TYPE ALL ENTRIES ENCLOSE WITH PHOTOGRAPH

200	NA	ME
E237 E331	Y 47 7	TA A TA

HISTORIC

Strawbery Banke Historic District

AND/OR COMMON

Strawbery Banke Historic District

2 LOCATION

for to shouth

__VICINITY OF

county Rockingham New Hampshire

PHOTO REFERENCE

PHOTO CREDIT

Douglas Armsden, Pepperrell Road

Road DATE OF PHOTO

1971


NEGATIVE FILED AT Douglas Armsden, Pepperrell Road, Kittery Point, Maine

4 IDENTIFICATION

DESCRIBE VIEW DIRECTION ETC. IF DISTRICT. GIVE BUILDING NAME & STREET

Nathaniel Hilton House (left) and Joseph Amazeen House (right),
c. 1795, north (front) and east elevations, taken from a point
northeast of the house, looking southwest.

Portsmonth NH pondrotty OF THE NATIONAL REGISTER
By: Douglas Armsden, 1971



UNITED STATES DEPARTMENT OF THE INTERIOR NATIONAL PARK SERVICE

NATIONAL REGISTER OF HISTORIC PLACES PROPERTY PHOTOGRAPH FORM

FOR NPS USE ONLY 1975 RECEIVED MAY 5 JUN 2 0 1975 DATE ENTERED

SEE INSTRUCTIONS IN HOW TO COMPLETE NATIONAL REGISTER FORMS TYPE ALL ENTRIES ENCLOSE WITH PHOTOGRAPH

NAME

HISTORIC

Strawbery Banke Historic District

AND/OR COMMON

Strawbery Banke Historic District

LOCATION

CITY, TOWN Portsmouth _VICINITY OF

COUNTY Rockingham

STATE New Hampshire

PHOTO REFERENCE

PHOTO CREDIT Douglas Armsden

1969 DATE OF PHOTO

NEGATIVE FILED AT Douglas Armsden, Pepperrell Road, Kittery Point, Maine


IDENTIFICATION

DESCRIBE VIEW, DIRECTION, ETC. IF DISTRICT, GIVE BUILDING NAME & STREET

PHOTO NO.

Reuben Shapley House, c. 1770, north (front) elevation, taken from a point north-northwest of the house, looking south- southeast.

Portsmouth NH proproty of the NATIONAL REGISTER
By: Donglas Armsden 1969



UNITED STATES DEPARTMENT OF THE INTERIOR NATIONAL PARK SERVICE

NATIONAL REGISTER OF HISTORIC PLACES PROPERTY PHOTOGRAPH FORM

FOR NPS USE ONLY 1975 MAY 5 RECEIVED JUN 2 0 1975 DATE ENTERED

SEE INSTRUCTIONS IN HOW TO COMPLETE NATIONAL REGISTER FORMS TYPE ALL ENTRIES ENCLOSE WITH PHOTOGRAPH

NAME

HISTORIC

Strawbery Banke Historic District

AND/OR COMMON

Strawbery Banke Historic District

LOCATION

CITY, TOWN Portsmouth _VICINITY OF

COUNTY Rockingham

New Hampshire

PHOTO REFERENCE

PHOTO CREDIT Douglas Armsden

DATE OF PHOTO

1966

NEGATIVE FILED AT Douglas Armsden, Pepperrell Road, Kittery Point, Maine


IDENTIFICATION

DESCRIBE VIEW DIRECTION ETC. IF DISTRICT, GIVE BUILDING NAME & STREET Stephen Chase House, c. 1762, north (front) and east elevations, taken from a point northeast of the house, looking southwest.

Strawbeng Banke Historic District

POSTSMOND NH PROPERTY OF THE NATIONAL REGISTER

By: Douglas Armsden, 1966



ST PO Bu

(Rev. 10-74)

Form No. 10-301a

UNITED STATES DEPARTMENT OF THE INTERIOR NATIONAL PARK SERVICE

NATIONAL REGISTER OF HISTORIC PLACES PROPERTY PHOTOGRAPH FORM

FOR NPS USE ONLY

RECEIVED MAY 5 1975

DATE ENTERED JUN 2 0 1975

SEE INSTRUCTIONS IN HOW TO COMPLETE NATIONAL REGISTER FORMS
TYPE ALL ENTRIES ENCLOSE WITH PHOTOGRAPH

VIE HIS

NAME

HISTORIC

Strawbery Banke Historic District

AND/OR COMMON Strawbery Banke Historic District

2 LOCATION

CITY, TOWN

Portsmouth

X_VICINITY OF

COUNTY

Rockingham

STATE

New Hampshire

PHOTO REFERENCE

PHOTO CREDIT Douglas Armsden

DATE OF PHOTO 1969

NEGATIVE FILED AT Douglas Armsden, Kittery Point, Maine 03905

IDENTIFICATION

DESCRIBE VIEW, DIRECTION, ETC. IF DISTRICT, GIVE BUILDING NAME & STREET

View of Jefferson Street, Strawbery Banke Historic District, looking east

from the intersection of Jeffer son and Atkinson Streets

(4)

年10019

NOT TO BE REPRODUCED WITHOUT WRITTEN PERMISSION FROM STRAWBERY BANKE, INC.

PLEASE CARRY CREDIT LINE: STRAWBERY BANKE, INC. PORTSMOUTH, NEW HAMPSHIRE PROPERTY OF THE NATIONAL REGISTERS # ASBAD

DATE NEG

PHOTOGRAPHER

DATE PRINT_

PHOTOGRAPHER 950



STRAWBERY BANKE HISTORIC DISTRICT

Form No. 10-301a (Rev. 10-74)

UNITED STATES DEPARTMENT OF THE INTERIOR NATIONAL PARK SERVICE

NATIONAL REGISTER OF HISTORIC PLACES PROPERTY PHOTOGRAPH FORM

FOR NPS USE ONLY

RECEIVED MAY 5 1975

DATE ENTERED JUN 2 0 1975

SEE INSTRUCTIONS IN HOW TO COMPLETE NATIONAL REGISTER FORMS
TYPE ALL ENTRIES ENCLOSE WITH PHOTOGRAPH

1 NAME

HISTORIC

Strawbery Banke Historic District

AND/OR COMMON

Strawbery Banke Historic District

2 LOCATION

CITY, TOWN

Portsmouth

VICINITY OF

COUNTY

Rockingham

STATE

New Hampshire

3 PHOTO REFERENCE

PHOTO CREDIT Douglas Armsden

DATE OF PHOTO 1971

NEGATIVE FILED AT Douglas Armsden, Kittery Point, Maine 03905

4 IDENTIFICATION

DESCRIBE VIEW. DIRECTION ETC IF DISTRICT GIVE BUILDING NAME & STREET

View of Atkinson Street, Strawbery Banke Historic District, showing Jones,

Hutchins and Lewis Houses (left to right), looking northwest from the intersection of Charles Street and Mast Lane.

NOT TO BE REPRODUCED WITHOUT WRITTEN PERMISSION FROM STRAWBERY BANKE, INC.

PLEASE CARRY CREDIT LINE: STRAWBERY BANKE, INC. PORTSMOUTH, NEW HAMPSHIRE

DUCKUTA OF THE NATIONAL BEGIS.	PudurutA	UE	THE	NATIONAL	PERSTE
--------------------------------	----------	----	-----	----------	--------

NEG # ASB 421-7/

PHOTOGRAPHER (

DATE PRINT_

PHOTOGRAPHER_



UNITED STATES DEPARTMENT OF THE INTERIOR NATIONAL PARK SERVICE

NATIONAL REGISTER OF HISTORIC PLACES PROPERTY PHOTOGRAPH FORM

FOR NPS USE ONLY

RECEIVED MAY 5 1975

JUN 2 0 1975

SEE INSTRUCTIONS IN HOW TO CO	MPLETE NATIONAL REGISTER FOR	RMS
TYPE ALL ENTRIES	ENCLOSE WITH PHOTOGRAPH	

1 NAME

HISTORIC

Strawbery Banke Historic District

AND/OR COMMON

Strawbery Banke Historic District

2 LOCATION

Portsmouth

___VICINITY OF

COUNTY Rockingham STATE

New Hampshire

PHOTO REFERENCE

PHOTO CREDIT Douglas Armsden

DATE OF PHOTO

1968

NEGATIVE FILED AT

Douglas Armsden, Pepperrell Road, Kittery Point, Maine

IDENTIFICATION

Capt. John Clark House, c. 1750, south (front) and west elevations, taken from a point southwest of the house, looking northeast.

#8812-



UNITED STATES DEPARTMENT OF THE INTERIOR NATIONAL PARK SERVICE

NATIONAL REGISTER OF HISTORIC PLACES PROPERTY PHOTOGRAPH FORM

FOR NPS USE ONLY
1975
RECEIVED MAY 5 1975
JUN 2 0 1975
DATE ENTERED

SEE INSTRUCTIONS IN HOW TO COMPLETE NATIONAL REGISTER FORMS
TYPE ALL ENTRIES ENCLOSE WITH PHOTOGRAPH

產者	NAME
翻版	TANTATE

HISTORIC

Strawbery Banke Historic District

AND/OR COMMON

Strawbery Banke Historic District

2 LOCATION

city, town
Portsmouth

___VICINITY OF

COUNTY Rockingham STATE

New Hampshire

3 PHOTO REFERENCE

PHOTO CREDIT Douglas Armsden

DATE OF PHOTO 1971

NEGATIVE FILED AT

Douglas Armsden, Pepperrell Road, Kittery Point, Maine

4 IDENTIFICATION

DESCRIBE VIEW DIRECTION ETC IF DISTRICT GIVE BUILDING NAME & STREET

Capt. John Sherburne House, circa 1695 (right-hand half circa 1703), south (front) and west elevations, taken from a point southwest of the house, looking northeast.

Portsmonth NH PROPERTY OF THE NATIONAL REGISTER
By: Donglas Armsden, 1971



UNITED STATES DEPARTMENT OF THE INTERIOR NATIONAL PARK SERVICE

NATIONAL REGISTER OF HISTORIC PLACES PROPERTY PHOTOGRAPH FORM

FOR NPS USE ONLY

RECEIVED MAY 5 1975

JUN 2 0 1975

DATE ENTERED

SEE INSTRUCTIONS IN HOW TO COMPLETE NATIONAL REGISTER FORMS TYPE ALL ENTRIES ENCLOSE WITH PHOTOGRAPH

1 NAME

HISTORIC

Strawbery Banke Historic District

AND/OR COMMON

Strawbery Banke Historic District

2 LOCATION

Portsmouth

__VICINITY OF

COUNTY Rockingham New Hampshire

PHOTO REFERENCE

PHOTO CREDIT Douglas Armsden

DATE OF PHOTO 1971

NEGATIVE FILED AT Douglas Armsden, Pepperrell Road, Kittery Point, Maine

IDENTIFICATION

DESCRIBE VIEW DIRECTION ETC. IF DISTRICT. GIVE BUILDING NAME & STREET

Stairhall, Joshua Wentworth House, c. 1770, taken from the northeast corner of the hall, looking southwest.

#9081-3

ベニマス ハガ め

DRADITATIV OF THE NATIONAL REGISTER



UNITED STATES DEPARTMENT OF THE INTERIOR NATIONAL PARK SERVICE

NATIONAL REGISTER OF HISTORIC PLACES PROPERTY PHOTOGRAPH FORM

FOR NPS USE ONLY

RECEIVED -MAY 5 1975

DATE ENTERED JUN 2 0 1975

SEE INSTRUCTIONS IN HOW TO COMPLETE NATIONAL REGISTER FORMS

TYPE ALL ENTRIES ENCLOSE WITH PHOTOGRAPH

1 NAME

HISTORIC

Strawbery Banke Historic District

AND/OR COMMON

Strawbery Banke Historic District

2 LOCATION

CITY. TOWN
Portsmouth

___VICINITY OF

COUNTY Rockingham New Hampshire

3 PHOTO REFERENCE

PHOTO CREDIT Peter Randall

DATE OF PHOTO .1969

NEGATIVE FILED AT Strawbery Banke, Inc., PO Box 300, Portsmouth, New Hampshire 03801

IDENTIFICATION

DESCRIBE VIEW, DIRECTION, ETC. IF DISTRICT, GIVE BUILDING NAME & STREET

PHOTO NO.

Capt. John Clark House, southwest bedchamber, second floor, taken from the southeast corner of the room, looking northwest.

rovismonia 1018/3

By: Peter Randall, 1969