United States Department of the Interior National Park Service

National Register of Historic Places Continuation Sheet

Section number _____ Page _____

SUPPLEMENTARY LISTING RECORD

NRIS Reference Number: 03000350 Date Listed: 05/02/03

Hovermale, Clarence, House Property Name Morgan County WV State

N/A

Multiple Name

This property is listed in the National Register of Historic Places in accordance with the attached nomination documentation subject to the following exceptions, exclusions, or amendments, notwithstanding the National Park Service certification included in the nomination documentation.

Signature of the Keep

5-2-03

Date of Action

Amended Items in Nomination:

10. Geographical Data

The acreage of the property is <1.

This information has been confirmed with WVSHPO staff by telephone.

DISTRIBUTION:

National Register property file Nominating Authority (without attachment)

NPS Form 10-900 OMB No. 10024-00 2280 (Oct. 1990) United States Department of the Interior National Park Service MAR NATIONAL REGISTER OF HISTORIC PLACES REGISTRATION FORM NATIONAL PARK **1. Name of Property** historic name: HOVERMALE, CLARENCE, HOUSE other name/site number: Mendenhall, Allen, House; Mendenhall, Mary, House 2. Location street & number: 167 Wilkes Street not for publication: N/A city/town: Berkeley Springs vicinity: N/A state: WV county: Morgan zip code: 25411 code: 065 3. State/Federal Agency Certification As the designated authority under the National Historic Preservation Act, as amended, I hereby certify that this X nomination request for determination of eligibility meets the documentation standards for registering properties in the National Register of Historic Places and meets the procedural and professional requirements set forth in 36 CAR Part 60. In my opinion, the property X meets does not meet the National Register Criteria. I recommend that this property be considered significant____ nationally ____ statewide _X_ locally. Signature of Certifying Official Date State or Federal agency and bureau Date In my opinion, the property _____ meets ____ does not meet the National Register criteria. (_____ See continuation sheet for additional comments.) Signature of Certifying Official/Title Date State or Federal agency and bureau Date

Hovermale, Clarence, House Name of Property

Number of contributing resources previously listed in the National Register: _0_

Morgan, West Virginia County and State

6. Function or Use

Historic Functions DOMESTIC: Single dwelling Current Functions DOMESTIC: Single dwelling

7. Description

Architectural Classification: LATE VICTORIAN: Queen Anne

Materials

Foundation: <u>Stone</u> Walls: <u>Brick</u> Roof: <u>Asphalt</u> Other: <u>Wood</u>

Narrative Description

(Describe the historic and current condition of the property on one or more continuation sheets.)

8. Statement of Significance

Applicable National Register Criteria

(Mark "X" in one or more boxes for the criteria qualifying the property for National Register listing.)

_____ A Property is associated with events that have made a significant contribution to the broad patterns of our history.

B Property is associated with the lives of persons significant in our past.

<u>X</u> C Property embodies the distinctive characteristics of a type, period, or method of construction or represents the work of a master, or possesses high artistic values, or represents a significant and distinguishable entity whose components lack individual distinction.

___ D Property has yielded, or is likely to yield, information important in prehistory or history.

Hovermale, Clarence, House Name of Property

Criteria Considerations

(Mark "X" in all the boxes that apply.)

Property is:

A owned by a religious institution or used for religious purposes.

_____B removed from its original location.

_____ C a birthplace or grave.

_____D a cemetery.

_____E a reconstructed building, object, or structure.

_____ **F** a commemorative property.

_____ G less than 50 years of age or achieved significance within the past 50 years.

Areas of Significance ARCHITECTURE

Period of Significance 1884

Significant Dates 1884

Significant Person (Complete if Criterion B is marked above) <u>N/A</u>

Cultural Affiliation <u>N/A</u>

Architect/Builder Unknown

Narrative Statement of Significance

(Explain the significance of the property on one or more continuation sheets.)

9. Major Bibliographical References

Bibliography

(Cite the books, articles, and other sources used in preparing this form on one or more continuation sheets.)

Previous documentation on file (NPS):

- _____ preliminary determination of individual listing (36 CAR 67) has been requested.
- _____ previously listed in the National Register
- _____ previously determined eligible by the National Register
- _____ designated a National Historic Landmark
- _____ recorded by Historic American Buildings Survey #_____
- _____ recorded by Historic American Engineering Record #_____

Primary location of additional data:

X State Historic Preservation Office

- _____ Other State agency
- _____ Federal agency
- _____ Local government
- _____ University
- ____ Other

Name of Repository: _____

Acreage of Property:

UTM References

Quad Map: Hancock, MD-WV-PA.

<u>17 737906 4389967</u> Zone Easting Northing

Verbal Boundary Description

(Describe the boundaries of the property on a continuation sheet.)

Boundary Justification

(Explain why the boundaries were selected on a continuation sheet.)

11. Form Prepared By

Name/Title: Alan Rowe, WVSHPO, and Nancy Russell Harvey

Organization: West Virginia State Historic Preservation Office Date: January 20, 2003

Street & Number: 1900 Kanawha Blvd. East Telephone: 304-558-0240

City or Town: Charleston State: WV ZIP: 25305-0300

Property Owner

(Complete this item at the request of SHPO or FPO.)

Name: Richard W. Harvey and Nancy Russell Harvey

Street & Number: 167 Wilkes Street Telephone: 304-258-6382

City or Town: Berkeley Springs State: WV Zip: 25411

United States Department of the Interior National Park Service

NATIONAL REGISTER OF HISTORIC PLACES CONTINUATION SHEET

Hoverma	ale, Cla	arence,	House
Name of	Proper	rty	

Morgan, West Virginia County/State

Section number 7 Page 1

Architectural Description:

Hovermale-Mendenhall House Contributing Building 1884

The Hovermale-Mendenhall House is located on a residential street within the town of Berkeley Springs, West Virginia. A steep, wooded slope is present to the west behind the house, with level land present to the north, south, and east. A small wooden shed is present in the steep backyard behind the main house. An empty lot is present to the south of the house, dividing it from a large, aluminum-sided frame house with a gambrel roof. To the north, there is a gravel parking area that separates the house from its neighbor to the north, which is a side-gable, frame house covered with aluminum siding. Across Wilkes Street, to the east, there are several buildings within view, including two frame four-square houses, a side-gable brick house, and a brick Methodist Church. The main, downtown section of Berkeley Springs is located approximately one block to the south; with the grounds of the Berkeley Springs State Park located just beyond. The house is in excellent physical condition, and retains most of its historic fabric.

Constructed from brick, laid in common bond three wythes thick, the Hovermale-Mendenhall House is a two-story Queen Anne style building that follows a modified, ell-shaped I-house plan. The gables are oriented toward the sides of the house, exposing the broad, main facade to the street. Two three-sided, two-story tall bay windows are placed at the extreme ends of the main facade, creating a wide, flat region between them that holds the main entry with its transom and sidelights on the first floor, and a second floor door that gains access to a small upper balcony. This mirror symmetry is countered by an offset wooden veranda that begins at the southern bay window, and ends at a point beyond the edge of the north side wall. The veranda has a standing seam metal roof, which is supported by six slim, turned wooden posts. A wooden balustrade links the porch posts, displaying a scroll-saw gingerbread pattern that is also used in the balcony railing. A vine-like wooden verge-board is present along the eaves of the porch roof. The ceiling of the porch is sheathed in tongue and groove beaded board. Fenestration on the main facade is strictly symmetrical, and limited to the bay windows. Each bay contains three windows on the first story, and three on the second, for a total of twelve windows on the main facade. Each window is a tall, narrow 4/4 double-hung sash unit, with wooden, pegged frames that in most cases retain their original glass. Brick jack-arches are present above each window casing, and each displays a plain, rectangular stone sill.

From the south, the side elevation presents a view of the side gable of the front half of the house, plus the side wall of the rear ell. The lower edge of the elevation reveals the uncoursed limestone foundation, and the upper edge reveals the side slope of the roof at the rear ell. A cornice return is visible on the side gable of the front half of the house. Six 4/4 double-hung sash windows of a similar dimension to those on the main facade are visible here, with two placed one above the other in the front half of the house, and four evenly spaced across the wall of the ell.

The western elevation faces the hillside, and is the most highly modified section of the exterior. This view displays the inside of the ell, with the west wall of the ell revealing a blank

United States Department of the Interior National Park Service

NATIONAL REGISTER OF HISTORIC PLACES CONTINUATION SHEET

<u>Hovermale, Clarence, House</u> Name of Property			Morgan, West Virginia	
				County/State
Section number	7	Page	2	

surface free of major windows or doors. Classical cornice returns are present in the gable end of the west wall, which holds only a small, square vent window centered in the gable. A two-story, brick addition added in the 1990s is present here, with a sloping shed roof tied into the rear slope of the main section's roof. The common bond brick pattern and fenestration all match the historic materials and proportions found in the rest of the house. The brick addition replaced an older, although not original, concrete block addition of somewhat smaller dimensions.

The north-facing elevation is also quite simple, displaying an identical aspect to the south elevation, namely two 4/4 double-hung sash windows biased toward the left-hand side of the elevation, with one window per story. Cornice returns are visible within the gable, following the trend established on the rear and south side elevations.

The interior layout of the house is a standard I-house plan, with a central entry hall flanked by two rooms, in this case one to the north, and one to the south. Upon entry, a wooden staircase is visible immediately before the viewer, with an open floor plan dissolving the wall between the entry and the parlor to the south. An open archway divides the entry hall from the north room. The north room may be closed from the entry hall with 15-pane double doors. Most notable in the room is the ceiling medallion, which is plaster and molded into a curvilinear leaves and vines motif. The medallion has a metal lamp hook in the center. The south parlor is graced with a black, marbleized fireplace surround on the south wall, which is flanked by a built-in cabinet with 12-pane glass doors. To the west of the south parlor is a dining room, followed by a kitchen, which are located within the ell.

The staircase leading to the second story is notable, built from oak and of a unique newel post design. Two posts are present at the base of the stairs, each square post turned at an angle to the viewer, presenting an edge, as opposed to one of the sides. Each post is 45" high, and 7" to a side, tapering to 6" near the top. The first flight of steps leads to a landing, which turns the viewer 90 degrees to the north, and up another flight of three steps. At this point, a unique stair arrangement allows the viewer to climb seven steps to the east or west, which provides access to the main section of the house, or the addition, respectively. Four bedrooms are present in the second story, two above each of the first story parlors, and two in the rear ell. Modern bathrooms are located within the second story of the new addition, which functions primarily as a carrier for modern plumbing.

United States Department of the Interior National Park Service

NATIONAL REGISTER OF HISTORIC PLACES CONTINUATION SHEET

Hovermale, Clarence, House Name of Property				<u>Morgan, West Virg</u> County/State	<u>tinia</u>
Section number	7	Page	3		
Shed/Outbuilding	1	Co	ontributi	ing Structure	ca. 1860

Located behind the main house, this unassuming, 8' by 10' wooden structure remains as a contributing outbuilding. Built from wide, vertical planks, the structure features a front-gable entry door that faces north. The door is built from four wide, vertical wooden planks. Two small, diamond shaped holes are present directly above the door, a feature that is repeated on the opposite gable. Eight small, circular holes are also present in the gable, possibly providing ventilation for the smoke-curing of perishables. Owner speculation places the construction of this structure at some point earlier that the house, based upon the age and appearance of the door hardware. Prior to the construction of the Clarence Hovermale House, the area was consolidated into a farm-it is speculated that this structure was built to serve that use. Despite this earlier, speculative build date, the shed continued in use as an outbuilding serving the main house, thus it gains contributing status as an historic outbuilding.

United States Department of the Interior National Park Service

NATIONAL REGISTER OF HISTORIC PLACES CONTINUATION SHEET

Hoverma	e, Clarence	e, House
Name of I	Property	

Morgan, West Virginia County/State

Section number 8 Page 1

Statement of Significance:

The Clarence Hovermale House is significant under Criterion C for Architecture, with a period of significance of 1884, the year of construction. The house is joined on its lot by a contributing structure, a small wooden outbuilding located in the back yard. Built during Berkeley Springs' post-Civil War resurgence, the Queen Anne Style house retains sufficient architectural integrity to reflect the town's late-Victorian building boom. David Hunter Strother, famous illustrator and Berkeley Springs native, noted the existence of the building boom in his 1876 Centennial address. Strother stated that "Since 1865.... Outdated and unsightly buildings have disappeared to be replaced by ornate cottages, exhibiting architectural taste with charming rural surroundings." Typically, the cottages mentioned by Strother were the rustic, board and batten designs that filled the pages of contemporary architectural pattern books. Primarily a town of wood in the late-nineteenth century, the choice of brick as a building material at that time was unique for a resort-town residence. The distinctive, early brick architecture lends the house a measure of significance when compared to its wooden frame, and often highly modified, neighboring buildings.

The house gains its name from its first resident, Clarence Hovermale, who had the house built in 1884. Clarence Hovermale was the editor of <u>The News</u>, Morgan County's second post-Civil War newspaper, which published its first edition on March 27, 1885. Hovermale's office was located to the north of his house, in the area now occupied by a gravel parking lot. His rival editor, representing <u>The Mercury</u>, often referred to Hovermale's paper as the "lying organ on Wilkes Street," even penning a poem that read:

> "We love to be at Berkeley Springs, The county seat of Morgan; But cannot bear to gaze upon That Wilkes Street lying organ; To state its lying qualities In full, all pens refuse; So we'll close by saying that it calls Itself the B.S. News"

Hovermale represented the Democratic interests of the town, this placing himself at loggerheads with the powerful Republican political faction represented by <u>The Mercury</u>, as witnessed by the unpleasant poetry generated by their differences.

United States Department of the Interior National Park Service

NATIONAL REGISTER OF HISTORIC PLACES CONTINUATION SHEET

Hovermale, Clarence, House			Morgan, West Virginia		
Name of Property				County/State	
Section number	8	Page	2		

It is known that by 1890, <u>The News</u> was under new management. It is also known that around that time, the house was purchased by Allen M. Mendenhall, a local lawyer who participated in the establishment of the town's first post-war financial institution, the Bank of Berkeley Springs. So it was that quite early in its history, the Clarence Hovermale House was linked to the rising, post-Civil War professional classes of Berkeley Springs. This connection to the town's permanent resident business class may explain its more robust construction–it is easy to speculate that a person seeking a permanent place in local politics, business, and society would wish to construct a house built on a more solid basis than that of a mere summer residence.

Three of the contemporaries of the Clarence Hovermale House, all listed in the National Register, help to illustrate its position in Berkeley Springs' architectural history. The Sloat-Horn-Rossell House (1879), T.H.B. Dawson House (1880), and the Judge John W. Wright House (1872) each date from the approximate late-Victorian development period at the Springs. Of the three, only the T.H.B. Dawson House is brick—the others are wooden frame construction with board and batten siding, a common period detail found in West Virginia's fast-developing resort towns. An architectural survey of selected historic resources along Warm Springs Run as part of review and compliance activity further revealed the prevalence of wood residential construction into the early twentieth century. Again, as with the Clarence Hovermale House, the T.H.B. Dawson House may be built of brick due to its first owner's place in the community–again, he was not a vacationer, but a life-long resident of the town, and like his neighbors Hovermale and Mendenhall, he worked toward the advancement of the town by taking an active part in its professional life.

The house remained in the Mendenhall family until 1990, when Allen Mendenhall's daughter, Mary Mendenhall-Harris, passed away. The house was purchased by Miss Idris M. Rossell, a local real-estate agent and business person who took an interest in historic properties. Miss Rossell then sold the house to its present owners in 2000. The high amount of architectural integrity, both inside and out, is a testament to the limited number of owners, each of whom kept the house in generally good condition. Another factor in the architectural significance of the house is the high level of intrusive architectural changes evident not only on Wilkes Street, but throughout the corporation of Berkeley Springs. Modern siding applications of aluminum and vinyl, plus modern or re-sized windows are quite common, thus placing the Clarence Hovermale House, with its excellent architectural integrity, in higher relative position of architectural significance under Criterion C.

United States Department of the Interior National Park Service

NATIONAL REGISTER OF HISTORIC PLACES CONTINUATION SHEET

Hovermale, Clarence, House Name of Property Morgan, West Virginia County/State

Section number 9 Page 1

Bibliography

Mary Mendenhall Papers, held by the Morgan County Historical Society, Berkeley Springs, W.Va.

Morgan County Courthouse Deeds of Record.

Newbraugh, Frederick T. <u>Warm Springs Echoes, Volume Three</u>. Berkeley Springs, West Virginia: By

The Author, 1976.

- Strother, General David Hunter. <u>Historical Address Delivered by Gen. David Hunter Strother at</u> <u>Berkeley Springs, W.Va. At the Centennial Celebration</u>. Washington, DC: McGill & Witherow, 1876; reprint, Berkeley Springs, W.Va.: Frederick T. Newbraugh, 1973.
- Walker, Joan M., Sally C. Anderson, and Laura Clifford. An Historic Properties Review of aPortionof the Warm Spring Run Watershed. Principal Investigator William M.Gardner. Woodstock, Virginia: Thunderbird Archaeological Associates, November 1990.

National Register nominations:

Dawson, T.H.B., House. National Register of Historic Places Inventory-Nomination Form, 2/10/1983.

- Sloat-Horn-Rossell House. National Register of Historic Places Inventory-Nomination Form, 8/23/1984.
- Wright, Judge John W., House. National Register of Historic Places Inventory-Nomination Form, 4/28/1986.

United States Department of the Interior National Park Service

NATIONAL REGISTER OF HISTORIC PLACES CONTINUATION SHEET

Hovermale, Clarence, House Name of Property

Morgan, West Virginia County/State

Section number 10 Page 1

Verbal Boundary Description

The boundary of the Clarence Hovermale House is shown as a dark line on the accompanying base survey map titled "House Location Survey."

Boundary Justification

The boundary delineated on the survey map encloses both the Clarence Hovermale House and its associated historic outbuilding.

United States Department of the Interior National Park Service

NATIONAL REGISTER OF HISTORIC PLACES CONTINUATION SHEET

Hover	male,	Clarence,	House
Name	of Pro	operty	

Morgan, West Virginia County/State

Section number Photo Page 1

Name of Property: <u>Clarence Hovermale House</u> Address: <u>167 Wilkes Street</u> Town: <u>Berkeley Springs</u> County: <u>Morgan, W.Va.</u>

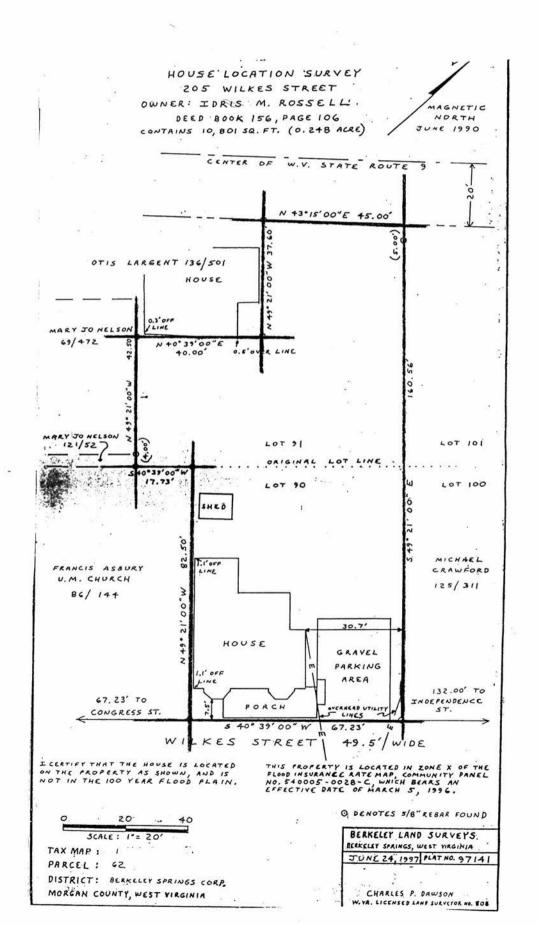
Photographer: Richard W. Harvey

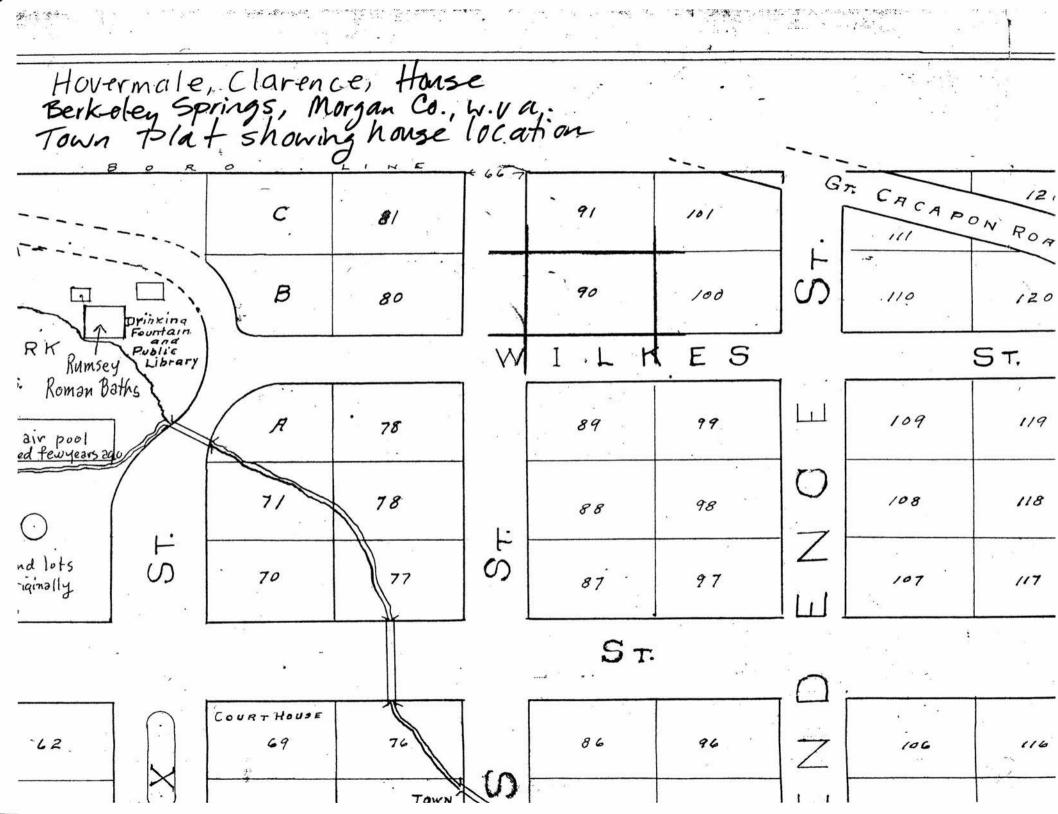
Date: April 1, 2002

Negatives: WV SHPO, Charleston, WV

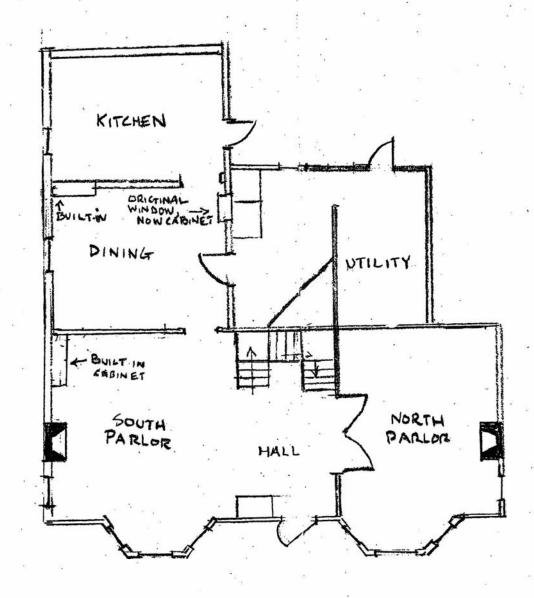
Photo 1 of 12	Main facade, camera facing west.
Photo 2 of 12:	South side elevation, camera facing north.
Photo 3 of 12:	Rear elevation, camera facing east.
Photo 4 of 12:	Back yard of property, with contributing shed visible, camera facing east.
Photo 5 of 12:	Wilkes Street, general setting, camera facing southwest.
Photo 6 of 12:	View from porch, camera facing south.
Photo 7 of 12:	View from porch, camera facing north.
Photo 8 of 12:	Wilkes Street, general setting, camera facing north.
Photo 9 of 12:	Interior, bay window, north parlor, camera facing east.
Photo 10 of 12:	Interior, built-in cabinet, south parlor, camera facing south.
Photo 11 of 12:	Interior, staircase detail, camera facing north.
Photo 12 of 12:	Interior, marbleized fireplace surround, camera facing south.

Hovermale, Clarence, House Berk-eley Springs, Morgan Co., W.VA. Verbal Boundary Description.

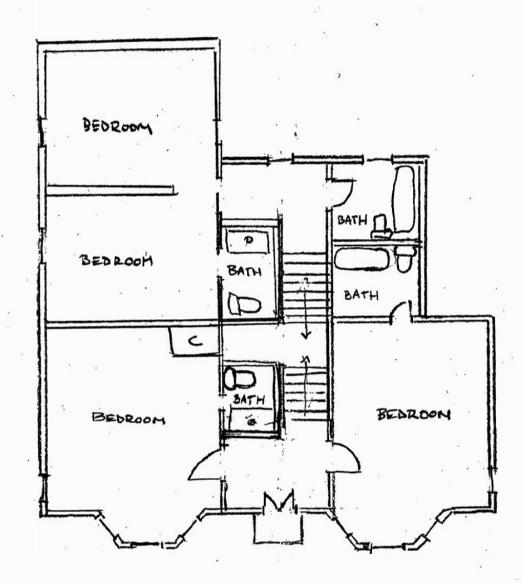




Hovermale, Clarence, House Berkeley Springs, Margan Co., W.Va. Floor Plan/ First story



Hovermale, Clarence, House Berkeley Springs, Morgan Co., W. Va. Floor Plan/Second Story






clarence Hovermale Hove morgan Crunty, wv 10F12



Clarence Hovermale House Morgan County, WV 20412



Clarence Hovermale House Mirgan County, WV 3 of 12







Clarence Hovermake House Morgan County, WV 5 of 12 and the



Morgan County, WV 6 of 12

assessor and



Clarence Hovermale House Morgan County, WV F of 12



Clarence Hovermale House Morgan County, WV 8 of 12



Clarence Hovermal + House Morgan County, WV 9 of 12



Clarence Hovermale House Morgan County, WV 10 OF 12



Clarence Hovermale House Morgan County, WV





Clarence Hovermale House Morgan County, WV 10F12




建

Clarence Hovermale House Morgan County, WV 20412

17.00

Clarence Hovermele House Morgan County, WV 3 of 12







Clarence Hovermale House Morgan County, WV 5 of 12



Morgan County, WV 6 of 12

Gaunsonanura



Clarence Hovermale House Morgan County, WV F OF 12



Clarence Hovermale House Morgan County, WV 8 of 12



Clarence Hovermal House Morgan Comty, WV 9 of 12

THIS PAPER ANUP COAR



Clarence Hovermale House Morgan County, WV 10 OF 12



Clarence Hovermale House Morgan County, WV



Clarence Hovermale House Morgan County, WV 12 OF 12

Clarence Hovermale House Morgan County, WV 12 OF 12



UNITED STATES DEPARTMENT OF THE INTERIOR NATIONAL PARK SERVICE

NATIONAL REGISTER OF HISTORIC PLACES EVALUATION/RETURN SHEET

REQUESTED ACTION: NOMINATION

PROPERTY Hovermale, Clarence, House NAME:

MULTIPLE NAME:

STATE & COUNTY: WEST VIRGINIA, Morgan

DATE RECEIVED: 3/19/03 DATE OF PENDING LIST: 4/02/03 DATE OF 16TH DAY: 4/18/03 DATE OF 45TH DAY: 5/03/03 DATE OF WEEKLY LIST:

REFERENCE NUMBER: 03000350

REASONS FOR REVIEW:

APPEAL:NDATA PROBLEM:NLANDSCAPE:NLESS THAN 50 YEARS:NOTHER:NPDIL:NPERIOD:NPROGRAM UNAPPROVED:NREQUEST:NSAMPLE:NSLR DRAFT:YNATIONAL:N

COMMENT WAIVER: N

ACCEPT ____RETURN ____REJECT _____DATE

ABSTRACT/SUMMARY COMMENTS:

RECOM./CRITERIA accept	
REVIEWER Dauese	DISCIPLINE architectural History
TELEPHONE	DATE 572/03

DOCUMENTATION see attached comments Y/N see attached SLR Y/N



	Reading The	'n
	19	
NAT R	SISTER Ford an	

WEST VIRGINIA DIVISION OF CULTURE AND HISTORY

March 18, 2003

Ms. Carol D. Shull Keeper, National Register of Historic Places National Park Service 2280 National Register of Historic Places 1201 "I" (Eye) Street, NW Washington D.C. 20005

Dear Ms. Shull:

We are submitting for your review and approval the following National Register registration forms:

Christian Allemong House–Jefferson County Baker's Fort Massacre Site–Hancock County Edward Colston House–Berkeley County Clarence Hovermale House–Morgan County George Pinkney Morgan House–Marion County W.H. Smith Hardware Company Building–Wood County Virginian Railway Yard Historic District–Mercer County

The enclosed nominations have been approved by the State Archives and History Commission in accordance with Federal regulations for listing in the National Register of Historic Places. We submit the *Baker's Fort Massacre Site* registration form as the final installment of the requested revisions to the unsuccessful *Baker's Bottom Historic District*, Newell vicinity, Hancock County, which has been split into three separate entities. Parts one and two, the *Nathan Hellings Apple Barn*, and *Waterford Park*, respectively, were resubmitted and listed in the National Register on December 12, 2002.

Additionally, a replacement photo log and five replacement archival photographs are enclosed for combination with the *Fort Boreman* registration form, a resource located in Parkersburg, Wood County, that is currently being held for listing. The revised photo log strikes photo four of six, as our photography service lab could not successfully reproduce the image. In our opinion, the remaining photographs document the fort site adequately.

Sincerely Mar A Ame

Alan R. Rowe National Register/Survey Coordinator

Enclosures

THE CULTURAL CENTER • 1900 KANAWHA BOULEVARD, EAST • CHARLESTON, WEST VIRGINIA 25305-0300 TELEPHONE 304-558-0220 • FAX 304-558-2779 • TDD 304-558-3562 EEO/AA EMPLOYER