

Form No.	10-301
(7/72)	

OK.

Z

ш

ш

UNITED STATES DEPARTMENT OF THE INTERIOR NATIONAL PARK SERVICE

STA	TE			
		M	ain	íε

	Ma:
COUNTY	

Hancock

	FOR	NPS	USE	ONLY	
ENT	DV N	111140	60		DAT

NATIONAL REGISTER OF HISTORIC PLACES PROPERTY PHOTOGRAPH FORM

Trong	all entries - attach to or enci	loce with abo	tootann!				
(Type all entries - attach to or enclose with photograph)				IAN 8	1975		
IAME .					(0)1000		
COMMON:	Somesville Historic	District					
AND/OR HISTORI	C:						
OCATION							

CITY OR TOWN:		100					
	Mount Desert						
STATE:		CODE	COUNTY:				
	Maine	23		Hancock	- Andrews		
HOTO REFERE	NCE /			16		\nearrow	
PHOTO CREDIT:			The second secon		The second second second		
PHOTO CREDITE	Earle G. Shettlewort	th, Jr.		1		VON	

DATE OF PHOTO: 9/16/74

NEGATIVE FILED AT:

Maine Historic Preservation Commission

4. IDENTIFICATION DESCRIBE VIEW, DIRECTION, ETC.

Lewis Somes House from the southeast.

NATIONAL REGISTER

RECEIVED



Form No.	10-301a
/7 /72\	

UNITED STATES DEPARTMENT OF THE INTERIOR NATIONAL PARK SERVICE

NATIONAL REGISTER OF HISTORIC PLACES

PROPERTY PHOTOGRAPH FORM

Maine
County
Hancock
FOR NPS USE ONLY
ENTRY NUMBER DATE

(Tues	(Type all entries - attach to or enclose with photograph)		DATE	
(1 ype			075	
NAME .		JAN 0	101.0	
COMMON:	Somesville Historic District			
AND/OR HISTOR	IC:			
OCATION				
STREET AND NU	MBER:	21/12	7	
CITY OR TOWN:	Mount Desert	Kil		
STATE:	CODE COUNTY:	landock RECEIVED	009	
HOTO REFERE		ZI	914 7	
PHOTO CREDIT:	Earle G. Shettleworth, Jr.	MOAL		
DATE OF PHOTO		NATION	IAL C	
NEGATIVE FILE	D AT:	REGIS	TER A	
	Maine Historic Preservation Commission	NEO.		
DENTIFICATIO	IN .	<u> </u>		
DESCRIBE VIE	W, DIRECTION, ETC.	Viol.		
	Nathan Salisbury House from the norther	ast (on left).		
1 2	213			



STATE UNITED STATES DEPARTMENT OF THE INTERIOR Form No. 10-301a NATIONAL PARK SERVICE Maine (7/72)COUNTY NATIONAL REGISTER OF HISTORIC PLACES Hancock PROPERTY PHOTOGRAPH FORM FOR NPS USE ONLY **ENTRY NUMBER** DATE (Type all entries - attach to or enclose with photograph) S Z I. NAME 0 COMMON: Somesville Historic District AND/OR HISTORIC: LOCATION STREET AND NUMBER: \supset CITY OR TOWN: œ Mount Desert STATE: COUNTY: CODE CODE Maine 23 S Hancock 009 3. PHOTO REFERENCE рното сверіт: Earle G. Shettleworth, Jr. DATE OF PHOTO: 9/16/74 RECEIVED ш NEGATIVE FILED AT: Maine Historic Preservation Commission ш 4. IDENTIFICATION DESCRIBE VIEW, DIRECTION, ETC. NATIONAL REGISTER Mount Desert Tavern from the east.




UNITED STATES DEPARTMENT OF THE INTERIOR NATIONAL PARK SERVICE

NATIONAL REGISTER OF HISTORIC PLACES PROPERTY PHOTOGRAPH FORM

Maine
County
Hancock
FOR NPS USE ONLY
ENTRY NUMBER DATE

(Tw	pe all entries - attach to or enclose with photograph)	ENTRY NUMBER	DATE	
(1)	be all entries - attach to of chorose with photography	1AN 8 19	75	
I. NAME		2011		
COMMON:	Somesville Historic District			
AND/OR HIST	ORIC:			
2. LOCATION				
STREET AND	NUMBER:			
CITY OR TOW	N:			
	Mount Desert			
STATE:	CODE COUNTY:		CODE	
	Maine 23	Hancock	009	
3. PHOTO REFE	RENGE		<u> </u>	
PHOTO CRED	T: Earle G. Shettleworth, Jr.		$\langle \lambda \rangle$	
DATE OF PHO	это: 9/16/74	117	Val.	
NEGATIVE FI	Maine Historic Preservation Commission	RECEIVED	E	
4 IDENTIFICAT	TON	1914	-4	
DESCRIBE V	IEW, DIRECTION, ETC.	MOA	[b]	
		MATIONAL	1-1	
		REGISTER	i	
	Abraham Somes House from the southeast	RECO		
#4	2/2			



UNITED STATES DEPARTMENT OF THE INTERIOR NATIONAL PARK SERVICE


NATIONAL REGISTER OF HISTORIC PLACES

PROPERTY PHOTOGRAPH FORM

Maine
COUNTY

Hancock
FOR NPS USE ONLY

(T	pe all entries - attach to or enclose with photograph)	ENTRY NUMBER	DATE
. NAME		JAN 8 19 75	
COMMON:	Somesville Historic District		
AND/OR HIS			
LOCATION			
STREET AND	NUMBER:		
CITY OR TO			
STATE:	Mount Desert		1
7	Maine 23	Hancock (STITE)	COL
. PHOTO REF		HallCock	1,500
PHOTO CREI	ידי: Earle G. Shettleworth, Jr.	137	$\overline{}$
DATE OF PH	ото: 9/16/74	RECEIVED	
NEGATIVE F	Maine Historic Preservation Commission	171	14 7
4 IDENTIFICA	TION	1 110	
DESCRIBE	VIEW, DIRECTION, ETC.	NATIONAL REGISTER	Ř /
	Somes Harbor looking Northeast.	No Control	
# 0	0/12		



UNITED STATES DEPARTMENT OF THE INTERIOR NATIONAL PARK SERVICE

STATE

Ma	ine	


NATIONAL REGISTER OF HISTORIC PLACES

COUNTY

Hancock FOR NPS USE ONLY

PROPERTY PHOTOGRAPH FORM

ENTRY NUMBER DATE (Type all entries - attach to or enclose with photograph) S Z NAME Somesville Historic District 0 COMMON: AND/OR HISTORIC: 2. LOCATION STREET AND NUMBER: U CITY OR TOWN: 2 Mount Desert COUNTY: CODE STATE: CODE 23 Maine Hancock 009 S 3. PHOTO REFERENCE Z RECEIVED рното скеріт: Earle G. Shettleworth, Jr. DATE OF PHOTO: 9/16/74 NOV 11 1974 Ш NEGATIVE FILED AT: Maine Historic Preservation Commission ш NATIONAL 4. IDENTIFICATION REGISTER DESCRIBE VIEW, DIRECTION, ETC. Somesville Mill Pond looking west.



UNITED STATES DEPARTMENT OF THE INTERIOR NATIONAL PARK SERVICE

STATE Maine

COUNTY

NATIONAL	REGISTER	OF HIST	ORIC	PLACE

Hancock

	PROPERTY PHOTOGRAPH FORM (Type all entries - attach to or enclose with photograph)			FOR NPS USE ONLY			
				ENT	TRY NUMBER	DATE	
. NA	ΛE					JAN 8 10	75
co	MMON:	Somesville Historic Dist	rict				
AN	D/OR HISTORI						
(0)	CATION						
ST	REET AND NUM	ABER:					
CIT	TY OR TOWN:						
		Mount Desert					
ST	ATE:		CODE	COUNTY:			CODE
		Maine	23		Hancock	TIMIT	009
. PHO	OTO REFERE	NCE ,			/(\$	STATE OF THE PARTY	X
РН	OTO CREDIT:	Earle G. Shettleworth, J	r.				
DA	TE OF PHOTO:				144	COVED	164
NE	GATIVE FILED				D	RECEIV	to the
		Maine Historic Preservat	ion C	ommissio	n —	1974	1
COCCCCCCCCCCCCCCCCCCCCCCCCCCCCCCCCCCCC	NTIFICATION	<u> </u>			6	HOW IN 1974	75)
DE	SCRIBE VIEW	, DIRECTION, ETC.			1	NO	I may
					1	NATIONAL REGISTER	t:1
					150	REGIS.	
		Mount Desert Museum from	the	east.	1.	`	·
	" M = 1	2			16		
	# 107	10				wild specific to "	



Z 0

œ

S

Z

ш

ш

S

UNITED STATES DEPARTMENT OF THE INTERIOR NATIONAL PARK SERVICE

STATE Maine

N	ATIONAL	REGISTE	ROF	HISTORIC	PLACES

COUNTY Hancock

PROPERTY PHOTOGRAPH FORM

FOR NPS USE ONLY

(Type all entries - attach to or enclose with photograph)

ENTRY NUMBER DATE 1975

			JA
IAME			
соммой:	Somesville Histori	c District	
AND/OR HIST			
OCATION		2.1	
STREET AND	NUMBER:		
CITY OR TOW	N:		
	Mount Desert		
STATE:	Descrit	CODE COUNTY:	
	Maine	23 Hay	ncock
HOTO REFE	RENCE /		/A 117
PHOTO CRED			***************************************
HOTO CHED	T: Earle G. Shettlewo	rth. Jr.	
	Earle G. Shettlewo	rth, Jr.	
	ото: 9/16/74	rth, Jr.	RECEIVE

4. IDENTIFICATION

DESCRIBE VIEW, DIRECTION, ETC.

Somes Brook looking northeast.

Maine Historic Preservation Commission

NATIONAL REGISTER CODE

009



UNITED STATES DEPARTMENT OF THE INTERIOR NATIONAL PARK SERVICE

PROPERTY PHOTOGRAPH FORM

Maine
County

Hancock
FOR NPS USE ONLY
ENTRY NUMBER 8 1975 TE

	(Type	all entries - attach to or enclose w	ith photograph)	ENTRY NUM	N 8	1970ATE
1.	NAME .					
	соммон:	Somesville Historic Dist	rict			
	AND/OR HISTORI					
2.	LOCATION					
	STREET AND NU	MBER:				
	CITY OR TOWN:	Mount Desert				
	STATE:	Maine	CODE COUNTY:	ncock ell	PI):	009
3	PHOTO REFERE				7	27
	PHOTO CREDIT:	Earle G. Shettleworth, J	r.	117	-10	Kil
	DATE OF PHOTO	: 9/16/74		RECEI	VED	150
	NEGATIVE FILE	PAT: Maine Historic Preservat	ion Commission	21	1 1974	E
4	IDENTIFICATIO			Man.		7-6
	DESCRIBE VIE	N, DIRECTION, ETC.		NAT RE	NONAL GISTER	7
	W 9 =	Isaac Somes House from t	he southeast.	CONTROL OF THE PARTY OF THE PAR	III	



œ

SEE

UNITED STATES DEPARTMENT OF THE INTERIOR NATIONAL PARK SERVICE

NATIONAL REGISTER OF HISTORIC PLACES PROPERTY PHOTOGRAPH FORM

(Type all entries - attach to or enclose with photograph)

STATE		
Maine		
COUNTY		
Hancock		
Maine OUNTY Hancock FOR NPS USE ONLY ENTRY NUMBER DATE		
ENTRY NUMBER	DATE	
JAN 8 1975		

NAME				
COMMON:	Somesville Historic	District		
AND/OR HIST	ORIC:			
LOCATION			-	
STREET AND	NUMBER:			
CITY OR TOWN				and a second
	Mount Desert		15	12/
STATE:		CODE COUNT	Y:	CODE
	Maine	23	Hancock	009
HOTO REFE			A med	envED <
PHOTO CREDI	T: Earle G. Shettlewort	th, Jr.	20 REC	1-5
DATE OF PHO	то: 9/16/74		C1-	AL INIA
NEGATIVE FI	LED AT:		H NOA	11 171
	Maine Historic Prese	ervation Commiss	sion li	TO TO
IDENTIFICAT	TON		AN KII	HOTER V
DESCRIBE V	IEW, DIRECTION, ETC.		RE	GISTER
			10%	
1	Somesville Union Med	eting House nort	thwest facade.	, partir
	bomesville onion nev	ecting mouse nor	ciinobe racaapi	the separate of making the second sec
	P			
#10	1012			
11/10	of 10			



Form No.	10-301
(7/72)	

œ

UNITED STATES DEPARTMENT OF THE INTERIOR NATIONAL PARK SERVICE

NATIONAL	REGISTER	OF HISTORIC	PLACES
PROPER	ту рното	GRAPH FORM	

(Type all entries - attach to or enclose with photograph)

STATE "	
Maine	
COUNTY	
Hancock	
FOR NPS USE ONL	Υ
ENTRY NUMBER	DATE
TRAI O	1075

NAME						
COMMON:	Somesville Histori	c District				
AND/OR HIST	ORIC:					
LOCATION						
STREET AND	NUMBER:				`	
CITY OR TOW	COMMON: Somesville Historic District AND/OR HISTORIC: OCATION STREET AND NUMBER: CITY OR TOWN: Mount Desert					
STATE:		CODE	COUNTY:	150		SODE
	Maine	23		Hancoc	k	6
PHOTO REFE	A SECURITY PROGRAMMA A SECURIT				((Xauwa)	
PHOTO CRED	T: Earle G. Shettlewo	code COUNTY: 23 Hancock RECEIVED tleworth, Jr. NOV 11 1974 c Preservation Commission NATIONAL REGISTER				
DATE OF PHO				* Mintelligent, etc.	NOV 11 1974	9
NEGATIVE FI		eservation Co	ommission	15	NATIONAL	1-6
DENTIFICAT	FION			XX	REGISTER	$-\mathcal{K}I$
DESCRIBE V	Mount Desert Code County: Maine Maine					
	Somesville Union M	Meeting House	e from the	e northw	est.	
11 #	212					



Form (7/72)	No. 1(-301
S		
z		NAM.
0,	-	СОМ
	1	AND
-	2.	0.0

UNITED STATES DEPARTMENT OF THE INTERIOR NATIONAL PARK SERVICE

NATIONAL REGISTER OF HISTORIC PLACES

STATE Maine COUNTY

			Hallcock	
	PROPERTY PHOTOGRAPI	H FORM	FOR NPS USE ONL	Y
(7)	ype all entries rattach to or encl	loss with shotograph)	ENTRY NUMBER "	" DATE
. (1)	ype all entries Pattach to or enci	iose with photograph)	JAN 8 1975	1
NAME	1000			
COMMON:	Somesville Historic	District		
AND/OR HIS	TORIC: 44 3 de			
LOCATION				
STREET AND	NUMBER:			
CITY OR TO	WN:	!		
	Moutn Desert	`		
STATE:		CODE COUNTY:		COD
	Maine	23	Hancock	009
PHOTO REF	ERENCE /			
PHOTO CRE	DIT: Earle G. Shettleworth	ı, Jr.	5 / C	_
DATE OF PH	ното: 9/16/74			(A)
NEGATIVE			RECEIVED	M
	Maine Historic Prese	ervation Commissid	n. /	TEL
. IDENTIFICA			NOV 1 1971 N	
DESCRIBE	VIEW, DIRECTION, ETC.		1,17,4	H
			NATIONAL	FEL
	John M. Noyes House	from the east.	REGISTER	~9
			103	\vee
			V	/