# ON THIS SPOT THE FIRST SCHOOL IN SENTER WAS TAKENED BY MICE CATHOLOGY

This Tablet was Escaled by the Washington University State Wishonizal Society....

## UNITED STATES DEPARTMENT OF THE INTERIOR NATIONAL PARK SERVICE

## NATIONAL REGISTER OF HISTORIC PLACES PROPERTY PHOTOGRAPH FORM

œ

Ш

STATE	19.
COUNTY	
mes are built for	
FOR NPS USE ON	ILY

	TON THE OUTE	
(Type all entries - attach to or enclose with photograph)	ENTRY NUMBER	DATE
1. NAME	70.6.46.0004	6/22/7
COMMON: Pioneer Square - Skid Road Distric	:t	
AND/OR HISTORIC:		
2. LOCATION		
STREET AND NUMBER:		
Boundaries as marked on map and described	under item #2	
CITY OR TOWN:	20011   2	
Seattle 98104		
STATE: CODE COUNTY:		
Washington 46 Kin	~	CODE
3. PHOTO REFERENCE	9	33
рното скешт: Werner Leggenhager	18119	
DATE OF PHOTO: Unknown	(1)	
NEGATIVE FILED AT:	7	\
Werner Leggenhager	10 1 7 1	
4 IDENTIFICATION	1 22 0 7	
DESCRIBE VIEW, DIRECTION, ETC.	10000	-
	1 0 1 0 V	/
First school plaque - taught by C. Bla	ine	
Center block, east side of 1st Avenue	between Cherry	
and Columbia Streets	15113	
Closeup of plaque		
The same of the same of the same of		



	UNITED STATES DEPARTMENT OF THE INTERIOR NATIONAL PARK SERVICE	STATE			
	NATIONAL REGISTER OF HISTORIC PLACES	COUNTY			
	PROPERTY PHOTOGRAPH FORM	FOR NPS USE ON	ILY		
		ENTRY NUMBER	DATE		
S	(Type all entries - attach to or enclose with photograph)	70.6.46.0004	6/22/7		
z	1. NAME	7.28.62	7 /		
0	COMMON: Pioneer Square - Skid Road District				
_	AND/OR HISTORIC:				
$\vdash$	2. LOCATION	The second second	A - 200 CO - 100 CO		
U	Boundaries as marked on map and described under item #2				
R	Seattle 98104				
LS	Washington 46 King	g	33		
z	3. PHOTO REFERENCE	101119	4.74		
_	PHOTO CREDIT: Werner Leggenhager	A			
_	DATE OF PHOTO: 1950'S	0 2 5			
ш	NEGATIVE FILED AT Werner Leggenhager	强 0美目			
S	4. IDENTIFICATION	1 000 00	7.5h		
S	DESCRIBE VIEW, DIRECTION, ETC.	1 100 0			
	L. S. Smith Tower - View N.E. of south	facade.			
		61161			

## UNITED PARCEL SERVICE

IN AUGUST 1907, IN A 6 BY 17 FOOT
OFFICE UNDER THE ORIGINAL SIDEWALK
HERE, A FEW MESSENGER BOYS BEGAN
THE BUSINESS WHICH THEIR MANY THOUSAND
SUCCESSORS EXTENDED THROUGHOUT THE
VAST REGIONS OF OUR COUNTRY COVERED
BY UNITED PARCEL SERVICE TODAY.

EXEMPLIFYING THE OPPORTUNITIES OPEN TO PRIVATE CITIZENS UNDER THE CONSTITUTION OF THE UNITED STATES OF AMERICA, THIS PLAQUE WAS PLACED IN JANUARY 1967, WITH THE COOPERATION AND APPRECIATION OF THE SEATTLE HISTORICAL SOCIETY.

#### UNITED STATES DEPARTMENT OF THE INTERIOR NATIONAL PARK SERVICE

### NATIONAL REGISTER OF HISTORIC PLACES PROPERTY PHOTOGRAPH FORM

2

Z

ш

STATE	
COUNTY	
FOR NPS USE ONL	.Y = .
ENTRY NUMBER	DATE
70.6.46.0004	6/22/7

(m II - this - attach to or angless with photograph)	ENTRY NUMBER	
(Type all entries - attach to or enclose with photograph)	0.6.46 DOOK	6/22
1.7	0007	10/
NAME Chid Pood Digtrict		
COMMON: Pioneer Square - Skid Road District	,	
AND/OR HISTORIC:		
LOCATION -		
STREET AND NUMBER:	7	
Boundaries as marked on map and described u	nder item #2	
CITY OR TOWN:		
Seattle 98104		1
STATE: CODE COUNTY: Washington 46 King		co
Washington		
PHOTO REFERENCE		
рното сверит: Werner Leggenhager	TIRI	
date of photo: Unknown	(9)	10)
NEGATIVE FILED AT:	(ca)	X
Werner Leggenhager	19/ 5	200
IDENTIFICATION	N 74	Carl
DESCRIBE VIEW, DIRECTION, ETC.	10 10 1	3
	H 5.9 5	50
United Parcel Plaque - Closeup of plaque	一一一	a to
	Ja Dr	(4)

SHE OF THE SHALLER FORT TO PROTECT
THE WHITES IN THE INDIAN WAR OF 1855. A
STOCKADE STRETCHED FROM HERE TO THE MAIN
BLOCKHOUSE AT THE FOOT OF CHERRY STREET
THE TAbles was discised by the Washington University State
Historical Society. November 18, 1905

#### UNITED STATES DEPARTMENT OF THE INTERIOR " NATIONAL PARK SERVICE

### NATIONAL REGISTER OF HISTORIC PLACES PROPERTY PHOTOGRAPH FORM

Z

 $\alpha$ 

ш ш

STATE	0 - 3 - 3
COUNTY	
FOR NPS USE ON	ILY
ENTRY NUMBER	DATE
70.6.46.0004	型[0]

(Type all entries - attach to or enclose w	vith nhotograph)	ENTRY NOMBER	DATE
		70.6.46.0004	78 6/2
1. NAME		1.00	
соммом: Pioneer Square - Skid Ro	ad District		
AND/OR HISTORIC:	TOTAL WENTER		
2. LOCATION			
STREET AND NUMBER:			
Boundaries as marked on map a	nd describe	ed under item #2	
CITY OR TOWN:		The direct recit #2	
Seattle 98104			
STATE: USAN .	CODE COUNTY:		CODE
Washington	46 King	01/14	33
3. PHOTO REFERENCE	TO TREE	3113	1 33
PHOTO CREDIT: Werner Leggengager		13 8312	
DATE OF PHOTO: Unknown		7 7 15 15 7 1 (S)	
NEGATIVE FILED AT:		1017 XV	
Werner Leggenhager	-	7 0/6/ 0	
4 IDENTIFICATION		CO DIAM MAH	
DESCRIBE VIEW, DIRECTION, ETC.		V 13/1/3/1711	,
		100 P 10 /00/1	2, 4
Small fort plaque - closeup		(IOUTTS)	
Pamara roro pragae croscap		Oli	
			i



#### UNITED STATES DEPARTMENT OF THE INTERIOR NATIONAL PARK SERVICE

### NATIONAL REGISTER OF HISTORIC PLACES PROPERTY PHOTOGRAPH FORM

TATE	
OUNTY	
FOR NPS USE ON	LY 19
ENTRY NUMBER	DATE
0.6.46.0004	6/22/7
	1

(Type all entries - attach to or enclose with photograph)	1001-
1. NAME 10.6:46.0004 16	124
COMMON: Pioneer Square - Skid Road District	
AND/OR HISTORIC:	
2. LOCATION	
STREET AND NUMBER: Boundaries as marked on map and described under item #2	
Seattle 98104	
Washington CODE COUNTY:	CODE 33
3. PHOTO REFERENCE	
PHOTO CREDIT: Werner Leggenhager	
DATE OF PHOTO: 1959	
Werner Leggenhager	
4 IDENTIFICATION	
DESCRIBE VIEW, DIRECTION, ETC.	
Mutual Life Building - View west of east facade (front)	



PIONEER SQUARE HISTORIC DISTRICT:) NEW EMBLAND BUILDING 53-76-00134-00

53-76-00134-00



delethinger Maynerd Bek. Deiski Horton Bldg Late 1890's NPS Number 70-6-46-0004 NATIONAL PARK SERVICE NATIONAL REGISTER OF HISTORIC PLACES Loc. PROPERTY PHOTOGRAPH FORM FOR NPS USE ONLY (Type all entries - attach to or enclose with photograph) ENTRY NUMBER NAME Pioneer Square - Skid Road District 2. LOCATION U Boundaries as marked on map and described under item CITY OR TOWN! œ Seattle 98104 COUNTY CODE Washington 46 Kina Seattle Historical Society Seattle Historical Society IDENTIFICATION DESCRIBE VIEW, DIRECTION, ETC. Maynard Block view west of east (Front) facade



	UNITED STATES DEPARTMENT OF THE INTERIOR NATIONAL PARK SERVICE	STATE	
	NATIONAL REGISTER OF HISTORIC PLACES	FOR NPS USE ONLY	
	PROPERTY PHOTOGRAPH FORM		
S	(Type all entries - attach to or enclose with photograph)	ENTRY NUMBER	DATE
		70.6.46.0004	6/22/7
z	1. NAME	5-745-5	
0	COMMON: Pioneer Square - Skid Road Distric	t	
_	AND/OR HISTORIC:	-	
-	2. LOCATION STREET AND NUMBER:	1.174-99-325-39-32-579	200
C		3 day 44cm #2	
$\supset$	Boundaries as marked on map and describe	d under Item #2	
œ	Seattle 98104		
_			CODE
-	Washington 46 Kin	σ.	33
7	3. PHOTO REFERENCE		
z	PHOTO CREDIT: Werner Leggenhager		
_	рате ог риото: 1960's		
ш	NEGATIVE FILEO A Werner Leggenhager		
ш	Werner Leggennager		
	4. IDENTIFICATION	31 L19/	10 - 10 N
٠,	DESCRIBE VIEW, DIRECTION, ETC.	1	
		V 2 8 3 1	
	Looking down on mosaic in sidewalk	1 1 1 1 1	
	LOOKING down on mosaic in sidewark	1 20 0 TO T	
	\ \ \ \ \ \ \ \ \ \ \ \ \ \ \ \ \ \ \	60 3	
		7 026 0 9	
	The state of the s	(3) C. (2)	



PIONER SQUERE- SKID ROPD NATIONAL HISTORIC DISTRICT

PROPERTY ID #: 9

LOCATION OF NEGATIVES: K.M. LINK (THOMAS STREET HISTORY SERVICES, SEATTLE) VIEW LOOKING SW FROM POST SYENUE

VIEW LOOKING SW FROM POST EVENDER (AUEY) & YESVER WAY NORTH EVENDTION PHOTO Number: 1


Thouse Soupre - Skip Ropo



PIONERN SQUARE - SKID ROAD NATIONAL HISTORICE DISTRICT SCHWABACHER BUILDING (YESLER WAY ELEVATION) 105 Int see SEATTLES KING COUNTY, WASHINGTON PROPERTY ID #: 32 PHOTOGRAPHER: KARIN LINK LOCATION OF NEGLTIVE: K.M. LINK (THOMAS STERRET HISTORY SERVICES, SEATTLE) Photo Number: 2



PIONEER SQUARE - SKID ROAD NATIONAL HISTORICE DISTRICT YESLER BUILDING, FORMER BANK OF COMMERCE 95 YESLER WAY SEATTLE, KING COUNTY, WASHINGTON PROPERTY 10#:31 PHOTOGRAPHER: KARIN LINK LOCATION OF NEGATIVES: K.M. LINK (THOMAS ST HISTORY SERVICES, SEATTLE) VIEW OF YESLER WAY ELEVATION (looking Southeast) PHOTO NUMBER: 3



PIONERR SQUERE- SKID TOOSO NATIONAL HISTORICE DISTRICT PERGOLA ( PIONEER BUILDING IN
BACKGROUND) PIONEER PLACE
SEATTLE, KING COUNTY, WASHINGTON PROPERTY 105: # 63 (\$ 61) PHOPOGRAPHER: KARIN LINK DATE OF PHOJO: DECEMBER 11, 2004 LOCATION OF NEGATIVE: K.M. LINK (THOMAS STREET HISTORY SERVICES, SEATTLE) VIEW FROM NW CORNER OF FIRST AVENUE & YESLER WAY Photo Number: 4



PIONESE SQUARE - SKID TOOPD NATIONAL HISTORIC DISTRICT

PIONEER BUILDING - DETRILS OVER

606 1 st svence SEATTLE, KING COUNTY, WASHINGTON

PHOPOGRAPHER: KARIN LINK

LOCATION OF NEGATIVE: K.M. LINK (THOMAS STREET HISTORY SYCS, SEATTLE)

CLOSEUP VIEW FROM PIONEER PLACE. WEST ELEVATION DETAILS.

Photo Number: 5

DATE OF PHOTO: DEC. 11, 2004

PROPERTY ID: 61

PORTAL. WEST EVENATION.



PIONEER SQUARE-SKID ROAD NATIONAL HISTORIC DISTRICT LOWMAN BUILDING/LOWMEN Hanford Bldg 107 CHERRY ST 1616 INF AVE SEATTLE, KING COUNTY, WASHINGTON PROPERTY 105: 58 \$ 59 PHOTOGRAPHER: KARIN LINK DATE OF PHOPO: DEC. 11, 2004 LOCATION OF NEGATIVE: K.M. LINK (THOMAS ST HISTORY SVCS, SEATTLE) WEST ELEVATIONS

(VIEW FROM PARKING LOT OFF WEST SIDE OF FIRST AVE)

Photo Number: 6



PIONEER SQUINE-SKID ROAD NATIONAL HISTORIC DISTRICT (FROM FOREGROUND) OLYMPIC BUILDING, MERCHANT'S CAFE BUILDING / FORMER SANDERSON BLOCK;

INTERURBAN BUILDING FORMER SEATTLE NATIONAL BANK BUILDING -- (IN DISTANCE): CAMPBELL-EULER BUILDING & FRYE APPETMENTS FORMER FRYE HOTEL ADDRESSES: 109 YESUEL WAY, IT YESUEL WAY, 119 YESLER WAY; 102 OCCIDENTAL WAY 5;

THE BOHEMIAN FORMER PRODUCT BLOCK; KORN BLOCK;

201 YESLER WAYS 223 YESLOR WAY 8. SEATTLE, KING COUNTY, WASHINGTON PROPERTY ID #5: 67,90, 91,92,92,113 \$ 171 PHOTOGRAPHER: KARIN LINK

DATE OF PHOTO: DEC. 11, 2004 LOGATION OF NEG .: K.M. LINK (THOMAS ST HISTORY SYCS, SEPTTLE)

VIEW EAST ALONG YESLER WAY FROM NW CORNER OF 1st SYENUE Photo Number: 7



PIONEER SQUARE - SKID ROAD NATIONAL HISTORICE DISTRICT FROM L TOR; KORN BLOCK; THE BOHEMIAN / FORMER PSODEN BLOCK; MERCHANT IS CAFE BUILDING/ FORMER SANDERSON BLOCK. ADDRESSES: 119, 111 \$ 109 YESLER WAY. SEATTLE, KING COUNTY; WA PROPERTY ID. #5. 90, 91,92 PHOTOGRAPHER: KARIN LINK

LOCATION OF NEG: K.M. LINK

(THOMKS STREET HISTORY SXCS, SEATTLE)

DATE: DEC 11, 2004

VIEW OF THREE BUILDINGS

BETWEEN OCCIDENTAL WAY S.

Photo Number: 8



PIONEER SQUARE-SKID ROAD NATIONAL HISTORIC DISTRICT

DETAIL - INTERURBAN BUILDING/ FORMER SEATTLE NATIONAL BANK

102 OCCIDENTAL WAYS. SEATTLE, KING COUNTY, WA PROPERTY 10#: 113

PHOTOGRAPHER: \* AIRIN LINK DATE OF PHOTO; DEC 11, 2004

LOCATION OF NEG: K.M. LINK (THOMAS ST HISTORY SYCS, SEATTLE)

NOIZTHWEST CORNER ENTRY: DETAIL OVER PORTAL

Photo Number: 9



PIONEER SQUARE-SKID TEGAD
NATIONAL HISTORIC TO/STRUCT
INTERVERBAN BUILDING

FORMER SEATTLE NATIONAL BANK 102 OCCIDENTAL WAY 5. SEATTLE, KING COUNTY, WA

Property D#: 113

Photo Number: 10

PHOTOGRAPHER: KARIN LINK

DATE OF PHOTO: DEC. 11, 2004

LOCATION OF NEG.: K.M. LINK

(THOMAS ST HISTORY SVCS, SEATTRE)

NORTH ELEVATION - DETAIL

AT ENTRY WAY



PIONEER SQUARE-SKID ROAD NATIONAL HISTORIC DISTRICT CITY CLUB BUILDING 112 IRST AVE S. SEATTLE, LING COUNTY, WA PROPERTY 10#: 68 PHOTOGRAPHER: KARIN LINE DATE OF PHOTO: DEC.11, 2004 LOCATION OF NEG: K.M. LINK

LOCATION OF NEG: K.M. LINK

(THOMAS ST HISTORY EVES, SEATTLE)

VIEW SOUTH FROM NW GRNER

ON IRST SVE S & YESLER WAY

Photo Number: 11



PIONER SQUARE - SKID PROAD NATIONAL HISTORIC DISTRICT (FOREGROUND) TERRY - DENNY BUILDING IMP AVENUE S. FACADE OF SCHWABACHER BUILDING, MUTUAL LIFE BUILDING/ FORMER YESLER BUILDING ( PARTIAL VIEW). 109, 105 Int AVE \$ \$ 605 IRT AVE SEATTLE, KING COUNTY, WA Property 10#5: 33,32 \$ 30 PHOTOGRAPHER : KARIN LINK DATE OF PHOTO: DEC. 11, 2004 LOCATION OF NEG.: K.M. LINE (THOMAS STREET HISTORY SENVICES, SEATH VIEW OF WEST SIDE OF FIRSTANDS. FROM WASHINGTON ST TO YESCENE WAY (\$ BEYOND) Photo Number. 12



PIONEER SQUARE - SKID PEOPED NATIONAL HISTORIC DISTRICT


TERRY DENNY BUILDING, DETAIL

109 IRST AVE S.

SEATTLE, KING GUNTY, WA PROPERTY 10#: 33 PHOTOGRAPHER: KARIN LINK DATE OF PHOTO: DEC. 11, 2004 LOCATION OF NEG.: K. M. LINK (THOMAS STREET HISTORY SYCS, SEPTITE)

Photo Number: 13

LUNETTE - MAIN FACADE




Pioneen Square - SKID ROAD NATIONAL HISTORIC DISTRICT MAYNARD BUILDING SEATTLE, KING COUNTY, WA PROPERTY 10#:34
PHOTOGRAPHER: KARIN LINK DATE OF PHOTO: DEC. \$11, 2004 LOCATION OF NEG: K.M. LINE (THOMAS ST HISTORY EVES, SEATTLE) VIEW FROM SE CORNER OF IRST AVE S. & S. WASHINGTON ST Photo Number: 14



PIONEER SQUARE - SKID ROAD NATIONAL HISTORIC DISTRICT (FROM RIGHT TO LEFT) I & M HOTEL BUILDING; SKAGIT HOTEL BUILDING - THE CONTRAL; 209, 211 \$ 213 IRST AVE S.; THE NEW ENGLAND SEPTTLE, HING COUNTY, WA PROPERTY 10 #5: 36, 37, 38, 39, PHOTOGRAPHER: KARIN LINE DATE OF PHOTO: DEC. 11, 2004 LOCATION OF NEG.: K.M. LINK (THOMAS ST HISTORY SVCS, SEATTLE)

VIEW OF W. SIDE OF IRST AVE S. FROM S. MAIN ST TO S. WASHINGTON ST.



PIONEER SOUPRE- SKID TROPD NATIONAL HISTORICE DISTING

211 IRST AVE S. SEATTLE, KING COUNTY, WA PROPERTY 10# :39 PHOTOGRAPHER: KARIN LINE DATE OF PHOTO: DEC. 11, 2004 LOCATION OF NEG.: K.M. LINE (THOMAS ST HISTORY SVCS, SEPTTLE)

EAST ELEVATION



PIONEER SQUARE - SKID ROAD NATIONAL HISTORIC DISTRICT NEW ENGLAND HOTEL 219 INF AVE 5. SEATTLE, KING COUNTY, PROPERTY ID#: 41 PHOTOGRAPHER: KARIN LINK PATE OF PHOTO: DEC 11, 2004 LOCATION OF NEG: K. M. LINK (THOMAS ST HISTORY EVCS, SEPTTLE)

FLOUTH & EAST ELEVATIONS

Photo Number: 17



PIONEER SQUARE - SKID ROAD NATIONAL HISTORIC DISTRICT BREAD OF LIFE MISSION/ FORMER MATILDA WINEHLL BLOCK 301 I PEST AVE S. SEATTLE, KNG COUNTY, WA PROPERTY 10 # 42 PHOTOGRAPHER: KARIN LINK DATE OF PHOTO: DEC 11, 2004

LOCATION OF NEG: K.M. LINK (THOMAS ST HISTORY SVCS, SEATTLE) EAST & NORTH ELEVATIONS Photo Number: 18



PIONEER SQUARE - SKID TEGAD NATIONAL HISTORIC DISTRICT BREAD OF LIFE MISSION / MATILDA WINEHILL BLOCK -CORNER BAY DETAIL 301 IRST AVE S

SEATTLE, KING COUNTY, WA PROPERTY 10 #: 42 PHOTOGRAPHER: KARIN LINK

LOCATION OF NEG: K.M. LINK (THOMAS ST HISTORY SVCS, SEATTLE)

DATE OF PHOTO: DEC. 11, 2004



PIONEER SQUARE - SKID ROAD NATIONAL HISTORIC DISTMET OUR HOME HOTEL 75 5. MAIN ST SEATTLE, KING COUNTY, WA PROPERTY 10#:19 PHOTOGRAPHER: KARIN LINE DATE OF PHOJO: DEC. 11, 2004 LOCATION OF NEG: K.M. LINE (THOMAS ST HISTORY SVO; SEATTLE) NORTH ELEVATION Photo Number: 20



PIONEER SQUARE- SKIDROND NATIONAL HISTORIC DISTRICT RIGHT HAND ( FRONT TO BACK): GLOBE BUILDING FORMER MARSHALL WALKER BLOCK; UNION TRUST ANNEX \$ UNION TRUST BUILDINGS; STATE BUILDING. TO LEFT: PART OF GRAND CENTRAL/ FORMER SQUIRE LATIMER BLOCK SEATTLE, KING COUNTY, WA

PROPERTY 10 #5:74,106, 107, 116, 73 PHOTOGRAPHER: KARIN LINE

LOCATION OF NEG: K.M. LINK

DATE OF PHOTO: DEC. 11, 2004 (THOMAS ST HISTORY SVCS, SEATTLE)

VIEW FROM NW COIENER OF 125T AVE S & MAINST, EAST. Photo Number: 21



PIONEER SQUARE - SKID ROAD NATIONAL HISTORIC DISTRICT GLOBE BUILDING/ FORMER MARSHUL WALKER BLOCK 310 1 RST AVE S. / 107 S. MAIN ST SEATTLE, KING GUNTY, WA Property 10:73 PHOTOGRAPHER. KARIN LINK

DATE OF PHOTO: DEC 11, 2004

LOCATION OF NEG: K.M. LINK (THOMAS ST HISTORY IVCS, SEATTLE)

ASHLAR DETAIL, NORTH ELEVATION



PIONEER SQUARE - SKID ROAD NATIONAL HISTORIC DISTRICT

> STATE BUILDING 300 OCCIDENTAL AVE S. SEATTLE, KING COUNTY, WA PROPERTY 10 #: 116 PHOTOGRAPHER: KARIN LINK DATE OF PHOTO: DEC 11, 2004 LOCATION OF NEG: K.M. LINE (THOMAS ST HISTORY SVCS, SEATTLE)

> > NORTH ELEYPTION

PHOTO NUMBER: 23



PIONEER SQUARE - SKID ROAD NATIONAL HISTORIC DISTRICT MAUD BUILDING 311 1 st Ave 5. SEATTLE, KING COUNTY, WA PROPERTY 10:44

PHOTOGRAPHER: KARIN LINK DATE OF PHOTO: DEC 11, 2004

LOCATION OF NEG: K.M. LINK (THOMAS ST HISTORY EYES, SEATTLE)

MAIN FACADE ON 1 18t AVES.



MONEER SQUARE-SKID PROJE NATIONAL HISTORIC DISTRICT SQUIRE BUILDING/ Foreyer Squires Building

317 1 TEF AVE 5.

SEATTLE, KING COUNTY, WA PROPERTY 10#: 46 PHOTOGRAPHER: KARIN LINK

DATE OF PHOTO: DEC. 11, 2004

EAST ELEVATION

Photo Number: 25

LOCATION OF NEG: K.M. LINK (THOMAS ST HISTORY EVES, SEATTLE)



PIONEER SQUERE - SKID ROPD NATIONAL HISTORIC DISTRICT

FORMER SMITH BUILDING/ 80 S. JACKSON ST SEATTLE, KING COUNTY, WA PROPERTY ID#:47 PHOTOGRAPHER: KARIN LINK DATE OF PHOTO: DEC 11, 2004 LOCATION OF NEG: K.M. LINK (THOMAS ST HISTORY SVCS, SEXTTLE)

SOUTH & EXST ELEVATIONS



PIONEER SQUARE- SKID ROAD NATIONAL HISTORIC DISTINCT (FROM RIGHT TO LEFT) SCHWABACHER HARDWARE COMPANY, BUILDING; SELLER BUILDING; HAMBACH BUILDING; (IN DISTANCE) "83 KING ST "/ FORMER SEPTTLE HARDWARE COMPANY BUILDING ADDRESSES: BO S. JACKSON ST | 321 1 HT AVE S; 411 \$ +19 1 MT AVE S; 83 S. KING ST. SEATTLE, KING COUNTY, WASHINGTON PROPERTY 10 #5: 48, 49, 50; 51 PHOTOGRAPHER: KARIN LINK DATE OF PHOTO: DEC 11, 2004 LOCATION OF NEG: K.M. LINK (THOMAS ST HISTORY SVCS, SEATTLE) VIEW SOUTH FROM NE CORNER
OF INT AVE. 5 \$ 5. JACKSON ST Photo Number: 27



MONER SQUARE - SKID ROAD NATIONAL HISTORICE DISTRICT a. Noreo HOTEL; b. SEATTLE QUILT BUILDING FORMER WALKER BLOCK; C. TICKSON BUILDING FORMER CAPITOL BREWING & MAUTING CO. d. HERITAGE BUILDING / FORMER WESTERN DRYGOODS / FORMER WAX + RAINE BUILDINGS (IN DISTANCE): C. WESTYND BUILDING 314, 316, 322 Int pre 5 (9, 5 &c); 101 5. JACKEON ST (d); 100 5. KING ST (e) SEPTTLE, KING COUNTY, WA PROPERTY 10#5:76,77,78,79; 80. PHOTOGRAPHER: + LARIN LINK DATE OF PHOTO: DEC. 11, 2004 LOCATION OF NEG: K.M. LINK (THOMAS ST HISTORY SVCS, SEPTTLE) VIEW OF E. SIDE OF INT AVES. (SOUTH OF GLOBE BUILDING) Photo Number: 28



PIONEER SQUARE - SKID ROAD NATIONAL HISTORIC DISTMOT TACKSON BUILDING/


FORMER CAPITOL BREWING \* MALTING COMPANY 322 IRST AVE S SEATTLE, KING COUNTY, WA

PROPERTY 10 #: 78 NAME OF PHOTOGRAPHER:

DATE OF PHOTO: DEC 11, 2004

LOCATION OF NEG: K.M. LINK (THOMAS ST HISTORY EVES, SEATTLE)

IRST AVE J & JACKSON ST ELEVATIONS



FIGURER SQUARE - SKID ROAD NATIONAL HISTORIC DISTRICT TACKSON BUILDING/ FORMER CAPITOL BREWING \* MALTING COMPANY 322 1 RST NE 5 SEATTLE, KING COUNTY, WA Property ID#: 78 PHOTOGRAPHER: KARIN LINK DATE OF PHOTO: DEC. 11, 2004 LOCATION OF NEG: K.M. LINK (THOMAS ST HISTORY SVCS, SEATTLE) DETAILS - JACKSON ST ELEVATION



PIONEER SQUARE - SKID ROAD NATIONAL HISTORIC DISTRICT

SMITH TOWER 502 2ND AVENUE SEATTLE, KING COUNTY, WA PROPERTY 10#:156

PHOTOGRAPHER: KARIN LINE DATE OF PHOTO: BEC. 11, 2004

LOCATION OF NEG: K.M. LINK (THOMAS ST HISTORY SYES, SEATTLE)

VIEW NOTETH LLONG 2ND AVENUE S.



PIONER SQUARE - SKID ROPED NATIONAL HISTORIC DISTRICT

FROM R TO L

A. SMITH TOWER (PARTIAL). S. FORMER
FLORENCE THEATER; C. COLUNS
BUILDING d. HARTFORD BUILDING
C. CORONA BUILDING f. ALASKA
BUILDING

LEFT SIDE OF PHOTO: PARTIAL VIEW OF BUTLER BUILDING / GARAGE

Addresses

502 2ND AVE (A); 512 2ND AVE (b); 520 2ND AVE (C); 600 2ND AVE (d); 606 2ND AVE (e); 618 2ND AVE (f).

Seattle, King County, Washington

Property 10 # 5: 156,155,154, 153, 152, 151

-# 121
PHOTOGRAPHER: KAMN UNK DATE: DEC. 11, 2004.
LOC. OF NEG: K.M. LINK (THOMAS ST HETORY EVES, SCHITTE)
DATE: DEC 11, 2004

VIEW NORTH ALONG ZND AYE
FROM YESLER WAY



PIONEER SQUARE - SKIDTROAD NATIONAL HISTORIC DISTRICT

> HARFFORD BUILDING 600 ZND AVE SEATTLE, KING COUNTY, WA

Property 10#: 153

PHOTOGRAPHER: KARIN LINK LOC. OF NEG: K.M. LINK

(THOMAS ST HISTORY SYCS, SECTIVE)

WEST of SOUTH ELEVATIONS



PIONEER SQUARE - SKID KOAD NATIONAL HISTORIC DISTRICT

. '

L TO R 9. ALASKA BUILDING (PARTIAL) (10 #:151)

6. CORONA BUILDING (ID #: 152) C. HARTEORD BUILDING (ID #: 153

d. COLLINS BUILDING (ID #:154)
e. SMITH TONER (PRIVIAL) (ID #:156)

Addresses:
618 ZHO AVE (a); GOG (b), GOO (c) ZHO AVE;
520 ZHO AVE (d) \$ 502 HD AVE (C)
SEATTLE, KING (BUNTY), WA

SEATTLE, KING COUNTY, WA
PHOTOGEAPHER: KARN LINE DATE: DEC 11, 2004
LOC. OF NEGATIVE: K. M. LINE (Thomas St. Higgery Exertics)

VIEW S. ALONG SECOND AYENDE -WESTERN FACADES (MOING).



PIONEER SQUARE-SKID ROAD NATIONAL HISTORIC DISTRICT CORONA BUILDING -SULLIVANESQUE ORNAMENT GOG ZND AVE SEATTLE, KING COUNTY, WA PHOTOGRAPHER: KARIN LINK LOC. OF NEGPTYE: K.M. LINK

LOC. OF NEGATIVE: K.M. LINE (THOMAS ST HISTORY EVES, SEATTLE) DATE: DEC 11, 2004



Pronuer Soupre - SKID ROAD NATIONAL HISTORIC DISTRICT

COLLINS DULLDING 520 2ND AVE SEATTLE, KING COUNTY, WA

PHOTOGELAPHER KARN LINK LOC. OF NEGATIVE: K.M. LINK (THOMAS ST. HISTORY SVCS, SEATTE) PARE: DEO 1, 2004

N & W ELEVATIONS

Photo Number: 36



PIONEER SQUARE - SKID ROAD NATIONAL HISTORIC DISTRICT DETAIL - PORTAL OF ALASKA BUILTING GIB ZND SVE

SEATTLE, KING COUNTY, WA

PROPERTY 10#:151 PHOTOGRAPHER: KARIN LINE

DATE OF PHOTOGRAPH DEC 11, 2004

LOCATION OF NEG: K.M. LINK (THOMAS ST HISTORY SVCS, SEATTLE)

WEST ELEVATION



PLONGER SQUARE - 9KID ROAD NATIONAL HISTORICE DISTRICT TERRA COTTA CLADDING ORNAMENT, ALASKA
BUILDING GIB ZND AVE SEATTLE, KING COUNTY, WA

PROPERTY ID #:151

PHOTOGRAPHER: KARIN LINE

DATE OF PHOTOGRAPH: DECIL, 2009 LOCATION OF NEG: K.M. LINE (THOMAS OF HISTORY EVES, SEATTLE) NORTH ELEVATION Photo Number: 38



PIONEER SQUARE - SKID ROSO NATIONAL HISTORICE DISTRICT

BRODERICK BUILDING

GIG ZND AVE SEATTLE, KING COUNTY, WA PROPERTY ID #: 120 PHOTOGRAPHER: KARIN LINE DATE OF PHOTOGIZAPH: DEC 11, 2004 LOCATION OF NEG: K.M. LINE (THOMAS ST HISTORY SVCS, SEATTLE)

EAST (MAIN) & NOISTH ELEVATIONS



PIONEER SQUARE - SKID ROAD NATIONAL HISTORIC DISTRICT

BRODERICK BUILDING/ FORMER POPILEY BUILDING 619 ZND AVE SEATTLE, KING COUNTY, WA PROPERTY 10 #: 120 PHOTOGRAPHER: KARIN LINK DATE OF PHOTOGRAPH: DEC. 11, 2004 LOGATION OF NEG: K.M. LINK (THOMAS ST HISTORY SVCS, SEATTLE) EAST (MAIN)-SCULPTURAL ELEMENTS-ELEVATION PORTAL DETAIL



FIGHER SQUARE - SKID ROAD NATIONAL HISTORIC DISTRICT FRYE APANTYENTS / FRYE HOTEL 223 YESLER WAY SEATTLE, KING COUNTY, WA 10#:171 PHOTOGRAPHER: KARIN LINK LOC. OF NEG : K.M. LINK (THOMAS ST HISTORY EVES, SEATTLE)

DATE: DEC 11, 2004 NORTH ELEVATION



PIONEER SQUARE - SKID ROAD NATIONAL HISTORIC DISTRICT MORRISON HOPEL/

FORMER ARCTIC CLUB 501 BRD SVENUE SEATTLE, KING COUNTY, WA TATE: DEC 11, ED TO THE PHOTOGRAPHER: KARIN LINE

Photo Number: 42

(THOMAS ST HISTORY EVES, SEATTLE)
LOCATION OF NEG: SAME NORTH & EAST ELEVATIONS



PIONEER SQUARE - SKID ROAD NATIONAL HISTORIC DISTING YESLER BUILDING (FORMERLY) CITY HALL, POBUC SAFETY BUILDING 400 YESLER WAY SEATTLE, KING COUNTY, WA ID#: 204 PHOTOGRAPHER: KARIN LINK DATE OF PHOTO: DEC. 11, 2004 LOCATION OF NEG: K.M. LINK (THOMAS ST HISTORY EVCS, SEATTLE) VIEW FROM WEST ALONG YESIGE WAY



PIONEER SQUARE - SKID ROAD
NATIONAL HISTORIC DISTRICT
WASHINGTON COURT BUILDING!
BUILDING OWNED BY LOU GEAHAM
TO LEFT: 1904 ELEVATION OF

TO LEFT: 1904 ELEVATION OF FORMER ACE HOTEL JUNION GOSPEL MISSION.

221 5. WASHINGTON ST

F TO LEGY: "318 240 AVE EXTENSION
SEATTLE, KING COUNTY, WA
PROPERTY 105: 171, 165

PHOTOGRAPHER: KARIN LINK

DATE OF PHOTOGRAPH: DEC. 11, 2004

Photo Number: 44

LOCATION OF NEG: K.M. LINK
(THOMAS ST HISTORY SVCS, SEATTLE)

SW CORNER OF 3rd AVE S.

\$ S. WASHINGTON ST



PIONEER SQUARE - SKID ROAD NATIONAL HISTORIC DISTRICT

UNION GOSPEL MISSION

318 2NO AVE EXTENSION SEATTLE KING COUNTY, WA

SEATTLE, KING COUNTY, WA
PROPERTY ID #: 165

PHOTOGRAPHER: KARIN LIVE

DATE OF PHOTOGRAPH: DEC 11, 2004

LO CATION OF NEGATIVE: K.M. LINK

(THOMAS ST HISTORY SVCS, SEATTLE)

WESTERN, MODERNE FACADE ALONG ZND AVE BATENSION



PIONEER SQUARE- SKID ROAD NATIONAL HISTORICE DISTRICT (MIDDLE GROUND) TO LEPT OF SEATTLE FIRE DEPT K TOL a. THE LOPIS FORMER WESTLOAST WHOLESPIE DRUGS FORMER KICHMOND PAPER Co. (10 # 188) b. 1904 NOTETEN BLOG / FORMER NOTETON BLOG C. UNION HOPEL APTS | FORMER DAVENDORT I HOTEL UNION

d. KAPLAN BUILDING + TASHING BUILDING FORMER EXCHANGE BLOG & (m#: 185) e. (in distance - partial)

KING COUNTY COURTHOUSE CITY COUNTY Addren: 210, 206, 200 300 Ave (a,b,c).
101 Prefentaine Pl. (d); 500 3rd Ave (e)

SEPTTLE, KING COUNTY, WASHINGTON PHOTOGRAPHER: KARIN LINE LOCATION OF NEG: SAME (Thomas ST History Svess DIE OF PHOTO: DEC 11, 2004

EAST SIDE OF BID AVE LOOKING NOTH FROM MAIN ST

Photo Number: 46

NATIONAL HISTORIE DISTIGGT LONGUE SOUPIES - SKID ROPE



PIONEER SQUARE - SKID ROAD NATIONAL HETORIC DISTRICT

400 2ND AVE EXTENSION | BUILDING OWNED BY CHIN GER HER

\$406 - 410 2ND AVE EXTENSION
MONTEREY HOTEL FORMER HOTEL
(3 story)
SEATTLE, KING COUNTY, WA

Property 10 #5: 163, 162

PHOTOGERPHER: KARN LINE

DATE OF PHOTO: DEC 11, 2004

DATE OF PHOTO: DEC 11, 2004
LOCATION OF NEG: K.M. LINE
(THOMAS OF HISTORY SVCS, SEATTLE)

CHIN GEE HEE BUILDING FORMER MONTEREY BHOTEL
SEEN FROM THE SOUTHWEST

Photo Number: 47



PIONEER SQUARE-SKID ROAD NATIONAL HISTORICE DISTRICT

FIRE STATION # 2 (FORMARY #10); STATE BUILDING (TO WEST).

305 2ND AVE; 300 OCCIDENTIAL WAY (AVE) SEATTLE, KING GUNTY, WA PROPERTY 10 # : 133; 116

DATE OF PHOTOGRAPH: DEC 18, 2004 LOCATION OF NEGATIVE: K.M. LINK (THOMAS ST HISTORY SERVICES, SEATTLE) VIEW WEST AWAY MAIN ST FROM BEHND THE MAN

HOTEL / JOHN CORGIAT BUILDING - (#54) - NEAR ZND AVE EXTENSION

Photo Number: 48



PIONEER SQUARE - SKID ROAD NATIONAL HISTORIC DISTRICT a. LEFT: FURNYA BUILDING (LURRENTLY) 5. RIGHT: MAIN HOTEL BUILDING FOREYER JOHN CORGIAT BUILDING NOTE: PARTIAL VIEW OF SMITH TOWER TO LEFT, & OF UNION GOSPEL MISSION/ FORMER ACE HOTEL #5: 140 8141 (a \$ 6)
Address 220 WHO AVE SOUTH & ZZZ S. MAIN STREET (In distance: 502 2ND AVE; 318 2ND AVE But) SEATTLE, KING COUNTY, WA PHOTOGRAPHER: KARIN LINK DATE OF PHOTO: DEC. 18, 2004 LOCATION OF NEG: K.M. LINK (THOMAS ST HISTORY SVCS, SEATTLE) VIEW OF MAIN BUILDINGS OF NORTH SIDE OF MAIN ST FROM END AVE TO ZNO AVE EXTENSION Photo Number: 49



MONEER SQUARE - SKID ROAD NATIONAL HISTORICE DISTRICT MAIN HOTEL BUILDING/ FORMER JOHN CORGIAT BUILDING 222 S. MAIN ST SEPTTLE, KING COUNTY, WA PROPERTY ID #: 141 PHOTOGRAPHER: KARIN LINK DATE OF PHOTO: DEC 18, 2004 LOCATION OF NEGATIVE: K.M. LINK (THOMAS ST HISTORY EVES, SEATTLE) SOUTH ELEVATION

Photograph Number: 50



PIONEER SQUENE - SKID ROED NATIONAL HISTORIC DISTRICT LUCKNOW BUILDING / RUGGLES
BUILDING 215 2ND AVE SEPTTLE, KING COUNTY, WA Property 10#: 131 PHOTOGRAPHER: KARIN LINK DATE: DEC. 18, 2004 LOCATION OF NEGATIVE: K.M. LINK (THOMES ST HISTORY SVCS, SEATTLE)

EAST ELEVATION

PHOJO NUMBER: 51



PIONEER SQUARE - SKID ROBD NATIONAL HISTORIC DISTRICT

" COURT IN THE SQUARE" TORMERLY CHAPIN & CRANE BLOGS (THEN) " NORTHCOAST & GOUSMITH BLOGS 171 S. JACKSON ST \$ 402 2ND AVE SEATTLE, KING COUNTY, WA Property 10 #5: 136 \$ 137 PHOTOGRAPHER: KARIN LINK DATE OF PHOTO: DEC 18, 2004 LOCATION OF NEGATIVE: K. M. LINK (THOMAS ST HISTORY SERVICES, SEPTTLE)

EAST ELEVATIONS & PART OF NORTH ELEVATION OF CHAPIN /NORTHCOAST BUILDING

Photograph Number: 52



YIONER SQUARE-SKID ROSD NATURAL HISTORIC DISTRICT ON THE RIGHT (NORTH \$106) FRONT TO BACK (EAST TO WEST) a. GRAYBAR BUILDING b. F.X. MCRORY BUILDING / FORMER MANUFACTURERS' EXCHANGE C. WESTLAND BUILDING d. HAMBACH BUILDING LEFT: "101 KING ST" / FORMER MURIUER BLOCK (S. SIDE) Addrewes 416 OCCIDENTAL AVE S. (a); 419 OCCIDENTAL AVE 5 (b); 100 5. KING ST (c); 419 1 HT AVES (d) \$ 101 5. KING ST SEATTLE, KING CONTY, WA
PROPERTY 10 #5: 119, 112, 80, 50; 81. PHOTOGRAPHER: KARIN LINK DATE OF PHOTO: DEC 18, 2004 LOCATION OF NEGATIVE K.M. LINK (THOMAS ST HISTORY SVCS, SEATTLE) VIEW FROM 5. SIDE OF KING ST LOOKING WEST FROM 2ND EVE S (ROUGHLY) Photograph Number: 53



L.C. SMITH BUILDING, FORMER ARCTIC CLUB MORRISON HOTEL, FORMER "CITY HALL & COURTHOUSE"/COUNTY-CITY BUILDING (NOW KING COURTHOUSE) & CITY HALL PARK

PHOTOGRAPHER: ASAHEL CURTIS
LOC. OF NEG: ASAHEL CURTIS PHOTO COLLECTED Nº 482,
U. OF WASHINGTON LIBRARIES
NEG. NO: ACURTIS 62652

PLEASE CREDIT: UNIVERSITY OF WASHINGTON,
SPECIAL GUEGIONS
(PLUS NEG. Nº)

DATE OF PHOJO: MARCH 19, 1937

Photographer: Curtis, Asahel, 1874-1941

Description: L. C. Smith Building, Hotel Morrison, and

Asahel Curtis Photo Co. collection no. 482

L. C. Smith Building, Hotel Morrison, and County-City Building [King County Courthouse], Seattle, March 19, 1937.

This photograph is issued by the University of Washington Libraries, Special Collections Division. Use of the image requires written permission fro n Special Collections. This image may not be sold, redistributed, copied, or distributed as a photograph, electronic file or other media.

A. Curtis 62652

Negative no:

The photograph should not be significantly altered through conventional or electronic means. Images altered beyond standard cropping or resizing require further negotiation.

Please credit: University of Washington Libraries, Special Collections, [plus the negative number].

Return to: Special Collections Division, University of Washington Libraries Campus Box 352900 Seattle, WA 93195-2900 PIONEER SQUARE - SKID ROSD NATIONAL HISTORIC DISTRICT, SEATTLE, WING COUNTY, WA.



City HALL PARK BETWEEN 3rd \$ 4TH AVENUES TEFFERESON & YESLER WAY & SURROUNDING BUILDINGS PHOTOGRAPHER: SSAHEL CURTIS LOCATION: ASAHEL CURETTS PHOTO CO. COLLECTION, Nº 482 UNIVERSITY OF WASHINGTON LIBRARIES NEG. No : A CURTIE 33395 PLEASE CREDIT: UNIVERSITY OF WASHINGTON, Special Collections (PLUS NEG. Nº.)

Negative no: A. Curbis 33395 Collection: Asahel Curtis Photo Co. collection no. 482

Avenues., Jefferson St., and Yesler Way.

Photographer: Curtis, Asahel, 1874-1941. Description: City Hall Park between 3rd and 4th

Seattle This photograph is issued by the University of Washington Libraries. Special Collections Division. Use of the image requires written permission from Special Collections. This image may not be sold. redistributed, socied, or distributed as a photograph, electronic file or The photograph should not be significantly altered through conventional


or electronic micans. Images altered beyond standard cropping or resizing Please credit: University of Washington Libraries. Special Collections [plus the negative number].

require further negotiation.

Special Collections Division, University of Washington Libraries Campus Box 352900 Seattle, WA 98195-2900

DATE OF PHOTO: 1916

PIONEER SQUARE- SKID ROAD NATIONAL HISTORIC DISTRICT # SEPATTLE, KING COUNTY, WA



ONE of TO THE EIGHT, THE CORONS BUILDING)

PHOTOGRAPHER: ASAHEL CURTIS, 1874-1941.

ASAHEL CURTIS PHOTO COMPANY COLLECTION

Nº. 482

NEG. Nº: A CURTIS DOTGO

PLEASE CREDIT: UNIVERSITY OF WASHINGTON,
SPECIAL COLLEGIONS (PLUS NEGATIVE Nº)

DATE OF PHOTO: 1906

Collection: Asahel Curtis Photo Company Collection no.

482

Negative no:

other media.

Photographer: Curtis, Asahel, 1874-1941

A. Curtis 00769

Description: 2nd Ave., Seattle, WA.

This photograph is issued by the University of Washington Libraries, Special Collections Division. Use of the image requires written permission from Special Collections. This image may not be sold, redistributed, copied, or distributed as a photograph, electronic file or

The photograph should not be significantly altered through conventional or electronic means. Images altered beyond standard cropping or resizing require further negotiation.

Please credit: University of Washington Libraries, Special Collections, [plus the negative number].

Return to: Special Collections Division, University of Washington Libraries Campus Box 352900 Seattle, WA 98195-2900 PIONEER SQUARE - SKID TROAD
NATIONAL HISTORIC DISTRICT

SEATTLE, KING GUNTY, WA



Negative no A. Curtis 00565 Collection: Asahel Curtis Photo Company Collection no. Photographer: Curtis, Asahel, 1874-1941

This photograph is issued by the University of Washington Libraries, Special Collections Division. Use of the image requires written permission from Special Collections. This image may not be sold, redistributed, copied, or distributed as a photograph, electronic file or other media

Smith Block at the corner of 1st Ave. S. and

The photograph should not be significantly altered through conventional or electronic means. Images altered beyond standard cropping or resizing require further negotiation. Please credit: University of Washington Libraries, Special Collections, [plus the negative number]. Return to:

Jackson Street, Seattle.

Description:

Campus Box 352900 Seattle, WA 9\$195-2900

PHOTOGRAPHER: ASAHEL CURTIS, 1874-1941 ASAHEL CURTIS PHOTO COMPANY COLURCTION, Nº 482 NEG No: A CURTIS 00565 PLEASE CREDIT: UNIVERSITY OF WASHINGTON LIBIEIRIES, SPECIAL COLLECTIONS (PLUS NEG. N.)

# JACKSON ST

DATTE OF PHOTO: 1901

SMITH BLOCK AT THE CORNER OF INT AVES

MONEER SQUARE - SKID ROAD NATIONAL HISTORIC DISTRICT

SEATTLE, KING COUNTY, WA Special Collections Division, University of Washington Libraries



THE ASE CREDIT: SPECIAL COLLECTIONS

DIVISION, UNIVERSITY OF WASHINGTON

DATE OF PHOTO: Ca. 1906

( PLUS NEG. Nº)

Description 1st Ave. S., Seattle, Washington.

This photograph is issued by the University of Washington Libraries, Special Collections Division. Use of the image requires written permission from Special Collections. This image may not be sold, redistributed, copied, or distributed as a photograph, electronic file or other media.

The photograph should not be significantly altered through conventional or electronic means. Images altered beyond standard cropping or resizing require further negotiation.

Please credit: University of Washington Libraries, Special Collections,

A. Curtis 01022

Collection: Asahel Curtis Photo Company Collection no.

Curtis, Asahel, 1874-1941

PIONER SQUARE-SKID ROAD NATIONAL HISTORIC DISTRICT SEATTLE, KING COUNTY, WA

Special Collections Division, University of Washington Libraries Campus Box 352900 Seattle, WA 98195-2900

[plus the negalive number].

Return to:

Negative no:

Photographer:

482



Negative no: UW 17747

Collection: Seattle Collection

require further negotiation.

Photographer: Romans, William P.

Description 1st Ave. S. looking north from Main St., ca. 1903

This photograph is issued by the University of Washington Libraries, Special Collections Division. Use of the image requires written permission from Special Collections. This image may not be sold, redistributed, copied, or distributed as a photograph, electronic file or other media.

The photograph should not be significantly altered through conventional or electronic means. Images altered beyond standard cropping or resizing

Please credit: University of Washington Libraries, Special Collections, [plus the negative number].

Return to: Special Collections Division, University of Washington Libraries Campus Box 352900 Seattle, WA 98195-2900 1 TH AVE S. LOOKING N. FROM MAIN ST CA. 1903

PHOTOGIZAPHER: WILLIAM P. TROMANS
SEATTLE COLLECTES

NEG Nº: UW 17747

NO REPRODUCTION WITHOUT (WIZITIEN) PERMISSION
FROM SPECIAL COLLECTIONS

PLEASE CREDIT: UNIVERSITY OF WASHINGTON
LIBRARIES, SPECIAL COLLECTIONS [PLUS NEG. No.]

DATE OF PHOJO: CA. 1903.

PIONER SQUARE - SKID ROAD NATIONAL HISTORIC DISTRICT SEATTLE, PING GUNTYI WA



Negative no: A. Curtis 06588

Collection: Asahel Curtis Photo Co. collection no. 482

Photographer: Curtis, Asahel, 1874-1941 Description: 1st Ave. S., Pioneer Square district, Seattle.

This photograph is issued by the University of Washington Libraries. Special Collections Division. Use of the image requires written permission from Special Collections. This image may not be sold, redistributed, copied, or distributed as a photograph, electronic file or

The photograph should not be significantly altered through conventional or electronic means. Images altered beyond standard cropning or resigne require further negotiation. Please credit: University of Washington Libraries. Special Collections. [plus the negative number].

Special Collections Division, University of Washington Libraries Campus Box 352900 Seattle WA 98195,2900

PIONEER PLACE SEEN FROM INF AVE S., PRE 1910. PHOTOGRAPHER: ASKHEL CURTIS

ASAHEL CURTIS PHOTO COLLEGION, Nº 482 NEG. Nº A CURTIE 06588

PLEASE CREDIT: Specyal Collegions DIVISION, UNIVERSITY OF WASHINGTON LIBRARIES PLUS NEG. Nº 7

DATE OF PHOTO: 1901.

PIONEER SQUARE - SKID TROAD NATIONAL HISTORIC DISTRICT SEATTLE, KING COUNTY, WA



Pronect PLACE STROUGH THE 1900S, PRE 1910.

PHOTOGREAPHER: ASAMEL CUMETIE

ASAMEL CUMETIS PHOTO Co. COLLECTION N.º 482

NEG N.º 3963

PLEASE CREDIT: SPECIAL COLLECTIONS
DIVISION, UNIVERSITY OF WASHINGTON LIBREAGES
[+ NEG. Number]

DATE OF PHOPO: CA. 1903

PIONEEL SQUIME - SKID TROAD NATIONAL THEFOREIC DISTRICT SEATTLE, KING GUNTY, WA

> Issued for one-time use. Credit line required, including photographer and negative number, if provided:

SPECIAL COLLECTIONS DIVISION UNIVERSITY OF MASHINGTON LIBRARIES Photo by: A. C-++1
Negative No.: 3963
Send inquiries to above, FM-25,

Seattle, WA 98195

