

PHOTO #1	
	Form No 10-301a (Pev. 10-7.) South Nebraska City
	UNITED STATES DEPARTMENT OF THE INTERIOR NATIONAL PARK SERVICE
	NATIONAL REGISTER OF HISTORIC PLACES PROPERTY PHOTOGRAPH FORM
	SEE INSTRUCTIONS IN HOW TO COMPLETE NATIONAL REGISTER FORMS TYPE ALL ENTRIES ENCLOSE WITH PHOTOGRAPH
	1 NAME HISTORIC
9	AND/OR COMMON South Nebraska City Historic District
	2 LOCATION
	CITY. TOWNVICINITY OF COUNTY STATE Nebraska City Otoe County Nebraska
	3 PHOTO REFERENCE PHOTO CREDIT D. Murphy DATE OF PHOTO Nebraska State Historical Society August, 1975 NEGATIVE FILED AT Nebraska State Historical Society #7508/2:10
	4 IDENTIFICATION
	DESCRIBE VIEW DIRECTION. ETC IF DISTRICT GIVE BUILDING NAME & STREET PHOTO NO Taylor-Wessel house, 711 Third Corso, view of the north and west #1 facades.
	DODEDTY OF THE MATIONAL DECISTED
	DOBERTH OF THE MATIONAL DEGISTER
	PROPERTY OF THE NATIONAL REGISTER


5.5



IT No. 10-301a ev. 10-7 () UNITED STATES DEPARTMENT OF THE INTERIOR NATIONAL PARK SERVICE NATIONAL REGISTER OF HISTORIC PLACES PROPERTY PHOTOGRAPH FORM SEE INSTRUCTIONS IN HOW TO COMPLETE NAT	South Nebraska City FOR NPS USE ONLY RECEIVED JAN 3 0 1976 DATE ENTERED DATE ENTERED
TYPE ALL ENTRIES ENCLOSE W	/ITH PHOTOGRAPH
AND/OR COMMON South Nebraska City Historic District	
2 LOCATION CITY TOWN Nebraska CityVICINITY OF	OFOE County NedFaska
3 PHOTO REFERENCE PHOTO CREDIT Wm. L. Steele Historic American Buildings Survey Library of Congress Washington, D.C.	DATE OF PHOTO 1934
4 IDENTIFICATION DESCRIBE VIEW DIRECTION ETC IF DISTRICT GIVE BUILDING NAME & STREET Taylor-Wessel house, 711 Third Corso, view of the n facades.	orth and east #2

•

state or to - 1 (a voi



UNITED STATES DEPARTMENT OF THE INTERIOR NATIONAL PARK SERVICE	South Nebraska FOR NPS USE ONL	L City Y
NATIONAL REGISTER OF HISTORIC PLACES PROPERTY PHOTOGRAPH FORM	RECEIVED JAN 3 0 19 DATE ENTERED	76 DCT 221
SEE INSTRUCTIONS IN HOW TO COMPLETE NAT TYPE ALL ENTRIES ENCLOSE W	TIONAL REGISTER H	ORMS
1 NAME	VITH PHOTOGRAPH	
HISTORIC		
AND/OR COMMON		
South Nebraska City Historic District		
2 LOCATION		
CITY TOWN Nebraska City VICINITY OF	COUNTY Otoe County	state Nebraska
BUOROB	A family and the second second family	
3 PHOTO REFERENCE	DATE OF PHOTO	mber, 1974
B PHOIO REFERENCE PHOTO CREDIT D. Murphy Nebraska State Historical Society NEGATIVE FILED AT Nebraska State Historical Society #7412/3:12	eleni de vers	
PHOTO CREDIT D. Murphy Nebraska State Historical Society NEGATIVE FILED AT Nebraska State Historical Society		

R

HISTORIC DISTRICT O noe co., Nebraska

PHOTO #3



PHOTO #4	Form No: 10-301a (Pev. 10-7-). UNITED STATES DEPARTMENT OF THE INTERIOR NATIONAL PARK SERVICE NATIONAL REGISTER OF HISTORIC PLACES RECEIVED JAN 3 0 1976
	PROPERTY PHOTOGRAPH FORM
	SEE INSTRUCTIONS IN HOW TO COMPLETE NATIONAL REGISTER FORMS TYPE ALL ENTRIES ENCLOSE WITH PHOTOGRAPH
in and	1 NAME HISTORIC
e la o	AND/OR COMMON South Nebraska City Historic District
	2 LOCATION CITY: TOWN Nebraska City —VICINITY OF COUNTY County Nebraska
	PHOTO CREDIT D. Murphy Nebraska State Historical Society Nebraska State Historical Society Nebraska State Historical Society #7508/2:13
	IDENTIFICATION DESCRIBE VIEW DIRECTION ETC IF DISTRICT GIVE BUILDING NAME & STREET Taylor-Wessel house, 711 Third Corso, view of the rear (south) facade #4 showing additions to house and the veranda. Note the cistern pump and the growth on top of the cave.




PHOTO #5		
	Form No. 10-301a (Pev. 19-7-) UNITED STATES DEPARTMENT OF THE INTERIOR NATIONAL PARK SERVICE	South Nebraska City FOR NPS USE ONLY
	NATIONAL REGISTER OF HISTORIC PLACES PROPERTY PHOTOGRAPH FORM	RECEIVEDAN 3 0 1975 DATE ENTERED OCT 2 2 1976
	SEE INSTRUCTIONS IN HOW TO COMPLETE NAT TYPE ALL ENTRIES ENCLOSE W	
	1 NAME HISTORIC	
	AND/OR COMMON South Nebraska City Historic District	
•	2 LOCATION CITY TOWN Nebraska CityVICINITY OF	COUNTY Otoe County Nebraska
	BHOTO REFERENCE PHOTO CREDIT NEGATIVE FILED AT NEGATIVE FILED AT PHOTO CREDIT Nebraska State Historical Society #7412/3:14	DATE OF PHOTO December 1974
	4 IDENTIFICATION	
	DESCRIBE VIEW DIRECTION ETC IF DISTRICT GIVE BUILDING NAME & STREET Taylor-Wessel house, 711 Third Corso, detail view of entrance and portico	of the main (north) ^{PHOTONO} #5
Ľ		



°HOTO #6	Form No. 10-301a (Pev. 10-7 -) UNITED STATES DEPARTMENT OF THE INTERIOR	South Nebraska City
	NATIONAL PARK SERVICE NATIONAL REGISTER OF HISTORIC PLACES PROPERTY PHOTOGRAPH FORM	RECEIVED JAN 3 0 1976 DATE ENTERED 0CT 2 2 1976
	SEE INSTRUCTIONS IN HOW TO COMPLETE NATI TYPE ALL ENTRIES ENCLOSE W	
	NAME HISTORIC	
	AND/OR COMMON South Nebraska City Historic District	
	2 LOCATION CITY TOWN Nebraska CityVICINITY OF C	fevercounty Nebraska
	3 PHOTO REFERENCE D. Murphy Nebraska State Historical Society Nebraska State Historical Society #7508/4:16	DATE OF PHOTO August, 1975
	IDENTIFICATION DESCRIBE VIEW, DIRECTION ETC IF DISTRICT GIVE BUILDING NAME & STREET Henry G. Markell house, 611 Third Corso, general vie (north facade from between the Prebyterian-Mormon Ch and the Reed house (Site #4).	

DATINAN



1010 # 1	AMAN ED	IDAA TILE SMATHINEST
	Form No. 10-301a (Pev. 19-7-)	
	UNITED STATES DEPARTMENT OF THE INTERIOR NATIONAL PARK SERVICE	South Nebraska City FOR NPS USE ONLY
· · · · · · · · · · · · · · · · · · ·	NATIONAL REGISTER OF HISTORIC PLACES PROPERTY PHOTOGRAPH FORM	RECEIVED JAN 3 0 1976 DATE ENTERED OCT 2 2 1976
	SEE INSTRUCTIONS IN HOW TO COMPLETE NATI TYPE ALL ENTRIES ENCLOSE W	IONAL REGISTER FORMS
	NAME HISTORIC	TH FHOTOGRAPH
	AND/OR COMMON South Nebraska City Historical District	and the second sec
31 1		COUNTY STATE Dtoe County Nebraska
	3 PHOTO REFERENCE PHOTO CREDIT D. Murphy Nebraska State Historical Society NEGATIVE FILED AT Nebraska State Historical Society #7412/3:22	DATE OF PHOTO December 1974
	4 IDENTIFICATION	
	DESCRIBE VIEW DIRECTION ETC IF DISTRICT GIVE BUILDING NAME & STREET Christian Johnson House, 302 South Sixth Street, over the southwest	РНОТО NO. rall view from∦7
	PROPERTY OF THE NATIONAL REGIS	TCD
	A A A A A A A A A A A A A A A A A A A	
and and the second	New States and the second states and the state of the second states and the second states and the second states	and the second



UNITED STATES DEPARTMENT OF THE INTERIOR NATIONAL PARK SERVICE NATIONAL REGISTER OF HISTORIC PLACES PROPERTY PHOTOGRAPH FORM		DATE ENTERED OCT 2 2 1976	
	SEE INSTRUCTIONS IN HOW TO COMPLETE A TYPE ALL ENTRIES ENCLOS		
1 NAME HISTORIC			
AND/OR COMMO	N South Nebraska City Historic Distric	n ()	
2 LOCATI	DN		
CITY TOWN	Nebraska City	COUNTY Otoe County	state Nebraska
PHOTO CREDIT	REFERENCE D. Murphy Nebraska State Historical Society Nebraska State Historical Society #7412/3:24	date of photo Dec	cember, 1974
4 IDENTIF	ICATION		
describe view James Reed	DIRECTION ETC IF DISTRICT GIVE BUILDING NAME & STREET House, 301 South 6th Street, overall	view looking north	PHOTO NO west #8

PHOTO # 8



PHOTO #9	<u> </u>	· · · · · · · · · · · · · · · · · · ·	
	Form No. 10-301a (Pev. 10-7-)	South Nebraska City	
	NATIONAL PARK SERVICE	FOR NPS USE ONLY	
	NATIONAL REGISTER OF HISTORIC PLACES PROPERTY PHOTOGRAPH FORM	RECEIVEDJAN 3 0 1976 DATE ENTERED	
		이 같은 것이 같은 것이 같은 것이 같은 것이 같이 있는 것이 같은 것이 같은 것이 같은 것이 같은 것이 같이 많은 것이 같이 많이	
	I NAME HISTORIC		•
	RECEIVED JAN 3 0 1976 PROPERTY PHOTOGRAPH FORM RECEIVED JAN 3 0 1976 DATE ENTERED RECEIVED JAN 3 0 1976 DATE OF PHOTO AUGUST, 1975 DATE OF PHOTO AUGUST, 1975 DESCRIBE VIEW DIRECTION ETC IF DISTRICT GIVE BUILDING NAME & STREET VIEW OF SEMI-TUTAL ENTITOR OF AUGUST, 1975 PHOTO NO RECEIVEW DIRECTION ETC IF DISTRICT GIVE BUILDING NAME & STREET VIEW OF SEMI-TUTAL ENTITOR AND E & STREET VIEW OF SEMI-TUTAL ENTITOR AND E & STREET VIEW OF SEMI-TUTAL ENTITOR OF AUGUST, 1975	 	
	2 LOCATION		
1	South Nebraska City Provided and City Historic District South Nebraska City Historic District South Nebraska City Historic District County County State Proto County Nebraska City Historical Society Nebraska State Historical Society Proto County Tobular August, 1975 Nebraska State Historical Society Protono	COUNTY STATE Otoe County Nebraska	
	D. Murphy Nebraska State Historical Society NEGATIVE FILED AT Nebraska State Historical Society	DATE OF PHOTO August, 1975	
South Nebraska City Historic District 2 LOCATION VICINITY OF COUNTY Otoe County 3 PHOTO REFERENCE PHOTO CREDIT D. Murphy Nebraska State Historical Society DATE OF PHOTO Aug MEGATIVE FILED AT Nebraska State Historical Society Aug 4 IDENTIFICATION DESCRIBE VIEW DIRECTION FLC. IF DISTRICT. GIVE BUILDING NAME & STREET			
	View of semi-rural environment at east section of d	istrict-looking *~	
			Harden Sur No. 10
	PROPERTY OF THE NATIONAL R	EGISTER	

e Q Notice a construction



Form No. 10-301a (Pev. 10-7+) UNITED STATES DEPARTMENT OF THE INTERIOR NATIONAL PARK SERVICE	South Nebraska City FOR NPS USE ONLY
NATIONAL REGISTER OF HISTORIC PLACES PROPERTY PHOTOGRAPH FORM	RECEIVED 3 0 1976
SEE INSTRUCTIONS IN HOW TO COMPLETE NAT TYPE ALL ENTRIES ENCLOSE W	TONAL REGISTER FORMS
INAME HISTORIC	
AND/OR COMMON South Nebraska City Historic District	
2 LOCATION CITY TOWN Nebraska CityVICINITY OF	COUNTY STATE Otoe County Nebraska
3 PHOTO REFERENCE PHOTO CREDIT D. Murphy Nebraska State Historical Society NEGATIVE FILED AT #7508/4:19	DATE OF PHOTO August, 1975
4 IDENTIFICATION DESCRIBE VIEW DIRECTION ETC IF DISTRICT GIVE BUILDING NAME & STREET View of a portion of the district looking north acro block from Third Corso to Second Corso streets betw Fifth Streets	oss the narrow #10 een Fourth and
PROPERTY OF THE NATIONAL	REGISTER



PHOTO #11	The second se	
	Form No. 10-301a (Pev. 10-7 +)	South Nebraska City
	UNITED STATES DEPARTMENT OF THE INTERIOR	FOR NPS USE ONLY
	NATIONAL PARK SERVICE NATIONAL REGISTER OF HISTORIC PLACES PROPERTY PHOTOGRAPH FORM	RECEIVED JAN 3 0 1976 OCT 2 2 1976
	SEE INSTRUCTIONS IN HOW TO COMPLETE NAT TYPE ALL ENTRIES ENCLOSE W	이 가슴에 다 이 것 같은 것
	NAME HISTORIC	
	AND/OR COMMON South Nebraska City Historic District	
	2 LOCATION	
	CITY TOWNVICINITY OF Nebraska City	COUNTY STATE Otoe County Nebraska
	3 PHOTO REFERENCE PHOTO CREDIT D. Murphy Nebraska State Historical Society NEGATIVE FILED AT Nebraska State Historical Society #7508/4:25	DATE OF PHOTO August, 1975
	IDENTIFICATION DESCRIBE VIEW, DIRECTION, ETC. IF DISTRICT, GIVE BUILDING NAME & STREET View of the district from 2nd Corso near 6th Street showing the Presbyterian-Mormon Church (Site #5) on First Baptist Church (Site #6 on the right in the b	the left and the
	PROPERTY OF THE NATIONAL !	REGISTER



	rm No. 10-301a ev. 10-7 ;)	South Nebraska City
	UNITED STATES DEPARTMENT OF THE INTERIOR NATIONAL PARK SERVICE	FOR NPS USE ONLY
	NATIONAL REGISTER OF HISTORIC PLACES PROPERTY PHOTOGRAPH FORM	RECEIVED JAN 3 0 1976 DATE ENTERED OCT 2 2 1976
	SEE INSTRUCTIONS IN HOW TO COMPLETE NATI TYPE ALL ENTRIES ENCLOSE W	ONAL REGISTER FORMS
	1 NAME	TH PHOTOGRAPH
	HISTORIC	
	AND/OR COMMON South Nebraska City Historic District	
	2 LOCATION	COUNTY STATE toe County Nebraska
	3 PHOTO REFERENCE PHOTO CREDIT D. Murphy	DATE OF PHOTO
	Nebraska State Historical Society NEGATIVE FILED AT Nebraska State Historical Society #7412/2:36	December, 1974
	4 IDENTIFICATION	ne ne se anno 1997 a state a s Anno 1997 a state a stat
	DESCRIBE VIEW DIRECTION ETC IF DISTRICT GIVE BUILDING NAME & STREET Wales-Birkby House, 1002 Third Corso, overall view lo	рното NO Doking northwest. #12
TZ.	WALES-BIRKED TIOUSE SILE -	<u>. David Look and Instrument</u>
A SALE ALLA	ことが、「お子」ではほどにもあります。 などなどなどの あいがくなど かくなく キャング かいかない みんし いいい ひかい しょうしょう 生く オン・トレー	
C. S. J. S	South Nebraska City	

PHO

10




PHOTO #13		
	Form No. 10-301a (Pev.,10-7-)	South Nebraska City
	UNITED STATES DEPARTMENT OF THE INTERIOR NATIONAL PARK SERVICE NATIONAL REGISTER OF HISTORIC PLACES PROPERTY PHOTOGRAPH FORM	FOR NPS USE ONLY RECEIVED JAN 3 0 1976 DATE ENTERED OCT 2 2 1976
	SEE INSTRUCTIONS IN HOW TO COMPLETE NAT TYPE ALL ENTRIES ENCLOSE W	
	1 NAME HISTORIC	
	AND/OR COMMON South Nebraska City Historic District	
	2 LOCATION CITY TOWN Nebraska City	COUNTY Otoe County Nebraska
	3 PHOTO REFERENCE PHOTO CREDIT NEGATIVE FILED AT NEGATIVE FILED AT PHOTO CREDIT D. Murphy Nebraska State Historical Society Nebraska State Historical Society #7412/2:34	` Date of photo December, 1974
	IDENTIFICATION DESCRIBE VIEW, DIRECTION ETC. IF DISTRICT, GIVE BUILDING NAME & STREET Wales Development House, 1006 Third Corso, view of facade.	the main (south) PHOTO NO #13

a horizonta in tradición de la contra de la



	Form No. 10: 301a (Pev. 10-7.) UNITED STATES DEPARTMENT OF THE INTERIOR NATIONAL PARK SERVICE NATIONAL REGISTER OF HISTORIC PLACES PROPERTY PHOTOGRAPH FORM	South Nebraska City FOR NPS USE ONLY RECEIVED JAN 3 0 1976 DATE ENTERED OCT 2 2 1976
	1 NAME	TIONAL REGISTER FORMS VITH PHOTOGRAPH
	HISTORIC AND/OR COMMON South Nebraska City Historic District	
	2 LOCATION CITY TOWNVICINITY OF Nebraska City	COUNTY STATE Otoe County Nebraska
	3 PHOTO REFERENCE PHOTO CREDIT D. Murphy Nebraska State Historical Society NEGATIVE FILED AT Nebraska State Historical Society #7412/2:33	DATE OF PHOTO December, 1974
PHOTO # 14-	IDENTIFICATION DESCRIBE VIEW DIRECTION ETC IF DISTRICT GIVE BUILDING NAME & STREET Wales Development Houses (Sites #7 & #8) 1002 & 100 view toward the northwest.	об third Corso, #14



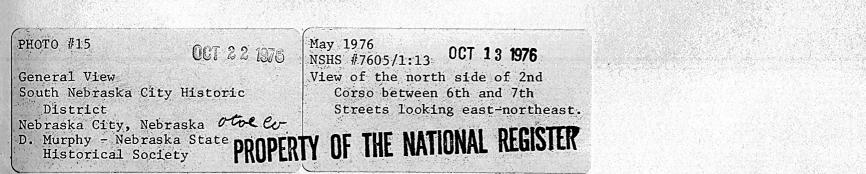




PHOTO #16 OCT 2 2 1978 General View South Nebraska City Historic	May 1976 NSHS #7605/1: 30CT 13 1976 View of the north side of 4th
District Nebraska City, Nebraska Ottel Cr	Corso at 7th Street looking northeast
D. Murphy - Nebraska State Historical Society	PERTY OF THE NATIONAL REGISTIN



PROPERTY OF THE NATIONAL RECISICA

РНОТО #17

OCT 2 2 1976

General View South Nebraska City Historic District Nebraska City, Nebraska *Othe Cr.* D. Murphy - Nebraska State Historical Society May 1976 NSHS #7605/1:14 View of the north side of 2nd Corso from 6th Street looking northeast.

OCT 1 3 1976



PHOTO #18 QCT 2 2 1976 OCT 13 1976 General View South Nebraska City Historic District Nebraska City, Nebraska, Office, Cr. D. Murphy - Nebraska State Historical Society May 1976 NSHS #7605/1:12 View of 9th Street at 3rd Corso looking southeast, showing the major intrusion within this district - the Department of Labor (state) offices at the southwest corner of the intersection.



C. is

PHOTO #19 OCT 22 1976 Karl Nelson House South Nebraska City Historic District Nebraska City, Nebraska Otte, Co Historical Society May 1976 NSHS #7605/1:11 OCT 13 1976 View of a modern intrusion within the South Nebraska City District at the southwest corner of 8th Street and 3rd Corso, kooking southwest.